



Marin County Flood Control & Water Conservation District Flood Control Zone 4 3501 Civic Center Drive, Suite 304 San Rafael, CA 94903

# NOAA SLR Mapping

DETAILS & DISCLAIMERS

 The maps show inland extent and relative depth of inundation from 0 to 6 feet above mean higher high water (MHHW)





## NOAA SLR Mapping

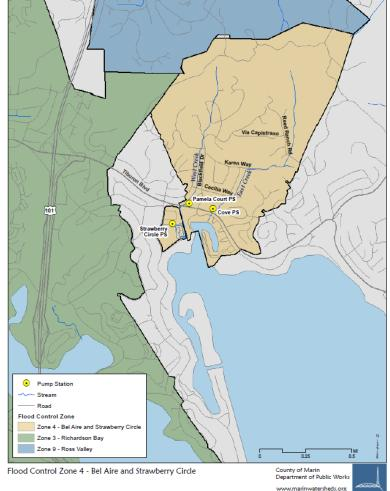
#### **DETAILS & DISCLAIMERS**

- The maps show inland extent and relative depth of inundation from 0 to 6 feet above mean higher high water (MHHW)
- The data and maps in this tool illustrate the scale of potential flooding, not the exact location, and do not account for erosion, subsidence, or future construction
- NOAA SLR Viewer: https://coast.noaa.gov/slr






# Map of Zone 4



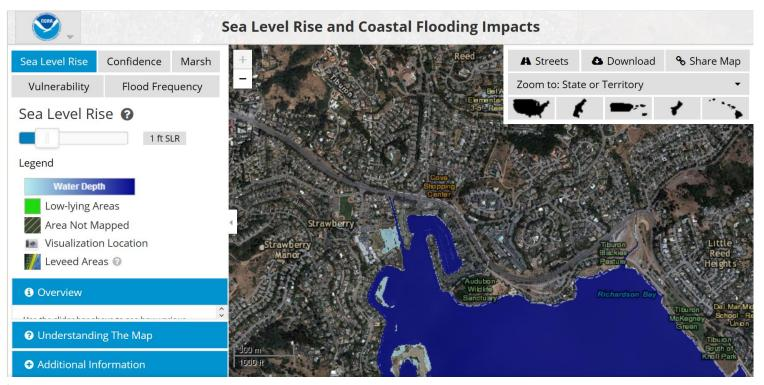




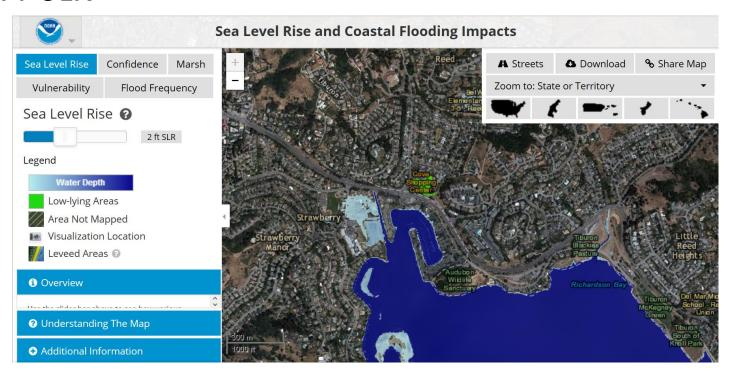
## Current Condition (MHHW)



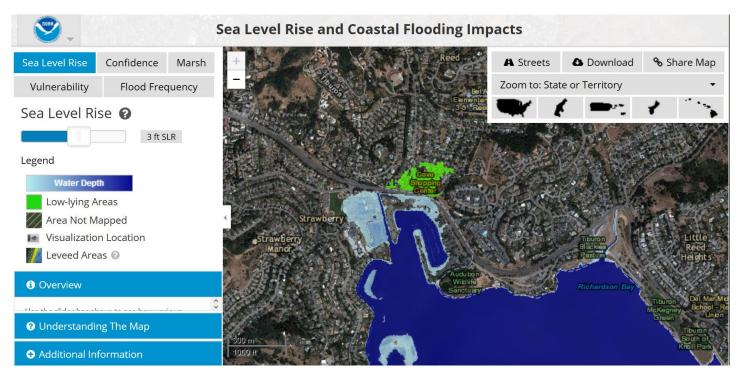





























#### Questions?

#### Contact:

Scott McMorrow
Zone 4 Engineer
415-473-2918
Smcmorrow@marincounty.org









Marin County Flood Control & Water Conservation District Flood Control Zone 4 3501 Civic Center Drive, Suite 304 San Rafael, CA 94903