



Task Order Manager

Project Overview

Need and Purpose

- Pedestrian safety
- ADA compliance
- Consistency with Caltrans Strategic Plan
 & Complete Street Policy

Scope

- Reconstruct curb ramps and sidewalk
- Remove stairs and bus stop access across loop ramps
- Relocate NB bus stop to Redwood Hwy
- Construct roundabout at Redwood Hwy/ Civic Center Dr intersection

Benefit to City of San Rafael

- Improved safety
- Improved traffic operation on local street
- Reduced emissions
- Reduced long-term maintenance
- Compatibility with San Rafael's plan for roundabout on west side of the freeway





Project Cost and Schedule

Estimated Construction Cost

• \$3.3 Million (2021 Dollars)

Schedule

- Complete Design June 2022
- Advertise Project November 2022
- Award Project January 2023
- Begin Construction April 2023
- Finish Construction October 2023









Matthew Korve, PE Task Order Manager

- Redwood Hwy and Civic Center Dr are STOP controlled
- Manuel Freitas Pkwy and NB Ramps are uncontrolled
- Bus stops within State R/W access via uncontrolled crossing of loop ramps
- Existing non-ADA compliant pedestrian facilities



Existing Conditions Manuel T Freitas Parkway / US-101 Interchange





Matthew Korve, PE Task Order Manager

- Reconstruct sidewalks and curb ramps
- Add rest areas to bus stop access
- Add pedestrian refuge to N-S crosswalk
- Modify drainage systems
- Remove Staircase and uncontrolled crossing



Proposed Improvements (West Side) Manuel T Freitas Pkwy / Southbound Ramps





Matthew Korve, PE Task Order Manager

- Relocate bus stop to Redwood Hwy
- Remove Staircase and uncontrolled crossing
- Consolidate NB ramp entry
- Reconstruct sidewalks and curb ramps
- Construct retaining wall and roundabout
- Install Landscaping



Proposed Improvements (East Side)
Manuel T Freitas Pkwy / Northbound Ramps / Redwood Hwy / Civic Center Dr





Matthew Korve, PE Task Order Manager

DURATION: ~3 MONTHS

WEST SIDE:

SB Bus Stop *Improvements*

Pedestrian Refuge

Traffic Signal **Foundations**

EAST SIDE:

Retaining Wall Median Removal Sidewalk

DETOURS:

No Vehicle Detours Pedestrians Routed via Shielded NB Redwood Hwy Slow Lane



Proposed Stage 1 Pedestrian Detour





DURATION: 55 HOURS

WEST SIDE:

Curb Ramps & Sidewalks

Traffic Signals

EAST SIDE:

Sidewalk

DETOURS:

SB Off-ramp and Loop On-ramp Closed

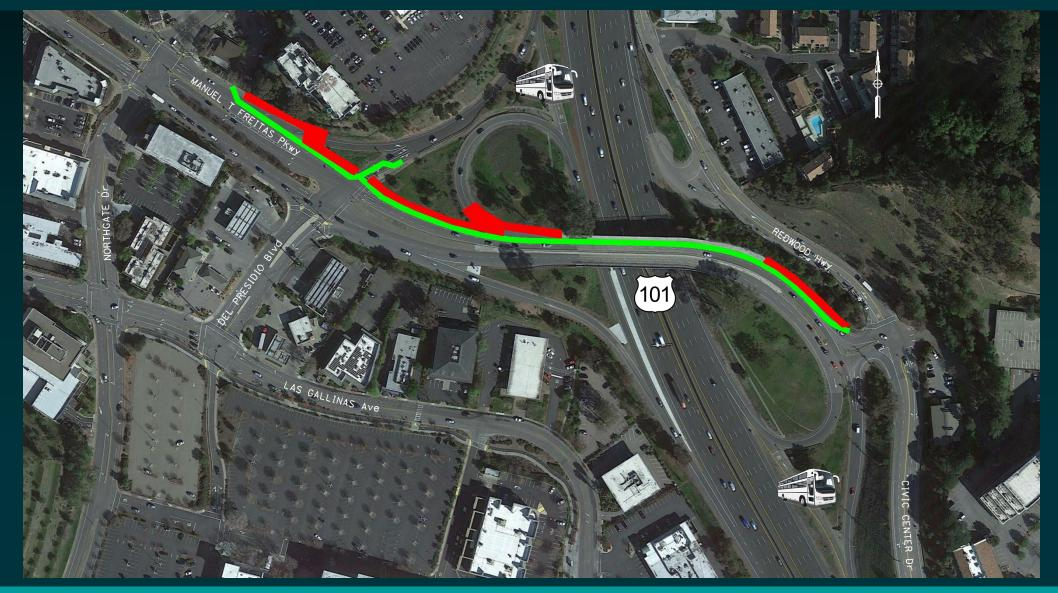
Off-ramp Traffic Diverted to San Pedro IC

Loop On-ramp Traffic Diverted to Northgate

Pedestrians Routed via Shielded WB MFP Slow Lane



Proposed Stage 2 Pedestrian Detour





DURATION: 55 HOURS

WEST SIDE:

Curb Ramps & Sidewalks

Traffic Signals

EAST SIDE:

Sidewalk

DETOURS:

SB Off-ramp and Loop On-ramp Closed

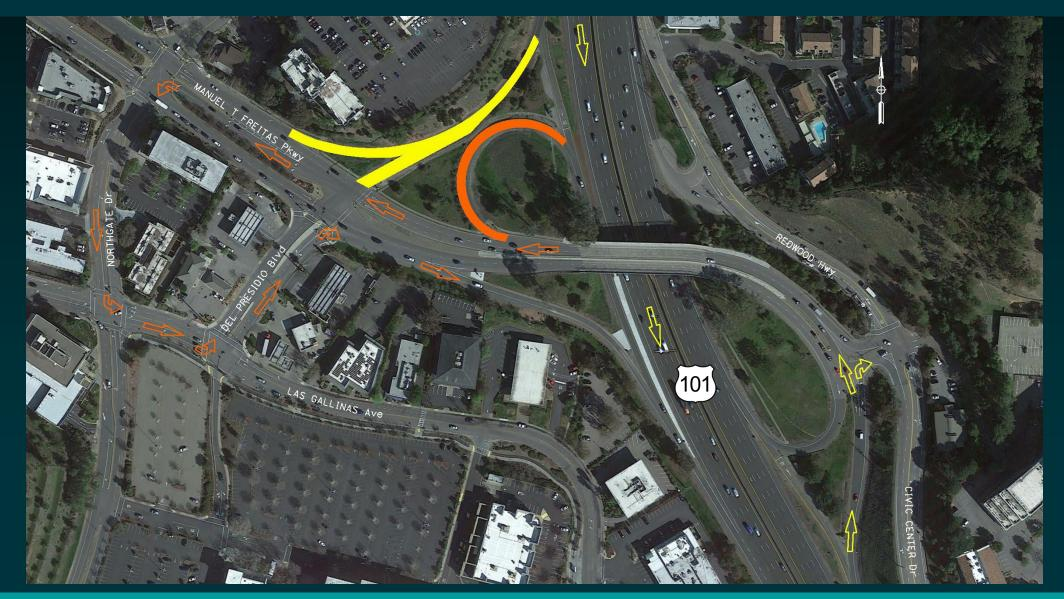
Off-ramp Traffic Diverted to San Pedro IC

Loop On-ramp Traffic Diverted to Northgate

Pedestrians Routed via Shielded WB MFP Slow Lane



Proposed Stage 2 Vehicle Detours





DURATION: ~2 MONTHS

WEST SIDE:

Complete

EAST SIDE:

Roundabout

NB Slip On-ramp

DETOURS:

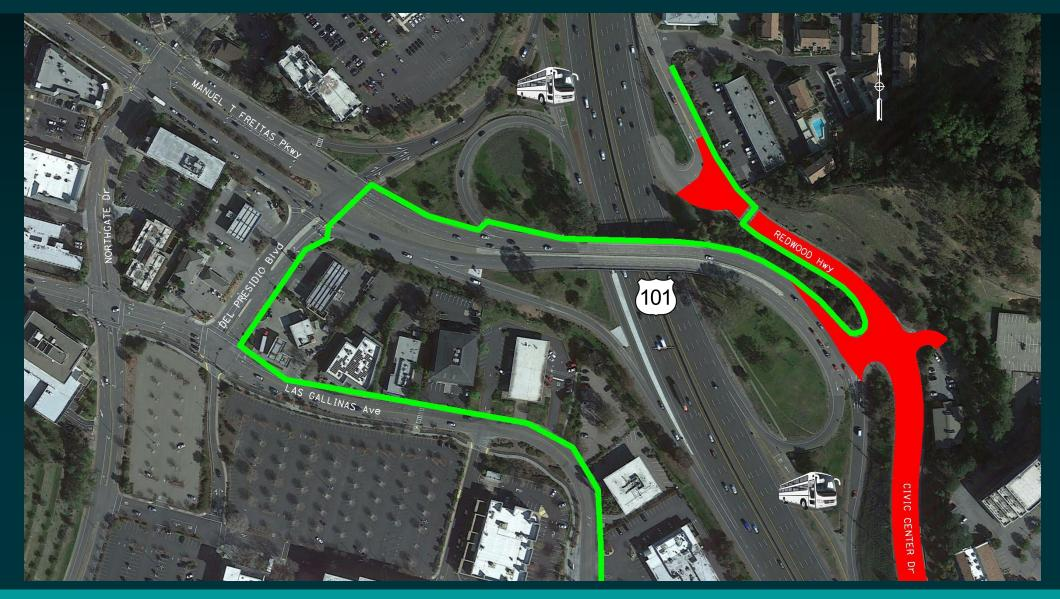
Redwood Hwy / Civic Center Dr Intersection Closed

Traffic Diverted to Smith Ranch IC or Merrydale OC

Pedestrians Routed **Around Construction** via Merrydale OC



Proposed Stage 3 Pedestrian Detour





DURATION: ~2 MONTHS

WEST SIDE:

Complete

EAST SIDE:

Roundabout

NB Slip On-ramp

DETOURS:

Redwood Hwy / Civic Center Dr Intersection Closed

Traffic Diverted to Smith Ranch IC or Merrydale OC

Pedestrians Routed **Around Construction** via Merrydale OC



Proposed Stage 3 Freeway Detours





DURATION: ~2 MONTHS

WEST SIDE:

Complete

EAST SIDE:

Roundabout

NB Slip On-ramp

DETOURS:

Redwood Hwy / Civic Center Dr Intersection Closed

Traffic Diverted to Smith Ranch IC or Merrydale OC

Pedestrians Routed Around Construction via Merrydale OC



Proposed Stage 3 Local Road Detours





DURATION: ~1 MONTH

WEST SIDE:

Complete

EAST SIDE:

NB Bus Stop Removal Median Extension Sidewalk

DETOURS:

No Vehicle Detours No Pedestrian Detours



Proposed Stage 4 No Detours







Thank

JOU