

Agenda Item No: 6.a

Meeting Date: March 21, 2022

SAN RAFAEL CITY COUNCIL AGENDA REPORT

Department: CITY ATTORNEY

Prepared by: Lisa Goldfien,

Assistant City Attorney

City Manager Approval:

18

TOPIC: 2021-2022 CITY COUNCIL REDISTRICTING PROCESS

SUBJECT: FOURTH PUBLIC HEARING ON EXISTING CITY COUNCIL DISTRICT LINES

AND POSSIBLE CHANGES; RESOLUTION ADJUSTING THE BOUNDARIES AND SELECTING A PREFERRED DISTRICT MAP OF THE CITY COUNCIL DISTRICTS IN ACCORDANCE WITH CALIFORNIA ELECTIONS CODE SECTIONS 21601-21609 AND SAN RAFAEL MUNICIPAL CODE SECTION

2.02.040

RECOMMENDATION:

Conduct the public hearing and, absent persuasive public comment to the contrary, select the current district map as the preferred district map, and MOVE:

to adopt a resolution, in the form attached to the staff report, approving the current district map for use beginning at the City's November 2022 election.

BACKGROUND:

On <u>April 16, 2018</u>, the City Council adopted <u>Ordinance No. 1956</u>, approving the move from at-large voting to "by-district" voting for council elections, in which each member of the Council must reside in a district and is elected only by the voters within that district, and approving the district map designated as "<u>Canal 3B</u>." The City's first general municipal election using the new City Council districts was held on November 3, 2020, for the City Council seats in District 1/South and 4/North. The first elections in Districts 2/West and 3/East will be held on November 8, 2022.

Even though the City created its four electoral districts only three years ago, Elections Code § 21621 requires that the redistricting process occur again following each federal decennial census to rebalance the districts' populations in light of the most recent data available. The most recent decennial census was conducted in 2020, and the Bureau released its "PL94-171" redistricting data on August 12, 2021. However, under changes to California law adopted in 2019, known as the FAIR MAPS Act, the City is required to use data from the California Statewide Database at UC Berkeley ("SWDB"), which "adjust the Census Bureau's data to account for legislatively-required reallocation of incarcerated felons within the

FOR CITY CLERK ONLY
Council Meeting:
Disposition:

SAN RAFAEL CITY COUNCIL AGENDA REPORT / Page: 2

State." (See Elec. Code § 21621(a)(2).) Those adjusted data were released on September 21, 2021, and a corrected version of the data was released on September 27, 2021.

At its meeting on July 19, 2021, the Council received a presentation regarding the redistricting process from the City's special counsel, Chris Skinnell of Nielsen Merksamer Parrinello Gross & Leoni, after which the Council approved the timeline for the redistricting process. At its September 13 meeting, the Council received a further presentation from Mr. Skinnell summarizing the legal rules governing the readjustment of district lines and the preliminary demographics of the existing districts based on the PL94-171 data.

Pursuant to the FAIR MAPS Act, the Council is required to conduct four public hearings, the first two of which focused on receiving feedback from the Council and the public regarding the current lines, and desired changes, and the City's communities of interest, and the last two of which are to focus on actual draft maps to readjust the Council districts.

At its meeting on November 15, 2021, the Council received updated information regarding the final "adjusted" demographics of the existing districts based on the SWDB data, after which the Council conducted its first duly-noticed public hearing to receive public testimony regarding the composition of the districts, especially communities of interest. At its meeting on January 18, 2022, the Council conducted the second duly-noticed public hearing to receive public testimony regarding the composition of the districts, especially communities of interest.

The Council conducted its first post-mapping public hearing (and third overall) on February 22, 2022, following a presentation of proposed mapping options by the City's demographer. This is the fourth required public hearing and the second post-mapping public hearing, following which it is proposed that the Council choose a final map. Although the original City Council districts were adopted by ordinance, the FAIR MAPS Act authorizes subsequent district boundary changes to be approved either by ordinance or by resolution.

The statutory deadline for completion of the redistricting process is April 17, 2022.

ANALYSIS:

At the meeting, the City's demographic consultant, Ms. Kristen Parks of National Demographics Corporation ("NDC"), will again present proposed draft maps to readjust the City Council district boundaries, and the Council will again be asked to conduct a public hearing to receive feedback from the public regarding the draft maps.

The following is a summary of the main substantive legal requirements for the redistricting process:

- 1) The districts must be "substantially equal" in population as defined by the Supreme Court.
- The districts must comply with the federal Voting Rights Act of 1965 (52 U.S.C. Sec. 10301 et seq.)
- 3) The districts must comply with constitutional restrictions on "racial gerrymandering."
- 4) Subject to the constitutional and federal law requirements noted in paragraphs (1) (3), voting districts must be established according to four statutory criteria, ranked in order of priority:
 - To the extent practicable, council districts shall be geographically contiguous. Areas that meet only at the points of adjoining corners are not contiguous.

SAN RAFAEL CITY COUNCIL AGENDA REPORT / Page: 3

Areas that are separated by water and not connected by a bridge, tunnel, or regular ferry service are not contiguous.

- To the extent practicable, the geographic integrity of any local neighborhood or local community of interest shall be respected in a manner that minimizes its division. A "community of interest" is a population that shares common social or economic interests that should be included within a single district for purposes of its effective and fair representation. Communities of interest do not include relationships with political parties, incumbents, or political candidates.
- Council district boundaries should be easily identifiable and understandable by residents. To the extent practicable, council districts shall be bounded by natural and artificial barriers, by streets, or by the boundaries of the city.
- To the extent practicable, and where it does not conflict with the preceding criteria in this subdivision, council districts shall be drawn to encourage geographical compactness in a manner that nearby areas of population are not bypassed in favor of more distant populations.

Third Required Public Hearing on February 22, 2022:

As discussed at the February 22 meeting, the current district lines comply with the first three criteria above, and they are contiguous, so if the City Council believes they adequately respect communities of interest, retention of the current lines would be an option. (See Attachment 3.a.)

NDC also prepared a second option for the Council to consider in light of the discussion at the previous meetings. That option, labeled the "NDC Minimal Change Map" begins with the current lines but makes discrete changes to reduce the population imbalance (to 5.55% compared to 8.53% under the current map). (See Attachment 3.b.)

At the time of the February 22 City Council meeting, no public draft maps had been submitted and no public comment was received, and following the public hearing the City Council members appeared to agree that since the current district map complies with all legal requirements, they did not yet see a need to change the current boundaries.

Fourth Required Public Hearing on March 21, 2022:

For this fourth public hearing, no public maps were received by the March 7 deadline, though one person submitted a comment requesting the unification of the Bret Harte neighborhood (Attachment 3). The demographer has concluded that the requested unification could be accomplished within the 10% population deviation, but it would dilute the community of interest that currently characterizes District 1. Therefore, staff has concluded that overall, this requested change would not best maintain the City's primary communities of interest.

Thus, for tonight's public hearing, the City Council still has only the current and the "NDC Minimal Change" maps to consider. Based on the proceedings to date, it appears that there is little interest on the part of the public or the City Council to alter the existing district boundaries. Therefore, unless the fourth public hearing generates requests for substantial changes to the district boundaries, staff recommends that the City Council vote to retain the current district map.

Once the City Council selects a preferred district map, the attached resolution will be finalized to refer specifically to and attach a copy of that map.

SAN RAFAEL CITY COUNCIL AGENDA REPORT / Page: 4

Online versions of the current map and the "NDC Minimal Change Map" that would allow a viewer to zoom in down to the street level are available on the City's redistricting website, under the "<u>Draft Maps</u>" tab.

The two maps have both been posted at least seven days in advance of the hearing, as required by the FAIR MAPS Act.

COMMUNITY OUTREACH:

As staff advised the Council at the prior meetings, the City has established a City redistricting website with all pertinent documents in both English and Spanish. It can be found at https://redistrictsanrafael.org/. By visiting that website, members of the public also had the option, until March 7, to submit proposed district maps for the Council's consideration, using either a paper mapping kit or online mapping tools. Staff also conducted additional outreach to interested community groups, media organizations, and other interested parties.

FISCAL IMPACT:

There is no fiscal impact from the recommended City Council action. Completion of the redistricting process will incur expenses of approximately \$50,000 in consulting attorney's fees and \$60,000 in consulting demographer's fees (including the online mapping tool), in addition to regular staff time. Sufficient funds have been included in the current budget to cover these expenses.

OPTIONS:

The City Council has the following options to consider on this matter:

- 1. Accept the information report on the proposed draft maps, conduct the fourth public hearing, select the current district map as the preferred map and adopt a Resolution approving its use beginning at the City's November 2022 election, as recommended by staff.
- 2. Accept the information report on the proposed draft maps, conduct the fourth public hearing, select the "NDC Minimal Change Map" as the preferred map and adopt a Resolution approving its use beginning at the City's November 2022 election.
- 3. Hold the fourth public hearing but do not select a preferred map. In this case a fifth public hearing will be scheduled for the April 4, 2022 City Council meeting, at which time action must be taken to comply with the statutory deadline of April 17, 2022.

RECOMMENDED ACTION:

Conduct the public hearing and, absent persuasive public comment to the contrary, select the current district map as the preferred district map, and MOVE:

to adopt a resolution, in the form attached to the staff report, approving the current district map for use beginning at the City's November 2022 election.

ATTACHMENTS:

- 1. PowerPoint Presentation
- 2. Draft Resolution adopting (preferred) final map
 - a. Exhibit A to Resolution: Either
 - i. Current District Map, or
 - ii. NDC Minimal Change Map
- 3. Public correspondence

City of San Rafael



Redistricting Public Hearing #4

National Demographics Corporation



San Rafael's Transition to Districts

Date	Event	
November 10, 2017	City received letter alleging violation of the <u>California</u> <u>Voting Rights Act</u> (CVRA)	
January 16, 2018	Council passed resolution to change to district elections	- Districting
April 16, 2018	Council adopted district map	
November 3, 2020	Elections for Districts 1 & 4	
2021 - 2022	Districts must be redrawn to reflect 2020 Census data	← Redistricting



Redistricting Timeline

Date	Event
August 12, 2021	Release of 2020 Census data
September 27, 2021	Release of California's official redistricting data
November 15, 2021	Public Hearing #1
January 18, 2022	Public Hearing #2
February 22, 2022	Public Hearing #3
March 21, 2022	Public Hearing #4
April 17, 2022	Legal deadline for Council to adopt redistricting plan
November 8, 2022	First election with new map



Legal Criteria for Redistricting

Federal Law

- ✓ Ensure equal population*
- ✓ Comply with federal Voting Rights Act
- ✓ Avoid racial gerrymandering
- * Total population deviation < 10%

California Law

- 1. Ensure geographic contiguity
- Minimize division of neighborhoods
 "communities of interest"
- 3. Create easily identifiable boundaries
- 4. Maintain compactness
- ✓ Do not "favor or discriminate against a political party"

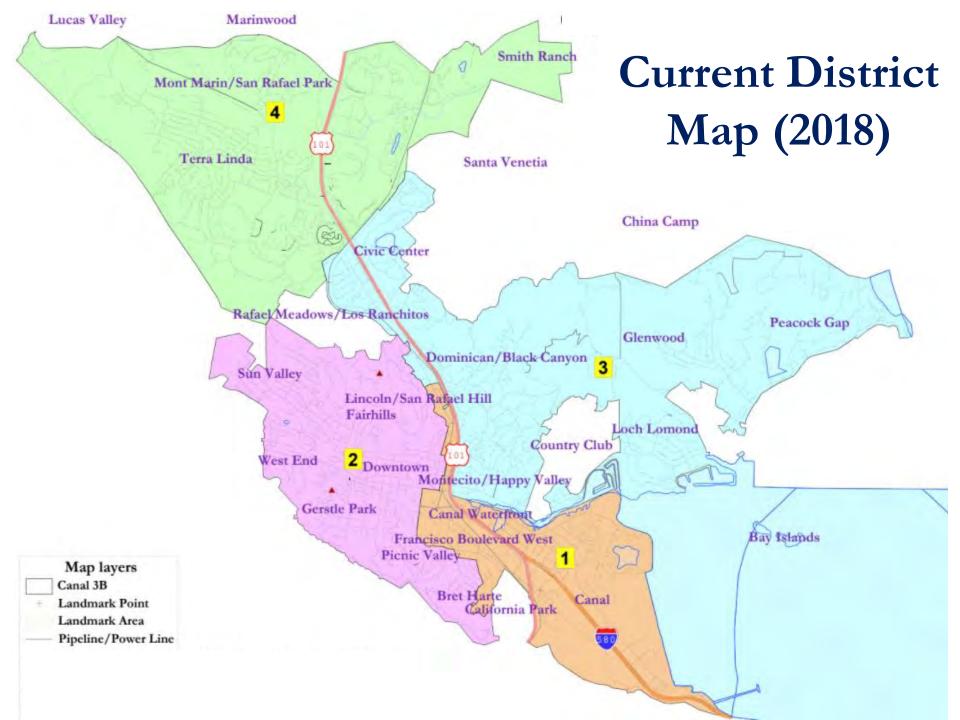
Traditional Criteria

May include:

- Preserve core
 of existing
 districts
- Minimize changes to election cycles

Do not bypass a nearby population to take in a more distant population





✓ Current Districts Are Pop. Balanced

	1	2	3	4	Total	
2020	2020 Census (Adjusted)	14,853	15,732	14,720	16,028	61,333
	Deviation from ideal	-480	399	-613	695	1,308
	% Deviation	-3.13%	2.60%	-4.00%	4.53%	8.53%
	% Hisp	80%	21%	21%	18%	34%
2020 Total Dan	% NH White	12%	65%	64%	64%	52%
2020 Total Pop	% NH Black	1%	2%	2%	2%	2%
	% Asian-American	5%	7%	9%	12%	8%
	Total	4,296	10,843	10,421	10,843	36,403
	% Hisp	42%	7%	10%	9%	12%
Citizen Voting Age Pop	% NH White	41%	84%	76%	80%	75%
7.9000	% NH Black	3%	3%	3%	1%	3%
	% Asian/Pac.Isl.	13%	5%	9%	8%	8%

Calculating Population Deviation

Ideal district size = 15,333

- Calculated by dividing the total population by the number of districts
- 61,333/4 = 15,333.25

Total deviation = 1,308

- Calculated by subtracting the smallest district's population from the largest district's population
- D4 (16,028) D3 (14,720) = 1,308

Total deviation % = 8.53%

- Calculated by subtracting the smallest district's deviation from the largest district's deviation
- D4(4.53) D3(-4.00) = 8.53%



Defining "Communities of Interest"

Under California Elections Code, "community of interest" has a specific definition in the context of redistricting:



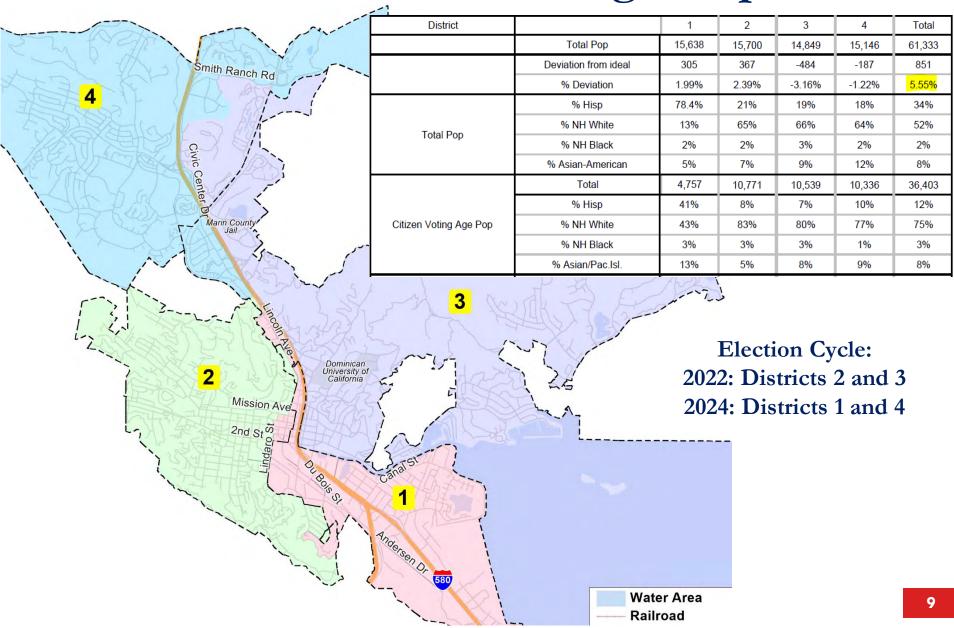
A "community of interest" is a population that shares common social or economic interests that should be included <u>within a single district</u> for purposes of its effective and fair representation.



Definitions of "communities of interest" do **not** include relationships with political parties, incumbents, or political candidates.



NDC Minimal Change Map



Share Your Thoughts



The Redistricting Process

Every 10 years, local governments use new data from the Census to redraw their district lines to reflect how local populations have changed. State law requires cities and counties to engage communities in the redistricting process by holding public hearings and doing public outreach, including to underrepresented and non-English-speaking communities. The City of San Rafael is asking for your help to plan, draw, and redivide new City districts.

The finalized maps that you will help us create will define the four City of San Rafael district borders, and these districts will impact how you elect your Council Members for the next 10 years.

Our primary goal when developing election districts is to draw lines that respect neighborhoods, history and geographical elements. So we want to know: What do you consider the boundaries of your neighborhood?

How to participate?

Share your specific thoughts, draw a map, or attend an upcoming workshop to get involved!

- Submit written testimony about the process or a specific map on our contact page.
- Click here to see the calendar of workshops and public hearings at which you can speak about the process or a specific map.
- <u>Click here</u> for information on drawing and submitting maps.





R	ES	OL	UT	ION	NO.	

A RESOLUTION OF THE CITY OF SAN RAFAEL ADJUSTING THE BOUNDARIES AND SELECTING A PREFERRED DISTRICT MAP OF THE CITY COUNCIL DISTRICTS IN ACCORDANCE WITH CALIFORNIA ELECTIONS CODE SECTIONS 21601-21609 AND SAN RAFAEL MUNICIPAL CODE SECTION 2.02.040

WHEREAS, in 2018 the City Council of San Rafael adopted Ordinance No. 1956, approving the change of the City's electoral system from an at-large to a "by-district" electoral system with a separately elected mayor; and

WHEREAS, the districts adopted thereby were used for the first time at the 2020 elections; and

WHEREAS, California Elections Code section 21621 requires each charter city that uses by-district elections to readjust those district boundaries in the year following the release of a new Census, to ensure compliance with constitutional equal population requirements; and

WHEREAS, the United States Supreme Court has held that a "total deviation" under 10% is presumptively constitutional; and

WHEREAS, the existing council districts have a "total deviation" of population between the districts of 8.53% based on the 2020 Census; and

WHEREAS, under changes to state law adopted by the Legislature in 2019 there are additional criteria that electoral districts must comply with, including contiguity, minimizing division of neighborhoods and communities of interest to the extent possible, following easily understandable boundaries to the extent possible, and encouraging the compactness of population to the extent practicable; and

WHEREAS, the City has retained an experienced redistricting/demographic consulting firm, National Demographics Corporation ("NDC"), and experienced legal counsel, Nielsen Merksamer, to advise it on the process of preparing a revised district plan; and

WHEREAS, on July 19, 2021, the City Council received a presentation from the City's retained special voting rights counsel regarding the redistricting process, after which the Council approved a detailed timeline and work plan for the redistricting process; and

WHEREAS, the Census Bureau belatedly released the 2020 "Public Law 94-171" ("PL94-171") redistricting data files on August 12, 2021; and

WHEREAS, on September 13, 2021, the City's special counsel provided the City Council with an additional presentation summarizing the legal rules governing the

readjustment of district lines and the preliminary demographics of the existing districts based on the PL94-171 data; and

- **WHEREAS,** the California Statewide Database ("SWDB") released an "adjusted" version of the Census redistricting data on September 21, 2021, as required by state law, and a corrected version of those adjusted data on September 27, 2021; and
- WHEREAS, on November 15, 2021, the City Council received updated information regarding the final "adjusted" demographics of the existing districts based on the SWDB data, after which the Council conducted its first duly-noticed public hearing to receive public testimony regarding the composition of the districts, especially communities of interest; and
- **WHEREAS,** on January 18, 2022, the City Council conducted a second dulynoticed public hearing at its regular council meeting to receive public testimony regarding the composition of the districts and instructed its consultants to prepare draft maps for consideration at future public hearings; and
- WHEREAS, on February 22, 2022, NDC presented two draft council district plans to the City Council—both of which were prepared according to the criteria set forth in state law—one showing the existing lines, which, as noted above, remain population-balanced, and another "Minimal Change" plan that preserves the communities of interest identified during the 2018 district process; and
- **WHEREAS,** following the demographic consultant's presentation on February 22 the City Council conducted a third duly-noticed public hearing to receive public input regarding the draft maps; and
- **WHEREAS,** on March 21, 2022, the City Council conducted a fourth duly-noticed public hearing regarding the draft maps; and
- **WHEREAS**, throughout this process the City has maintained a detailed redistricting website as required by law, https://redistrictsanrafael.org/; and
- **WHEREAS,** the City has provided notices and other materials in Spanish, and has provided translation services upon request; and
- **WHEREAS,** the City has engaged in good-faith public outreach to community groups and other interested parties as required by law; and
- **WHEREAS,** the City made available to the public paper and online mapping tools to permit them to submit draft maps if so desired;
- **WHEREAS**, the City Council has considered all public comments on the proposed council district plans; and

WHEREAS, the Council believes that the districts contained in [the Existing (2018) map/the "Minimum Change" map] (the "Preferred Map"), incorporated herein, would best serve the interests of the City and the public at large; and

WHEREAS, the populations in the proposed districts of the Preferred Map are substantially equal in compliance with legal requirements; and

WHEREAS, Section 2 of the Voting Rights Act, 52 U.S.C. § 10301, prohibits the use of any voting qualification, or prerequisite to voting, or standard, practice, or procedure in a manner which results in a denial or abridgement of the right of any citizen of the United States to vote on account of race or color, and the Preferred Map complies with section 2 of the Voting Rights Act; and

WHEREAS, the Preferred Map is drawn is geographically contiguous; and

WHEREAS, the Preferred Map seeks to minimize the division of communities of interest and neighborhoods to the extent possible; and

WHEREAS, the Preferred Map uses easily understandable boundaries, like streets, natural and artificial barriers, and the boundaries of the City, to the extent possible; and

WHEREAS, the Preferred Map is drawn to encourage geographical compactness to the extent practicable;

NOW, THEREFORE, the City Council of San Rafael does hereby resolve, declare, and determine as follows:

DIVISION 1: FINDINGS AND DETERMINATIONS.

All of the recitals set forth above are true and correct, and the City Council so finds and determines.

DIVISION 2: ADOPTION OF NEW COUNCIL DISTRICT MAP.

Pursuant to California Elections Code section 21601 and San Rafael Municipal Code section 2.02.040, the City Council prefers the district boundaries in [the Existing (2018) map/the "Minimum Change" map], attached hereto as Exhibit "A" and incorporated herein by this reference; believes that its adoption would best serve the public interest of the City's residents and voters; and by this resolution hereby adopts the district boundaries in that Preferred Map for use at the City's November 2022 election and subsequent elections until a further re-alignment is required pursuant to Elections Code section 21601 and San Rafael Municipal Code section 2.02.040, following the release of the 2030 Census.

DIVISION 3: IMPLEMENTATION.

- 1. The City Manager and/or designee shall take all actions necessary to notify the Marin County Registrar's Office of the Council's determination forthwith and provide whatever assistance may be required by the Registrar's Office to implement the new district lines.
- 2. Because the new district plan may contain technical anomalies caused by errors in the 2020 Census line files that do not substantively affect the populations in the districts, the district boundaries, or the intent of this Resolution, which anomalies are not revealed until implementation begins, the City Manager and/or designee is authorized to make technical emendations to the new plan that do not substantively affect the populations in the districts, the district boundaries, or the intent of this Resolution, and shall advise the City Council of any such emendations that are found to be required in plan implementation by the County Registrar's Office.
- 3. The City Manager shall consult with legal counsel and/or the City's demographic consultant as necessary to resolve any legal or technical issues necessary to give effect to this Resolution.

DIVISION 4: CEQA COMPLIANCE.

The City Council finds that the proposed realignment of the existing council district map is exempt from the requirements of the California Environmental Quality Act (CEQA) pursuant to Title 14 of the California Code of Regulations, Section 15061(b)(3) in that it is not a project which has the potential for causing a significant effect on the environment

DIVISION 5: CONFLICTING MEASURES.

To the extent that the terms and provisions of this Resolution may be inconsistent or in conflict with the terms or conditions of any prior City ordinance, motion, resolution, rule or regulation governing the same subject, the terms of this Resolution shall prevail with respect to the subject matter thereof.

DIVISION 6: INTERPRETATION.

In interpreting this Resolution or resolving any ambiguity, this Resolution shall be interpreted in a manner that effectively accomplishes its stated purposes.

DIVISION 7: SEVERABILITY

If any section, subsection, subdivision, sentence, clause, phrase, or portion of this Resolution, is for any reason held to be invalid or unconstitutional by the decision of any court of competent jurisdiction, such decision shall not affect the validity of the remaining portions of this Resolution. The City Council of the City of San Rafael hereby declares that it would have adopted this Resolution, and each section, subsection, subdivision, sentence, clause, phrase, or portion thereof, irrespective of the fact that anyone or more

sections,	subsections,	subdivisions,	sentences,	clauses,	phrases,	or	portions	thereof	be
declared	invalid or und	constitutional.							

I, LINDSAY LARA, City Clerk of the City of San Rafael, hereby certify that the foregoing resolution was duly and regularly introduced and adopted at a regular meeting of the Council of said City held on the 21st day of March 2022, by the following vote:

AYES:

COUNCIL MEMBERS:

NOES: COUNCIL MEMBERS:

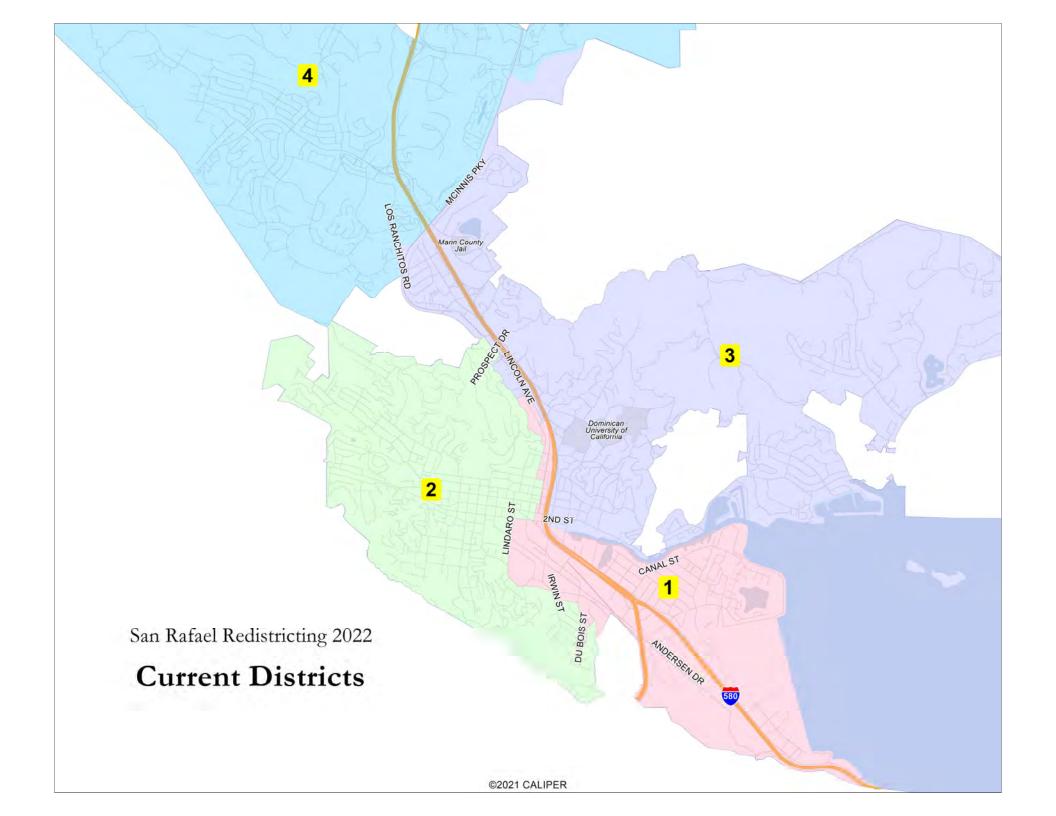
ABSENT: COUNCIL MEMBERS:

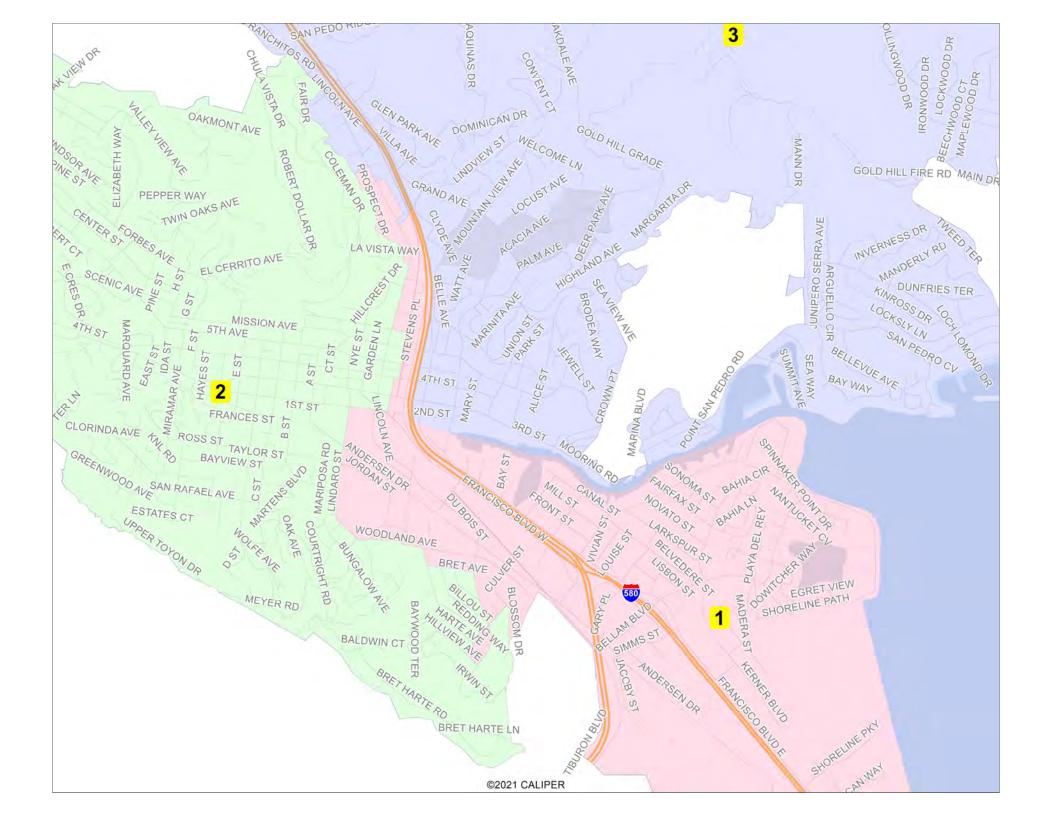
Lindsay Lara, City Clerk

Attachment:
Exhibit A ([the Existing (2018) map/the "Minimum Change" map])

Exhibit A to Resolution No.

(Map of City Council Districts - 2020 Census)





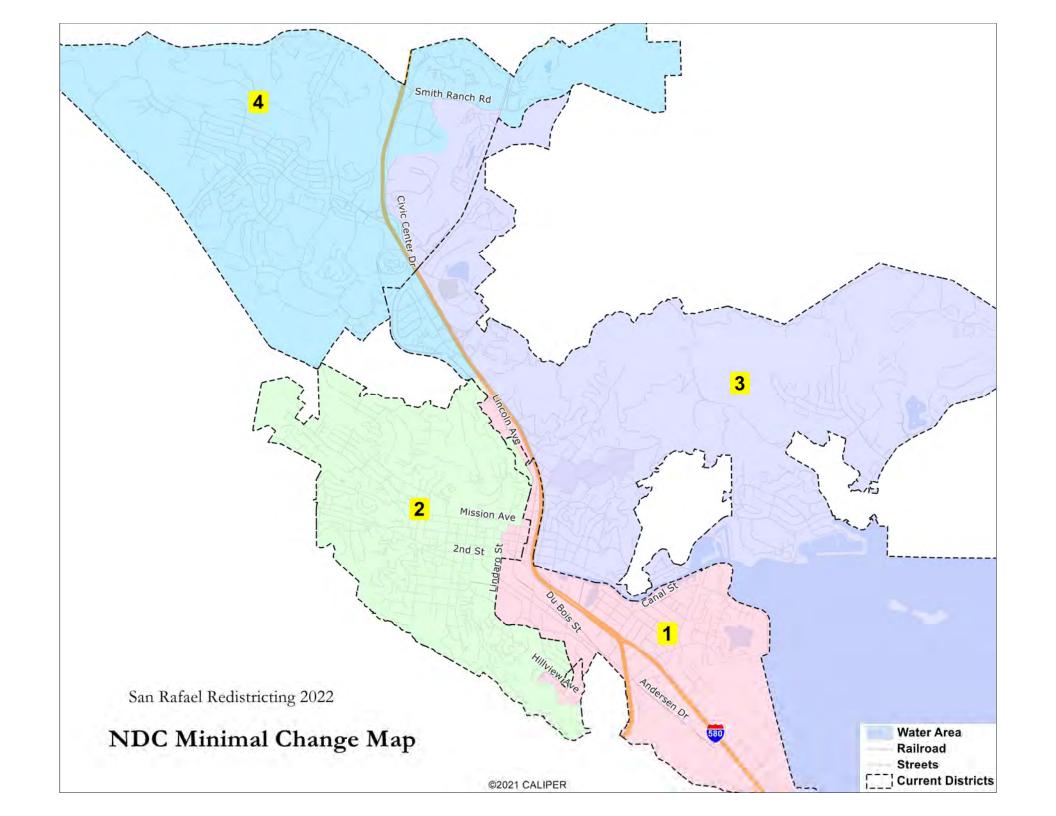
	Current	Districts				
District		1	2	3	4	Tota
	Total Pop	14,853	15,732	14,720	16,028	61,33
	Deviation from ideal	-480	399	-613	695	1,308
	% Deviation	-3.13%	2.60%	-4.00%	4.53%	8.53%
	% Hisp	79.8%	21%	21%	18%	34%
T. 10	% NH White	12%	65%	64%	64%	52%
Total Pop	% NH Black	1%	2%	2%	2%	2%
	% Asian-American	5%	7%	9%	12%	8%
	Total	4,296	10,843	10,421	10,843	36,40
	% Hisp	42%	7%	10%	9%	12%
Citizen Voting Age Pop	% NH White	41%	84%	76%	80%	75%
	% NH Black	3%	3%	3%	1%	3%
	% Asian/Pac.Isl.	13%	5%	9%	8%	8%
	Total	3,340	10,501	9,653	10,440	33,93
	% Latino est.	33%	7%	7%	7%	10%
	% Spanish-Surnamed	30%	7%	7%	6%	9%
Voter Registration	% Asian-Surnamed	10%	3%	4%	4%	4%
(Nov 2020)						_
	% Filipino-Surnamed	1%	1%	1%	1%	1%
	% NH White est.	54%	85%	86%	87%	83%
	% NH Black	3%	3%	2%	1%	2%
	Total	2,637	9,288	8,610	9,231	29,70
	% Latino est.	30%	7%	6%	6%	9%
Voter Turnout	% Spanish-Surnamed	28%	6%	6%	6%	8%
(Nov 2020)	% Asian-Surnamed	10%	3%	4%	4%	4%
	% Filipino-Surnamed	1%	1%	1%	1%	1%
	% NH White est.	56%	86%	87%	87%	849
	% NH Black	3%	3%	2%	1%	2%
	Total	1,858	7,801	7,233	7,691	24,58
	% Latino est.	22%	5%	6%	5%	7%
	% Spanish-Surnamed	21%	5%	5%	5%	6%
Voter Turnout (Nov 2018)	% Asian-Surnamed	8%	3%	3%	4%	4%
(/	% Filipino-Surnamed	1%	0%	1%	1%	1%
	% NH White est.	64%	88%	88%	89%	86%
	% NH Black est.	3%	2%	2%	1%	2%
ACS Pop. Est.	Total	15,353	14,193	13,721	15,632	58,89
	age0-19	37%	17%	20%	23%	25%
Age	age20-60	54%	57%	44%	47%	50%
·	age60plus	9%	25%	36%	31%	259
	immigrants	48%	18%	19%	22%	279
Immigration	naturalized	17%	38%	63%	48%	349
	english	25%	82%	76%	72%	649
	spanish	67%	12%	11%	11%	25%
Language spoken at home	asian-lang	4%	2%	5%	5%	4%
Zanguago oponem ar nome	asiai i-iai iy			8%	12%	7%
	other lang			0 /0		_
Longuago Flyeney	other lang	3%	4%	001	400/	400
Language Fluency	Speaks Eng. "Less than Very Well"	48%	7%	9%	12%	
Language Fluency Education	Speaks Eng. "Less than Very Well" hs-grad	48% 32%	7% 29%	28%	25%	289
	Speaks Eng. "Less than Very Well" hs-grad bachelor	48% 32% 12%	7% 29% 37%	28% 34%	25% 34%	289 319
Education (among those age 25+)	Speaks Eng. "Less than Very Well" hs-grad bachelor graduatedegree	48% 32% 12% 8%	7% 29% 37% 22%	28% 34% 24%	25% 34% 29%	28% 31% 22%
Education (among those age 25+)	Speaks Eng. "Less than Very Well" hs-grad bachelor graduatedegree child-under18	48% 32% 12% 8% 51%	7% 29% 37% 22% 22%	28% 34% 24% 23%	25% 34% 29% 27%	28% 31% 22% 29%
Education (among those age 25+)	Speaks Eng. "Less than Very Well" hs-grad bachelor graduatedegree child-under18 employed	48% 32% 12% 8% 51% 73%	7% 29% 37% 22% 22% 71%	28% 34% 24% 23% 57%	25% 34% 29% 27% 62%	289 319 229 299 669
Education (among those age 25+)	Speaks Eng. "Less than Very Well" hs-grad bachelor graduatedegree child-under18	48% 32% 12% 8% 51%	7% 29% 37% 22% 22%	28% 34% 24% 23%	25% 34% 29% 27%	289 319 229 299 669
Education (among those age 25+)	Speaks Eng. "Less than Very Well" hs-grad bachelor graduatedegree child-under18 employed	48% 32% 12% 8% 51% 73%	7% 29% 37% 22% 22% 71%	28% 34% 24% 23% 57%	25% 34% 29% 27% 62%	289 319 229 299 669 139
Education (among those age 25+)	Speaks Eng. "Less than Very Well" hs-grad bachelor graduatedegree child-under18 employed income 0-25k	48% 32% 12% 8% 51% 73% 20%	7% 29% 37% 22% 22% 71% 12%	28% 34% 24% 23% 57% 14%	25% 34% 29% 27% 62% 11%	289 319 229 299 669 139
Education (among those age 25+) Child in Household Pct of Pop. Age 16+	Speaks Eng. "Less than Very Well" hs-grad bachelor graduatedegree child-under18 employed income 0-25k income 25-50k	48% 32% 12% 8% 51% 73% 20% 24%	7% 29% 37% 22% 22% 71% 12% 17%	28% 34% 24% 23% 57% 14%	25% 34% 29% 27% 62% 11%	28% 31% 22% 29% 66% 13% 16%
Education (among those age 25+) Child in Household Pct of Pop. Age 16+	Speaks Eng. "Less than Very Well" hs-grad bachelor graduatedegree child-under18 employed income 0-25k income 25-50k income 50-75k	48% 32% 12% 8% 51% 73% 20% 24% 21%	7% 29% 37% 22% 22% 71% 12% 17% 12%	28% 34% 24% 23% 57% 14% 14%	25% 34% 29% 27% 62% 11% 11%	28% 31% 22% 29% 66% 13% 16% 13% 36%
Education (among those age 25+) Child in Household Pct of Pop. Age 16+	Speaks Eng. "Less than Very Well" hs-grad bachelor graduatedegree child-under18 employed income 0-25k income 25-50k income 50-75k income 75-200k	48% 32% 12% 8% 51% 73% 20% 24% 21% 25%	7% 29% 37% 22% 22% 71% 12% 17% 12% 38%	28% 34% 24% 23% 57% 14% 14% 8% 36%	25% 34% 29% 27% 62% 11% 11% 40%	28% 31% 22% 29% 66% 13% 16% 13% 36% 22%
Education (among those age 25+) Child in Household Pct of Pop. Age 16+ Household Income	Speaks Eng. "Less than Very Well" hs-grad bachelor graduatedegree child-under18 employed income 0-25k income 25-50k income 50-75k income 75-200k income 200k-plus	48% 32% 12% 8% 51% 73% 20% 24% 21% 25% 10%	7% 29% 37% 22% 22% 71% 12% 17% 12% 38% 22%	28% 34% 24% 23% 57% 14% 14% 8% 36% 28%	25% 34% 29% 27% 62% 11% 11% 40% 23%	19% 28% 31% 22% 29% 66% 13% 16% 36% 22% 56% 44%
Education (among those age 25+) Child in Household Pct of Pop. Age 16+	Speaks Eng. "Less than Very Well" hs-grad bachelor graduatedegree child-under18 employed income 0-25k income 25-50k income 50-75k income 75-200k income 200k-plus single family	48% 32% 12% 8% 51% 73% 20% 24% 21% 25% 10% 30%	7% 29% 37% 22% 22% 71% 12% 17% 12% 38% 22% 53%	28% 34% 24% 23% 57% 14% 14% 8% 36% 28% 74%	25% 34% 29% 27% 62% 11% 11% 40% 23% 60%	28% 31% 22% 29% 66% 13% 16% 13% 36% 22%

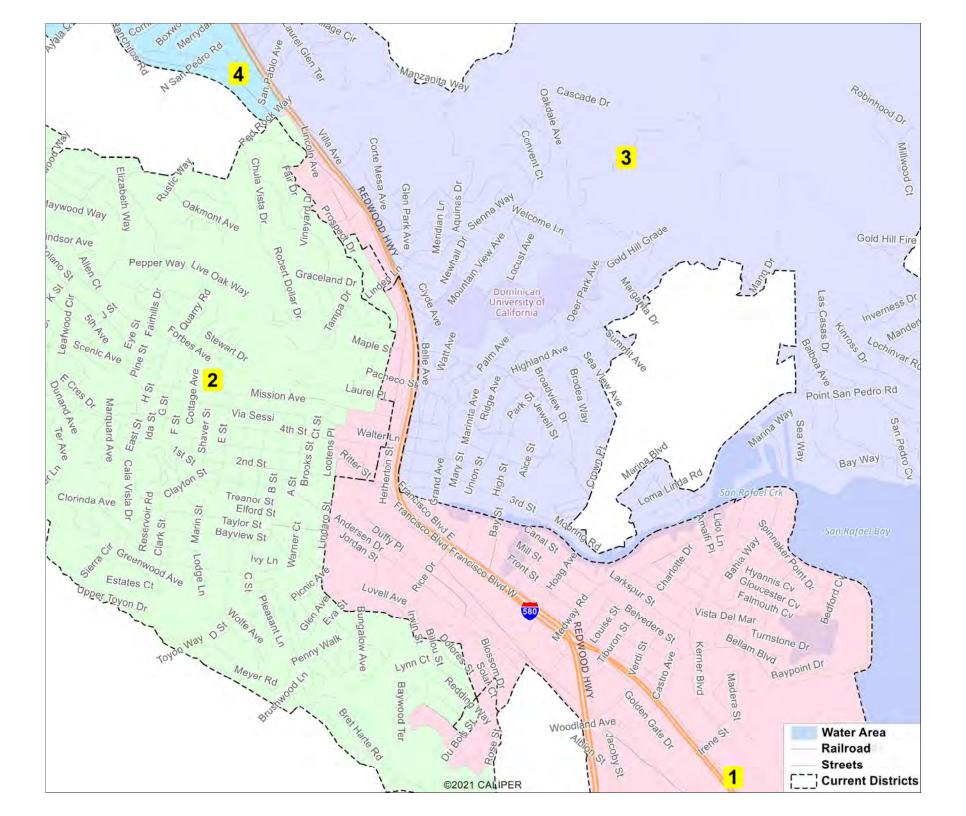
Total population data from the 2020 Decennial Census.

Sumame-based Voter Registration and Turnout data from the California Statewide Database.

Latino voter registration and turnout data are Spanish-surname counts adjusted using Census Population Department undercount estimates. NH White and NH Black registration and turnout counts estimated by NDC. Citizen Voting Age Pop., Age, Immigration, and other demographics from the 2015-2019 American Community Survey and Special Tabulation 5-year data.







	NDC Minim	nal Chan	ige			
District		1	2	3	4	Total
	Total Pop	15,638	15,700	14,849	15,146	61,333
	Deviation from ideal	305	367	-484	-187	851
	% Deviation	1.99%	2.39%	-3.16%	-1.22%	5.55%
	% Hisp	78.4%	21%	19%	18%	34%
T. 15	% NH White	13%	65%	66%	64%	52%
Total Pop	% NH Black	2%	2%	3%	2%	2%
	% Asian-American	5%	7%	9%	12%	8%
	Total	4,757	10,771	10,539	10,336	36,403
	% Hisp	41%	8%	7%	10%	12%
Citizen Voting Age Pop	% NH White	43%	83%	80%	77%	75%
	% NH Black	3%	3%	3%	1%	3%
	% Asian/Pac.Isl.	13%	5%	8%	9%	8%
	Total	3,738	10,355	10,006	9,835	33,934
	% Latino est.	30%	7%	7%	7%	10%
	% Spanish-Surnamed	28%	7%	6%	6%	9%
Voter Registration	% Asian-Surnamed	10%		4%	4%	4%
(Nov 2020)			3%			
	% Filipino-Surnamed	1%	1%	1%	1%	1%
	% NH White est.	55%	86%	87%	87%	83%
	% NH Black	4%	3%	2%	1%	2%
	Total	2,957	9,179	8,887	8,743	29,766
	% Latino est.	28%	7%	6%	7%	9%
Voter Turnout	% Spanish-Surnamed	26%	6%	6%	6%	8%
(Nov 2020)	% Asian-Surnamed	10%	3%	3%	4%	4%
	% Filipino-Surnamed	1%	1%	1%	1%	1%
	% NH White est.	58%	86%	87%	87%	84%
	% NH Black	3%	2%	2%	1%	2%
	Total	2,084	7,721	7,433	7,345	24,583
	% Latino est.	20%	6%	5%	5%	7%
	% Spanish-Surnamed	19%	5%	5%	5%	6%
Voter Turnout (Nov 2018)	% Asian-Surnamed	8%	3%	3%	4%	4%
(/	% Filipino-Surnamed	1%	1%	1%	1%	1%
	% NH White est.	66%	88%	89%	89%	86%
	% NH Black est.	3%	2%	2%	1%	2%
ACS Pop. Est.	Total	16,077	14,087	13,938	14,795	58,89
	age0-19	36%	18%	20%	23%	25%
Age	age20-60	54%	57%	46%	45%	50%
•	age60plus	10%	26%	34%	32%	25%
	immigrants	47%	18%	19%	23%	27%
Immigration	naturalized	17%	39%	60%	49%	34%
			****	****	71%	64%
	english	27%	82%	78%		
	english spanish	27% 65%	82% 12%	78% 8%		
_anguage spoken at home	spanish	65%	12%	8%	13%	25%
_anguage spoken at home	spanish asian-lang	65% 4%	12% 2%	8% 5%	13% 5%	25% 4%
	spanish asian-lang other lang	65% 4% 3%	12% 2% 4%	8% 5% 9%	13% 5% 11%	25% 4% 7%
Language spoken at home	spanish asian-lang other lang Speaks Eng. "Less than Very Well"	65% 4% 3% 46%	12% 2% 4% 7%	8% 5% 9% 8%	13% 5% 11% 12%	25% 4% 7% 19%
	spanish asian-lang other lang Speaks Eng. "Less than Very Well" hs-grad	65% 4% 3% 46% 32%	12% 2% 4% 7% 29%	8% 5% 9% 8% 26%	13% 5% 11% 12% 26%	25% 4% 7% 19% 28%
Language Fluency	spanish asian-lang other lang Speaks Eng. "Less than Very Well" hs-grad bachelor	65% 4% 3% 46% 32% 14%	12% 2% 4% 7% 29% 38%	8% 5% 9% 8% 26% 36%	13% 5% 11% 12% 26% 32%	25% 4% 7% 19% 28% 31%
Language Fluency Education (among those age 25+)	spanish asian-lang other lang Speaks Eng. "Less than Very Well" hs-grad bachelor graduatedegree	65% 4% 3% 46% 32% 14% 9%	12% 2% 4% 7% 29% 38% 22%	8% 5% 9% 8% 26% 36% 25%	13% 5% 11% 12% 26% 32% 29%	25% 4% 7% 19% 28% 31% 22%
Language Fluency Education (among those age 25+) Child in Household	spanish asian-lang other lang Speaks Eng. "Less than Very Well" hs-grad bachelor graduatedegree child-under18	65% 4% 3% 46% 32% 14% 9% 48%	12% 2% 4% 7% 29% 38% 22%	8% 5% 9% 8% 26% 36% 25% 24%	13% 5% 11% 12% 26% 32% 29% 27%	25% 4% 7% 19% 28% 31% 22% 29%
Language Fluency Education (among those age 25+)	spanish asian-lang other lang Speaks Eng. "Less than Very Well" hs-grad bachelor graduatedegree child-under18 employed	65% 4% 3% 46% 32% 14% 9% 48% 73%	12% 2% 4% 7% 29% 38% 22% 71%	8% 5% 9% 8% 26% 36% 25% 24% 60%	13% 5% 11% 12% 26% 32% 29% 27% 59%	25% 4% 7% 19% 28% 31% 22% 66%
Language Fluency Education (among those age 25+) Child in Household	spanish asian-lang other lang Speaks Eng. "Less than Very Well" hs-grad bachelor graduatedegree child-under18 employed income 0-25k	65% 4% 3% 46% 32% 14% 9% 48% 73% 20%	12% 2% 4% 7% 29% 38% 22% 22% 71% 12%	8% 5% 9% 8% 26% 36% 25% 24% 60% 9%	13% 5% 11% 12% 26% 32% 29% 27% 59%	25% 4% 7% 19% 28% 31% 22% 66% 13%
Language Fluency Education (among those age 25+) Child in Household	spanish asian-lang other lang Speaks Eng. "Less than Very Well" hs-grad bachelor graduatedegree child-under18 employed	65% 4% 3% 46% 32% 14% 9% 48% 73%	12% 2% 4% 7% 29% 38% 22% 71%	8% 5% 9% 8% 26% 36% 25% 24% 60%	13% 5% 11% 12% 26% 32% 29% 27% 59%	25% 4% 7% 19% 28% 31% 22% 66% 13%
Language Fluency Education (among those age 25+) Child in Household	spanish asian-lang other lang Speaks Eng. "Less than Very Well" hs-grad bachelor graduatedegree child-under18 employed income 0-25k	65% 4% 3% 46% 32% 14% 9% 48% 73% 20%	12% 2% 4% 7% 29% 38% 22% 22% 71% 12%	8% 5% 9% 8% 26% 36% 25% 24% 60% 9%	13% 5% 11% 12% 26% 32% 29% 27% 59%	25% 4% 7% 19% 28% 31% 22% 29% 66% 13%
Language Fluency Education (among those age 25+) Child in Household Pct of Pop. Age 16+	spanish asian-lang other lang Speaks Eng. "Less than Very Well" hs-grad bachelor graduatedegree child-under18 employed income 0-25k income 25-50k	65% 4% 3% 46% 32% 14% 9% 48% 73% 20% 24%	12% 2% 4% 7% 29% 38% 22% 71% 12% 16%	8% 5% 9% 8% 26% 36% 25% 24% 60% 9%	13% 5% 11% 12% 26% 32% 29% 27% 59% 15% 11%	25% 4% 7% 19% 28% 31% 22% 66% 13%
Language Fluency Education (among those age 25+) Child in Household Pct of Pop. Age 16+	spanish asian-lang other lang Speaks Eng. "Less than Very Well" hs-grad bachelor graduatedegree child-under18 employed income 0-25k income 25-50k income 50-75k	65% 4% 3% 46% 32% 14% 9% 48% 73% 20% 24% 20%	12% 2% 4% 7% 29% 38% 22% 71% 12% 16% 11%	8% 5% 9% 8% 26% 36% 25% 24% 60% 9% 14%	13% 5% 11% 12% 26% 32% 29% 27% 59% 15% 11%	25% 4% 7% 19% 28% 31% 22% 66% 13% 16% 36%
Language Fluency Education (among those age 25+) Child in Household Pct of Pop. Age 16+	spanish asian-lang other lang Speaks Eng. "Less than Very Well" hs-grad bachelor graduatedegree child-under18 employed income 0-25k income 25-50k income 50-75k income 75-200k	65% 4% 3% 46% 32% 14% 9% 48% 73% 20% 24% 20% 26%	12% 2% 4% 7% 29% 38% 22% 71% 12% 16% 11% 38%	8% 5% 9% 8% 26% 36% 25% 24% 60% 9% 14% 12% 37%	13% 5% 11% 12% 26% 32% 29% 27% 59% 15% 11% 12% 39%	25% 4% 7% 19% 28% 31% 22% 66% 13% 16% 13% 36% 22%
Education (among those age 25+) Child in Household Pct of Pop. Age 16+ Household Income	spanish asian-lang other lang Speaks Eng. "Less than Very Well" hs-grad bachelor graduatedegree child-under18 employed income 0-25k income 25-50k income 50-75k income 75-200k income 200k-plus	65% 4% 3% 46% 32% 14% 9% 48% 73% 20% 24% 20% 26% 11%	12% 2% 4% 7% 29% 38% 22% 71% 12% 16% 11% 38% 23%	8% 5% 9% 8% 26% 36% 25% 24% 60% 9% 14% 12% 37% 28%	13% 5% 11% 12% 26% 32% 29% 27% 59% 15% 11% 12% 39% 24%	25% 4% 7% 19% 28% 31% 22% 66% 13% 16% 13% 36% 22% 56%
Language Fluency Education (among those age 25+) Child in Household Pct of Pop. Age 16+	spanish asian-lang other lang Speaks Eng. "Less than Very Well" hs-grad bachelor graduatedegree child-under18 employed income 0-25k income 25-50k income 50-75k income 75-200k income 200k-plus single family	65% 4% 3% 46% 32% 14% 9% 48% 73% 20% 24% 20% 11% 31%	12% 2% 4% 7% 29% 38% 22% 71% 12% 16% 11% 38% 23%	8% 5% 9% 8% 26% 36% 25% 24% 60% 9% 14% 12% 37% 28% 75%	13% 5% 111% 12% 26% 32% 29% 27% 59% 15% 11% 42% 39% 24% 58%	25% 4% 7% 19% 28% 31% 22% 66% 13%

Total population data from the 2020 Decennial Census.

Sumame-based Voter Registration and Turnout data from the California Statewide Database.

Latino voter registration and turnout data are Spanish-surname counts adjusted using Census Population Department undercount estimates. NH White and NH Black registration and turnout counts estimated by NDC. Citizen Voting Age Pop., Age, Immigration, and other demographics from the 2015-2019 American Community Survey and Special Tabulation 5-year data.



K e	101	an	Par	40
	131	LC N	r aı	n a i



San Rafael Redistricting - New submission from Contact Us

	510707 V 7 7
10:	Mon, Mar 7, 2022 at 3:46 PM
Name	
Amie Reed	
Email	
Message	

I wanted to draw attention to the fact that in the current 2018 district map, the neighborhood of Bret Harte is split between Districts 1 & 2. According to the staff report this neighborhood community would be considered a "community of interest" and should be kept in a single district. Currently I vote in one district and my neighbor across the street votes in another. I do not care which district our neighborhood is a part of (1 or 2), but firmly believe it should be kept unified as to follow the legal parameters of this process. I would respectfully ask that the city uses this current redistricting opportunity to correct this oversight. I also hope that all new residential developments that are drastically adding new population numbers (Los Gamos village development: 192 units = 200-800 people & Northgate Mall conversion: 1400 units = 1400-5600 people) have been accounted for. Thank you.

Upload a Map

IMG_4902.jpg

