









# Bristol Street Improvements Development/Construction Overview





**Updated September 2021** 









1991

2002

2003

201

> 2011

2012

2013

201

2018

2019

**FUTURE** 

# ENVIRONMENTAL IMPACT REPORT IS APPROVED

- Project Goals
  - Widen street from 4 to 6 lanes
  - Increase roadway capacity
  - Improve Level of Service (LOS)
  - Master Plan of Arterial Highways (MPAH)
     Consistency
  - Incorporate aesthetic improvements (raised median, parkway and linear parks)











1991

2002

2003

2010

2011

2012

2013

2014

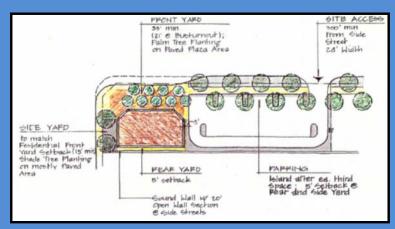
201


2019

**FUTURE** 

#### **BRISTOL SPECIFIC PLAN IS APPROVED**

- Plan focuses on features outside of the roadway
  - Land uses
  - Development design standards
  - Landscape/ linear park themes
  - Architectural themes











1991

2002

2003

2010

> 2011

2012

2013

> 20

14

2018

2019

**FUTURE** 

# St. Andrew Place to McFadden Avenue

- Completed in 2002
- Total Cost \$44.9 million
- Awards
  - APWA Project of the Year Award

Memory Ln

17<sup>th</sup> St

Elm

Washington

**Civic Center** 

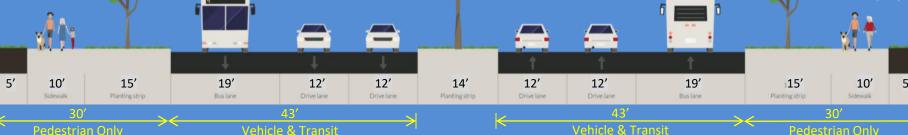
3<sup>rd</sup> St 1<sup>st</sup> St

Pine St

McFadden

St. Andrew

Warner









1991

2002

2003

2010

> 2011

2012

2013

> 2014

> 20

018

2019

**FUTURE** 

# **Elm Street to Memory Lane**

- Completed in 2003
- Total Cost \$4.3 million



Memory Ln

Elm

17th St

Washington

**Civic Center** 

3rd St

1st St

Pine St

McFadden

St. Andrew

Warner



14' Planting strip

11' Drive lane 11' Drive lane 13' Bus lane 8' Sidewalk

8' Pedestrian









1991

Pedestrian Only

2002

2003

Vehicle & Transi

2010

2011

> 2012

2013

> 2014

201

> 20

019

FUTURE

#### Pine Street to 3<sup>rd</sup> Street

- Completed in 2010
- Total Cost \$18.2 million



Vehicle & Transit

Memory Ln

Elm 17<sup>th</sup> St

Washington

**Civic Center** 

3<sup>rd</sup> St

1st St

Pine St

McFadden

St. Andrew

Warner











1991

2002

2003

2010

2011

2012

14'

Planting strip

2013

2014

2018

2019

**FUTURE** 

# **McFadden Avenue to Pine Street**

- Completed in 2011
- Total Cost \$52.7 million
- Awards
  - APWA Project of the Year



Memory Ln

17<sup>th</sup> St

Elm

Washington

**Civic Center** 

DIVIC OCITICI

3<sup>rd</sup> St 1<sup>st</sup> St

Pine St

Pilit 3

**McFadden** 

St. Andrew



5'





Vehicle & Transit



15'

10'







1991

2002

2003

> 201

> 2011

2012

2013

2014

1 >

018

2019

15'

**FUTURE** 

# **Bristol / Warner Intersection**

- Completed in 2012
- Total Cost \$4.5 million



Memory Ln Elm

17th St

Washington

**Civic Center** 

3<sup>rd</sup> St

1st St

Pine St

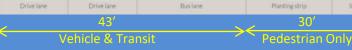
McFadden

St. Andrew



5'





12'

19'

12'

14'

Planting strip

10'

Sidewalk







1991

2002

2003

2010

2011

2012

2013

2014

> 201

018

2019

**FUTURE** 

# **Bristol / 17th Intersection**

- Completed in 2013
- Total Cost \$6.3 million



Memory Ln Elm

17<sup>th</sup> St

Washington

**Civic Center** 

3<sup>rd</sup> St

1st St

Pine St

McFadden

St. Andrew









2012

2013

2014

**FUTURE** 

#### 3<sup>rd</sup> Street to Civic Center Drive

- Completed in 2014
- Total Cost \$42.0 million
- Awards
  - **Greenroads Bronze Certified**
  - 3 ASCE Awards
  - **Orange County Engineers Council Award**



**Memory Ln** 

Elm

17th St

**Washington** 

**Civic Center** 

3rd St

1st St

**Pine St** 

McFadden

St. Andrew

Warner





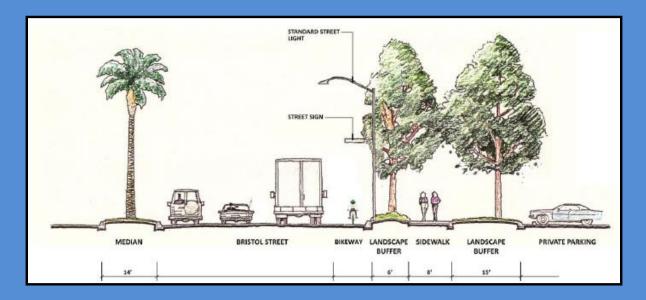




**FUTURE** 

# **BRISTOL SPECIFIC PLAN IS AMENDED**

- Amendment included updates to the following:
  - Development standards
  - Roadway typical sections
  - Zoning









2011

14' Planting strip

2012

2013

2019

**FUTURE** 

**Memory Ln** 

Elm

17th St

3rd St

1st St

**Pine St** 

Warner

# Washington Avenue to 17th Street

- Completed in 2019
- Total Cost \$21 million
- Protected Bike Lane



11'

11' 15' 10' 10'

Pedestrian & Bike Vehicle & Transit

10'

10'

Pedestrian & Bike

12

15'







15'

1991

2002

2003

2010

2011

2012

2013

2014

> 2019

**FUTURE** 

# **Upcoming Bristol Projects**

- Civic Center Drive to Washington Street
  - Construction Schedule 1<sup>st</sup> Quarter 2022 to 2<sup>nd</sup> Quarter 2023\*
  - Total Cost \$24 million
- Warner Avenue to St. Andrew Place
  - Construction Schedule 3<sup>rd</sup> Quarter 2022 to 3<sup>rd</sup> Quarter 2024 \*
  - Total Cost \$30 million

\*Schedules dependent on Edison undergrounding coordination and Bristol Property Sales.

Memory Ln

Elm

17<sup>th</sup> St

Washington

**Civic Center** 

3<sup>rd</sup> St

1st St

Pine St

McFadden











2011

2012

2013

**FUTURE** 

# **Unfunded Bristol Project**

- 17th Street to Elm Street
  - Construction Schedule TBD
  - Total Cost \$38.7 million (estimated)
  - **Unfunded**



**Memory Ln** 

Elm

17th St

**Washington** 

**Civic Center** 

3rd St

1st St

**Pine St** 

McFadden

St. Andrew









1991

2002

2003

2010

2011

2012

2013

2014

> 2019

**FUTURE** 

# **Evolving Project Goals**

- Project Goals
  - Widen from 4 to 6 lanes
  - Increase Roadway Capacity
  - Improve Level of Service (LOS)
  - Master Plan of Arterial Highways (MPAH)
     Consistency
  - Incorporate aesthetic improvements (raised median, parkway and linear parks)
  - Complete Streets
    - Protected bike lanes
    - Increased pedestrian safety
  - Water Conservation
    - Drought Tolerant Planting
    - Bio-Swales in parkway



