

Bristol Street Improvements Warner Ave. to Saint Andrew PI.

Neighborhood Meeting



Santa Ana Memorial Park Shadow Run Bristol/Warner

Friday, August 21, 2015





Previous Informational Outreach Meetings

- Santa Ana Memorial, Bristol/Warner October 17, 2014, June 26, 2013
- Artesia Pilar, Washington Square, Flower Park June 25, 2013, October 28, 2014
- Riverview, West Floral Park June 10, 2013, November 12, 2014
- Central City, Mid-City, Pico-Lowell June 25, 2013, November 18, 2014
 - Planning Commission: July 14, 2014



Existing Conditions

- 106 Accidents past 5 years (9 involved bicyclists / pedestrians)
- Mobility and Pedestrian Accessibility Issues
 - American Disability Act (ADA) Challenges
 - Unsafe Left Turns







Existing Conditions

- Mobility and Pedestrian Accessibility Issues
 - No Bike Lanes
 - No Bus Turn-Out







Existing Conditions

- Traffic Congestion
 - 4 Lane Arterial with Average Daily Traffic of 33,556 vehicles/day
 - Existing Level of Service (LOS) = D, Future LOS = F









Objectives: SAFETY & MOBILITY

- Safety for pedestrians and bicyclists
- Safety for motorists

Bristol

Improvements

- Reduce traffic congestion
- Minimize property acquisition

anta Ana

- Improve storm water drainage and water quality
- Make road consistent with City General Plan Circulation Element and County of Orange Master Plan of Arterial Highways (MPAH)
- Create a Complete Street
- Underground Utilities





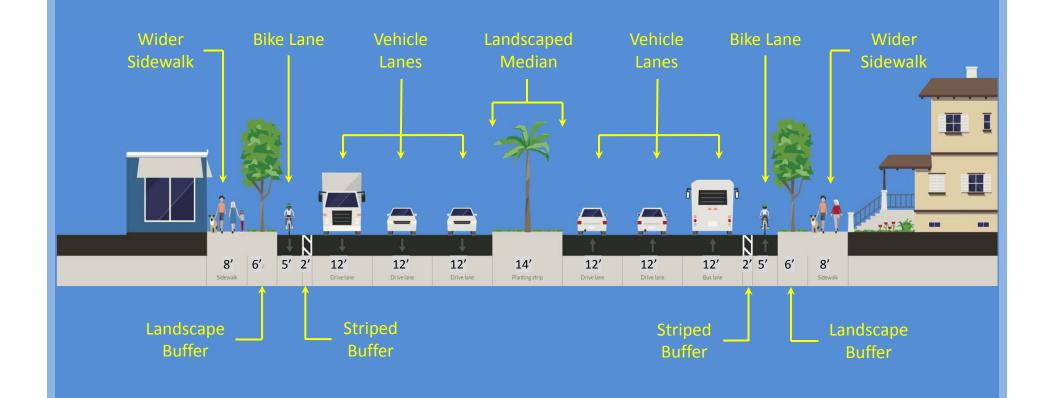
Benefits: SAFETY, MOBILITY, LIVABILITY

- ADA Compliant Access Ramps & Walkability Features
- o Safety Oriented Pedestrians Corridor with Landscape Buffer
- o Safety Oriented Bike Lanes with Striped Buffer
- Reduce Traffic Congestion
- Complete Street Concept Catering to:
 - o Pedestrians
 - o Bicyclists
 - o Motorists
 - o Mass Transit
- Improve Storm-water Drainage & Water Quality
- Consistent with Circulation Element & MPAH
- o Improve Air Quality
- Enhance Community Beautification Undergrounding Utilities & Walls






Project Features





Right-of-Way Requirement

RIGHT OF WAY MAP FROM WARNER AVE TO ST. ANDREW PL.





Right-of-Way Requirement

RIGHT OF WAY MAP



10



Time Frame:

- Right-of-Way Acquisition:
 - September 2015 18 Months
- Construction:
 - March 2017 12 Months



RIGHT OF WAY PROCESS

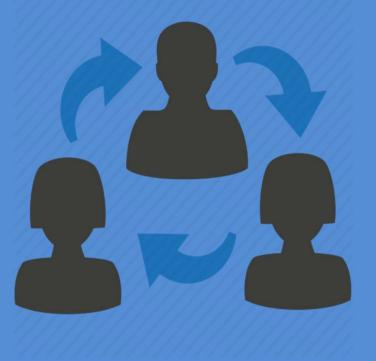




City's Right of Way Responsibility

The City of Santa Ana plays a dual role in the acquisition of right of way in that they must ensure:

- Rights of the property owner and tenant are protected
- Taxpayers are also fairly represented





The Principle of Fair Market Value

Fair Market Value is the highest price for which the appraised property will sell in a competitive market.

Just Compensation

Payment required by law for the loss sustained by the owner as a result of an acquisition of private property for public purposes.





Appraisal of Your Property

The project alignment has been approved by the City Council and the project is moving onto the Right-of-Way Acquisition Phase, the City hired two licensed appraisers to determine the value of all affected properties.

Consultants

- Kiley Company
- Lidgard and Associates

Additionally, upon request, the City can provide each property owner up to \$5,000 to hire their own licensed appraiser.



The Acquisition Process

Once the appraisal report has been completed, a written offer will be presented to the property owner.

If the owner agrees to the terms of the offer, the City will enter into an agreement, which sets forth the provisions and conditions of the acquisition.

Consultants

- Overland Pacific Cutler (OPC)
- Epic Land Solutions







The Acquisition Process ~ Payment

The average period of time it takes to receive compensation is typically at least 90 days. In large part, the length of time depends on the council approval time and escrow.





The Acquisition Process ~ Closing Costs

All non-recurring costs associated with the sale and transfer of property rights are paid by the City.

- For example:
- Escrow Fees,
- Title Fees,
- Document Fees,

Exception – any delinquent encumbrances are paid from the proceeds of the acquisition.






Eminent Domain

Eminent Domain or Condemnation, is the right of public agencies to acquire private property for public purposes.

If the property owner ultimately rejects the City's offer for their property, they are entitled to have the amount of compensation determined by a court of law in accordance with the laws of the State of California.







Eminent Domain

If it becomes necessary to proceed with an Eminent Domain lawsuit there are four possible means by which your case will be settled:

- reach agreement, settle by right of way contract and dismiss lawsuit,
- stipulated settlement-agreement is reached prior to jury or judge trial, but after lawsuit is filed, or
- trial by jury,
- trial by judge jury trial waived by both property owner and City of Santa Ana.






The Relocation Assistance Program – Business

Business, and/or Non-Profit organizations are also entitled to certain relocation benefits, which may include:

- Relocation advisory assistance
- Moving cost reimbursement
- Certain reestablishment costs
- In lieu payments






The Relocation Assistance Program – Residential

If the City's project causes a resident to be displaced, they are entitled to certain additional benefits.

Relocation assistance may include one or more of the following:

- Relocation advisory assistance
- Supplemental rental assistance
- Loss of rent payments (Landlord)






The Relocation Assistance Program ~ Continued

Relocation assistance payments:

- Will not adversely affect your social security eligibility
- Are not subject to income taxation

The Right of Way Consultant will provide a relocation package at the time the written offer to purchase a property is made







Property Tax Relief

Improvements

Bristol

anta Ana

- Proposition 3
 - When a taxpayer purchases a <u>comparable</u> replacement property as a result of his/her original property being taken away by governmental action, under certain conditions, the Assessor transfers the factored base year value of the original property to the replacement property.*

Refund of Paid Property Tax

 When the City acquires a property for the project, the seller <u>may</u> recoup a portion of their paid property tax on your property (refund from County).







Contacts

Phone: (714) 647-5013 Email: <u>Bristol@santa-ana.org</u>

Website:

http://santa-ana.org/pwa/BristolStreetwideningProject4.asp