. . . .

- Arcadis. 2016, June. City of Santa Ana 2015 Urban Water Management Plan. https://www.santa-ana.org/sites/default/files/Documents/urban\_water\_management\_plan.pdf.
- Arnau, John (CEQA manager). 2020, March. Email and written response to Solid Waste Disposal questionnaire. OC Waste and Recycling.
- Arroyo, Lupita (library services director). 2020, April 1. Questionnaire Response. City of Santa Ana Library.
- Ballotpedia. 2018, November. Santa Ana Unified School District, California, Measure I, Bond Issue. https://ballotpedia.org/Santa\_Ana\_Unified\_School\_District,\_California,\_Measure\_I,\_Bond\_Issue\_(November\_2018).
- Bay Area Air Quality Management District (BAAQMD). 2017, May. California Environmental Quality Act Air Quality Guidelines.
- California Air Pollution Control Officers Association (CAPCOA). 2017. California Emissions Estimator Model (CalEEMod). Version 2016.3.2. Prepared by: BREEZE Software, A Division of Trinity Consultants in collaboration with South Coast Air Quality Management District and the California Air Districts.

1 (CADD) 4000 A 1100 TI D

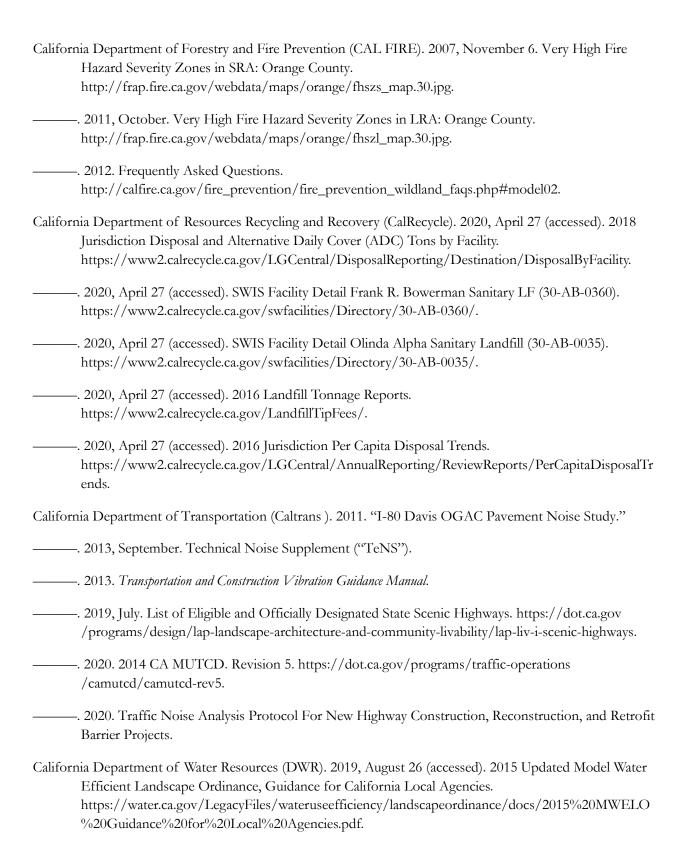
	a Air Resources Board (CARB). 1998, April 22. The Report on Diesel Exhaust. http://www.arb.ca.gov/toxics/dieseltac/de-fnds.htm.
	1999. Final Staff Report: Update to the Toxic Air Contaminant List.
	2008, October. Climate Change Proposed Scoping Plan: A Framework for Change.
	2009, December 2. ARB Fact Sheet: Air Pollution and Health. Accessed on February 21, 2019. https://www.arb.ca.gov/research/health/fs/fs1/fs1.htm.
1	2010, August. Staff Report Proposed Regional Greenhouse Gas Emission Reduction Targets for Automobiles and Light Trucks Pursuant to Senate Bill 375. https://ww3.arb.ca.gov/cc/sb375/staffreport_sb375080910.pdf.
	2011, November 9 (revised). Facts About the Advanced Clean Car Program. https://www.arb.ca.gov/msprog/zevprog/factsheets/advanced_clean_cars_eng.pdf.
I	2014, May 15. First Update to the Climate Change Scoping Plan: Building on the Framework, Pursuant to AB 32, The California Global Warming Solutions Act of 2006. http://www.arb.ca.gov/cc/scopingplan/scopingplan.htm.



Page 12-2

PlaceWorks

- California Climate Action Team (CAT). 2006, March. Climate Action Team Report to Governor Schwarzenegger and the Legislature.
- California Climate Change Center (CCCC). 2012, July. Our Changing Climate 2012: Vulnerability and Adaptation to the Increasing Risks from Climate Change in California.
- California Council on Science and Technology (CCST). 2012, September. California's Energy Future: Portraits of Energy Systems for Meeting Greenhouse Gas Reduction Targets. http://www.ccst.us/publications/2012/2012ghg.pdf.
- California Department of Conservation (DOC). 2004. Agricultural Preserves 2004, Williamson Act Parcels, Orange County, California. ftp://ftp.consrv.ca.gov/pub/dlrp/wa/.
   ——. 2016. California Important Farmland Finder. https://maps.conservation.ca.gov/dlrp/ciff/.
- 2016, July. Important Farmland Data for Orange County 2014. ftp://ftp.consrv.ca.gov/pub/dlrp/FMMP/pdf/2014/ora14.pdf.
- California Department of Education (CDE). 2013, November 8. 2019–20 Enrollment by Grade, Santa Ana Unified School District Report. https://data1.cde.ca.gov/dataquest/dqcensus/EnrGrdLevels.aspx?cds=3066670&agglevel=district&year=2019-20.
- 2013, November 8. 2019–20 Enrollment by Grade, Orange Unified School District Report. https://data1.cde.ca.gov/dataquest/dqcensus/EnrGrdLevels.aspx?cds=3066621&agglevel=district&year=2019-20.
- California Department of Finance (DOF). 2012, November. Report E-8: Historical Population and Housing Estimates for Cities, Counties, and the State, 2000–2010. http://www.dof.ca.gov/Forecasting/Demographics/Estimates/E-8/2000-10/.
- ———. 2019, May. Report E-1: Population Estimates for Cities, Counties, and the State: January 1, 2018 and 2019. http://www.dof.ca.gov/Forecasting/Demographics/Estimates/e-1/.
- ———. 2019, May. E-5 Population and Housing Estimates for Cities, Counties, and the State, 2011-2019 with 2010 Census Benchmark. http://dof.ca.gov/Forecasting/Demographics/Estimates/E-5/.
- California Department of Fish and Wildlife (CDFW). 2020, April 21 (accessed). NCCP Plan Summary: County of Orange (Central/Coastal) NCCP/HCP. https://wildlife.ca.gov/Conservation/Planning/NCCP/Plans/Orange-Coastal.
- ———. 2020, April 21 (accessed). California Natural Diversity Database QuickView Tool. https://wildlife.ca.gov/Data/CNDDB/Maps-and-Data#43018410-cnddb-quickview-tool.
- ———. 2020, March 26. Santa Ana General Plan Program Environmental Impact Report (Project) Notice Of Preparation (NOP) of a Program Environmental Impact Report (PEIR) SCH# 2020029087. NOP Comment Letter.

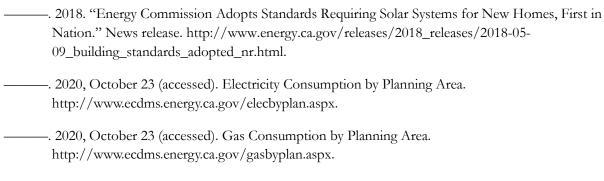


Page 12-4

PlaceWorks

- California Division of Mines and Geology (CDMG). 1995, December 21. Update of Mineral Land Classification of Portland Cement Concrete Aggregate in Ventura, Los Angeles, and Orange Counties. California. Part III. Open File Report 94-15. ftp://ftp.consrv.ca.gov/pub/dmg/pubs/ofr/OFR\_94-15/OFR\_94-15\_Text.pdf.
- California Employment Development Department (EDD). 2020, March 27. Monthly Labor Force Data for Cities and Census Designated Places (CDP): Annual Average 2019. https://www.labormarketinfo.edd.ca.gov/data/labor-force-and-unemployment-for-cities-and-census-areas.html#CCD.
- California Energy Commission (CEC). 2006. Our Changing Climate: Assessing the Risks to California. 2006 Biennial Report. CEC-500-2006-077. California Climate Change Center. - 2006. Refining Estimates of Water-Related Energy Use in California. CEC-500-2006-118. Prepared by Navigant Consulting, Inc., December. Based on the electricity use for Northern California. - 2007, December. State Alternative Fuels Plan. https://ww2.energy.ca.gov/2007publications/CEC-600-2007-011/CEC-600-2007-011-CMF.PDF. - 2009, May. The Future Is Now: An Update on Climate Change Science, Impacts, and Response Options for California. CEC-500-2008-0077. -. 2015. 2016 Building Energy Efficiency Standards, Adoption Hearing Presentation. http://www.energy.ca.gov/title24/2016standards/rulemaking/documents/ June 10. -. 2015, February 24. California Energy Utility Service Areas. http://www.energy.ca.gov/maps/serviceareas/Electric\_Service\_Areas\_Detail.pdf. -. 2015, February 24. California Natural Gas Detailed Utility Service Areas. http://www.energy.ca.gov/maps/serviceareas/natural\_gas\_detailed\_service\_areas.pdf. -. 2016, December 5. California Energy Demand Updated Forecast, 2017-2027. https://efiling.energy.ca.gov/getdocument.aspx?tn=214635. -. 2017, January. 2016 Appliance Efficiency Regulations. https://ww2.energy.ca.gov/2017publications/CEC-400-2017-002/CEC-400-2017-002.pdf. -. 2017, August. California Energy Demand Updated Forecast, 2018-2028. https://efiling.energy.ca.gov/getdocument.aspx?tn=220615.

———. 2018. 2019 Building Energy and Efficiency Standards Frequently Asked Questions. http://www.energy.ca.gov/title24/2019standards/documents/2018\_Title\_24\_2019\_Building \_Standards\_FAQ.pdf.



- California Environmental Protection Agency and Office of Environmental Health Hazard Assessment (CalEPA). 2017, January. CalEnviroScreen 3.0. https://oehha.ca.gov/media/downloads/calenviroscreen/report/ces3report.pdf#page=114.
- California Gas and Electric Utilities (CGEU). 2018, July. 2018 California Gas Report. https://www.socalgas.com/regulatory/documents/cgr/2018\_California\_Gas\_Report.pdf.
- California Geological Survey (CGS). 2018. Aggregate Sustainability in California Fifty-Year Aggregate Demand Compared to Permitted Aggregate Reserves. http://www.calcima.org/files/MS52\_California\_Aggregates\_Map\_201807.pdf.
- ———. 2019. CGS Information Warehouse: Regulatory Maps. http://maps.conservation.ca.gov/cgs/informationwarehouse/index.html?map=regulatorymaps.
- California Office of Emergency Services (Cal OES). 2019 (accessed) Dam Safety Planning Division web page. https://www.caloes.ca.gov/cal-oes-divisions/hazard-mitigation/dam-safety-planning-division.
- California Office of Mining Reclamation (OMR). 2012. Mines Map. http://maps.conservation.ca.gov/mol/.
- California Public Utilities Commission (CPUC). 2016. Renewables Portfolio Standard Quarterly Report: 4th Quarter 2016.

  https://www.cpuc.ca.gov/uploadedFiles/CPUC\_Website/Content/Utilities\_and\_Industries/Energy/Reports\_and\_White\_Papers/Q4\_2016\_RPS\_Report\_to\_the\_Legislature\_FINAL.pdf.
- California State Water Resources Control Board (SWRCB). 2018. GeoTracker website. http://geotracker.waterboards.ca.gov.
- Cao, T., W. A. Bryant, B. Rowshandel, D. Branum, and C. J. Wills. 2003, June. "The Revised 2002 California Probabilistic Seismic Hazard Maps."
- Carlson Strategic Land Solutions Inc. 2020, May 26. Biological and Natural Resource Inventory and Assessment for the City of Santa Ana General Plan Update. [EIR Volume II, Appendix D]
- Center for Demographic Research (CDR). 2019, December. Orange County Facts and Figures. https://www.fullerton.edu/cdr/ocff.pdf.

Page 12-6 PlaceWorks



- Graham, R. W., and E. L. Lundelius. 1994. FAUNMAP. Database documenting the late Quaternary distributions of mammal species in the United States. Illinois State Museum Scientific Papers XXV(1).
- GreatSchools.org. 2020. Santa Ana California. https://www.greatschools.org/california/santa-ana/schools/?st%5B%5D=public\_charter&st%5B%5D=charter&view=table.
- . 2020. Santa Ana California. https://www.greatschools.org/california/santa-ana/schools/page=4&st%5B%5D=private&view=table.
- Grimmer, Anne E. 2017. The Secretary of the Interior's Standards for the Treatment of Historic Properties with Guidelines for Preserving, Rehabilitating, Restoring & Reconstruction Historic Buildings.
- Harris, Cyril M. 1998. *Handbook of Acoustical Measurements and Noise Control.* 3rd edition. Woodbury, NY: Acoustical Society of America.
- Hills, Jerry (facilities director). 2020, March 10. Questionnaire Response. Garden Grove Unified School District.
- Homeland Security Grants (HSG). 2019. Urban Areas Security Initiative (UASI) Program. https://www.homelandsecuritygrants.info/GrantDetails.aspx?gid=17162.
- Hudson, D., and B. Brattstrom. 1977. "A Small Herpetofauna from the Late Pleistocene of Newport Beach Mesa, Orange County, California." *Bulletin of the Southern California Academy of Sciences* 76:16–20.
- IBI. 2020. Santa Ana General Plan Update Traffic Impact Study.
- Insurance Journal. 2019, May 20. "Army Corps of Engineers Raises Risk Assessment on Southern California Dam." Insurance Journal website.

  https://www.insurancejournal.com/news/west/2019/05/20/526841.htm.
- Intergovernmental Panel on Climate Change (IPCC). 1995. Second Assessment Report: Climate Change 1995.
- ———. 2001. Third Assessment Report: Climate Change 2001. New York: Cambridge University Press.
- . 2007. Fourth Assessment Report: Climate Change 2007. New York: Cambridge University Press.
- ———. 2014. Fifth Assessment Report: Climate Change 2014. New York: Cambridge University Press.
- Interstate Natural Gas Association of America (INGAA). 2019. The Pipeline Inspection, Protection, Enforcement, and Safety Act of 2006. https://www.ingaa.org/Pipelines101/143/861/851.aspx.
- Jefferson, G. T. 1991a. "A Catalogue of Late Quaternary Vertebrates from California: Part One, Nonmarine Lower Vertebrate and Avian Taxa." Natural History Museum of Los Angeles County Technical Report No. 5.

Page 12-8

PlaceWorks

- ———. 1991b. "A Catalogue of Late Quaternary Vertebrates from California: Part Two, Mammals." Natural History Museum of Los Angeles County Technical Report No. 7.
- Jennings, C. W., and W. A. Bryant. 2010. "Fault Activity Map of California." Map No. 6 of *California Geological Data Map Series*. Scale 1:750,000.
- John Wayne Airport Orange County. 2019. "John Wayne Airport 2018 Annual 60–75 (5 dB intervals) CNEL Noise Contours." Exhibit prepared by Landrum & Brown. https://www.ocair.com/reportspublications/AccessNoise/cnelnoisecontours/2018.PDF.
- Kimley Horn. 2019, May. MainPlace Specific Plan (SP-4). https://www.santa-ana.org/sites/default/files/pb/planning/Final\_MainPlace\_SP\_Online\_Viewing.pdf.
- Little Hoover Commission. 2013. Problems Surrounding California's Housing Crisis. Factsheet. http://www.lhc.ca.gov/lhc/house/JCHProblems.pdf.
- Marsh, Diann. 1995. Historic French Park: Its Architectural Legacy and Design Guidelines. Santa Ana city website. https://www.santa-ana.org/sites/default/files/Documents/FrenchParkDesignGuidelines.pdf.
- Masri, Shahir, Alana LeBrón, Michael Logue, Enrique Valencia, Abel Ruiz, Abigail Reyes, Jean M. Lawrence, Jun Wu (Masri et al.). 2020, July 3. Social and Spatial Distribution of Soil Lead Concentrations in the City of Santa Ana, California: Implications for Health Inequities.
- McDonald, H. G., and G. T. Jefferson. 2008. "Distribution of Pleistocene Nothrotheriops (Xenartha, Nothrotheriidae) in North America." In Geology and Vertebrate Paleontology of Western and Southern North America edited by X. Wang and L. Barnes, 313–331. Natural History Museum of Los Angeles County Science Series 41.
- Medina, Octavio (administrative captain, division 6). 2019, August 8. Meeting between OCFA, the City of Santa Ana, and PlaceWorks.
- Metropolitan Water District. 2016, June. 2016 Urban Water Management Plan. http://www.mwdh2o.com/pdf\_about\_your\_water/2.4.2\_regional\_urban\_water\_management\_plan.pdf.
- Michael Baker International. 2015, December. City of Santa Ana Storm Drain Master Plan.
- Miller, W. E. 1941. "A New Fossil Bird Locality." Condor 44:283–284.
- Morton, D. M. 2004. Preliminary Digital Geologic Map of the Santa Ana 30' X 60' Quadrangle, Southern California. Version 2.0. U.S. Geological Survey Open-File Report 99-172. Scale 1:100,000.
- Morton, D. M., and F. K. Miller. 2006. "Geologic Map of the San Bernardino and Santa Ana 30' × 60' Quadrangles, California." U.S. Geological Survey Open File Report 2006-1217. Scale 1:100,000.

- Municipal Water District of Orange County (MWDOC). 2016. Orange County Water Reliability Study. https://www.mwdoc.com/wp-content/uploads/2017/06/OC-Study-Executive-Report\_with -Appendices\_1-4-2017-FINAL-Low-Resolution.pdf.
- National Park Service. 2002. "How to Apply the National Register Criteria for Evaluation." *National Register Bulletin* #15.
- Norris, R. M., and R. W. Webb. 1990. Geology of California. 2nd ed. New York: John Wiley & Sons.
- Office of Environmental Health Hazard Assessment (OEHHA). 2015, February. Air Toxics Hot Spots Program Risk Assessment Guidelines. Guidance Manual for Preparation of Health Risk Assessments. http://oehha.ca.gov/air/hot\_spots/2015/2015GuidanceManual.pdf.
- 2018, May. Indicators of Climate Change in California. https://oehha.ca.gov/media/downloads/climate-change/report/2018caindicatorsreportmay2018.pdf.
- Ono, Ron (administrative services manager). 2020, March 9. Questionnaire Response. Park, Recreation, and Community Services Agency. [EIR Appendix J-b]
- Orange County Airport Land Use Commission (ALUC). 2008, April 17. Land use Plan for John Wayne Airport. https://www.ocair.com/commissions/aluc/docs/JWA\_AELUP-April-17-2008.pdf.
- Orange County Environmental Management Agency. 1996, July 15. Natural Community Conservation Plan and Habitat Conservation Plan: County of Orange Central and Coastal Subregion Parts I and II. https://occonservation.org/wp-content/uploads/2015/04/NCCP-Parts-I-II-Plan.pdf.
- Orange County Fire Authority (OCFA). 2006. Standards of Cover.
  https://www.ocfa.org/Uploads/Orange%20County%20Fire%20Authority%20SOC\_FINAL.pdf.

   2013 Statistical Annual Report.
  https://www.ocfa.org/Uploads/Transparency/OCFA%20Annual%20Report%202013.pdf.

   2014 Statistical Annual Report.
  https://www.ocfa.org/Uploads/Transparency/OCFA%20Annual%20Report%202014.pdf.

   2015 Statistical Annual Report.
  https://www.ocfa.org/Uploads/Transparency/OCFA%20Annual%20Report%202015.pdf.

   2016 Statistical Annual Report.
  https://www.ocfa.org/Uploads/Transparency/OCFA%20Annual%20Report%202016.pdf.

   2017 Statistical Annual Report.
  https://www.ocfa.org/Uploads/Transparency/OCFA%20Annual%20Report%202016.pdf.

   12017 Statistical Annual Report.
  https://www.ocfa.org/Uploads/Transparency/OCFA%20Annual%20Report%202017.pdf.

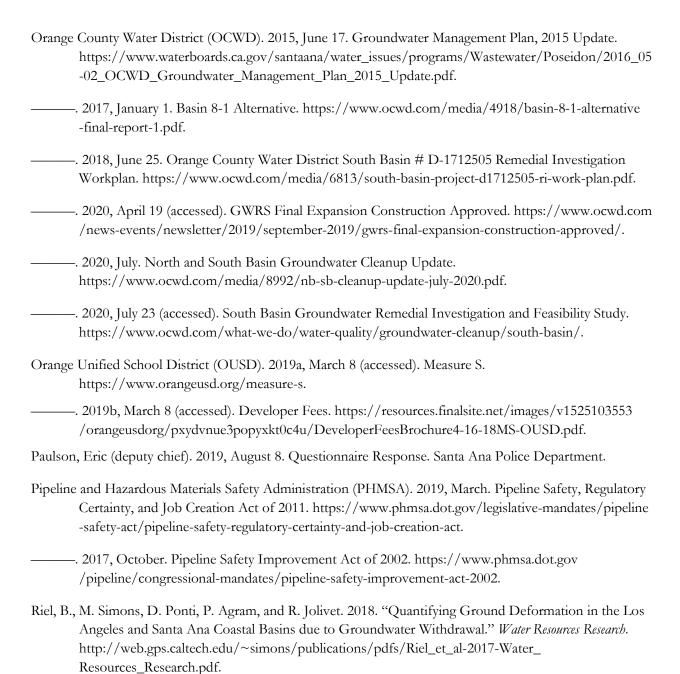
https://www.ocfa.org/Uploads/Transparency/OCFA%202018-2019%20Adopted%20Budget.pdf.

PlaceWorks

-. 2018. FY 2018/19 Adopted Budget.

Page 12-10

	2018. Statistical Annual Report. https://www.ocfa.org/Uploads/Transparency/OCFA%20Annual%20Report%202018.pdf.
	2019. Departments. https://www.ocfa.org/aboutus/departments/Departments.aspx.
	2019. Operations. https://www.ocfa.org/aboutus/departments/Operations.aspx.
	2019. Operations Division 6.
	https://www.ocfa.org/AboutUs/Departments/OperationsDirectory/Division6.aspx.
Orange	County Health Care Agency (OCHCA) 2020a, October 1 (accessed). Industrial Cleanup Program Cases Listed by City.
	https://www.ochealthinfo.com/civicax/filebank/blobdload.aspx?BlobID=21840.
	2020b, October 1 (accessed). Non-Petroleum UST Cases Listed by City. https://www.ochealthinfo.com/civicax/filebank/blobdload.aspx?BlobID=21842.
Orange	County Local Agency Formation Commission (OC LAFCO). 2018, December. OC LAFCO Unincorporated Areas Program: Santa Ana–17th Street Island (ID #25). http://oclafco.org/wp-content/uploads/2018/12/17th-and-Tustin-Island-Profile.pdf.
	2019, November 13. Proposed Reorganization of the 17th Street and Tustin Unincorporated Island to the City of Santa Ana and Municipal Water District of Orange County (RO 19- 07). http://oclafco.org/wp-content/uploads/2019/11/8a_Reorg17thStreetAndTustin.pdf.
	County Sanitation District (OCSD). 2020, April 18 (accessed). Regional Sewer Service. https://www.ocsd.com/services/regional-sewer-service.
	2017. Wastewater Collection and Treatment Facilities Master Plan. https://www.ocsd.com/Home/ShowDocument?id=23429.
	2016. Design and Construction Requirements for Sanitary Sewers. https://www.ocsd.com/Home/ShowDocument?id=28159.
Orange	County Sanitation District and Orange County Water District (OCSD and OCWD). 2016, October 21. GWRS Final Expansion Final Implementation Plan. https://www.ocwd.com/media/5119/sp-173-vol1.pdf.
Orange	County Transportation Authority (OCTA). 2014, May. Santa Ana and Garden Grove Fixed Guideway Corridor Environmental Assessment/Draft Environmental Impact Report.
	2020. Congestion Management Program. https://www.octa.net/Projects-and-Programs/Plans-and-Studies/Congestion-Management-Program/Overview/.
Orange	County Waste and Recycling (OCWR). 2020. Landfill Information. http://www.oclandfills.com/landfill.



- Rizzuti, Tom (director, facilities and planning). 2020, April 17. Questionnaire Response. Tustin Unified School District.
- Roth, V. L. 1984. "How Elephants Grow: Heterochrony and the Calibration of Developmental Stages in Some Living and Fossil Species." *Journal of Vertebrate Paleontology* 4:126–145.

Page 12-12 PlaceWorks

- Roy, K., J. Valentine, D. Jablonski, and S. Kidwell. 1996. "Scales of Climatic Variability and Time Averaging in Pleistocene Biotas: Implications for Ecology and Evolution." *Trends in Ecology and Evolution* 11:458– 463.
- Sandom, C., S. Faurby, B. Sandel, and J.-C. Svenning. 2014. "Global Late Quaternary Megafauna Extinctions Linked to Humans, Not Climate Change." *Proceedings of the Royal Society* B 281.
- Santa Ana, City of. 1996, December 2. Midtown Specific Plan. https://www.santa-ana.org/ sites/default/files/Documents/Midtown\_Specific\_Plan.pdf. –. 1997, October 16. Draft Environmental Impact Report for the Land Use Element of the Santa Ana General Plan. -. 2006. Santa Ana Citywide Design Guidelines. https://www.santa-ana.org/sites /default/files/Documents/SantaAnaCitywideDesignGuidelines\_rev060706\_0.pdf. —. 2009, February, 11. Airport Environs Element. https://www.santa-ana.org /sites/default/files/Documents/AirportEnvirons.pdf. -. 2010, February. City of Santa Ana Transit Zoning Code (SD 84A and SD 84B) Environmental Impact Report. https://www.santa-ana.org/sites/default/files/Documents/01\_SantaAnaTZC -DEIR\_Vol-I\_DEIR\_FrontMatter.pdf. -. 2010, January. General Plan, Conservation Elements. https://www.santa-ana.org /sites/default/files/Documents/Conservation.pdf. -. 2010, January. General Plan Open Space, Parks and Recreation Element. https://www.santa-ana.org /sites/default/files/Documents/OpenSpace\_Parks\_Rec.pdf. —. 2010, January. General Plan, Scenic Corridors. https://www.santa-ana.org /sites/default/files/Documents/ScenicCorridors.pdf. 2010, January. General Plan, Urban Design Element. https://www.santa-ana.org /sites/default/files/Documents/UrbanDesign.pdf. -. 2014, December. Adaptive Reuse Ordinance. https://www.santa-ana.org/sites/ default/files/Documents/AdaptiveReuseOrdandMap.pdf. -. 2014, October. Harbor Mixed Use Transit Corridor Specific Plan. https://www.santa-ana.org/sites /default/files/Documents/web\_HCP\_Adopted\_Oct2014-FULLDOCUMENT.pdf. -. 2014, February. Housing Element. https://www.santaana.org/sites/default/files/Housing%20Element.pdf.

August 2021 Page 12-13

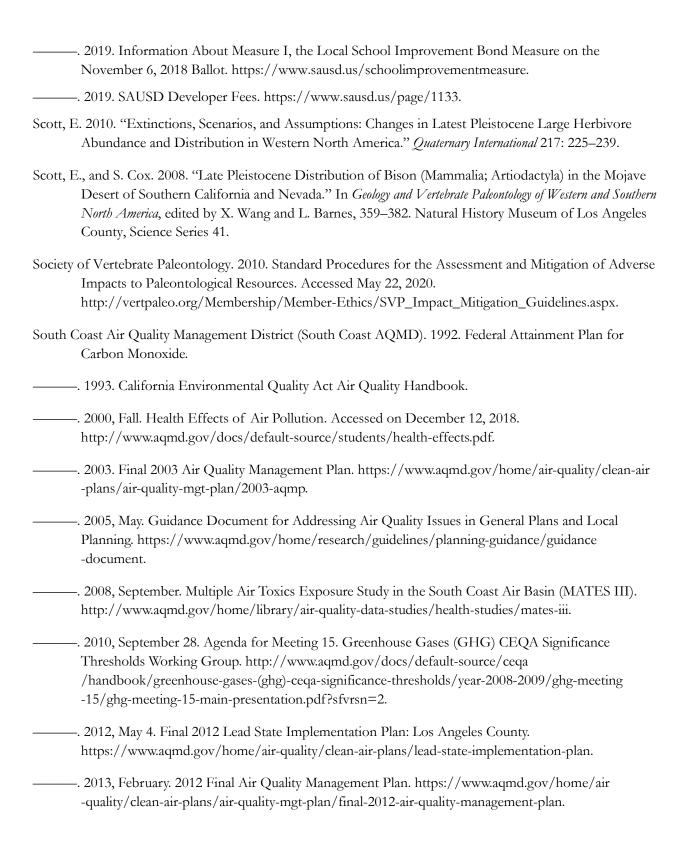
-. 2015, December. Santa Ana Climate Action Plan. https://www.santa-ana.org

/sites/default/files/Documents/climate\_action\_plan.pdf.



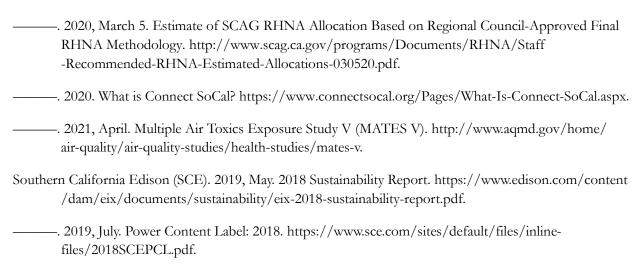
Page 12-14 PlaceWorks

———. 2019, January 21 (accessed). City of Santa Ana Municipal Code. https://library.municode.com/ca/santa_ana/codes/code_of_ordinances.
———. 2019. Continuum of Care (CoC) Program. https://www.santa-ana.org/departments/community -development-agency/addressing-homelessness/regional-approach.
———. 2019. Library Services. https://www.santa-ana.org/library/location-and-hours.
———. 2019. June. Santa Ana Active Transportation Plan. https://www.santa-ana.org/sites/default/files/pw/documents/pw_201906_atp.pdf.
———. 2019, January 17 (accessed). Santa Ana Citywide Design Guidelines. https://www.santa-ana.org/sites/default/files/Documents/SantaAnaCitywideDesignGuidelines_rev060706_0.pdf.
———. 2019. Santa Ana Police Department Strategic Plan 2019-2024. https://www.ci.santa-ana.ca.us/sites/default/files/PD%20Attachments/FINAL%20FINAL%20SP%202019%2007-02-2019(2).pdf.
———. 2020. Draft Emergency Operations Plan.
———. 2020. Emergency Management. https://www.santa-ana.org/residents/programs-events/emergency -management.
———. 2020. Parks Location. Parks, Recreation and Community Services. https://www.santa-ana.org/parks/parks-location.
———. 2020, February 2. Santa Ana Register of Historic Properties. https://www.santa-ana.org/sites/default/files/pb/documents/SA%20Register%20of%20Historic%20Properties%202.3.20.pdf.
Santa Ana Planning Division. 2014. Neighborhood Review Application Process.
Santa Ana Regional Water Quality Control Board (SARWQCB). 2012, May. Waste Discharge Requirements and National Pollutant Discharge Elimination System Permit for Orange County Sanitation District Reclamation Plant No. 1 and Treatment Plant No. 2. https://www.waterboards.ca.gov/santaana/board_decisions/tentative_orders/docs/tr8_2012_0035.pdf.
Santa Ana Unified School District (SAUSD). 2015. Facilities Master Plan, Financing. https://www.sausd.us/cms/lib5/CA01000471/Centricity/Domain/113/5%20Chapter%20V%20Financing.pdf.



Page 12-16 PlaceWorks

	—. 2015, October 3. Final Report Multiple Air Toxics Exposure Study in the South Coast Air Basin (MATES IV). http://www.aqmd.gov/home/library/air-quality-data-studies/health-studies/mates-iv
	<ul> <li>2015. Health Effects of Air Pollution. http://www.aqmd.gov/docs/default</li> <li>-source/publications/brochures/the-health-effects-of-air-pollution-brochure.pdf.</li> </ul>
	—. 2015, October. "Blueprint for Clean Air: 2016 AQMP White Paper." 2016 AQMP White Papers Web Page. Accessed on December 12, 2018. https://www.aqmd.gov/nav/about/groups-committees/aqmp-advisory-group/2016-aqmp-white-papers/Blueprint.
	—. 2017, March 4. Final 2016 Air Quality Management Plan. http://www.aqmd.gov/home/library/clean-air-plans/air-quality-mgt-plan/final-2016-aqmp.
	—. 2018. Facility INformation Detail (F.I.N.D.). https://xappprod.aqmd.gov/find.
	—. 2019, April (revised). South Coast AQMD Air Quality Significance Thresholds. http://www.aqmd.gov/docs/default-source/ceqa/handbook/scaqmd-air-quality-significance-thresholds.pdf.
	—. 2019a, October 30. Final Submittal from South Coast AQMD: Year 2 Community Recommendations for AB 617 Implementation. http://www.aqmd.gov/docs/default-source/ab-617-ab-134/year-2/community-identification-prioritization/final-submittal-year-2.pdf?sfvrsn=8.
South	ern California Association of Governments (SCAG). 2001. SCAG Growth Management Chapter (GMC) Policy No. 3.21.
	—. 2012, August 29. 5th Cycle Regional Housing Needs Assessment Final Allocation Plan, 1/1/2014— 10/1/2021. http://www.scag.ca.gov/Documents/5thCyclePFinalRHNAplan.pdf.
	—. 2016, April 7. Final 2016-2040 Regional Transportation Plan/Sustainable Communities Strategy (RTP/SCS): A Plan for Mobility, Accessibility, Sustainability, and a High Quality of Life. http://scagrtpscs.net/Pages/FINAL2016RTPSCS.aspx.
	—. 2019, January 10 (accessed). General Plan Data Preparation for the City of Santa Ana (Draft). http://www.scag.ca.gov/DataAndTools/Documents/Resources/ DraftGeneralPlanData_SantaAna.pdf.
	—. 2020, May 7. <i>Connect SoCal Plan</i> . https://www.connectsocal.org/Documents/Adopted/fConnectSoCal-Plan.pdf.
	—. 2020, May. "Current Context: Demographics and Growth Forecast." In <i>Connect SoCal Plan</i> . https://www.connectsocal.org/Documents/Draft/dConnectSoCal_Demographics-And-Growth -Forecast.pdf.



- Springer, K., E. Scott, J. Sagebiel, and L. Murray. 2009. "The Diamond Valley Lake Local Fauna: Late Pleistocene Vertebrates from Inland Southern California." In *Papers on Geology, Vertebrate Paleontology, and Biostratigraphy in Honor of Michael O. Woodburne*, edited by L. Albright, 217–237. *Museum of Northern Arizona Bulletin* 65.
- SWCA Environmental Consultants. 2020, May. Archaeological Resources Technical Report for the City of Santa Ana General Plan Update, Orange County, California.
- Tustin Unified School District (TUSD). 2019. Security/Campus Safety. https://www.tustin.k12.ca.us/departments/business-services/maintenance-operations-facilities/securitycampus-safety.
- US Army Corps of Engineers. 2019, August 22 (accessed). Prado Dam. https://www.spl.usace.army.mil/Missions/Asset-Management/Prado-Dam/.
- ———. 2012, July 26. Dam Safety Program. https://www.spl.usace.army.mil/Media/Fact-Sheets/Article/477349/dam-safety-program/.
- US Census Bureau. 2018. Occupation by Class of Worker for the Civilian Employed Population 16 Years and Over. https://data.census.gov/cedsci/table?g=0500000US06059\_1600000US0669000&text =C24060&layer=VT\_2018\_160\_00\_PY\_D1&tid=ACSDT1Y2018.C24060&hidePreview=false&cid =C24060\_001E&vintage=2018.
- US Department of Agriculture, Soil Conservation Service and Forest Service (USDA). 1978. Soil Survey of Orange County and Western Part of Riverside County, California.
- US Environmental Protection Agency (USEPA). 2002, May. Health Assessment Document for Diesel Engine Exhaust. Prepared by the National Center for Environmental Assessment, Washington, DC. Prepared for the Office of Transportation and Air Quality. EPA/600/8-90/057F.

Page 12-18 PlaceWorks

——. 2009, December. "EPA: Greenhouse Gases Threaten Public Health and the Environment: Science
Overwhelmingly Shows Greenhouse Gas Concentrations at Unprecedented Levels due to Human Activity." https://archive.epa.gov/epapages/newsroom_archive/newsreleases /08d11a451131bca585257685005bf252.html.
——. 2012, September 26. Water Permitting 101. http://www.epa.gov/npdes/pubs/101pape.pdf.
———. 2018, February 15. eGRID Summary Tables 2016, WECC California Region. https://www.epa.gov/sites/production/files/2018-02/documents/egrid2016_summarytables.pdf.
———. 2019, January 14 (accessed). EnviroMapper for EnviroFacts. http://www.epa.gov/emefdata/em4ef.home.
———. 2019. Health and Environmental Effects of Hazardous Air Pollutants. Accessed December 11, 201 https://www.epa.gov/haps/health-and-environmental-effects-hazardous-air-pollutants.
———. 2019, January 14 (accessed). RCRAInfo Search [Resource Conservation and Recovery Act]. http://www.epa.gov/enviro/facts/rcrainfo/search.html.
———. 2019, May 6 (updated). Summary of the Energy Independence and Security Act Public Law 110-14 (2007). https://www.epa.gov/laws-regulations/summary-energy-independence-and-security-act.
——. 2020, June 5 (accessed). Criteria Air Pollutants. https://www.epa.gov/criteria-air-pollutants.
———. 2020. Learn about SmartWay. https://www.epa.gov/smartway/learn-about-smartway.
———. 2020, June 15 (accessed). Verified Technologies for SmartWay and Clean Diesel.
US Fish and Wildlife Service (USFWS). 2020, April 21 (accessed). Critical Habitat for Threatened and Endangered Species. https://fws.maps.arcgis.com/home/webmap/viewer.html? webmap=9d8de5e265ad4fe09893cf75b8dbfb77.
———. 2020, April 21 (accessed). National Wetlands Inventory: Surface Waters and Wetlands. https://www.fws.gov/wetlands/data/mapper.html.
US Forest Service. 2019, February 20. The Healthy Forests Initiative and Healthy Forests Restoration Act Interim Field Guide, Glossary. US Department of Agriculture. https://www.fs.fed.us/projects/hfi/field-guide/web/page22.php.
US Geological Survey (USGS). 2015. Anaheim, California, Quadrangle Map. 7.5' Topographic Series. Scale 1:24,000.
———. 2015. Newport Beach, California, Quadrangle Map. 7.5' Topographic Series. Scale 1:24,000.
———. 2015. Orange, California, Quadrangle Map. 7.5' Topographic Series. Scale 1:24,000.
———. 2015. Tustin, California, Quadrangle Map. 7.5' Topographic Series. Scale 1:24,000.

- ——. 2019. Earthquake Catalog database. https://earthquake.usgs.gov/earthquakes/search/.
- University of Wisconsin-Madison (UWM). 2010. Wildland-Urban Interface (WUI) Change 1990–2010. http://silvis.forest.wisc.edu/data/wui-change/.
- Waste Management. 2017. City of Santa Ana. http://www.wm.com/location/california/orange-county/santa-ana/index.jsp.
- Weather Spark. 2019, August 21 (accessed). Average Weather in Santa Ana. https://weatherspark.com/y/1899/Average-Weather-in-Santa-Ana-California-United-States -Year-Round/.
- Western Regional Climate Center (WRCC). 2020. Period of Record Monthly Climate Summary, 04/01/1906 to 06/09/2016. Santa Ana Fire Station, California, Station (ID # 047888). Western US Climate Summaries. https://wrcc.dri.edu/cgi-bin/cliMAIN.pl?ca7836.
- Yerkes, R. F., T. H. McCulloch, J. E. Schoellhamer, and J. G. Vedder. 1965. "Geology of the Los Angeles Basin, California: An Introduction." Professional Paper 420-A. United States Geological Survey.

Page 12-20 PlaceWorks