The Weekend Newspaper for the Greenbrier Valley - Lewisburg, West Virginia

New House redistricting map brings changes to Greenbrier Co.

By Adam Pack

With the release of the results of the 2020 census, the West Virginia Legislature met to redistrict the state to reflect the most recent data. Members from both the West Virginia House and Senate convened in a special session in Charleston between Oct. 11 and Oct. 20, as per a declaration from Governor Justice.

Vol. XXXVIII, No. 43

Lawmakers had several tasks at hand - change the borders of state House and Senatorial districts as well as redistrict the federal congressional districts, which dropped from three to two. While the House of Delegates and State Senate are responsible for their chambers respectively, both will weigh in on the question of federal redistricting.

There were many proposals as to how to divide the two Congressional districts of West Virginia. After a rather unceremonious process of elimination with minimal debate, the new map for the state's congressional districts will be a north/south split, leaving Greenbrier County's representation unchanged in Congress. The Congressional representative for the southern district is Carol Miller (R - Huntington). She has already announced she will run for reelection, but will not be pitted against any of the incumbent representatives. Two incumbent Republicans from House Districts One and Two, however, will have to duke it out for the new single northern district.

This change comes through the passage of Senate Bill 3033 in both chambers, and the new Congressional Districts now await the signature of the governor. If the lack of vigorous debate is any indication, the governor See "Redistricting" ___ Page 2

Valley Bend Valley Head Durbin Green Ba Cowen Marlinton Richwood Green Lewisburg Monroe

District 46:

The new District 46 includes Marlinton, Huntersville, Ronceverte, and White Sulphur Springs in totality. The east half of Lewisburg will be included in this district.

48 Bergoo Camden on Gauley Richwood Ansted 61 Monroe

District 47: The new District 47 will contain the west half of Lewisburg, Renick, and Rainelle.

Friends of Ronceverte awards grant for new dog park

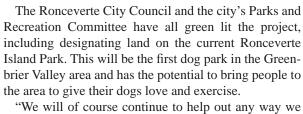
Dog park progress continues with donations, green light from city council

Ronceverte native Chris Rodriguez-Stanley and local nonprofit Friends of Ronceverte have been awarded a \$15,000 grant from the Greater Kanawha Valley Foundation and the James F. B. Peyton Fund. The money has been earmarked for the upcoming Ronceverte Island Dog Park.

Rodriguez-Stanley originally pitched the idea of a dog park on the Ronceverte Island Park earlier this year and he teamed up with Friends of Ronceverte to help continue Ronceverte's recent development.

"Thank you to the Greater Kanawha Valley Foundation, The James F. B. Peyton Fund and to Angus Peyton for their generous contribution and for believing in Ronceverte," Chris Rodriguez-Stanley, Ronceverte native and ideator of the Ronceverte Island Dog Park, says. "The dog park is one of many projects that shows that Ronceverte is on the rise. The park will bring people to the Greenbrier Valley and to Ronceverte specifically."

Nature's Way By Karen Cohen on page 4



"We will of course continue to help out any way we can. It will be a great honor to have the only dog park

See "Dog Park"__ Page 2



Chris Rodriguez-Stanley shows Mayor Deena Pack the proposed land at the park for the Ronceverte Island Dog Park.

Visit us at www.mountain messenger.com **Inside This Week** Number of Sections: 2

GENERAL Briefly 3A Church/Club 5A Classified 8A **Delinquent Tax List**B Section For the Record 3A Obituaries 6 & 7A Opinion 4A **ENTERTAINMENT** Steppin' Out 11A Sudoku Puzzle9A Dining Guide 9A

Probable cause found for three felony charges against Alderson mayor

By Sarah Richardson

Alderson Mayor Travis Copenhaver appeared in Greenbrier County Magistrate Court on Wednesday, Oct. 20, for a preliminary hearing with Magistrate Judge Tim Stover. The hearing's purpose was to determine if there was probable cause for three felonies: child neglect, burglary, and conspiracy, which were charged against Copenhaver after an incident in June. He was also charged with one count of misdemeanor assault.

According to a criminal complaint filed in magistrate court, Copenhaver, Copenhaver's 12-year-old son, and Lloyd "Billy" Lightner entered the home of Charlie Baldwin in Alderson without his consent, tampered with belongings, urinated in a bed, and removed a rifle and compound bow from the premises. Baldwin's girlfriend arrived at the residence while they were still on the property and alleges they harassed her and "boxed her in" with a vehicle.

Lightner is facing separate charges stemming from this incident. Baldwin rented the home from the Lightner family for nearly eight years, and eviction proceedings had been filed against him on the same day of the incident. During a court interview, Baldwin stated that he was notified he had seven days to remove himself from the property.

Copenhaver's attorney stated that the men believed the house to be abandoned, as the power had been turned off, and they claimed Baldwin was not residing in the Alderson residence, but instead living with his girlfriend at her residence in Ronceverte. Baldwin argued that wasn't the case, and said he stayed at the home the night before the incident and was home that morning. While he had spent some time at his girlfriend's house after he was involved in a car accident, he says that he never abandoned the property. Baldwin also said that the power had been turned off after he missed his bill due to his accident.

Copenhaver's attorney stated that the mayor was acting as a designated driver for his brother-in-law, Lightner, on the night of the incident. Lightner directed Copenhaver to take him to Baldwin's house for the purpose of conducting an inspection. Copenhaver and his son then drove Lightner to the home, where all three entered the house. Lightner located the rifle, which was loaded, and the crossbow, inside a locked cabinet. Lightner then passed the loaded rifle to Copenhaver's son for him to remove from the house and put in the vehicle.

The defense argued that Lightner wanted to remove the weapons as they were a safety issue. However, Baldwin said he stored other loaded guns in the cabinet where the rifle and crossbow were kept, which were not removed. Baldwin said that in order to access the weapons you had to use "a screwdriver" or something similar.

Copenhaver alleges that he didn't see who urinated in the bed, but West Virginia State Trooper Ethan Beard stated that there was "back and forth" on who did it when he was conducting interviews.

Copenhaver's son saw headlights approaching the house, causing the men to exit the home, where Baldwin's girlfriend saw them outside as she approached. There was a confrontation, during which she called Baldwin, who arrived shortly thereafter. Baldwin called 911 to report the incident. After the men left, Baldwin discovered they had been inside the home when he found the front door "ajar," items strewn about, and his rifle and bow missing. Baldwin said that Betty Lightner, Billy Lightner's mother, called him later while apologizing and brought back the rifle and crossbow. "She kept apologizing about Lloyd and blaming alcohol," said Baldwin.

He said that he didn't stay at the home that night as he felt "uncomfortable" doing so, but met State Police there the next day to do a

After hearing from Officer Beard, Baldwin, and Baldwin's girlfriend, Judge Stover ruled that there was probable cause for the felony charges. "It bothers me that there was a 12-year-old there," he said.

The case will now move to Greenbrier County Circuit Court. More details will be released as the case progresses.



Thanks for making us your local listening choice!



Greenbrier Valley's Talk and News Headquarters









Your Classic Hits Station

Redistricting

Continued from Front Page

should sign this bill into law.

Currently, central Greenbrier County is represented by State Senators Stephen Baldwin (D) and Jack Woodrum (R), and House Delegates Barry Bruce (R) and Todd Longanacre (R). All four voted yes on the new Congressional map.

Looking at the state level and beginning with the WV Senate, as of now Greenbrier county forms Senate District 10 alongside the entirety of Summers, Fayette, and Monroe Counties. After much debate and several days, and about a dozen amendments and amendmentsto-amendments, a state Senate map succeeded on Tues. Oct. 19, being sent to the house the same day.

The new State Senate map puts Greenbrier County into a district with the entirety of Nicholas, Clay, Monroe and Summers Counties, and most of Fayette County. This changes the current State Senate District 10 with the addition of Nicholas and Clay Counties and the loss of a small portion of southwestern Fayette County. The district will still be referred to as Senate District 10.

Both Senators Baldwin and Woodrum voted yes on S.B. 3034, the legislation which authorizes the new map. The House then approved the Senate Bill with one slight amendment. Both Delegates Bruce and Longanacre voted yes on the bill when it arrived in the House. S.B. 3034 now waits on the governor's desk.

The House of Delegates committee on redistricting, meanwhile, made short work of their share of the labor. This year, West Virginia will be increasing its number of districts from 67 to 100, pursuant to a 2018 state law.

A new House of Delegates map has split Greenbrier County into thirds. The easternmost portion of the county will be added into a district with the southernmost third of Pocahontas County. This will be House District 46 and notably includes Marlinton, Huntersville, Ronceverte, and White Sulphur Springs in totality. Parts of Lewisburg will be included in this district, but will be split in half by the path of U.S. Rt. 219.

House District 47 makes up the center of the county, with the eastern border running through Lewisburg along 219 and the western border running from the center of the county's northern border in a southwesterly direction. Renick and Rainelle will be entirely within this district.

House District 48 will include the Quinwood area, the western half of Nicholas County, and all of Webster

Delegates Bruce and Longanacre both voted in favor of House Bill 301, as did their Senatorial colleagues. With slight adjustments to the effective date as a clerical matter, the legislation has now passed both chambers and awaits the governor's approval.

These changes will affect the way in which citizens in Lewisburg and Greenbrier County will vote in upcoming elections, and subsequent elections, until the release of the 2030 Census and the process starts all over again.

Locals among judicial applicants for new Intermediate Court of Appeals

By Adam Pack

West Virginia will be receiving a new layer of appellate court in the coming months. Senate Bill 275 received the governor's signature on April 9, 2021, creating the West Virginia Intermediate Court of Appeals. The new court will be a three-member panel with elections staggered into three levels: Judge One will serve 2.5 years, concluding Dec. 31, 2024. Judge Two for 4.5 years, concluding on Dec. 31, 2026. Judge Three for 6.5 years, concluding on Dec. 31, 2028. The first three jurists will be appointed by Governor Justice and the Judicial Vacancy Advisory Commission (JVAC).

Each judge elected thereafter will serve a ten-year term. This tiering prevents all judges from being up for election in the same year.

To sit on the new court, either by appointment or election, judges must; be a member of the West Virginia Bar Association for at least 10 years, be a resident of West Virginia for at least five years, and must be devoted full-time. As such, members must resign if they become a candidate or pre-candidate for any other office. Members will run in nonpartisan elections, meaning they will not be able to claim an official party on the ballot nor in any official campaign materials. Any future vacancies will be filled by the Governor and the JVAC on an interim basis.

Dog Park

Continued from Front Page

in Greenbrier County," Heather Masters, president and co-founder of Friends of Ronceverte, says. "It will be in a beautiful location on the Ronceverte Island Park and will be such a great addition. Friends of Ronceverte is excited about the upcoming dog park and have been working with the city and private donors to assist with raising additional funds for the parks development."

The Ronceverte Island Dog Park is one of several public and private projects happening throughout Ronceverte to bring the city back. Rodriguez-Stanley is excited for the prospects the River City and the future Ronceverte is preparing for.

"The City Council, Friends of Ronceverte, and Mayor Deena Pack have been incredible partners and it's clear that they are committed to Ronceverte's recovery. It's an exciting time in the River City," Rodriguez-Stanley

Those interested in donating to the project can do so via PayPal at: https://www.paypal.com/donate/? hosted_button_id=TPB2NEFWFAWUJ

The Intermediate court's jurisdiction will be, per www.courtswv.gov:

- Appeals from circuit courts in civil cases and those concerning guardianship or conservatorship
 - Appeals from Family Court
- · Appeals from state agencies or administrative law
- Appeals from decisions of the new Worker's Compensation Board of Review

The only court above the new Intermediate court will be the WV Supreme Court, which may choose to take any civil case from the intermediate court "on its own accord." Parties to civil cases may also go above the Intermediate court, appealing directly to the Supreme Court. The Supreme Court can accept such an appeal if it represents an issue of "fundamental public importance" or "involves exigencies."

The Intermediate court, perhaps most importantly, will "have binding precedent for the decisions of all circuit courts, family courts, magistrate courts, and agencies unless the opinion, order, or decision is overruled or modified by the Supreme Court of Appeals." As such, the new court will wield a great deal of power over future family court proceedings, making these positions ones which will be very consequential for local litigants.

Out of the 25 names released by the governor's office Thursday, Oct. 14, three area residents have applied to be on the Intermediate Court of Appeals; Robert J. Frank, James J. Rowe, and Christine B. Stump.

Robert J. Frank of Robert J. Frank & Assoc. has been licensed to practice law in West Virginia since 2008. Born overseas while his father was serving in the Navy, Frank was raised in Colorado. He then graduated Cum Laude from Cornell College in Mount Vernon, Iowa in 1987. Frank received his Doctorate of Jurisprudence (JD) in 1990, graduating "With Distinction" from the University of Iowa College of Law.

Christine B. Stump, also a local Lewisburg attorney, graduated from Tulane University School of Law in 1986. After being a part of the Attorney General's Honor Graduate Program, Stump served as an assistant U.S. attorney in Virginia and North Carolina. Leaving the Dept. of Justice in 1998, she began practicing law in West Virginia ever since, specializing in family law.

James J. Rowe, formerly a judge on the state's 11th Circuit serving Greenbrier and Pocahontas Counties, was born in Alexandria, VA, and received a B.A. from WVU in 1972, and his JD from George Mason University in 1977. Rowe served on the WV Circuit Court's 11th Circuit for nearly 20 years after being appointed by former governor Gaston Caperton in 1997.

Greenbrier Valley Chorale reunites to rehearse for **Christmas Concert**

A few years ago, the Greenbrier Valley Chorale performed a song that included these lyrics: "Thro' all the tumult and the strife I hear the music ringing; It finds an echo in my soul - How can I keep from singing?"

Those words reflect the spirit of chorale members as they gathered on Tuesday, Oct. 5, for their first in-person rehearsal since Covid-19 shut them down in March of 2020, just a few days before their scheduled spring concert. Although this rehearsal was quite different from what they are accustomed to, the singers delighted in once again practicing for a Christmas concert that - if all goes well - will take place on Sunday, Dec. 12 at 3 p.m. at Carnegie Hall in Lewisburg.

Artistic Director Barbara Lutz has worked carefully with the board of directors to ensure that rehearsals and the performance will adhere to CDC guidelines and the recommendations of the American Choral Directors Association. The board has met almost monthly since the pandemic began to make it possible for the group to resume performing.

Although chorale members have not sung together in person in the past year and a half, they did manage to record a virtual performance of one of the songs scheduled for their cancelled concert. It was quite an undertaking. After only one Zoom practice, the singers made a video of themselves singing their part and then uploaded the files to Google Drive. Lutz was impressed that so many of the members, a number of whom are retirees, were willing and able to learn the process, which involved singing into a camera on

of their part through another. The circumstances that brought about

one device while listening to an audio file

the virtual performance were unfortunate, but a happy consequence was that a number of people who had moved away or for some reason stopped singing with the group were able to sing along from wherever they now live. Once all the files were in place, Kiersten White of One Woman Show Creations combined all the individual files into a video that can be found on the chorale's website, www.greenbriervalleychorale.org.

As rewarding as the virtual experiment was, nothing beats getting together and singing in person, so the excitement was palpable as the group met in the Carnegie Hall auditorium for the first rehearsal. Special masks have been ordered that are specially designed to make singing easier. Until they arrive, the members are wearing their own masks as they sing. Rather than rehearsing on stage, Lutz has spaced the singers throughout the auditorium to allow for social distancing.

Lutz was not sure what kind of response she would get when she announced that rehearsals were starting up again. She said she expected maybe 30 people to respond out of the group that usually numbers between 45 and 50. To her amazement, 44 people signed on, including six new members. "That turnout says to me that the

members feel comfortable with the protocols we have put in place. I was just thrilled so many came," Lutz said. Because of the recent surge of the

Delta variant, rehearsals started a month later than usual, and to keep within safety guidelines, rehearsals are only lasting an hour and a half instead of the usual two hours. For those reasons, Lutz has

See "Chorale"_____ Page 3

TITUS

Titus is a six-yearold male hound mix and weighs 65 pounds.





MINGMING MingMing is a twoyear-old female domestic shorthair.

These and other animals are available at the Greenbrier Humane Society, located at 151 Holiday Lane off of Rt. 60 West in Lewisburg. They are closed Sunday and Monday, and are open from 11 a.m. through 5 p.m. Tuesday through Saturday.

Their cat adoption fee is \$65 and covers spay/neuter surgery, first kitty vaccinations, rabies vaccine, de-worming, toe nail trim and flea treatment.

Their dog adoption fee is \$85 and covers spay/neuter surgery, first dog vaccinations, rabies vaccine, de-worming, toe nail trim, flea bath and flea treatment.

They also offer donation-based spay/neuter vouchers, and clinics are filled on a first-come, first-served basis. They use a lot of vets in the area but the clinics fill up fast! Fill out an application to help prevent animal overpopulation! Call 304-645-4775 for more information.

DON'T SHOP • ADOPT!

Briefly

American Heritage Music Hall, Inc.

located at 496 Island Park, Ronceverte is open to the public, all welcome, handicap accessible. Listeners and tourists welcome. Admission \$7 Tuesday nights, \$10 Saturday - Audience provides food. Doors open at 7 p.m. Jam & Dance every Tuesday 7 to 10 p.m. Saturday dance Oct. 23 will feature the Midland Trail Band 7 to 10:30 p.m. The Music Hall is available for weddings and parties. For more information call the Music Hall at 304-645-4667; Bill Evans at 304-392-6079; Grace Poe at 304-992-5852.

Addiction Screenings available

If you or a loved one is struggling with substance abuse, take the first step towards overcoming addiction. Call 1-800-431-1754 for free addiction screenings or referrals. For more information visit https://www. narcononnewliferetreat.org/blog/strange-side-effectsof-covid-19.html

Chorale

Continued from Page 2

planned a Christmas program that will include familiar favorites from past concerts, but there also will be some wonderful new additions.

"It might not be as polished as our usual concerts, but the important thing is just to get together and sing," Lutz said. "We have a passion to once again be the Greenbrier Valley Chorale."

Public Meetings

Gbr. Co. Farmland Protection Board meets on the fourth Thursday of each month at 10:30 a.m. at 804 Industrial Drive, Suite 5, in Maxwelton. The public is invited to attend. Call 304-520-3221 for more information.

Rainelle Town Council

meetings are held every second and fourth Monday of each month at 7 p.m. at Rainelle City Hall. The public is invited to attend.

DAT-Disaster training registration open

The American Red Cross is searching for volunteers in Greenbrier County for DAT-Disaster Action Team. Red Cross will provide training, either in person or via ZOOM, for volunteers to respond to families of house fires. After the initial training, DAT responds to home fire victims within two hours, night or day, rain or shine, either on the scene or coordinating remotely to provide immediate compassion and care. Greenbrier County currently does not have volunteers for DAT. Individuals or community service groups are encouraged to consider becoming a DAT volunteer to provide comfort and care to victims of house fires.

The American Red Cross will offer an informational session on Tuesday, Nov. 16 at 6 p.m. at the Henning Church of God on Vago Road. If you, or your organization are interested in attending please email your first name, last name and phone number to Katie. Thompson@redcross.org. You can also call or text to 304-962-

The training is free, but you must pre-register.

Greenbrier County Magistrate Court Convictions

Carl L. Daniel, Alderson, possession of meth, NCP, fine \$100

Rachael E. Biggs, Quinwood, petit larceny, NCP, fine \$50, jail 10 days - suspended and placed on 9 months unsupervised probation

Barbara S. Walkup, Lewisburg, approaching emergency vehicle, NCP, fine \$25

Dennis J. Boggs II, Lewisburg, unauthorized use of dumpsters, NCP, fine \$50 Matthew I. Bolen, Crawley, possession of controlled

substance without valid prescription, NCP, fine \$100 Samuel William Lehmiller, Charmco, driving in impaired state, NCP, fine \$100, jail 1 day - time served Misty D. Trent, Ronceverte, unlawful taking of vehicle, NCP, jail 7 days

Earnest L. Lyons, Williamsburg, conspiracy, NCP, fine \$50, jail 10 days - suspended and placed on 9 months unsupervised probation

Suits

In Re: The Marriage of: Janet Gay Lemons and David Loy Lemons

In Re: The Marriage of: Maggie Rose Hall and James Walker Hall

In Re: The Marriage of: Nelda Kay Sharp and Steven **Hunter Sharp** In Re: The Marriage of: Kendra Rebecca Rudd and

Christopher Michael Rudd In Re: The Marriage of: Barbara Sue Mitchell and

Harold Neal Mitchell In Re: The Marriage of: Kyle Jacob Smith and

Samantha Bock In Re: The Marriage of: Kristen Shardee Nobel and Abel Peter Nobel

In Re: The Marriage of: Stacy Ann Simpson and

Richard Williams

Greenbrier Valley Community Foundation's Third Quarter Review

tive to have the financial trust of the valley's nonprofit organizations, scholarship holders, churches, individual philanthropists, and businesses as GVCF grows for the benefit of the region as a whole.

2021 Q3 Highlights

Much of the summer is spent distributing scholarship awards. GVCF distributed over \$100,000 in scholarship awards from internally managed funds in 2021. The 2022 application for seniors is now open to students in the region with several students already getting a jump start on their application.

The third quarter also included grant awards from three GVCF managed funds. The Moore Family Community Fund provided a grant to the Greenbrier Valley Aquatic Center, as GVCF eagerly await the facility's opening. The Moore Family has been committed to supporting youth recreation programming in the Greenbrier Valley for generations and is happy to provide continued support to the Greenbrier Valley Aquatic Center.

The Mary B. Nickell Fund for Arts Education provides funding to support arts education programs in Greenbrier County. The 2021 recipients of the annual grant award are Davis Stuart for visual and performing arts programming and Carnegie Hall in partnership with Crichton Elementary for a Carnegie Classrooms session.

The Greenbrier Valley Women's Fund selected two recipients from Pocahontas County for the 2021 award season. The Committee gave support to High Rocks Educational Corporation's transformational summer camps, which offer academic and leadership training to young women in the region. Also selected was the Yew Mountain Center for their Wild and Wonderful Women in the Woods retreat, which offers healthful meals, time for reflection, guided group activities and walks, and arts experiences. The retreat is a time for women to unplug and recharge. GVCF is especially excited about this year's application, as they used the funding to provide scholarships to women serving on the frontlines of the COVID-19 pandemic. The Greenbrier Valley Women's Fund also provided sponsorship to the inaugural Greenbrier Valley Pride event in June.

In August, GVCF attended the State Fair of West Vir-

Communities In Schools

Communities In Schools of Greenbrier County (CIS-

GC) is the grateful recipient of the James F.B. Peyton

Grant. The \$40,000 award will assist CISGC in continu-

ing programs and case management for local students.

Last year, more than 4,600 students county-wide ben-

efited from services CISGC provided including school

supplies, food distribution, whole-school supports, tu-

toring, mentoring and more. Out of over 4,600 students,

CISGC site coordinators provided individualized case-

management to more than 340 students to help them

overcome academic, social/emotional, and behavioral

challenges. Additionally, CISGC assisted with basic and

emergency needs of students and their families through-

Serving all 13 public schools, Communities In

Schools of Greenbrier County is a 501(c)3 and relies

on the generosity and support of foundations and com-

munity members. CISGC could not carry out its mis-

sion "to surround students with a community of support,

empowering them to stay in school and achieve in life"

out the school year and summer break.

without partnerships such as these.

page.

receives James F. B.

Peyton Grant Award

As of Sept. 30, 2021, GVCF has \$18.5 million in ginia to support the Greenbrier Monroe Youth Livestock invested funds with City National Bank. Greenbrier Association's Youth Auction. GVCF purchased a hog Valley Community Foundation (GVCF) has long held from the auction, which the Foundation then had proa goal of \$20M in invested funds and as the Foundacessed locally and donated to the Monroe County Coalition approaches that threshold, GVCF is so appreciation, who will distribute the pork to various food banks throughout Monroe County.

GVCF joined Smooth Ambler Spirits in the inaugural Smoke and Barrel fundraiser, established to raise money for the Smooth Ambler GIVE Fund managed by the Foundation. The evening included a delicious meal and specialty cocktails, entertainment, a bourbon/cigar pairing, and a vintage bottle auction. The fund then distributed their first grant award, supporting LGBTQ+ youth in West Virginia.

GVCF gladly welcomed two new funds in the third quarter of 2021. The Pete and Marilyn Carpenter Fund, established to combat local food insecurity. COVID has taught us many lessons locally, one of which being the importance of local food pantries and delivery services. The Carpenter Fund will allow us to provide continued support to these vital programs in Greenbrier, Monroe, and Pocahontas counties.

Finally, GVCF welcomed the Russell and Virgie Wise Scholarship Fund, established by family of the late Greenbrier County residents. The scholarship will make awards to students in Greenbrier, Monroe, and Pocahontas counties, including nontraditional students and those pursuing trade school. Please direct any questions to Anne at 304-645-5620 or info@gvfoundation.org

Contact Anne Bowling Tuckwiller Phone: 304-645-5620 info@gvfoundation.org Greenbrier Valley Community Foundation P.O. Box 1682 Lewisburg, WV

Seneca Health Services receives \$5M in funds

The US Department of Health and Human Services (HHS) Substance Abuse and Mental Health Services Administration (SAMHSA) announced the distribution of funds to over 200 facilities across the nation. West Virginia received \$15 million for community mental health services. Senators Capito and Manchin announced Seneca Health Services, Inc. in Summersville, Southern Highlands Community Mental Health Center, Inc. in Princeton and Prestera Center for Mental Health Services, Inc. in Huntington will each receive \$5 million for community mental health services.

Marcie Vaughan, Pres/CEO of Seneca Health Services is excited to expand services across Greenbrier, Nicholas, Pocahontas, and Webster Counties. Ms. Vaughan indicates the CONNECT grant will work to reduce the number of individuals with mental illness or substance use disorder who become involved with law enforcement or admitted to hospitals. Program staff will work with officers and hospital staff to divert individuals to behavioral health supports instead of ERs or jails.

The program will also place connection hubs in small communities where individuals can walk into a set location and immediately be connected to same day behavioral health services. The CONNECT grant will provide immediate access to care through same day service, expanded crisis services in the community and reduce transportation barriers. Seneca Health Services is planning a meeting of com-

munity stakeholders for mid-November.

For the Record

Deeds

Rachel Bittinger and Randy Bittinger to The County Commission of Greenbrier County, a parcel, Irish Corner District

Rachel Bittinger and Randy Bittinger to The County Commission of Greenbrier County, 7,500 sq. ft., Irish Corner District

Robert Hall and Norma Hall to Peter Fannin LLC, 0.60 acre, Meadow Bluff District

Donna Gaye Bryant and Raymond Bryant to Kristen Kenney, 0.257 acre, Meadow Bluff District

Regina Lucas to Matthew Richmond, 1.749 acres, Anthony Creek District

Kerry Anne Halstead to William Hicks, 0.153 acre, Town of Alderson

Kimberly L. Martin to Michael Reid and Kelly Reid, 0.789 acre, White Sulphur Springs District

Jason K. Barnhouse to Liberty Hall West LLC, Lot No. 87, The Retreat on White Rock Mountain, White Sulphur District

Debra L. Smith to Mark Smith and Mary Paula Smith, Lot No. 31, Greenbrier Pines Subdivision, Lewisburg

Old White LLC to Hillary M. Murray and Matthew B. Murray, Lot No. 6, Greenbrier Sporting Club, White Sulphur District

Jacqueline C. Stuart to Paul E. Rogers, 2.254 Acres, Irish Corner District

Deanna L. Whitt to Stuart D. Whitt, 0.216 Acre, Frankford District

Mountain Messenger

The Weekend Newspaper for the Greenbrier Valley

LOCALLY OWNED AND OPERATED SINCE 1985

Strengthening Community and Promoting Diversity in the Greenbrier Valley

Mountain Messenger's **Properties & Lifestyles**

Our high-gloss, magazine style featuring area real estate PUBLISHED MONTHLY •

www.mountainmessenger.com The most extensive website dedicated

Phone Fax Mail Address Web page E-mail

to the Greenbrier Valley **How to Contact Us:**

(304) 647-5724

(304) 647-5767 P.O. Box 429, Lewisburg, WV 24901 122 N. Court Street, Lewisburg mountainmessenger.com ads@mountainmessenger.com

Office Hours

9 a.m. to 5 p.m. Monday -Friday

Subscriber Services

Editorial: We accept submissions for the following categories:

- ARTS & ENTERTAINMENT • CHURCH NEWS
- CLUB NEWS
- FARM NEWS
- GUEST EDITORIALS
- GUEST COMMENTARY • LETTERS TO THE EDITOR
- MILITARY NEWS NEWS STORIES OBITUARIES
- PRESS RELEASES SPORTS NEWS
- STORY IDEAS
- YOUTH ACTIVITIES

<u>Photos:</u>

We accept black & white and color photos to accompany news items or to showcase the region.

- **Advertising Opportunities** • CLASSIFIED
- DISPLAY ADS

RENEWALS

 LEGAL NOTICES REAL ESTATE REVIEW

SUBSCRIPTION PAYMENTS

contact us to request corrections.

Corrections:

We want to correct errors

we have published. Please

Contact Circulation for: CHANGE OF ADDRESS DELIVERY PROBLEMS

ENROLL NOW Liberty Tax Basic Tax Class Day class begins November 2nd.

LIBERTYTAX

For more information about CISGC, please call 304-661-1018, email director@cisgc.org or visit www.cisgc. org. You can also stay up-to-date through our Facebook

Call 681-318-3281 and ask for Mark. 161 Carpenter Drive, Lewisburg WV 24901

OPINION

Nature's Way

By Karen Cohen Master Gardener/Photojournalist/Artist

Invasion

Have you driven through a national forest and noticed towering hedge-like forms which resemble animals and creatures covered in large leaves standing amongst the trees? You might have thought that looks cute. Turns out that's kudzu, an invasive species. Back in 1876, it was introduced to the US for controlling erosion from banks along highways and roadways. It was thought to be attractive as a blooming ornamental vine and good forage

If you head down to the southern states, you will see kudzu consuming roadsides along highways and climbing up telephone poles and trees en masse. It is known as the plant that ate the South and is a creeping vine that has been found as far away as Oregon. The vines can grow as long as 100 feet in length, climb up healthy trees, and then compete for sunlight which both the trees and vines need for photosynthesis. The vines eventually win out. In times of drought, kudzu sends its roots down deep to source water and survive easily in dry periods. The heavy vines break tree limbs and will often uproot large trees, hence they destroy trees and can grow a foot per day. Whoa.

Non toxic control methods employ goats or cattle who will eat the kudzu. You can cut the vine if you can locate its source and keep mowing the area during its growing period. Let the vines die down on their own after cutting and don't pull on them because they are practically glued to the bark and will take most of it with them as

It is illegal to grow this devastating plant in many states. Herbicides can be used but are predicted to take about ten years of persistent applications to eventually kill the vines and eradicate them.

English Ivy is another invasive plant that many homeowners introduced for ground cover but it won't stay on the ground. Anything near it will be overtaken as it creeps along brick walls, smothers trees, and eats through wooden structures, your house for instance. It is native to Europe and was brought here by the early settlers as a decorative landscape plant. Easy to grow, it survives drought and poor soil.

Recommendations for removal: wear gloves because it can cause allergic skin rashes, cut it with clippers, bag it up and let it dry out inside the bag and die and then dispose of it. You can make a solution of vinegar and salt in water mixed with a tablespoon of liquid detergent as a natural herbicide to spray the spreading vines. This mixture works great on mold and weeds, too.

English Ivy is still sold at plant stores and the fast growing vine may be tempting but it is toxic to animals and humans. Periwinkle or vinca are also toxic to dogs if ingested. Skip those! My favorite ground cover is carpet bugleweed, aka ajuga. It is hardy in our state, spreads slowly and can be controlled easily by hand removal. It grows to 2-4 inches in height, likes sun or shade, good

ountain essenger

Sarah Richardson, Editor Kathy Hunter, Business Office Kathleen Stickley, Business Office Debra Smith, Advertising

Jeanette Albaugh, Production Layout Brad Miller, Production Layout Amanda Workman, Production Layout Mark Cunningham, Office Assistan Naomi Smith, Office Assistant



The Mountain Messenger is a weekly publication.
Periodicals postage paid at Lewisburg, West Virginia
The known office of publication is
Box 429, Lewisburg, WV 24901
USPS 031784 POSTMASTER: Send address changes to THE MOUNTAIN MESSENGER Box 429, Lewisburg, WV 24901

Subscribe to the Mountain Messenger

SUBSCRIPTION RATES:

Mailed to Greenbrier and Monroe Counties, \$32.00 Mailed, in State (WV) \$37.00; Mailed, out of State \$41.00 Web and Print Yearly Bundle, \$59.00 Phone (304) 647-5724

Name Phone Number Email Address Total Amount Enclosed WE ACCEPT VISA, MASTERCARD, DISCOVER & AMERICAN EXPRESS Account No. Expiration Date Signature

The Mountain Messenger Box 429, Lewisburg, WV 24901

Visit us at http://www.mountainmessenger.com

drainage and consistent rain. It blooms in the spring with purple blossoms. I move clumps into new ground areas by lifting a few of the plants out of the ground and tucking their roots into new ground with a light covering of leaves or soil. This plant roots quickly and easily. I have purple glossy patches around my mailbox, trees, and walkways that would normally need weed eating for weed control. Ingestion is not recommended but no toxic effects have been reported for cats or dogs. The only negative is that ajuga will creep into the lawn over the years if nearby and eventually take over.

Research before putting unfamiliar species into your garden. Use native plants which will love the climate and our soil conditions and will add beauty to your home!

Definition for invasive plants species:

- Non-native to the ecosystem under consideration
- Can cause economic or environmental problems
- Can harm human health

Please send your tips and comments to natureswaykaren@gmail.com

Commentary

Lessons learned from 1918 influenza pandemic

By Irma Smith Cadle, Grassy Meadows

The 1918 flu pandemic was the deadliest in recorded history. It claimed at least fifty million lives globally and probably more - over a period of nine months. Remarkably, even though this was dubbed the "Spanish" influenza, the first reported cases were reported among soldiers at Fort Riley, Kansas, in March 1918. As troops were sent to Europe during WWI, they carried the disease with them and infected both soldiers and civilians with whom they came in contact. It is believed it began as a mild virus and mutated in the European camps. The first reports of deaths came from Spain, hence its name.

The pandemic spread quickly and by summer of that year, thousands had died worldwide. Pneumonia was a common and deadly complication, as there were no antibiotics to fight viral or bacterial infections at that time. Indeed, it was not until 1928 that penicillin was discov-

In October 1918, the West Virginia Superintendent of Health ordered county health officials to report all cases of the virus, to quarantine all affected persons, and to close all public places. Many people wore masks in public and while caring for the sick. Regardless, some 71,000 West Virginians had contracted the disease in one month's time and 2,800 had died from it. During that year, 25% of all deaths in WV were from influenza and complications thereof. These numbers cannot be considered exact, as the medical profession was quickly overwhelmed and accurate records were not then kept.

During the height of the pandemic in WV, most people were cared for at home as there were few hospitals. Many communities had no medical assistance available at all. There were severe shortages of medical staff, supplies, and caskets. This disease was unlike any other known at that time. Patients could be fine in the morning and succumb by day's end. Others died more slowly from fluid buildup in their lungs. And it did not discriminate. It struck rich and poor, farmers and city dwellers. Huntington, WV, had more than 3,000 cases, with 200 deaths. Charleston recorded similar numbers. As things began to wind down, a druggist in Huntington declared on Oct. 18, 1918, that he believed the worst was over. The next day their Mayor, Mr. Leon Wiles, died from

West Virginia University was closed. Theaters, churches, and public gatherings were banned. A fraternity house at WVU was turned into an emergency hospital. It was also reported that the epidemic ran rampant through the WV coal fields. Some mines were closed for six weeks because there were so many miners sick

the disease.

and unable to work. Those able to work were kept busy - digging graves instead of coal.

In the U.S., the disease struck as much as 30% of the population and killed half a million citizens. Then, nearly as mysterious as its beginning, the epidemic went away around November 1918. Since 1918, the world has experienced three additional pandemics - in 1957, 1968, and 2009. The 1957 H2N2 and the 1968 H3N2 each resulted in an estimated one million deaths globally, while the 2009 H1N1 pandemic resulted in less than 300,000 deaths.

Many factors contributed to the 1918 pandemic. The world was still engaged in WW I and troops were all overcrowded while in transit and in the military camps. Health services were extremely limited; and a large percentage of the medical professionals were engaged in the war. Furthermore, diagnostic testing and remedies were non-existent; and technology and intensive care support was unavailable.

Fast forward to 2019. As mentioned earlier, penicillin was discovered in 1928. Diseases, such as polio, diptheria, measles, mumps, and smallpox, have been allbut eradicated due to aggressive vaccination programs mandated around the world. The United States has developed no less than three vaccines for COVID19. However, despite the vaccines' availability, the disease has claimed well over 700,000 lives in the U.S., alone, and more than 5 million worldwide. WV has had a quartermillion cases, resulting in nearly 4,000 deaths of our friends, family, coworkers, medical staff, and emergency responders. WV has one of the lowest vaccination rates in the nation - just 50% have been vaccinated. The state is racking up over 1,000 new cases every day - about 250 of whom are hospitalized in intensive care units - and 40-some people die in the state every day.

We have the tools, technology, knowledge and equipment to make this virus go away. But it will take everyone's cooperation. This does not just affect you, as an individual. It affects your entire household, your community, your county and state, your country - indeed - the entire world. Please step up and do your part to end this terrible pandemic. Get vaccinated. It's easy; it's free; and it's your responsibility as a citizen of the

world. e-mail letters to the editor and news stories to

news@mountainmessenger.com

Commentary

Attorney General Morrisey observes International Charity Fraud Awareness Week

West Virginia Attorney General Patrick Morrisey joined with a host of domestic and international partners in recognizing International Charity Fraud Awareness

The international effort offers tips for wise giving with the hope of helping charities and consumers avoid charity fraud. This year's initiative, which runs Monday, Oct. 18, to Friday, Oct. 22, features security tips for nonprofits and potential donors under the theme, "We Can Do This."

"There are so many people in West Virginia who have

big hearts and choose to donate to charitable causes," Attorney General Morrisey said. "However, it's important to donate using your head, not just your heart, to avoid potential fraud or identity theft. We are happy to participate in this important awareness initiative for our fourth year and encourage consumers with questions about charitable giving to contact our office."

General tips include being aware of the potential for fraud, taking time to check the legitimacy of a charitable organization and safeguarding cybersecurity and data.

Those concerned about the legitimacy of a specific charity or organization should confirm it is registered to solicit donations in West Virginia. That information can be accessed through the West Virginia Secretary of State's Office.

Additional tips to keep in mind include:

- Never feel pressured to donate immediately.
- Be suspicious of charities that ask for donations in cash, gift cards or via wire transfer.
- · Ask how much of an individual donation directly supports the desired cause.
- If the charity is unfamiliar, gather as much information as possible about the organization.
- Never rely on a group's sympathetic sounding name or its similarity to a well-known, reputable entity.
- Be wary of unsolicited calls that thank you for dona-
- tions that you do not recall making. · Verify any local chapter is authorized to solicit funds
- on behalf of its parent organization. • Go directly to the charity's website instead of clicking on a link to the desired group. Also, confirm the website starts with https:// as the "s" verifies a secure
- Be wary of any charity refusing to detail its mission, use of donations or proof of tax deductibility.
- · Keep records, including a letter confirming the charitable status of the organization, for contributions

International Charity Fraud Awareness Week involves a broad coalition of charities, regulators, law enforcers, financial service providers, representative and umbrella bodies, and other not-for-profit stakeholders whose goal is to raise awareness and share good practices in tackling fraud and cybercrime.

West Virginia's Attorney General is participating with the Federal Trade Commission and other U.S. and international partners.

Any West Virginian solicited to donate to a charity they think may be fraudulent can contact the Attorney General's Consumer Protection Division at 1-800-368-8808, the Eastern Panhandle Consumer Protection Office in Martinsburg at 304-267-0239 or visit the office online at www.wvago.gov.

The News

Is Just the Beginning



Your Family ... Your Interest ... Your Home ... Your World ... It's All a Part of Your Local Newspaper

Greenbrier & Monroe Counties \$32 In State \$37 Out Of State \$41 Print and Web Yearly Bundle \$59

> CALL NOW 304-647-5724 OR ORDER ONLINE! www.mountainmessenger.com

In-depth coverage of local news, lifestyle features & more! What's not to love?

To order by mail, please fill out and return to Mountain Messenger, PO Box 429, Lewisburg, WV 24901. Mountain Messenger Subscription

Your Billing Information Your Name: Billing Address:____ State:

Signature:_

Club & Church

Gum machine to help fund Scout trip



Tonya Martin in Girl Scout Troop 37400 recently remodeled an antique candy machine. She then filled it with gum and set it up at Moore's Laundromat in White Sulphur Springs. Proceeds from the gum machine will go toward her trip to London and Paris with her Girl Scout council, leader, and EF Tours next summer. If you're in the area or visiting the Laundromat, get a gumball for a quarter and help a local Girl Scout out.

Vietnam veterans' names sought for granite memorial in WSS

Vietnam Veterans of America, Eastern Highlands-Chapter #1072 is giving notice to the public about obtaining deceased veterans' names. The deceased names will be inscribed on the black granite at the Veterans' Memorial location in White Sulphur Springs. The deceased veterans must have an honorable discharge (DD 214) from the military branch that he or she served in and be a resident/mailing address in Greenbrier County. We would like to have enough names to complete the 48 names per black granite by Nov. 11, 2021, for the Veteran's Day celebration. For more information, you can get in touch with Jim Quick at 304-667-0591, Bobby R. White at 304-536-3538, or any member of the chamber.

Progressive CEOS meet

The Progressive CEOS met at the Extension Office with seven members for their October meeting. President Patty Gray opened the meeting by welcoming and thanking everyone for coming. Patty read one of Kitty Loudermilk's poems for her meditations.

Lynn Humphreys gave the Health Motivator's report which was on Selenium. Selenium is found in soil and pays an important part in proper functioning of the brain and thyroid. We get this through our diet of meat and grain services, which include fish, eggs, and bread. Brazil nuts have the highest concentration of Selenium.

A get-well card was signed by everyone for Mary Liz Richmond who is in the nursing home at White Sulphur Springs recovering from a bro-

Faye Honaker brought the traveling basket and Lynn took it home with

Patty handed out the Heritage Rec-

ipe booklets she had made from the recipes we brought her.

The November meeting will be our scrapbook meeting at the Extension Office with Betty Jo McNeel.

The December meeting will be at the Dutch Haas Restaurant.

Patty gave a very interesting and informative program on West Virginia Rivers. In West Virginia where Randolph, Pocahontas, and Pendleton counties meet, is the birthplace of rivers. These six rivers are Elk, Cheat, Jackson, Greenbrier, Tygart Valley, and the south branch of the Potomac. Rivers have played a big role in the development of West Virginia. Our economy of West Virginia depends on our rivers and streams.

Refreshments were provided by Mary Jirka and were enjoyed by all.

Those present were: Patty Gray, Lynn Humphreys, Sally Humphreys, Faye Honaker, Colleen Walton, Jean Foley, and Kitty Loudermilk.

Church **Bulletin**

Singers to join Community Christmas Cantata

Once again, the First Baptist Church of Fairlea welcomes the public to celebrate Christmas in song with a presentation of It's Christmas Time Again, also performed in 2018. The annual Community Christmas Cantata, under the direction of Jeff Bryant, will be presented Dec. 18 at 8:30 p.m. in the Chapel at The Greenbrier, and Dec. 19 at 7:30 p.m. in the sanctuary of First Baptist. A live orchestra will accompany the choir, featuring both local and regional musicians. Rehearsals (utilizing health safety precautions) will begin for interested singers on Sunday, Oct. 31, from 5 to 6:30 p.m. at First Baptist and will continue weekly on Sundays until the dates of performance.

To receive more information on this year's cantata or a full list of safety protocol measures to be followed, please email FBC's church office at fbcsharp@gmail.com or call 304-645-3533.

Ladies of the Henning Church of God hold October meeting

The Ladies of the Henning Church of God met on Tuesday, Oct. 12 in the church fellowship hall for their regular monthly meeting. President Carole Spencer presided and Donna Scott let in prayer.

Dyan Hefner presented the devotion, "In Like A Lion," with scripture reference Mark 4:41. The month of March can come in like a lion and go out like a lamb or vice versa. This does not always hold true. The wind can be wild or gentle, however, the Lord is in control of the wind. In Genesis 8:1, God stopped the rain by the wind after it had rained for forty days and nights with Noah and his family on the ark. In Exodus 14, Moses led the Israelites out of Egypt. The wind held back the Red Sea and kept the land dry. In Numbers 11, the Israelites journeyed for forty years. Some of them complained and God burnt them up. The people wanted meat. God supplied them quail brought in by the wind by sea. Those that lusted after the meat were hit by a plague and burnt up also. In Jonah 1:4, he was running away from God because he did not want to go to Nineveh. He could not hide from God. He was on a ship and there was a great wind. He was thrown overboard and was swallowed by a great fish and stayed there three days and nights. In Mark 4:35-41, Jesus and his disciples were on a little boat. They were very tired because they had just left the multitudes. The wind brought a great storm. The boat was full of water and Jesus was sleeping on a pillow. Jesus rebuked the wind

just by speaking, "Peace Be Still." God controlled the wind in all of these Bible stories. The wind can be fierce, knock us over, blow leaves, be cooling and be warm. God is still the "Master of the Wind." Do you know the "Master of the Wind?"

Barb Seldomridge brought us the missionary education report, "Miracle in Siberia." The communists closed churches and killed Christians in Siberia. James Albrecht was a child when his grandmother would close the curtains in the evening and teach him about the Bible in secret. When he was a teenager, Church of God youth came from Florida and he was saved and baptized. On Sept. 6, 1992, a school was opened and he was the spiritual leader. They teach science, math, physics, Bible and Christian education. Miracles are still happening in Siberia.

Jamie Harvey gave the treasurer's report and Pauline Perkins read last month's min-

The church will have a Pastor Appreciation dinner on Sunday, Oct. 24 after church. The group will serve the Maxwelton Ruritans on Oct. 28, Nov. 18 and Dec. 16. The group's Christmas dinner will be Dec. 7.

The next meeting will be held on Nov. 9. Cindy Fleshman dismissed in prayer.

Attending were: Barb Seldomridge, Carole Spencer, Cindy Fleshman, Carol Spencer, Donna Scott, Dyan Hefner, Evon Persinger, Jamie Harvey, Joan Vance, Marty Burns, Patty Owens. Pauline Perkins, and Peggy Seldomridge.

Celebration Month for Williamsburg CEOS Club

On Tuesday, Oct. 12, at the Williamsburg Historical Foundation Museum, the members of the Williamsburg Community Educational Outreach Club celebrated the 90th birthday of Cassandria Perkins. Blanche Knicely was also recognized for achieving her 85th birthday. Halloween was also celebrated with treats supplied by Linda Spencer.

Burl Post led the lesson on indoor herb gardening, and shared the history of herbs and the best way to grow them indoors. Other members participating were: Barbara Deeds, Laura Rose, Loretta Shirley, Patty Post, and Laura Ann Tiller.

The November club meeting will be held on Nov. 9 at the home of Blanche Knicely who will also be leading the lesson "History of the Star Spangled Banner." Members are also asked to bring PJ's and slippers for the children at the Greenbrier Valley Children's Home.

The lessons are provided by the West Virginia University Extension Service.

If you're interested in getting involved in the community, come to a meeting. It's a place to belong, learn, grow and have a good time with wonderful people who know how to make you feel welcome.

NRCTC offers free haircuts to students and veterans

Students in New River Community and Technical College's cosmetology program are providing free haircuts to Greenbrier County school students on Nov. 4 and to veterans on Nov. 11 at the West Virginia Army National Guard Armory in Lewisburg from 10 a.m. to 4 p.m.

Haircuts will be available on a firstcome basis.

"We're excited about the opportunity to help out our community while giving our students more hands-on experience," said Instructional Specialist of Barbering Crystal Yates.

Students in New River CTC's barbering, cosmetology, esthetics, nail technician and massage therapy programs also provide services at the College's Greenbrier Valley Campus salon in Lewisburg. For information on pricing and services, visit https:// www.newriver.edu/cosmetology-andmassage-therapy-services/ or call 304-

New classes will begin in January, and registration is underway for the spring 2022 semester.

Do you want government taking more control?



Elected officials are looking to make big changes

KEEP YOUR LEGAL ADS IN GREENBRIER COUNTY

The West Virginia Legislature is considering taking Greenbrier County legal ads and public notices out of the Mountain Messenger and onto a state government-controlled website in Charleston.

- Delinquent tax lists
- Property sales
- Election ballots Voting changes
- Tax increases ■ Project bids

■ Family court

- Government **budgets**
- Government financial
- statements Zoning changes

and other

public

notices

Contact your legislator today and tell them you want your legal ads and public notices in the Mountain Messenger:

> Stephen Baldwin stephen.baldwin@wvsenate.gov

> > **Jack Woodrum**

Barry Bruce

(304) 340-3131 barry.bruce@wvhouse.gov

Todd Longanacre (304) 340-3129 todd.longanacre@wvhouse.gov

NEW RESIDENTS WANTED BY:

793-3009.

Greenbrier Greeters

If you have recently moved to this area, please contact us for a free welcome visit. We would be glad to share gifts and information about the area, provided free by local businesses and professional services.

Barnwood Living • Caring Acres Farm • Cartier Raine Spa • Bella The Corner Gourmet

City National Bank • Cornerstone IGA-Philip Cutlip Creative Kitchens • Edith's Store • Fairlea Animal Hospital

The Ferrell Eye Clinic, P.C. • First Baptist Church, Fairlea

Grassroots Church • Greenbrier Bowling & Rec. Center • Greenbrier Recycling Center

Greenbrier Valley Brewing Company • Greenbrier Chevrolet Buick Greenbrier Chiropractic Center-Dr. Timothy Pence • Greenbrier Medical Arts Pharmacy

Greenbrier Valley Medical Center • Greenbrier Valley Theatre Greenbrier Valley Veterinary Hospital • The Heart Center-Thomas W. vonDohlen, M.D.

> Knight Henderson-American National Insurance Lawrence J. Ickes, CPA, A.C. • Lewisburg United Methodist Church

Lewisburg Veterinary Hospital, Inc.-Dr. Mary Ann Mann

Mary Kay Cosmetics-Erica Buzzard • Mountain Messenger Olive + Shea Natural Nail Studio • Post Net • Premier Bank • Robert C. Byrd Clinic

Sandy Epling-State Farm Insurance • Seneca Trail Animal Hospital Shuck Memorial Baptist Church • S.J. Neathawk Lumber

Spare Time Sports Bar & Grille • St. James Episcopal Church St. Thomas Episcopal Church, WSS • State Farm Insurance-Chris Hall

Summit Community Bank

Heather Blake, Owner 304-646-2624

Alice Hollingsworth 304-645-3788 greenbriergreeters@gmail.com

OBITUARIES

Mary Austin Nottingham

Wilson, NC-Mary Austin Nottingham, 92, passed away Wednesday, Oct. 20, 2020.

She was born in Ronceverte, the daughter of the late John H. and Sue Allen Austin of Alderson.

She is survived by two sons and their wives, four grandchildren and six great-grandchildren.

A graveside service was held on Monday, Oct. 18, in Alderson cemetery where Pastor Derek Hall officiated.

Obituary submitted by Lobban Funeral Home, Alderson, WV.

John Joseph Paonessa, Jr.

Sophia-John Joseph Paonessa, Jr., 69, passed away Monday, Oct. 18, 2021 at Raleigh General Hospital, Beckley, WV.

John was born July 29, 1952 in New Britain, CT, the son of the late John J. and Delores V. Dagata Paonessa, Sr.

He was of the Catholic Faith and had worked as a baker at The Greenbrier Hotel for 15 years.

Surviving Mr. Paonessa are his daughters, Nickole Spencer of Clintonville, and Angel Paonessa of Sophia; grandchildren, Winter and Lyla Spencer and Exavier and Kingston Boone; sister, Denise Fish of Nashville, TN; and his brother, Jimmy Paonessa of Stuart, FL.

It was John's request to be cremated a celebration of Life to be held at a later date in Florida.

In lieu of flowers the family suggests donations be made to Wallace & Wallace Funeral Home to help with expenses.

Please send online condolences by visiting www. WallaceandWallaceFH.

Andrew Detch



Lewisburg-Andrew Detch passed away peacefully on Saturday, Oct. 15, 2021 at home with his wife, Helen holding his hand.

He was born Oct. 2, 1920 in Wendell, WV, to Lewis and Kristina Nagy Detch When he was about three years old his parents moved to Rivesville, WV.

Preceding him in death were his parents, his brothers, Lewis, John, and Alan Detch; his sisters, Mary Black, Rose Drabish, Ester Janeczek and Helen Huffman; and his beloved son, Steven Andrew Detch.

He is survived by his wife, Helen Asbury Reniers Detch; son, Michael Dean Detch (Antanina) and three grandsons, Andrew Ross Detch, Samuel Thomas Detch, and Michael Anthony Detch; one great-grandson, Roman Samuel Detch and daughter-in-law, Janet Detch; in addition to many nieces and nephews.

After high school he attended Fairmont Business College. He then joined the Navy and served during World War II. While stationed in Charleston, WV and working in the Office of Naval Intelligence, he met the Love of His Life, Helen. They were blessed with 77 years together.

After WWII, he attended Fairmont State Teachers College (now Fairmont U) and WV Law School, graduating in 1950. He and Helen then moved to Lewisburg where he practiced law for 35 years. After his retirement, they spent their winters in Florida but always came to West Virginia for their summers.

He had a great love for his family and friends. He was loved by many and will be deeply missed.

He was always happy to help others. He enjoyed many activities throughout his life, including fishing, hunting, bowling, golf, traveling and reading. He was a member of the Lewisburg Elk's Lodge where he served as Exalted Leader and State District Deputy.

He was a member of the Lewisburg United Methodist Church where he served on the Board of Trustees and also a Sunday School teacher.

The family would like to express their gratitude to his caregivers, Georgia Moore, Debbie Blankenship, Lisa Kuhn, Kelly Davis, Sue Wilson and Mary Ann Andrews, who lovingly helped care for him.

A private family Memorial Service will be held in Rosewood Cemetery and Burial in the family plot.

In lieu of flowers, expression of sympathy may be made to Hospice Care, 1265 Maplewood Ave., Lewisburg, WV 24901

or The Lewisburg United Methodist Church, P.O. Box 69, Lewisburg, WV 24901.

Wallace & Wallace Funeral Home in Lewisburg is in charge of arrangements. Please send online condolences by visiting www.WallaceandWallace-FH.com

Ann Arthur Benedict



Benedict passed quietly in the early morning hours of Friday, Oct. 15, 2021 after a long struggle with dementia.

She was born Nov.

She was born Nov. 17, 1933, in Winchester, VA, graduated from John Handley High School, Winchester and Hollins College, Hollins, VA.

On Aug. 10, 1957, Ann married Cleveland Keith Benedict at Christ Church, Winchester, VA. Ann and Cleve have three children, Cooper (Candie) of Lewisburg, Ruth (John) Mercer of Cleveland Heights, Ohio, and Pinckney (Laura) of Carbondale, Illinois. They have 10 grandchildren and 2 great-grandchildren.

Ann never refused a challenge. In the 1960s, she accepted a challenge from Tommy Sydenstricker, Manager of the West Virginia State Fair, to rejuvenate and manage the State Fair Horse Show. This job led her to help organize a precursor of the Greenbrier County 4-H Horse Show. She was a member of the Board of the Family Refuge Center during its early years. She served until the Refuge Center Shelter was established and the organization fully accepted by the community. Ann served in virtually every leadership capacity at St. James Episcopal Church in Lewisburg; from choir to Vestry, Senior Warden to Chair of a Building Committee. Ann led a West Virginia Diocesan Committee which created the New Dynamics Fund for the '90s and helped raise initial funding. She also served on the Diocesan Commission on Ministry for two bishops. During the years, Ann found time to serve as a Girl Scout Troop leader

and as a Board Member of

the Black Diamond Council of the Girl Scouts of America.

Ann was an original or-

ganizer of the Greenbrier

Valley Theatre, in the ear-

ly days a summer theatre in a tent on the banks of the Greenbrier River. The Theatre moved through assorted venues until the Greenbrier Valley Airport Authority offered space at the Airport. An old barn was dismantled and "The Barn at the Airport" became the theatre's home for approximately 20 years. Eventually the frequent presence of wildlife in the dressing rooms and under the bleachers, plus a need for air-conditioning, the need for a permanent home became obvious. Ann loved to tell how she secured the purchase of the theatre's present home on Washington Street on then Artistic Director Cathey Sawyer's birthday. She was thoroughly committed to the financing and remodeling of the original Leggett's Building. However, her love of theatre went far beyond her devotion to GVT the organization. She loved the stage from the discipline of performing to the limelight and appreciation of the audience. She starred in a range of roles from farce/comedy to intense drama, loving every minute of time on stage. Her dedication to theatre and her skill on the stage led to her membership in the Actors' Equity Association, an accomplishment of which she was enormously proud. When dementia made learning lines impossible, she retired and loved watching other talents develop on the GVT stage.

Ann Benedict will be remembered by many for a life of accomplishment, well lived.

Friends are invited to an informal gathering to celebrate Ann's life on Friday, Oct. 22 at the Dutch Haus Restaurant, 368 Brush Road, Lewisburg, from 6 to 8 p.m.

The Funeral liturgy will be held on Saturday, Oct. 23 at 11 a.m. at St. James Episcopal Church, 468 Church Street, Lewisburg. All are welcome to attend.

Gifts in lieu of flowers may be sent to The Greenbrier Valley Theatre, 1038 E Washington St., Lewisburg WV 24901 or to Peyton Hospice House, 1265 Maplewood Ave., Lewisburg WV 24901.

Wallace & Wallace Funeral Home in Lewisburg is in charge of arrangements. Please send online condolences by visiting www.WallaceandWallace-FH.com

Annie Finney Davis



White Sulphur Springs-Annie Finney Davis, known to her family as "Gibby," 88, passed away Thursday, Oct. 14, 2021 in her home.

Gibby was born in Jenkins Jones, WV, on Apr. 24, 1933 to the late Profit, Sr. and Essie Finney.

She was a graduate of Gary District High School in Gary, WV, and attended Bluefield State College, where she majored in Home Economics and was initiated as a member of Alpha Kappa Alpha Sorority, Inc. Annie began her career at the Elks Club in Bluefield, WV before moving to White Sulphur Springs in 1966. She was employed with Burlington Ribbon Factory, Greenbrier County Extension, Greenbrier County Schools (where the students loved her thick crust pizza) and retired from The Greenbrier after 25 years of service. While in high school, Annie met the love of her life Bobby Davis and the two spent 68 wonderful years married and built a beautiful legacy.

Her favorite pastimes were sewing and cooking. She passed her love of cooking to her son Rod, daughter Tammy and oldest granddaughter Kisha. Annie is best known to many for her love of dressing up. She taught her granddaughters "a lady always looks good." In her final months, Annie enjoyed her time in Virginia with her daughter Tammy and granddaughter Tiffany. Tiffany turned her into a "maxxinista"

by introducing her to TJ Maxx. She touched many lives in her lifetime.

She was proceeded in death by her parents, Profit, Sr. and Essie Finney; husband, Robert "Bobby" Davis; son, Marcus Davis; sisters, Oneida Jones, Virginia Scott, Irene Houston and Willa Harding.

She is survived by sons, Roderick and Steve Davis of White Sulphur Springs; daughter, Tammy Davis of Woodbridge, VA; brothers, Profit Finney, Jr. and Ronald Finney; sisters, Oneida Maxwell and Angeline Whitaker; grandchildren, Taquisha and Larry Smith, Roslyn and LeSean Brown and Erica Davis all of Atlanta, GA, Tiffany Davis and Kevin Robinson of Woodbridge, VA, Ryian Carter and Teddy Robotham, Jr. of Colorado Springs, CO; great-grandchildren, Khalil Carter, LaDanian Smith and Kylel Robinson; special granddaughters, Jenna Shernsky and Kayla Mann; and a host of nieces, nephews and friends. A celebration of life for

A celebration of life for Annie "Gibby" was held on Thursday, Oct. 21, at First Baptist Church in White Sulphur Springs, where Pastor Greg Scott officiated. Commitment ceremony will be at Restlawn Memorial Gardens in Bluefield, WV, for immediate family only.

Wallace & Wallace Funeral Home in Lewisburg is in charge of arrangements. Please send online condolences by visiting www.WallaceandWallace-FH.com

Cecil C. Rider



White Sulphur Springs-Cecil C. Rider, 97, passed away Tuesday, Oct. 19, 2021 at Greenbrier Valley Medical Center following a long illness.

He was born Mar. 12, 1924 in the area of Meadow Creek now Sherwood Lake. He was the son of the late Clarence H. Rider



www.morganfh.net FB-@morganfhwv

James "Richie" Holliday II, CFSP Owner/Licensee In Charge Chapel Seating For 400 Comfortably Well Lit Parking Lot With 125 Spaces

12 Reserved For Those With Exceptionalities Wheelchair Accessible – Modern Technology Headstones, Markers and Memorials



252 Montvue Drive, Lewisburg, WV 24901 304-645-1851

Find the right senior living option for your mom or dad with our personalized process

Our service is free, as we're paid by our participating communities and providers.



DENTAL Insurance

If you've put off dental care, it's easy to get back on track. Call Physicians Mutual Insurance Company now for inexpensive dental insurance. Get help paying for the dental care you need.

Getting back to the dentist couldn't be easier!

CALL TODAY 1-855-405-3412

Dental50Plus.com/press

EDEE 1 ()

Get your FREE Information Kit

Product not available in all states. Includes the Participating (in GA: Designated) Providers and Preventive Benefits Rider. Acceptance guaranteed for one insurance policy/certificate of this type. Contact us for complete details about this insurance solicitation. This specific offer is not available in CO, NY; call 1-800-969-4781 or respond for similar offer. Certificate C250A (ID: C250E; PA: C2500); Insurance Policy P150 (GA: P150GA; NY: P150NY; OK: P150NK; TN: P150TN). Rider kinds: B438, B439 (GA: B439B).

BITUARIES

and Mary Dilley Rider.

Cecil was an avid hunter all his life, he loved to recount his hunting stories to his family and friends.

He worked at The Greenbrier Hotel as air conditioning and refrigeration maintenance journeyman for 37 years and loved it. Cecil was the oldest living member of Local \$37.

He loved the word of God and was a charter member of the White Sulphur Springs Baptist Church on Willow Street.

Other than his parents, he was preceded in death by his wife of 57 years, Betty G. Lawhorn Rider; brothers, Howard Rider and Fred Rider; and sisters, Violet Carter and Edith Piefer.

Among those left to remember Cecil are his daughters, Gladys Wykle and husband Kenneth of Neola and Barbara Holmes and fiancé Bob Dudley of Harts Run; sisters, Faye Sea and Lorene Phillips; grandchildren, Tanya Hall and husband Jason, James Honaker, Cecil Honaker and wife Beth and four great-grandchildren, Ethan, Kaylie, Katheryn and Anna.

Graveside services will be Friday, Oct. 22, at 2 p.m. at May Chapel, Neola, with Rev. Randy Gilliam officiating.

Wallace & Wallace Funeral Home in White Sulphur Springs is in charge of arrangements. Please send online condolences by visiting www.WallaceandWallaceFH.com

Sarah Elizabeth **Droste Brown**



Sarah Elizabeth Droste Brown was born Apr. 8, 1928 to Fred and Pearl Droste.

She graduated Greenbrier High School, and then went on to graduate Longwood College in 1951 with B.S. in Elementary Education. She was a member of First Presbyterian Church in Charleston, WV.

Sally was predeceased by her parents; a brother, Frederick Droste, Jr.;

sisters, Dorothy Droste, Mildred Droste, and Martha Gillum (Marvin); husband, James K. Brown; son-in-law, Peter Stephens, and great-grandson, Thomas Whitman LaRue.

She is survived by her three daughters, Carolyn Cleaton (Allen), Patricia Sterner and Julia Silber (Mike); six grandchildren, Elizabeth LaRue (Kevin), Peter Stephens (Jen), Katie Sterner (Matt), Suzie Sterner, Z ck Silber (Paige), and Allison Silber; seven great-grandchildren, and two greatgreat grandchildren.

Sally loved gardening, playing the piano, golf, canning, knitting, painting and reading. But above all, she truly loved being a mother and grandmother. She loved to hear everything that was going on in everyone's lives and looked forward to their calls and visits. Her family gave her great pride. Her youngest great-grandchildren were particularly blessed to spend nearly every day of their lives with her, and she loved to watch them play the piano, or play with their little toys on her bed. A private funeral ser-

vice will take place at Ronceverte Presbyterian Church, with Rev. Stephen Baldwin. Interment will follow in Rosewood Cemetery, Lewisburg.

In Lieu of flowers, donations of sympathy may be made to Ronceverte Presbyterian Church, 261 Locust Street, Ronceverte WV 24970.

Wallace & Wallace Funeral Home in Lewisburg is in charge of arrangements. Please send online condolences by visiting www.WallaceandWallace-FH.com

James Burliegh Nelson, Jr.



Alderson-James (Jimmy) Burliegh Nelson, Jr., 51, passed away Friday, Oct. 15, 2021 at the Greenbrier Health Care Center in Fairlea.

Born Nov. 7, 1969 in Fairfax, VA, he was a son of Susan Mary Pennington Nelson and the late James Burliegh Nelson, Sr.

Jimmy was a member of the Johnson Memorial United Methodist Church.

Jimmy is survived by his mother; sister, Tracy Sue Nelson of Suffolk, VA; brother, Ricky Nelson of Alderson; and four nephews, Nathaniel James Nelson, Christian Lee Phillips, Jeremiah Michael Nelson, and John Brookman Nelson.

Graveside services were held on Thursday, Oct. 21, at Roselawn Cemetery in Princeton, WV, where Pastor Jeffery Kanode officiated. Burial followed in the cemetery.

Visitation was held before the service on Thursday at the Lantz Funeral Home in Alderson.

In lieu of flowers donations of sympathy may be made to the Johnson Memorial United Methodist Church, P.O. Box 144 Alderson, WV 24910.

Online condolences may be made at Lantzfuneralhome.com

Lorena Elsie Salisbury Hoover



Charmco-Lorena Salisbury Hoover was born Oct. 9, 1937 at Dry Branch, Pocahontas County.

She was the daughter of Rolland Salisbury and mother, Gatewood Conrad Salisbury.

Lorena E. Salisbury was married to Jack Hoover on June 3, 1956.

She is survived by three sons and two daughters, Jackie V. Hoover and wife Darlene Hoover of Summerfield, OH, Ronald Hoover and wife Mary Hoover of Buckhannon, VA, Jody Hoover and wife Gina Hoover of Troutville, VA; daughters, Carol Lancaster and husband John Lancaster of Hico, WV and Denise Minor and husband Dr. William Minor of Ruff Creek, PA; 14 grandchildren, 28 great-grandchildren and two great-grandchil-

Left to cherish Lorena's memory is one sibling, Delbert Salisbury of Windsor Heights along with several nieces, nephews and great-nieces and great-nephews.

Preceding Lorena in death besides her parents are her husband, Jack Hoover and sister, Rinda Ato Weaksus of Sacramento, CA.

She was a member of Gordon Freewill Baptist Church in Charmco. She was faithful to visit people from the church and was a member of the mission circle. She had the gift of hospitality and enjoyed cooking for others and was known for her delicious pies and cakes. Lorena was a full-time mother and homemaker. Lorena loved the outdoors and spent time trout fishing, gardening, canning and camping. She loved spending time with her family.

Funeral service will be at 12 noon of Sunday, Oct. 17, at Wallace & Wallace Funeral Home in Lewisburg with Speaker, Jackie Hoover. Burial will follow in the Wallace Memorial Cemetery.

Friends may call one hour prior to the service.

In lieu of flowers family request donations go to West Virginia Alzheimer's Association, 1601 2nd Avenue, Charleston, WV 25387 or visit the website at www.alz.org/wv

Wallace & Wallace Funeral Home in Lewisburg is in charge of arrangements. Please send online condolences by visiting www.WallaceandWallace-FH.com

James Paul Hanna



Frankford-James Paul "Arnold" Hanna, passed away Sunday, Oct. 17, 2021.

Born Feb. 17, 1963, in Union, he was the son of Shelby Jane Decker Hanna and the late Joseph Sidney Hanna, Jr.

Arnold was a longtime employee of Perk Organic Farms. He enjoyed hunting, fishing and would often drive the back roads to pass the time and clear his head. He was loving and caring and was always helping someone in need. He was dependable and loved raising his garden. Arnold was an avid WVU

death by his wife, Cindy Caruthers Hanna and a nephew, Chance Erskine.

Including his mother, he is survived by his companion of six years, Cindy White; daughter, Ashley Bennett (David); brother, Terry Hanna (Sharon); sisters, Judy Fogus (Pete) and Julia Erskine (Steven); and the light of his life, his granddaughter, Mariahlynn Jane Bennett all of Frankford, WV.

Visitation will be 12 noon to 1 p.m., Saturday, Oct. 23, at the Morgan Funeral Home Chapel, 252 Montvue Drive, Lewisburg, WV.

A memorial service will follow at 1 p.m.

We will be following COVID-19 recommendations and request all guests wear a mask and be mindful of social distancing.

Online guestbook may be signed at www.morganfh.net

Kathleen Ruth

Ewing

Frankford-Kathleen

Ruth Ewing, 71, passed

away Thursday, Oct. 14,

2021 at Peyton Hospice

House in Fairlea with

family and friends by her

She was born July 19,

1950 in Greenfield, MA to

the late Robert and Win-

Kathleen was a retired

child advocate with the

Family Refuge Center

in late 2012. She was a

member of the Feder-

ated Church in Massa-

chusetts. Kathleen was

the most caring, kind and

thoughtful person anyone

knew. Her acts of kind-

ness lead her to her call-

ing at the Family Refuge

Center, her involvement

with the Child Youth Ad-

vocacy Center (former

Board Member) and vol-

unteering in the commu-

nity focusing on family

and children. Kathleen's

love for horses lead her

to raising Morgan horses

and working with several

horse owners to provide

the opportunity for the

developmental challenged

children to work and ride

horses. She was a quiet

Angel that served others

without wanting any rec-

ognition. To sum things

up she had "Peace at the

Surviving are her hus-

band David Lowman;

sisters, Pamela Walker

Center."

fred Day Ewing.

(Stephen) of Hendersonville, NC and Sandra Hoyt (David) of Coventry, CT; brother, Christopher Ewing (Debra) of Henderson,

NC; sister-in-law, Suzanna Cook of Murfreesboro, TN; and several nieces and nephews. It is Kathleen's wishes

to be cremated and a memorial service to be held at a later date. In lieu of flowers the family would like for memorial contributions to be made to either: The Fam-

ily Refuge Center P. O. Box 249, Lewisburg, WV 24901 or Peyton Hospice House 1265 Maplewood Ave., Lewisburg, WV 24901 or call 304-645-Wallace & Wallace Fu-

neral Home in Lewisburg is in charge of arrangements. Please send online condolences by visiting www.WallaceandWallace-FH.com

Terry McClung



Frankford-Terry Lynn McClung, 61, passed away Monday, Oct. 18, 2021 at Greenbrier Valley Medical Center.

Born Nov. 9, 1959, in Elkins, she was the daughter of the late Ralph and Ernestine Barbara Moore Heavner.

Terry had worked for over 25 years at Food and Friends. She was a longtime auxiliary volunteer for the Frankford Fire Department and had previously volunteered on the ambulance service.

Survivors include her loving husband of 26 years, Bruce McClung; Bradley sons, Miller (Tammy) of Frankford, and John McClung of Williamsburg, WV; daughters, Pamela Sue Miller. and Julie Hinkle (Steve) all of Lewisburg, WV and Angela McClung of Organ Cave; brothers, Ralph Heavner of Lewisburg, and Jess Heavner (Bev) of Asbury; sister, Kathleen Gladwell of Ronceverte; 13 grandchildren, one great-grandson and sev-

eral nieces and nephews. Visitation was Thursday, Oct. 21, at the Morgan Funeral Home Chapel, Lewisburg. The funeral service followed. Burial was in Rosewood Cemetery.

Online guestbook may be signed at www.morganfh.net

In addition to his father, he was preceded in

Presented by ingevity Saturday

November 6, 2021 Registration

begins at 8:30 a.m.

Races will begin and end at the Intervale Trailhead, Jackson River Scenic Trail, 1903 Dressler Drive, Covington, VA 24426

Half-Marathon 10K 9:30 a.m. \$50.00

9:45 a.m \$35.00

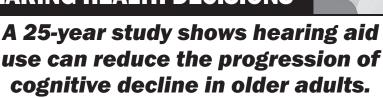
10:00 a.m \$30.00


To register, visit: www.runforboyshome.org or for more information call: (540) 965-7707. All proceeds to benefit Boys Home of Virginia

VISIT US ONLINE AT

WWW.MOUNTAINMESSENGER.COM

COGNITIVE DECLINE RISK AWARENESS & HEARING HEALTH DECISIONS





Using your hearing, just like exercising a muscle, makes it stronger and more effective. Reduced hearing stimulation due to untreated hearing loss can lead to atrophy of functional brain pathways. This can negatively impact hearing ability and speech comprehension and

may increase the risk of dementia.



THE SOONER, THE BETTER.

Many people with gradual hearing loss delay vital testing.





206 Dawkins Drive, Lewisburg 304.647.4327 greenbrieraudiology.com

Dear Recycle Lady,

Dear Recycle Lady,

What are fair trade products? Seeking Answers

Dear Seeking Answers,

Fair trade products are products that are sustainably and ethically produced by workers who are paid a fair wage. According to www. fairtradeamerica.org, the Fairtrade Seal is the Most Recognized & Trusted Ethical Label in the World. Fair Trade coffee is one of the more recognized products and is available locally. Other fair trade products include tea, sugar, clothing, chocolate, wine, decorations, and beauty products. Readers, if you know where any of these items can be purchased locally, please let me know.

Dear Recycle Lady,

When I opened a box containing my prescription, the use and direction sheet was folded several times and held together with a soft glue. Can this folded sheet be recycled without being unfolded? Must the glue be removed? The prescription inside was in an aluminum foil

HELP WANTED

CAREGIVER

Looking for someone caring, understanding,

compassionate and trustworthy to stay

evenings/nights with elderly woman

with dementia. Monroe County.

60+ preferably. References required.

Please contact us at

julie@mountainmedianews.com,

304.520.4062 or call 304.667.7265.

packet with directions printed on a label glued to the foil. Must the label be removed before recycling the aluminum foil?

Cheers for Eco-friendly Packaging Dear Cheers for Eco-friendly

The folded sheet of paper can be recycled in its original condition and the glue does not need to be removed. However, the label on aluminum foil packet must be removed before the foil is recycled with aluminum foil and pans. Kudos to the company for its environmentally friendly packaging. Hopefully, more companies will consider eco-friendly packaging for their products.

Dear Recycle Lady,

What is a green burial? News to Me

Dear News to Me,

Green burials are eco-friendly

burials. No embalming chemicals are used. The body is buried in a biodegradable coffin or wrapped in a shroud. There is no burial vault. Further information and a state listing of cemeteries and funeral professionals who provide these services can be found at www.GreenBurialCouncil.org. Direct burials are a similar to green burials but are not as eco-friendly. In a direct burial there is an immediate burial of the body in a simple container, without embalming or viewing. Green burials or direct burials can both be followed with a graveside service or memorial service at your place of worship.

Have questions about recycling, or interesting information about recycling? Send questions or requests to recyclelady@greenbrier-swa.com. Dear Recycle Lady is sponsored jointly by the Greenbrier Recycling Center and Greenworks Recycling.

FOR RENT NO WAITING LIST

One Bedroom, Section 8 Apts. Elderly 62+ Handicapped or Disabled. Regardless of Age. All Utilities Included. On Site Laundry Facilitates.

Apply At **Hinton House Apts.**

495 Stokes Drive. Office Hours M-F 8-4. 304-466-5299



WWW.MOUNTAINMESSENGER.COM



Why Not Rent U Once A Yew?

152 N. SENECA TRAIL FAIRLEA, WV

304-645-7326



West Virginia Statewide Classified Network

Featured in WVPA Newspapers Across West Virginia

CAREER

TRAIN ONLINE TO DO MEDICAL BILLING! Become a Medical Office Professional online at CTI! Get Trained, Certified & ready to work in months! Call 877-635-0244. The Mission, Program Information and Tuition is located at CareerTechnical.edu/consumer-information. (M-F 8am-6pm ET)

HELP OUT

DONATE YOUR CAR TO KIDS. Your donation helps fund the search for missing children. Accepting Trucks, Motorcycles & RV's too! Fast Free Pickup -Running or Not -24 Hour Response -Maximum Tax Donation -Call (888) 515-3814

DONATE YOUR CAR TO UNITED BREAST CANCER FOUNDATION! Your donation helps education, prevention & support programs. FAST FREE PICKUP - 24 HR RESPONSE - TAX AT&T Internet. Starting at \$40/month DEDUCTION 1-888-981-8027

HEALTH/MEDICAL

LOOKING FOR ASSISTED LIVING, memory care, or independent living? A Place for Mom simplifies the process of finding senior living at no cost to your family. Call 1-888-918-8270 today!

STROKE AND CARDIOVASCULAR DISEASE are leading causes of death, according to the American Heart Association. Screenings can provide peace of mind or early detection! Contact Life Line Screening to schedule your screening. Special offer - 5 screenings for just \$149. Call 1-855-915-3562

DON'T LET THE STAIRS LIMIT YOUR MOBILITY! Discover the ideal solution for anyone who struggles on the stairs, is concerned about a fall or wants to regain access to their entire home. Call AmeriGlide today! 1-844-592-5113

PORTABLE OXYGEN CONCENTRA-TOR May Be Covered by Medicare! Reclaim independence and mobility with the compact design and long-lasting battery of Inogen One. Free information kit! Call 833-274-3943'

UP TO \$15,000.00 OF GUARANTEED Life Insurance! No medical exam or health questions. Cash to help pay funeral and other final expenses.Call Physicians Life Insurance Company-888-217-5559 or visit www.Life55plus. info/wv

DENTAL INSURANCE from Physicians Mutual Insurance Company. Coverage 1-855-736-4350

for 350 plus procedures. Real dental insurance - NOT just a discount plan. Do not wait! Call now! Get your FREE Dental Information Kit with all the details! 1-855-405-3412 www.dental50plus. com/press #6258

APPLYING FOR SOCIAL SECURITY DISABILITY or Appealing a Denied Claim? Call Bill Gordon & Assoc. Our case managers simplify the process & work hard to help with your case. Call 1-844-448-0317 FREÉ Consultation. Local Attorneys Nationwide [Mail: 2420 N St NW, Washington DC. Office: Broward Co. FL (TX/NM Bar.)]

INTERNET/TV

4G LTE HOME INTERNET Now Available! Get GotW3 with lightning fast speeds plus take your service with you when you travel! As low as \$109.99/ mo! 833-586-1598

w/12-mo agmt. Includes 1 TB of data per month. Get More For Your High-Speed Internet Thing. Ask us how to bundle and SAVE! Geo & svc restrictions apply. Call us today 1-844-358-

AT&T TV - The Best of Live & On-Demand On All Your Favorite Screens. CHOICE Package, \$64.99/mo plus taxes for 12months. Premium Channels at No Charge for One Year! Anytime, anywhere. Some restrictions apply. W/ 24-mo. agmt TV price higher in 2nd year. Regional Sports Fee up to \$8.49/ mo. is extra & applies. Call IVS 1-855-

DIRECTV for \$69.99/mo for 12 months with CHOICE Package. Watch your favorite live sports, news & entertainment anywhere. One year of HBO Max FREE.Directv is #1 in Customer Satisfaction (JD Power & Assoc.) Call for more details! (some restrictions apply) Call 1-844-373-2749

DIRECTV NOW. No Satellite Needed. \$40/month. 65 Channels. Stream Breaking News, Live Events, Sports & On Demand Titles. No Annual Contract. No Commitment. CALL 1-855-767-

DISH Network. \$64.99 for 190 Channels! Blazing Fast Internet, \$19.99/ mo. (where available.) Switch & Get a FREE \$100 Visa Gift Card. FREE Voice Remote. FREE HD DVR. FREE Streaming on ALL Devices. Call today!

EARTHLINK HIGH SPEED INTER-NET. As Low As \$49.95/month (for the first 3 months.) Reliable High Speed Fiber Optic Technology. Stream Videos, Music and More! Call Earthlink Today 1-866-305-7264

HUGHESNET SATELLITE INTER-NET - 25mbps starting at \$49.99/mo! Get More Data FREE Off-Peak Data. FAST download speeds. WiFi built in! FREE Standard Installation for lease customers! Limited Time, Call 1-877-

MISCELLANEOUS

\$10K+ IN DEBT? Be debt free in 24-48 months. Pay a fraction of your debt. Call National Debt Relief 844-578-385

LONG DISTANCE MOVING: Call today for a FREE QUOTE from America's Most Trusted Interstate Movers. Let us take the stress out of moving! Call now to speak to one of our Quality Relocation Specialists 888-902-2365

THINKING ABOUT INSTALLING A NEW SHOWER? American Standard makes it easy. FREE design consultation. Enjoy your shower again! Call 1-833-385-1415 today to see how you can save \$1,000 on installation, or visit www.newshowerdeal.com/wvps

HANDS ON THE RIVER MASSAGE. Geraldine Gardner, LMT, 3422 Pennsylvania Ave., Charleston, WV. Call (304) 541-9139 for an appointment.

THE GENERAC PWRCELL, a solar plus battery storage system. SAVE money, reduce your reliance on the grid, prepare for power outages and power your home. Full installation services available. \$0 Down Financing Option. Request a FREE, no obligation, quote today. Call 1-833-310-1895

BECOME A PUBLISHED AUTHOR. We want to Read Your Book! Dorrance Publishing-Trusted by Authors Since 1920 Book manuscript submissions currently being reviewed. Comprehensive Services: Consultation, Production, Promotion and Distribution Call for Your Free Author's Guide 1-833-675-6435 or visit http://dorranceinfo.com/

ELIMINATE GUTTER CLEANING FOREVER! LeafFilter, the most advanced debris-blocking gutter protection. Schedule a FREE LeafFilter estimate today. 15% off Entire Purchase. 10% Senior & Military Discounts. Call 1-844-295-2840

Place YOUR statewide ad today any of three easy ways:

Call classifieds at this Newspaper

Or WVPA at 1-800-235-6881 or Visit www.wvpress.org





GREENBRIER VALLEY LECTURE REPORTER VALLEY SER

FOR SALE

FOR SALE: 21 cubic feet Whirlpool refrigerator Model # WRT511SZDM. Stainless steel H 66 1/4 W 323/4 D 34. Retail price \$772.74. Only used 9 Sell \$350.00. months. 304-661-1597.

FOR SALE: 6" x 48" Powermatic Jointer. 304-497-2966.

HELP WANTED

HELP WANTED: Hiring full time employees. For more information contact Cutting Edge Lawn Care at 304-772-3609. or 304-646-4255.

HELP WANTED: We are a high-end residential construction company located in White Sulphur Springs looking to hire experienced carpenters interested in longterm, full-time employment. Most of our work is at the Greenbrier Sporting Club. Please email us at agstenhomebuilders@gmail.com or call us at 304-536-0116.

NOTICE

NOTICE: Enroll now for Liberty Tax, Basic Tax Class. Day class begins November 2nd. Call Mark at 681-318-3281 for more information.

NOTICE

NOTICE: The Salvation Army will be accepting applications for our Angel Tree Campaign beginning October 4, 2021. Call 304-647-4590 for more infor-

NOTICE: We are still here doing CPR, First Aide, Bloodborne pathogens & PPE, Automated External Defibrillation (AED). Walter & Frances Lockhart. 304-992-6187 or 304-645-7880. 8 and 9 October 2021, at 456 James River Road, Lewisburg, WV., Start and close times are: 8:00 A.M. to 8:00 P.M.

WANTED

WANTED TO RENT: Yearround storage space near Lewisburg for RV van. Van dimensions approximately 9x21x10 (height) feet. Indoor and heated preferred but will consider outdoor space. Price negotiable. Call 304-497-4358.

FOR RENT

FOR RENT: House for rent in Renick. 2 person occupancy. Washer/Dryer. No smoking. No pets. \$750.00 per month. 304-646-2277.

Fourth Way Properties

Check out available properties at 4thwayproperties.com

FOR RENT

MONTHLY FURNISHED ROOMS SUNSET TERRACE MOTEL

106 POMERY CIRCLE, LEWISBURG Furnished room with small refrigerator, microwave TV, WiFi, and coin operated

laundry room. Pet friendly, quarter mile from downtown Lewisburg, local shops and restaurants. All utilities included plus security deposit. Check out our website 4thwayproperties.com for pictures and details.

50 Monthly, \$37

124 FEAMSTER ROAD, LEWISBURG, WV 24901

One bedroom apartment in downtown Lewisburg, within walking distance to the West Virginia School of Osteopathic Medicine, local shops and restaurants. All utilities included. Pet friendly, additional deposit required. \$750 security deposit.

Call Terry or Isela @ (304) 647-8943 SE HABLA ESPAÑOL

Email us at FourthWayProperties@yahoo.com



CAREER OPPORTUNITIES

Aviagen Turkeys operates over 20 farms and two hatcheries in the Greenbrier Valley. The company provides jobs for over 80 people in the community and there is a range of career opportunities available.

POSITIONS AVAILABLE

 FARM MANAGER SELECTION TEAM MEMBERS SERVICE CREW TEAM MEMBERS HATCHERY TEAM

BENEFITS

Health Insurance - 401 K Retirement Paid Time Off - Holiday Pay - Service Awards **Employee Referral Program**

Go To Our Online Job Application Website At: http://www.aviagenturkeys.us/careers

Or, Contact Us At 304-793-2680, ext. 247

31186 Midland Trail East, Lewisburg, WV 24901

NRCTC paramedic students earn 100% pass rate on psychomotor testing



New River CTC paramedic students - Front Row: Emma Crook (left), Ashley Boguess, Mallory Jones, Tiffany Shrewsbury and Bethany Thomas; Back Row: Mark Williams (left), Claire Gibson, Heather Andrews, Aaron Honaker and Jonathan Wilson.

New River Community and Technical College's paramedic candidates completed their psychomotor testing with a 100% pass rate last month.

"I'm extremely proud of our students," said New River CTC Interim Director of EMS/Paramedic Programs Matthew Snuffer. "The emergency services field has always been stressful, but COVID-19 pandemic has increased the level of stress, and our students are both working in the field and going to school."

The following students suc-

cessfully completed their psychomotor testing: Heather Andrews, Covington, VA; Ashley Boguess, Covington, VA; Emma Crook, Hinton; Claire Gibson, Frankford; Aaron Honaker, Lewisburg; Mallory Jones, Alderson; Tiffany Shrewsbury, Princeton; Bethany Thomas, Crawley; Mark Williams, Lindside; and Jonathan Wilson, Indore. After the students pass their cognitive exam, they will be credentialed in their state of residence.

New River CTC offers Emer-

gency Medical Technician Basic (EMT-B) classes through workforce education along with a paramedic certificate program and an associate degree in emergency medical services. A new EMT-B is scheduled for January

Gov. Justice announces billion-dollar broadband strategy

Gov. Jim Justice has unveiled a billion-dollar strategy to bring broadband availability to 200,000 more West Virginia homes and businesses. The plan will combine funding from federal, state, and local governments, along with matching investments from private-sector partners, to accelerate the expansion of high-speed internet to under-served areas of the state. The plan represents by far the largest investment in broadband in the state's history.

The Governor's strategy will add a \$236 million state broadband program to \$362 million in Federal Communications Commission funding and \$120 million from other state and federal sources, for a total of \$718 million in government funding expected to be allocated by fall 2022. The funds will be allocated through competitive programs that draw matching funds from private-sector and local government partners, generating more than \$1 billion in total broadband investment.

The state Broadband Office estimates that this combination of resources will expand broadband availability to at least 200,000 new locations in West Virginia. According to FCC data, at least 30% of the state's rural homes and businesses currently lack adequate broadband access, leaving West Virginia with one of the nation's lowest broadband connectivity rates. Broadband expansion in West Virginia has been hindered by the cost of extending networks into mountainous rural areas

"This is surely a landmark day for West Virginia," Gov. Justice said. "We've been talking for years about how to fix the rural broadband problem. Now we're finally going to do it.

"West Virginia students deserve to be able to do their homework," Gov. Justice continued. "Our seniors deserve access to telehealth. Our businesses deserve to be able to reach their customers and suppliers. And all our residents deserve to be able to interact with their government, stay informed as citizens, and do all the hundreds of things that take high-speed internet. Starting today, we're going to make that possible.

"This couldn't have been done without the hard work and commitment of our Legislature," Gov. Justice added. "The state's legislative leaders, including President Blair and Speaker Hanshaw, along with all their members, deserve tremendous credit for their dedication to extending broadband to all West Virginians. It's an honor to work with them on this issue."

Governor Justice's broadband strategy focuses on coordinating a diverse set of federal, state, local, and private funding sources to maximize broadband expansion. The state has spent more than two years comprehensively mapping broadband access around the state, resulting in a detailed inventory of under-served locations that will allow pinpoint funding allocation.

The primary programs involved in the billion-dollar initiative are as follows:

1. Rural Digital Opportunity Fund: The Federal Communications Commission's (FCC) Rural Digital Opportunity Fund (RDOF) offers internet service providers (ISPs) funding to extend service to under-served areas. The program centers on a reverse auction in which ISPs compete for grants to connect under-served census tracts, with each tract awarded to the ISP that can connect it with the least amount of federal subsidization.

Each participating ISP must provide the FCC a letter of credit for a portion of its grant award to ensure that its work is completed. This financial requirement creates a major hurdle for smaller ISPs. In September 2020, however, Gov. Justice issued an executive order, EO 66-20, under which the state provides a financial backstop for ISPs that win RDOF awards, opening the door to vastly expanded RDOF participation in West Virginia.

Thanks to Gov. Justice's financial commitment, West Virginia now has the highest per-capita rate of RDOF funding in the country at \$202 per person, for a total of \$362 million. This RDOF funding will be complemented by private investment from participating ISPs to create a minimum expected RDOF impact of \$500 million. The program is expected to provide broadband availability to approximately 119,000 homes and businesses over five years.

2. West Virginia State Broadband Initiative: The strategy's second major component will be operated by the state Office of Broadband and Broadband Council, using American Rescue Plan Act (ARPA) and state-budget funding. ARPA's Capital Projects Fund includes

\$136 million for broadband in West Virginia. And - earlier - Governor Justice placed on the Legislature's special session call an additional \$90 million appropriation of ARPA State Fiscal Recovery funds for broadband projects, along with a \$10 million appropriation of state general revenue funds for wireless broadband projects. These sources will provide \$236 million in combined funding for the state's own competitive broadband projects initiative

Developed by the state Office of Broadband and Broadband Council in concert with leading national broadband experts, the state initiative comprises four award programs, each of which will allocate funds through a competitive application process:

(a) Line Extension Advancement and Development (LEAD): The LEAD program will award competitive grants to ISPs to expand existing fiber and cable networks. Applications will be accepted in multiple rounds from November 2021 through January 2022, with funding decisions made on a rolling basis through early 2022.

(b) GigReady Initiative: Local governments in West Virginia have been allocated more than \$500 million from the ARPA Local Fiscal Recovery Fund, and many of them intend to invest that money in local broadband expansion. The GigReady Initiative will provide matching state funds for local governments that develop projects to pool their broadband investments. Applications will be submitted beginning November 2021 and funding decisions will be made on a rolling basis through early 2022.

(c) Major Broadband Project Strategies (MBPS): The MBPS program will focus on large-scale multicounty projects that require additional resources to achieve rapid implementation. Applications will be accepted and funding decisions made in multiple rounds from early 2022 through fall 2022.

(d) Wireless Internet Networks (WIN): The WIN program will use \$10 million in state general revenue funds to expand and improve existing wireless internet networks. Wireless networks are a specialized solution useful in remote or sparsely populated areas that are difficult to reach with fiber optic cable. Funding decisions will be made through early 2022.

All four components of the state-based program will competitively score applications from prospective funding recipients and will award funds based on evaluations by independent national broadband experts. Evaluation criteria include matching-fund contributions, speed to market, technical feasibility, and digital equality (providing service to under-served areas and populations). Participating ISPs will be required to include a low-price service tier that is affordable for lower-income West Virginians.

LEAD program projects must be completed within 12 months of being awarded, and projects in other categories must

be completed within 24 months of being awarded. All projects will be subject to continuous progress audits throughout their implementation to ensure early identification and correction of problems.

The Broadband Office projects that the first homes and businesses to be connected in the state-based program will gain broadband access by the end of 2021. The program's matching-funds requirement is expected to generate at least \$150 million in investment beyond the \$236 million state contribution, for a total state-based program impact of at least \$386 million.

3. Other federal and state funding sources: Other existing funding sources, primarily federal, are expected to contribute at least \$120 million to broadband development in West Virginia over the next five years. These include the Federal Communications Commission, the United States Department of Agriculture, the Appalachian Regional Commission, and the National Telecommunications and Information Administration. The state Office of Broadband and Broadband Council will coordinate with those programs to ensure that state funds are allocated efficiently and maximum broadband coverage is obtained.

"Broadband is essential to modern life," said Secretary of Economic Development Mitch Carmichael. "This comprehensive strategy coordinates a wide variety of funding sources that add up to a record investment in high-speed internet. Thanks to Governor Justice's leadership, West Virginia is finally poised to solve yet another problem that's dogged us for years."

Gov. Justice's billion-dollar broadband strategy is the latest in a string of achievements dating to the beginning of his administration. After inheriting a \$500 million budget deficit, Gov. Justice has led the state to a string of consistent budget surpluses, including a \$413 million surplus last year. His Roads to Prosperity project is the state's largest-ever investment in road maintenance and improvement; after 50 years of neglecting its roads, the state has committed more than \$2 billion dollars to fixing them. Teachers and state employees have received their two largest pay raises ever. The state's Rainy Day Fund now exceeds more than a billion dollars - another record and its public pension funds are better funded than they have been in decades. A multiyear decline in tourism revenue has been reversed and transformed into strong growth. The state's unemployment rate stands at a stellar 4.8%, and its GDP growth is in the top ten in the country. With this week's broadband announcement, this remarkable record of accomplishment grows even stronger.



344 Court St., Lewisburg, WV 24901



robertstreeservicewv@gmail.com


Accepting all major credit cards LICENSED & INSURED



3344 Houfnaggle Road Lewisburg, WV 24901 • 304-645-1304

FOUR SIZES TO CHOOSE FROM:

5' x 10' - \$35/mo. 10' x 15' - \$65/mo. 10' x 10' - \$55/mo. 10' x 20' - \$75/mo.



Find at least six differences in details between panels.



Differences: 1, Fewer leaves on tree. 2. Bag is smaller. 3. Cap is reversed. 4. Sleeve is longer. 5. Shoe is different. 6. Branch is missing.



writer Levin 50 Made a

52 Python kin

53 Hold to one's

57 Steak options

59 Bums around

fashionable

'do given by

or a welder

water, in Italy

trig function

61 No longer

62 Guy's retro

a fish?

64 Like a cook

68 Land amid

69 An inverse

70 Fish going

here and there?

72 Pasty luau

73 Delivery path

counselor to

periods, in

food

74 Roaming

80 Extra play


brief

sorts

75 Was a

dove's sound

A Look Back .



Courtesy of the WVU West Virginia & Regional History Center.

By William "Skip" Deegans

During the start-up of Rainelle's Meadow River Lumber Company in the early 1900s, church services began in an empty railroad box car and then moved to a lumber shed. Once the first school was built, services were held in the school basement. In preparation of building a church, the company owners - who were Methodists - polled their workers to determine the denomination of the church. The results of the poll were: (1) Methodist Episcopal (North), (2) Methodist Episcopal (South), (3) Presbyterian and (4) other denominations. According to the late W. R. (Rip) Johnson, long-time resident of Rainelle, there may have been some politics

involved in the polling.

Under the supervision of the Rev. William Coleman, the church was constructed in 1913-1914 and dedicated as the Rainelle Methodist **Episcopal** Church on June 18, 1914. The initial building consisted of a sanctuary and fellowship hall. In 1930, the church expanded when 22 social and educational rooms were added. The church was built of American chestnut lumber, and may be the largest building in the world constructed of this material.

Following unification

of the Methodists in 1968, the church became the Rainelle United Methodist Church. This important landmark was nearly lost in 1995 when a fire broke out. Fortunately, three young girls who were walking by saw smoke summoned help. A near catastrophe was averted.

Sources: Greenbrier Historic Society, The Independent-Herald (Hinton), Images of Rainelle by Browning, Pendleton and Shelton.



fish quickly?

92 Tummy

95 Country

singer

Porter

96 Fish skilled

at mimicking

muscles

GONE FISHING

78 Sommer of

"Zeppelin"

81 From Graz or

83 Onetime JFK

86 Queasy from

riding, in a

87 "Euphoria"

88 "Lah-di- —!"

highways

90 Rock's Van

eyed to

evaluate

96 Peeled

97 Amazon

Echo's

personal

assistant

98 Relay athlete

99 Italian bridge

91 Vanity

93 Live

94 With

89 Like many

airer

79 Hart or hind

Linz

ACROSS 1 Longtime movie theater 6 Sound signal booster, for

12 Coiled like a corkscrew 20 As red as -21 Accounting book

22 Oahu city 23 Possessions of a fish? 25 Catches in a trap 26 "Sax by

the Fire musician 27 Donald's first

28 Flower girl, sometimes 30 Fender ding 31 Back street 33 Fish just beyond the visible light

spectrum? 35 More flamboyant 38 Twisty turns minus five

41 Puck-pushing

43 With child 48 180 degrees

from west, in Spanish

36 37

85

118

ballad) 82 Simpson trial judge Lance 84 Ashy-faced 85 Hot Chinese

cuisine

81 "Robin —"

2 Slender reed instrument 3 Slender

4 New Jersey locale where Hamilton and

Burr dueled

5 Big inits. in fuel additives 6 Short-billed shorebirds 7 Recompense

93 Yoga posture 8 Adam and Eve's garden 9 Taj Mahal city 10 Convened 11 Hester in

sounds? "The Scarlet 101 String ties Letter 102 Woeful cry 12 See-through 103 Steer-roping 13 Northern contest Oklahoma's

104 Milton of TV City 14 Slid in 106 Jai -110 Reeling off 15 "Solo" 112 Fish director alongside Howard 16 Abu's master Harry

Truman's wife? 115 Detest 116 "Spectre" co-star Greg

117 Get hitched on the run 118 Became dim 119 Singer Vic

coach Pat 29 Possibilities 120 Detect 32 Repose 33 British verb ending DOWN 1 Terminal 34 Work unit

35 Tom Jones – a Lady" 36 Quizmaster, 37 Prefix

meaning "eight" 38 Corn unit

19 Like used

erasers

24 Former Heat

chalkboard

39 Info provider at the bottom of a PC window

42 Tool set, e.g. 43 Keats, e.g. 44 Form again 45 Simple calculators

46 Like wet blankets 47 Take a small bite of 50 Secret

cooperation — a time 54 "Death Be Not Proud"

penner 55 Entreated 56 Extras after 17 Lorelei, e.g. the main text 58 It flows 18 Kagan of the

through arteries 59 Permissible 60 Surg. centers 62 Heat's city 63 Middle name

of Elvis 64 Frizzy dos 65 Collapse in frustration, in slang

71 Equine color 75 Sun. follower 76 Like human thumbs 77 Parade

ruiner

14

66 Awaken

100 Sidled **101** "Heaven" singer Adams 104 Fill-up point

67 See 94-Down 105 Waffle brand 107 Writer Uris 108 Vipers 109 "Understood" 111 Luigi's three 113 Eggs, to Livy 114 — Plaines

18

MENU MOVIES





ntertainment quide

Dutch Haus Restaurant Lewisburg Elks Country Club at 368 Brush Rd., Lewisburg **NOW HIRING! APPLY IN PERSON** WEEKEND SPECIAL STEAKS IN Shrimp Alfredo TOWN Served over Linguine with Salad & Garlic Bread.

Mon - Fri 11 am-9 pm, Sat & Sun 8:30 am-9 pm • 304.645.2723

Open For Breakfast Saturday & Sunday 8:30-11:00

Weekly SUDOKU

by Linda Thistle



Place a number in the empty boxes in such a way that each row across, each column down and each small 9-box square contains all of the numbers from one to nine.

DIFFICULTY THIS WEEK: ◆◆

◆ Moderate ◆◆ Challenging ♦♦♦ HOO BOY!

© 2021 King Features Synd., Inc

PUZZLE ANSWERS PAGE 12B

106 | 107 | 108 | 109

120

to gain unlimited digital access to the Mountain Messenger

119

Only \$2.50 a month!



PLUS 14 local papers in your region!

WEST VIRGINIA

FOOD · MUSIC · SHOPPING ARTS · EVENTS

10,000 free, full color papers distributed monthly in 13 counties in WV & VA. Est. 2012

@hashtagwv hashtagwv.com

Steppin' Out


Guitar concert at WSS Library



Acoustic guitarist Terrence Zimmerman will perform at the White Sulphur Springs Library on Thursday, Oct. 28, beginning at 6 p.m. Terrence began learning the basics of guitar at around five years old. By age 13 he was using the guitar to write songs. He began playing in his father's bluegrass band at age 23. He has been delighting audiences with his unique blend of bluegrass, jazz, and blues guitar for almost 20 years.

Join us for a unique concert celebrating a talented local musician. This free program will be followed by light refreshments. Please call the library at 304-536-1171 with any questions.

The library is located at 344 West Main St. in White Sulphur Springs.



Jingle Bell Jog 5K set for November 20

Greenbrier Community School will host their third annual Jingle Bell Jog 5K on Saturday, Nov. 20, at 9 a.m. at 413 Oak Street in Lewisburg. Participants can either walk or run, with kids 18 and under participating for free. Race registration begins at 8 a.m. on the day of, or you can register online at runsignup.com/Race/WV/Lewisburg/JingleBellJog2021, or call 304-793-2420 with any questions.

There will be costume prizes for Santa suits, elf costumes, ugly sweaters, holiday pj's, and more! Jingle while you jog into the Lewisburg Holiday Festival.

GVT examines the question 'What exactly is Art?'

Greenbrier Valley Theatre Uses Reza's ART to Explore Art and Human Relationships

ART by Yasmina Reza is relatively simple in nature; three friends arguing with each other after one of them has bought a very expensive painting that the other two find ridiculous. As the debate heats up, things turn personal and the friends start bringing more personal feelings to the table. More than likely, this is something that we are all able to relate to, a situation we have all been in within our group of friends. Sometimes these situations blow up, or sometimes they help individuals grow stronger. At times it is the simplest of situations and actions that can cause the strongest emotions. The relatable situation of relationship ebb and flow is something that drew director Robert Clater

to this piece. "I was blown away by the mplicity of the production juxtaposed with the complexities of the three characters," said Clater. "That's the heart of the piece. Our set is minimal so that's what you get, full throttle, the relationship between these three friends."

ART has won a Laurence Olivier Award for Best New Comedy, as well as a Tony and New York Drama Critic's award for Best Play. While Reza's work does feature comedy from this group debate, it really revolves around that simple question. What exactly is art? Why would someone purchase an all-white painting? Art can very much be in the eyes of the beholder, and can stir different emotions in different viewers; no matter how simple or complex.

Clater is excited for audiences to take in the message of this seemingly simple play. He expects that the message that is taken away though, may be different for each viewer.

"We have become so polarized now, that it seems that we can't agree on any- atre.org or by calling the


canvas for our strife that we experience today," said Clater. "Whatever is the flashpoint, we can address it metaphorically in this play."

While Reza's work will certainly make you laugh, it will also make you think about some larger topics, in fact, that is exactly what Clater is hoping for.

"This is an evening that will stay with you long after you leave the theatre. I know you'll discuss it with your friends and family," said Clater. "You may relate to one character more than the other, but I assure you, these are people that you

ART opens at Greenbrier Valley Theatre on Oct. 29 and runs through Nov. 6. The show does contain strong language, so viewer discretion is advised. Tickets are \$30 for general seating, \$27 for senior citizens age 60 and above, and \$20 for students. Tickets are available online at the theatre's website: www.gvthething. Substitute this blank box office at 304-645-3838.





WVtourism.com/Yeager



Are you at risk for stroke or cardiovascular disease?

Screenings are easy, painless and non-invasive.

Call Life Line Screening at 855-915-3562





New Vehicles Arriving Daily! Come Check Us Out!



2021 FORD F-150 XLT CREW CAB 4X4





KING RANCH 4WD LOADED
MSRP: \$59,580 | FORD OFFER: \$1,500



2021 FORD ECOSPORT S

BIGJON \$20,735 PRICE



2021 FORD ECOSPORT S MSRP: \$23,235 | FORD OFFER: \$2,500

PRICE



2021 FORD ESCAPE SE



PRICE



STK# N10661 **2021 FORD** EXPLORER XLT LEATHER, REMOTE START, HEATED STEERING, MOONROOF



LIMITED 4WD



XLT CREWCAB 4X4 XLT SPORT APPEARANCE PKG, REMOTE START, FX4 OFF RD PKG MSRP: \$54,900 | FORD OFFER: \$1,000

BIGJON \$53,900



FX4 OFF-RD PKG 4X4, LEATHER, REMOTE START, BEDLINER MSRP: \$46,115 | FORD OFFER: \$500

BIGUON \$45,615



PRICE

2021 FORD F-150 XL CREWCAB 4X4 STX APPEARANCE PKG \$47,650 | FORD OFFER: \$1,000



TOW TECNOLOGY, REMOTE START, 360 DEGREE CAMERA MSRP: \$52,105 | FORD OFFER: \$1,000 BIGJON \$51,105



BIG JON PRICE










































870 NORTHSIDE DRIVE | SUMMERSVILLE, WV | 304-872-5555 | MIDSTATEFORDWV.COM MON.-FRI. 8-7 · SAT. 9-5 · SUN. 1-5



















LEGAL								
		ENT REAL ESTATE LIST		0000001581	ORTIZ BENJAMIN L	6.0 AC LOT 13 GRASS RUN FARMS	250.84	
ests therein ir	n the County of Greenbrier which ar	ollowing described tracts or lots of land or und e delinquent for the nonpayment of taxes for the	e year 2020,	0000001595	PERRY TODD C ET AL	FROM NUGENT AC 153.01(C)200.00(D)2 TRS (B)	773.54	
county, between	een the hours of 9:00 AM and 4:00 I	f at public auction at the front door of the court PM on Wednesday, the 17th day of November 2	2021. Please	0000001631	REYNOLDS CARLENA A	W SIDE OF WV 55 VIRGINIA STATE AC .37 RSVY LOT 5 FEE MOVE COM TX CLS	235.62	
are for the da	ate of the land sale. Please call the	1 will appear in this publication. Totals due of Greenbrier County Sheriff's Tax Office at 30		0000001657	ROSS JERRY W	ACREAGE 128.65 (D) OWNER'S RESIDENCE-LAND	728.98	
Tax liens of	hours of 8:00 AM and 4:30 PM for on each unredeemed tract or lot, or each unredeemed tract or lot, or each unredeemed tract or lot, and the public provides to the highest hidden	each unredeemed part thereof or undivided inte	erest therein,	0000001658	ROSS JERRY W	ACREAGE 128.65 (D) MOBILE HOME-DAUGHTER LIVES IN	372.56	
est and charg	ges which shall be due thereon to the	er in an amount which shall not be less than the e date of sale, as set forth in the following table		0000001660	ROWE WADE L & JOYCE A	RT 92 NEAR NEOLA 1 A (B)-MISCO	333.44	
Name of Per Charged wit		operty Description	Total Due	0000001696	SCOTT GIRLONZA &	399.50 AC (D) CON 3 TRTS N SIDE OF ANTHONYS CK MOUTH	1665.11	
	ALLEN RUTH ANN	LOTS 8 & 9 (CONS 2 TRACTS) 100X253X100X251, BOWYER SUB.	704.98	0000001699	SCRUGGS BRUCE P	1.0 AC (FEE) FROM ROBERTS ROBERTS STREET	277.58	
000000019	AMBLER JEFFREY A & TERESA A			0000001712	SHORTRIDGE PAUL W &	AC .17(D) (7500 SQ. FT.(B)CAMP WHITES DRAFT 75X100X75X100 S/S	201.72	
0000000141	DIXON THOMAS WILLIAM &		1021.13	0000001735	SORRELLS DAVID L	6.0 AC LOT 22 GRASS RUN FARMS YOUNG	349.72	
0000000142	DRISCOLL STEPHANIE B	CONS LTS 1,2,3 MAYS ADD 202X145 FROM BAKER	897.83	0000001769	SWEENEY MATILDA S	AC 2.53 RSVY FROM BAW INV EAST SIDE OF RT 92 S OF NEOLA	497.73	
0000000145	EDENS REGENIA	LOT 25 G.S. ALDERSON ADD. 60X145X60.23X150.25 (STILL)	686.18	0000001779	TED MACK'S INC	AC 39.241 (D RT 92 NEOLA REDEEMED 11/98	970.68	
0000000172	GLASER MARILYN	PART OF LOT 224 OR 7602 SQ FT SHARMA	80.76	0000001802	TRESCOTT BRANDON J & ANGELA G	ACREAGE 1.87 (D) ALDERMAN ANTHONY CREEK ROAD	126.19	
0000000173	GLASER MARILYN	0.37 A OR PT. LOT 224 RIVERVIEW ADD. SHARMA	6500.38	0000001816	UTTERMOHLEN JAMES VINCENT &	ACREAGE .39 (SURFACE) WHITES DRAFT FROM NUNN	104.26	
0000000199	HARRIS G HUGH	P/O LOTS 13-15 (CONS 3 TRACTS) MARSELLIOTT & BEARSE PLAN	181.07	0000001832	VANCE JEFFREY A & MICHELLE L	(CONS 2 TRACTS) 6.82 AC VANCE/WADE	474.48	
0000000202	HARRIS MARK	LOT 51, HEDRICK ADD. 55X80X55X82 HARRIS	743.48	0000001864	WAID GLADYS M	AC .15 (D) 6560 SQ FT (B) RT 92 NORTH OF NEOLA 1 MI N	253.23	
0000000203	HARRIS MARK	PART OF LOT 50 HEDRICK ADD. HARRIS	77.17	0000001865	WAID GLADYS UNDERWOOD	AC 8.90 (D) 8.90 A (LOT E) (B) LESS R/W RT 92N OF NEOLA	178.25	
0000000204	HARRIS MARK	LOT 33 RIVERVIEW ADD.(THOMPSON)	474.81	0000001933	WILKINS KATHEY R ET AL	AC .47(D)0.4696A & 12' R/W (B) N OF NEOLA W/S RT 92 N OF CAMP	100.01	
0000000205		LOT 34, RIVERVIEW ADD. 42X236X30X208 THOMPSON	132.70		WITT BRIAN S & YOUNG SCHLANE	0.918 AC (FEE) FROM QUEEN 2.67 A RSVY LOT 6	293.88 976.34	
0000000247	HOPKINS JOHN E SR	LOT 20, MCVEY ADD. CRESTVIEW HOPKINS	252.70		03-BLUE SULPHUR DISTRICT ARBAUGH CHARLES W	1,112 SQ FT AND R/W	77.84	
0000000248	HOPKINS JOHN E SR	LOT 13, MCVEY ADD. 149X60.5X141X60 HOPKINS	170.30		ARBAUGH CHARLES W	ARBAUGH ESTATE 2 A ALLEN	209.54	
		LOT 6, RIVERVIEW ADD 57.3X157X57.3X154 FR JOHNSTON	1307.71	0000002143	ARBAUGH KATHY MCVEY	2.004 AC (CONS 2 TRACTS) ARBAUGH	613.37	
		LOT 22 SEC. II MORNING VIEW ADD. (BARBER)	244.80			.53 AC CONS 3 TRACTS LOT 76-78 RT 12 N. OF ALDERSON	450.80	
	JONES FRED & DONNA	LOT 21 SEC. II (BARBER) MORNING VIEW ADD.	284.20		BOSTIC EVERETT E & PATRICIA A	ACREAGE 55.37 CONS 3 TRCTS S. OF SLS 54/1 FIXTER	444.59	
	LANE JEFFERY D	PT LOT 5 & R/W RSVY FROM BLANKENSHIP 85X66	515.85		BOSTIC JUDY LYNN & BRYAN ADAM	16.5 AC FROM GRAYBEAL 2717 MUDDY CREEK MTN RD	879.94	
	LIGHT EMMA	LOTS 25-40(17 PARCELS CONS.) 200X200 OAKWOOD AVE ALDERSON	1490.41		BOSTIC SAMUEL E & SAUNDRA M	3.23 AC (FEE) FROM ELLISON RT 27/3 ON WATERS OF MEADOW	394.40	
	MACE DREMA	LOT 9 HEDRICK ADD. #2 66X165 FROM MILLER	424.31		BOWDEN ANTHONY J	0.578 A BOWDEN N.S. RT 40	389.72	
	THERESA A	LOT 17, HEDRICK ADD. 66X165	284.86		BROWN MICHAEL	261 A 58 P DYE MINERALS ONLY FROM WEBER/DEPUTY COMM	76.95	
	RICHARDSON ROBERT &	LOT 10 JOHNSON STREET CONS LTS 52,54,56,58,60,62,	781.26 678.86		BROWN MICHAEL	85 AC MINERAL ONLY SURFACE MAP 23 PCL 5	75.21	
0000000456	REGINA RICHARDSON ROBERT &	GARAGE-OWNER'S USE CONS LTS 52,54,56,58,60,62,	444.95			.50 AC (FEE)SNAKE RUN ROAD BLUE SULPHUR CHURCH OF GOD	337.34	
0000000457	REGINA RICHARDSON ROBERT &	GARAGE-WINE STORAGE-CARPENTRY LOT 51 THURMOND ADD	954.85	0000002343	BRYANT JAMES TROY & BRYANT JAMES TROY &	54 A FROM BRYANT 23 A FROM BRYANT	260.69 155.35	
0000000495	REGINA SHIFFLETT SANDRA &	58X179.5X54.7X186 (WITHROW) LOT 19 HEDRICK ADD. #2	354.80		BRYANT JAMES TROY &	0.6 A FROM BRYANT NA	108.31	
0000000496	JACK CARDEN SHIRES ARTIE & CARMELA	66X124X66X132 LOT 17 RIVERVIEW ADD.	107.62		CALLISON ERICA JUANITA &	W.VA. 27/4	286.48 CALLISON	
0000000497	SHIRES ARTIE & CARMELLA	40X85X40X180.8 LOT 18 RIVERVIEW ADD	100.46	0000002404	CALLISON ERICA JUANITA &	ACREAGE 3.33 W.VA. 27/4	98.69 CALLISON	
0000000514	SKAGGS TAMMY LEE ET AL	57X148X185X40 WIGGLESWORTH LOTS 160 & 161	454.22			ACREAGE 2.00 (D)FROM CITIMORT W. SIDE WV 25 N. OF ALDERSON	754.00	
0000000538	ESTATE THOMAS RODGER D	80X160 (CONS 2 TRACTS) PT LT 1 MILLER 1ST ADD 111X60	174.19		CORNWELL BRADFORD &	ACREAGE 6.22 (D) FROM HUSKINS W.VA. 60/27 LOT 8 SEC 2	599.29	
0000000539	THOMAS RODGER D	ALD PRES CHURCH DIAMOND PART LOT 2 DIAMOND	1276.53		DONAHUE MICHAEL JOSEPH	ACREAGE 46.00 (D) E/S RT. 25 DONAHUE	1053.50	
0000000540	THOMAS RODGER D & BETTY L	MILLER FIRST ADD. ALD PRES CHU 138.42X110X138.16X110	272.41			3.385 A FROM WELLS FARGO WV SECONDARY RT 42	873.75	
0000000542	THOMAS SHIRLEY A (LIFE EST)	OR 0.348 AC PIERCY STREET LOT 2 HEDRICK ADD. #2	895.90		DOSS JUSTIN J	5.00 AC (FEE) LESS R/W FROM DOSS	745.74	
0000000602	WILDS NEAL & JANE E	66X165 (FLORA) REDEEMED 12/96 LOT 8 (ABSHER)	589.75		ELLISON RITA ANN	ACREAGE 14.40 (D) SMAILES RESIDENCE	244.89	
DISTRICT-(02-ANTHONY CREEK DIST	MARSELLIOTT & BEARSE PLAN			ELLISON RITA ANN	ACREAGE 14.40 (D) SMAILES RENTAL MOBILE HOME	418.72	
	BARKER DAVID LEE & PATRICIA L	AC .62 (D)0.6239A (B) PO LT 21 154X199X110X186 JONES	386.89		ELMORE KENNY L & MISTY D	66X150.5X84.5X148.5	394.29	
0000000796	BIRCHFIELD JAROD	ACREAGE .11 (D) BIRCHFIELD WHITE DRAFT 96X45X43X59X77 N/S	84.36	0000002716		EAST SIDE WV 25, N OF ALDERSON 57X144X7X148 OR 0.10 AC. (C)	94.79	
0000000813	BOONE OLIVIA G	1.20 AC FROM WHITE ROUTE 92	430.58	0000002736	FAERBER KRISTOPHER R &	100 AC 50 A	694.64 404.49	
0000000814	BOONE OLIVIA G	0.141 AC (FEE) FROM WHITE ROUTE 92	83.05		GIBBS J MICHAEL	ACREAGE 17.99 AC SIMPSON WEST MUDDY CK. MTN NEAR BLAKE		
	BOSWELL STEVEN L & CARLA A	ACREAGE 1.00 (D) 1.0612A(B) NEAR NEOLA E OF RT 92	89.13			LOTS 11, 12, 16 WESTVIEW	118.04	
	BOSWELL STEVEN L & CARLA A	ACREAGE 0.963 RSVY PT OF 50 AC TR NEAR NEOLA 10X3	232.15		GORDON JUANITA K	ACREAGE .16 (C) RT 12. LOT 53, N. OF ALDERSON	75.21	
0000000837	BROOKS PAUL L & JOYCE A	8.52 A TRAINER	127.39		GRAY BILLY & BARBARA GRAY GWINN GEORGE H JR &	6.89 AC MUDDY CREEK	193.23 82.38	
	BROWN PATRICIA	59P.LESS FT (B). 0.22 AC (D) NEOLA	75.21	0000002922	HAGERMAN SHIRLEY	FROM WOLF ACREAGE 20.00 (D)	203.66	
	BROWN PATRICIA	.94 A REDEEMED 11/99 98-R-51&5 DOLIN	90.87	0000002932	HAMBRICK ROBERT L JR &	W/S RT. 25 20,990 SQ FT FROM STONE	744.65	
	BROWN PATRICIA	ACREAGE .58 (C) .70 (D NEOLA INT RT 92 MEADOW CK	84.36	0000002933	HAMBRICK ROBERT L JR &	OLD ASBURY ROAD 0.088 AC FROM STONE	93.05	
	BROWN PATRICIA ANN	3.454 AC ROADS ONLY TED MACK INC	142.59	0000002937	HAMRICK BRYAN A	OLD ASBURY ROAD (CONS 2 PCLS) AC 12.70 (D)	170.56	
	BROWN PATRICIA ESTATE	0.06 AC RESIDUE OF PCL 14 3RD AVE SEE SURVEY WITH DEED	77.84	0000002938	HAMRICK DANIEL L & LINDA M		222.37	
		FROM WADE	955.26	0000003034	HENSON THOMAS R II	2 MI EAST OF GRASSY MEAD P.O. AC 1.17(D) OR BK 51,000 SQ FT	562.95	
	CAMPSITE LLC	AC 3.40 (D) RT 92 NEOLA NEOLA 2 BRICK COTTAGES	195.78	0000003074	HOLLIDAY ALICE	W. OF OLD RT.12R/W LOT 7 OR 4.97 AC (FEE)	102.60	
	COATS JACK KEVIN &	1.03 AC COATS	622.92	0000003078	HOLLIDAY JAMES N	MORRIS FORK RD RT 27/4 ACR 18.70 FROM SHAFER	201.07	
	COATS RYAN AUSTIN	ACREAGE 2.853 (FEE) WAIDS DRAFT N SIDE OF DRAFT RD	451.88	0000003079	HOLLIDAY JAMES N	SOUTH OF INTERS S.L.S 25/2 & 3.93 AC (FEE) FROM SHAFER	189.87	
	DOLIN PALMER P (SURV CL)	RESIDENCE	124.56	0000003080	HOLLIDAY JAMES N	KITCHEN CR RD RT 25/6 10.68 AC RSVY (FEE)	142.16	
		HOMESITE FOR BETTY DOLIN	175.63	0000003092	HOPKINS JANET LEE	RESIDUE PCL 40 DOUGHER KNOB CONS LT 38 & P/LTS 39	256.06	
	GLOTFELTY SARAH J &	1.319 AC FROM PETRY WV S.L.S. RTE 16	255.17	0000003097	HOPKINS MARY C (SURV)	90X120 OR .32 AC.(HOPKINS) LOT 43	133.26	
	GODDARD QUENTIN & DONNA	RT 92 S OF NEOLA 201X212X191X2	345.18	0000003100	HOUSE CLAYTON	LAND COMMR 12.457 AC & 20' R/W	522.61	
	GOODMAN THOMAS E & DOTTIE L	ACREAGE 5.00 (D) PARTIAL INTEREST	514.69	0000003121	HUNTER JAMES DURWARD	(CON 2 TRACTS)FROM OWENS ACREAGE 100.00 (D)	444.50	
	HEFNER GEORGE & ANDREW L	ON ANTHONY CREEK ROAD	330.19	0000003122	HUNTER JAMES DURWARD	S. SIDE OF W.V. 54/1 ACREAGE 66.50 (D)	317.35	
	HILL JOHN R LIVING TRUST	E R/W OF SLS RT 16 (MASSIE)	2265.63	0000003206	KIRBY JAMES R II & DONNA R		610.44	
	HILL JOHN R LIVING TRUST	FROM MEADOWS	218.67	0000003272	LIVESAY BRENDA C (SURV)	DANIELS FEE 1.01 AC (INCLUSIVE SURVEY)	236.93	
		AC 1.05(D) 1A,219SF OR 150X305 (B) ON LITTLE CREEK W R/W OF RT	193.46	0000003274	LOBBAN CHARLES M JR	(HALSTEAD) 420.59 AC FROM GWINN	1858.33	
	HOKE ALBERT D & SARA J	AC 10.23 (C) 4.41(D OR 1/2 LT D RT92 N OF NEOLA (THE FNB IN	100.01	0000003275	LOBBAN CHARLES M JR	(FARMLAND & POULTRY BRNS) 420.59 AC (1.00 A HS &	1595.76	
	HOKE ALBERT D & SARA J	1.84 AC (FEE) FROM DAMRON ROUTE 92	182.15	0000003305	LOY JENNIFER K & BO PATRICK		269.20	
	HOKE SARA & ALBERT	ACGE .39 (D) FROM VILLA LAND ON ANTHONY CREEK RT 92 N OF	212.15	0000003341	MARTIN SADIE A ESTATE	NORTH OF W. VA. 3 MUDDY CK. ACREAGE 14.23 (D) SADIE'S RE	366.56	
	HOWARD JOSHUA & CAMBER D	ROUTE 92 NEOLA	127.39	0000003342	MARTIN SADIE A ESTATE	N/S RT 42 CHAPEL HILL ACREAGE 14.23 (D) 1 AC HS 69 M	204.97	
	LARUE BARRY W	ACREAGE 48.701 & R/W CONS 5 TRCTS E OF COLUMBIA SULPHUR SP	495.79	0000003386	MCDERMED GERALD J JR &		A 203.02	
		AC .41 (D) TRACT OR 0.41A (B) LITTLE CK RD 100X130X100X180	133.91	0000003390	MCKINNEY LESLIE & DONNA		72.55	
	MCINTYRE TODD	AC 50.00(D) 42A 7633 SF (B) FARMLAND	107.93	0000003391	TRUST MCKINNEY LESLIE & DONNA		1039.00	
		AC 50.00(D) 42A 7633 SF (B) HOMESITE AND HOUSE	727.04	0000003409	TRUST MIDKIFF DANNY (LIFE ESTATE)		92.17	
	MORGAN JOSEPH E JR & GARY A	AC 1.31(D) 56,943 SF & R/W(B) N SIDE WAIDS DRAFT RD	79.13	0000003411	MIDKIFF DANNY (LIFE ESTATE)		158.65	
		1.35 AC (D) (CONS 3 TRACTS) ON THE N SD OF ANTHONY CREEK	128.11	0000003504	PAYNE SANDRA	NEAR BLUE SULPHUR SPRINGS ACREAGE .61 (D) (BIRCHFIELD)	137.38	
0000001579	ONEAL LLOYD P	.94 AC (D) FROM FINK RT 92 N OF NEOLA	338.86	(1)		SINGLE-WIDE MOBILE HOME Continued	on next page	

DELINQUENT TAX LIST			0000006011	ACR PROPERTIES LLC	GBR RIV-W S ST RT 43 2875 SO	123.90
DISTRICT-03-BLUE SULPHUR DISTRICT 0000003535 PERSINGER RICHARD G &	continued from previous page 35.72 AC (FEE) CADLES OF GM	1527.65		ARBAUGH KATHY MCVEY	FT 50X48X50X59 RATLIFF 2.75 A	103.47
	ON HEAD WATERS OF MEADOW RIVER				MCVEY	
0000003558 PIERCY MELVIN S	ACREAGE 70.00 (D) SOUTH OF SLS 60/8	311.91		AYERS JEFFREY P	ACREAGE .20 (C) TINCHER LOT 13 BL 3 TALLASSEE S/D FAIR	597.73
0000003559 PIERCY MELVIN S 0000003560 PIERCY MELVIN S	38.25 A DEITZ ACREAGE 115.00 (D)	255.95 408.52	0000006176	BEARD EDDIE GENE & MARY ALICE	15,260 SQ FT OR PT LOT 2 HAMRICK DISTRIBUTING CO INC	1743.57
0000003580 POLAN LINCOLN M PIERCY	SOUTH OF W.VA. 60/8 520.36 AC (CONS 6 TRACTS)	1138.18	0000006206	BLAKE ROGER P JR	ACREAGE .50 (D) TRACT 1 COLD SPG SCHOOL SITE	466.88
0000003615 REDDEN JAMEY D	ON W.V. 54/1 ACREAGE 2.32 (D)LESS EASEMENT	230.25	0000006207	BLAKE ROGER P JR	ACREAGE 0.351 A NEAR COLD SPRING SCHOOL SITE	104.36
0000003720 SHAFER RICKY	RT 60/27 LOT 5 BRYANT AC 1.00 (D) FROM SHAFER	437.09	0000006210	BLANSFIELD COURTNEY RAE		565.11
	SOUGHER KNOB		0000006219	BOGGS MICHAEL D &	LOT 22 GYPSY HTS ADD FAIRLEA	84.36
0000003786 SIMS DONALD L & CANDACE L	W.VA. 12 ASBURY LESS STRIP	445.59	0000006220	BARBARA J BOGGS MICHAEL D &	130X50X110X50 LOT 23 GYPSY HTS ADD FAIRLEA	95.65
0000003850 SURBAUGH BARBARA	0.59 AC (DOH) SURV CLAUSE	75.21	0000006221	BARBARA J BOGGS MICHAEL D &	150X50X130X50 LOT 24 GYPSY HTS ADD FAIRLEA	96.95
0000003880 THOMAS RODGER D & BETTY L	. 1.48 AC FROM THOMAS HAMILTON RIDGE ROAD	229.11	0000006222	BARBARA J BOGGS MICHAEL D &	170X50X150X50 LOT 25 GYPSY HTS ADD FAIRLEA	96.95
0000003924 TYGRETT ERIC M	0.87 A (TYGRETT) SEC RD 27 169X266X76X309	545.55		BARBARA J BOONE SANDRA L	50X190X50X170 AC 1.00 (D) FROM MEADOWS	2281.27
0000003969 WALKER TODD Q	1.47 AC	300.84			WEST SIDE OF WV SD RT 35 LOT 31 VIRHEWLEENDA HTS S/D RT	420.81
0000004039 WILSON BILLY J & DEBRA S	WALKER 1.71 AC (FEE) FROM WILSON	167.59		BRACKENRICH NICK STAVERN &	63 RONC 50X150 MYERS	
0000004040 WILSON BILLY JOE	GRASSY MEADOWS RD 250'X200' OR 1.15 AC	73.27		BRECKENRIDGE GINA	0.26 A. BOSTIC	742.91
0000004041 WILSON BILLY JOE &	WILSON ACREAGE 21.26 AC	667.49	0000006295	BROOKS ARTHUR J & VELMA O	LOT 63 GYPSY HTS ADD MURRILL LANE FAIRLEA 50X150X50X150	77.84
DEBBIE SUE 0000004045 WITT PAUL A	RT 27 & 27/4 3.77 A WITT	102.82	0000006302	BROWN MICHAEL	LOT 13 27298 SQ FT BRIAR KNOLL S/D	321.27
0000004046 WITT PAUL A	ACREAGE 5.00 (D) S. OF RT 25/3 (WITT)	113.90	0000006338	BUTTS LEONARD LARUE	15X260 STRIP PT LOT 29 RESIDUE OF PCL 01	88.28
0000004047 WITT PAUL A	ACREAGE 45.00 (D)	547.29	0000006371	CARTER DAVID J	385 SQ FT OR .009 AC	85.21
0000004049 WITT PAUL A & LAURA L	S. OF RT 25/3 (WITT) 3.70 A	450.02	0000006379	CASTLE JOHNNY	ANDERSON ST FROM AUSTIN LOTS 28 & 30 .32 AC	154.13
0000004050 WITT PAUL A & LAURA L	OWNER'S RESIDENCE 3.70 A	458.84	0000006428	COMMONWEALTH BUSINESS	BL 4 TALLASSEE S/D NO 2 ACREAGE .66 (D)	187.36
0000004054 WONG GREGORY J & ANNA M	RITA HONAKER'S RESIDENCE ACREAGE 1.00 (D) LOT 17	219.10	0000006451	COULTER CHERYL	W OF SLS 37/1 199X150X200X160 32400 SF	517.31
0000004055 WONG GREGORY J & ANNA M	W.VA. 60/27 FROM COCHRAN 6 146 AC. (CONS 4 TRACTS)	657.49	0000006506	DESKINS TRACI	DOLAN LOT 4 24499 SQ FT	216.05
0000004068 WV INDUST PARKS &	W.VA. 60/27 LTS 7,8,9 & 10 19 A 22 P PIERCY (MINERALS)	75.21		EASTERN GREENBRIER	BRIAR KNOLL S/D FROM HICKEY P/L 6 OR 0.436 A & R/W LESS	143.91
MNGT CORP	REDEEMED FROM STATE			BUILDERS	30' R/W FULLEN	
0000004069 WV INDUST PARKS & MNGT CORP	243 A MINERALS PIERCY REDEEMED	79.35			29 ACRES (D)FROM JOHNSON PARCEL 2 LOT 2 DAVIS STUART RD	158.68
DISTRICT-04-FALLING SPRINGS DISTRIC 0000004226 ADKINS GRACE (SURV)	ACREAGE .23 (D)	86.95		ELLIS MARK E & DEBORAH A	PARCEL 1, DAVIS STUART RD	753.34
0000004260 AYERS JEFFREY P	PT LOT 2 SECT. 2 ACREAGE 6.00 (D)	152.16	0000006611	FALLS SHERRY E	2.01 AC ON WATERS OF GBR RIVER FROM FALLS RM 1 HERE	228.45
0000004261 AYERS JEFFREY P	EAST OF SEC. RT 5 AYERS ACREAGE 9.75 (D)	213.02			LOT 40 LOT 41	166.51 183.46
0000004201 ATERS JEFFRET F 0000004338 BOGGS BARBARA B	ON WV 5 100' WIDE STRIP OR 0.48 AC	80.44		GOINS RAY GENE	ACREAGE 6.98 & R/W ON MUDDY CK. MTN. GOINS	604.02
	CLUTTER		0000006721	GRAY ROCK INC	2.644 AC DAWKINS (RECALCULATED	7876.15
0000004341 BOGGS RUSSELL JR	12.112 AC (FEE) LOT 16 SLABCAMP RUN FROM HOYLMAN	287.78	0000006722	GRAY ROCK INC	RSVY OCT 2002 LESS .249 AC FOR 1.084 AC	6858.12
0000004530 CLEVENGER GEORGE RAYMOND ET UX	0.44 A BLANKENSHIP EAST SIDE OF SLS 5 & BOTH SIDE	415.58	0000006751	GREENBRIER RIVER	GREENBRIER CARDIOVASCULAR ACREAGE 0.517 A	764.65
0000004665 DRENNEN JESSE LEON	ACREAGE .52 (D) LOT 13 SECT 2 150X200X150X178	135.76	0000006752	RETREAT LLC GREENBRIER RIVER	EAST BANK GBR. RIVER (SUR. CL) 2000 SQ FT BURDETTE	95.21
0000004714 EVANS LARRY E & LORETHA M		191.95		RETREAT LLC GREENBRIER RIVER	ACREAGE 1.75 (D)	1473.63
0000004776 FULLMAN JOSEPH (SURV)	ACREAGE 28.50 (D)	135.42		RETREAT LLC	ON THE WATERS OF THE GBR N OF	
0000004777 FULLMAN JOSEPH (SURV)	WEST SIDE SLS 5/6 ACREAGE 8.71 (D)BK 7A,116P	127.82		GREENBRIER RIVER RETREAT LLC	ACREAGE .22 (D) 30X315 ON THE WATERS OF THE GBR RIV	85.21
0000004829 HAMBRICK BETTY JO	WEST SIDE WV 5/6 ACREAGE 11.00 (D)	163.02		GREENBRIER RIVER RETREAT LLC	ACREAGE .80 (D) N OF THE BRIDGE ACROSS THE GBR	1527.52
0000004830 HAMBRICK BETTY JO	WEST OF WV 5 ROSE ACREAGE 43.27 (D)& R/W	368.21		GROTO REAL ESTATE LLC	.623 AC (FEE) FROM GRACEWORKS WV CO RT 37/3 DAVIS STUART RD	1947.85
0000004832 HAMBRICK WELDON LEE	WEST OF WV 5 ROSE ACREAGE 8.00 (D)	320.38	0000006872	HEREFORD PHILLIP B	(CONS 2 PCLS) AC 12.30 (D) C & O RT W WV SD 45	505.77
0000004909 HAYNIE GARY D & CARLA M	SPRING CREEK BISHOP 10.22 AC	588.15	0000006894	HISER CARLITA L	LOTS 9-12 GYPSY HTS (CONS 4 TRACTS)FROM BLEVINS	376.67
0000004984 JARRELL PAUL D & CINDY LOU	HALL 4.358 AC OR LOT 5	622.27	0000006906	HOLLEY BETTY & SHANNON	ACREAGE .34 (D) FROM REAM INT LOT 17 GEE S/D FAIRLEA	527.31
0000005054 LEWIS COLTEN RAY	(FEE) FROM VOGT 39.85 AC RSVY (D) LESS R/W	770.72	0000006907	HOLLEY BETTY & SHANNON	ACREAGE .34 (D) LOT 18 GEE S/D FAIRLEA	240.41
0000005064 LEWIS JAMES K	MOUTH/ ROBINS FK SPG CK ACREAGE .50 (D) LEWIS	300.84	0000006939	HUBBARD AMY R	22,283 SQ FT & R/W SENECA TRAIL	1359.10
	NORTH EAST OF WV 5	579.24	0000006954	HUNSECKER SANDRA L	ACREAGE .54 (C) LOT 6 MAXWELL OTT S/D RT 219	232.59
0000005065 LEWIS JAMES K & CHRISTINA F	WATERS OF SPRING CREEK		0000006955	HUNSECKER SANDRA L	ACREAGE .54 (C)	2179.99
0000005136 MCCOY DALE A	15 AC (FEE) FROM MCCOY SPRING CREEK	170.41	0000006960	HYLTON JOHN W & MARISA	LOT 7 MAXWELL OTT S/D RT 219 0.705 AC OR P/LT 6 & R/W	1427.97
0000005140 MCCOY JACK E & DALE ADAM	I ACREAGE 100.00 RSVY (D) N OF WV 9 FROM MCCOY	769.64	0000007093	LAND BARONS LLC	EASTERN GBR BUILDERS-FULLEN 172.168 AC (FEE) N SIDE OF	2419.93
0000005141 MCCOY JOSEPH E & VANESSA K	. 3.315 AC (FEE) NEW PCL 3A N SIDE BUTLER MOUNTAIN RD	169.12	0000007094	LAND BARONS LLC	RT 63 FROM ABRAHAM 2.00 AC BETWEEN GBR RIVER &	227.37
0000005142 MCCOY JOSEPH E & VANESSA K		639.89			RT 63 FROM ABRAHAM LOT 50 GYPSY HTS ADD FAIRLEA	229.11
0000005167 MCMILLION EVERETTE & MARION	.96 AC RSVY FROM ARNOLD FRONTING S/S OF 7/1 BROWNSTOWN	96.52			70X50X100X50 LOT 51 GYPSY HTS ADD FAIRLEA	76.52
0000005169 MCMILLION EVERETTE &	6.18 AC	570.98			100X50X130X50	
MARION 0000005250 MYLES ALAN & STEPHANIE		181.50		LEWIS JEFFREY E	0.53 AC LESS 20' R/W DAWKINS	1200.19
0000005280 PALACE PROPERTIES LLC	W/S OF US 219 J M WALTER 2.01 AC OR LOT 23	526.43	0000007157	LIVELY LAURIE CHILDREN TRUST	41. 34 AC RT 33 MUDDY CREEK MTN RD	441.23
0000005281 PALACE PROPERTIES LLC	JONAHS LANDING 2.01 AC OR LOT 25	3491.87	0000007185	LOVELACE DAVID LEON	ACREAGE 1.09 (D) & R/W HIGHWAY 63/2 SOUTH W OF RONC S	967.41
0000005396 RICHARDS JEFFREY & ANGELA	JONAHS LANDING FROM WINTER	255.63		LOVELACE SANDRA L MANN LARRY M	1.47 AC 1.12 A FROM MANN	840.50 340.61
	N SIDE OF BROWNSTOWN RD				FEE	
0000005398 RICHMOND JAMES S & ELIZABETH	(CONS 2 TRACTS) 11.64 AC W SIDE WV AUTO (PERRY)	527.08		MASSEY RICHARD F &	1.20 AC (FEE) & R/W MUDDY CK MTN WV RT 40	1126.51
0000005399 RICHMOND JAMES STUART	EAST SIDE GBR RIVER	1878.97		MCCARTY EDWARD L & THERESIA L	ACREAGE 5.429 GBR. RIVER BURDETTE	566.85
0000005456 SHARP BEDFORD S JR	AC 23.713 FROM RENICK VAL LLC SOUTH OF 7/1 BROWNSTOWN RD.	120.34		MCMILLION KATHY	1.649 AC FROM DOLAN TEABERRY ROAD	150.86
0000005457 SHARP BEDFORD STEWARD JR		195.46	0000007316	MILLER KENNETH & SHARI D	AC .32 (C) ASSOCIATES REL MAN. CO P/LT 6 BL 1 TALLASSEE S/D	268.35
0000005483 SMALL LARRY J	ACREAGE 7.00 (D) WEST SIDE OF GBR. RIV NR SPICE	116.96		MOSS AMY L MOUNTAIN ECHO FARM LLC	1.05 AC MOSS ACREAGE 70.3 AC (RSVY) SAMS	834.18 640.33
0000005484 SMALL LARRY J	GREENBRIER RIV. POCAHONTAS CO. LINE	75.21		MOUNTAIN ECHO FARM LLC	MUDDY CREEK MTN.	75.21
0000005485 SMALL LARRY J	ACREAGE 1.55 (D)	218.67			FROM SAMS	
0000005486 SMALL LARRY J	SOUTH EAST SIDE OF GBR. RIV ACREAGE 2.60 A	86.95		MOUNTAIN ECHO FARM LLC	BETWEEN MUDDY CK MTN & WV 63	2800.29
0000005545 TIPTON LINDA	SMALL LOT 3 OR 1.96 AC	93.47		PERKINS MICHAEL E	0.414 AC RSVY RESIDUE CURRY ROAD	125.21
0000005559 WALKER SUSAN &	WORKMAN AC 102.68 (D) OWNER'S RESIDENCE	833.31	0000007496	PERKINS MICHAEL E & TRACY	1.606 AC LESS R/W CONS 3 TRCTS	305.38
0000005580 WATSON CARLEY V	SOUTH OF RT 7/1 BROWSTOWN RD. ACREAGE 20.55 (D)	515.99	0000007544	PRICE VADA	LOT 3 24383 SQ FT BARKER BRIAR KNOLL S/D	527.73
DISTRICT-05-FALLING SPRINGS CORP	N/S OF RT. 11 AUTO RD		0000007545	PRICE VADA L	ACREAGE .57 (D)BK LOT 5 PRICE COLONIAL AC. SUB TRACT .57 AC	367.56
0000005780 BOGGS BARBARA B	RE-SURVEYED 6.63 A CLENDENEN	141.69	0000007546	PRICE VADA L	COLONIAL AC S/D LOT 6 74X413X80X436 PRICE	91.74
0000005783 BOSTIC KENNETH R	RENICK AVE 58.5 P (B) 121X266X266 RENICK REDEEMED	136.79	0000007547	PRICE VADA L	ACREAGE .60 (D) PRICE	291.69
0000005784 BOSTIC KENNETH RAY	LT 6 BLK 3 AXTEL AVE 40X145	89.55	0000007557	QUICK JANET R	LOT 7 COLONIAL ACRES RT 63 FT LOTS 21 & 22 & P/LTS 20 & 35	532.29
0000005785 BOSTIC KENNETH RAY	RENICK SPINKS REDEEMED LT 5 BLK 3 40X145	121.85	0000007577	RATLIFF JOHN EDWARD &	3RD ST FAIRLEA 125X155 4.684 AC RSVY TRACT 2	1565.21
0000005817 COX BRADLEY G &	RENICK SPINKS REDEEMED INTERS US 219 & SLS 13 100X130	931.89	0000007610	RET HOLDINGS LLC	HOUFNAGLE RD FROM MILUK PT LOT 10 PERRINE S/D SLS 37/3	205.20
0000005857 HAMMONS ESTHER E	RENICK 13,000 SQ FT (B) LOTS 11-14 1/2 LT 10 2ND ST	731.54	0000007612	RET HOLDINGS LLC	FAIRLEA 85.66X73.75X85.92X87 ACREAGE .103 (D) 45X100	149.99
0000005891 LEVAN RACHEL	225X150/0.77 AC (C) CON 5 TR LT 11 BLK 3 50X150	763.88		ROBINSON SUSANNA	1/2 LOT 3 SLS 37/3 FAIRLEA 16.10 AC	681.29
0000005912 MORRISON LUNA G ET AL	FOURTH ST RENICK (BOYCE) ACREAGE 1.00 (D)	201.89		SAMS BARRY R	GREENBRIER CORP INC ACREAGE 1.00 (D)	88.28
0000005925 NELSON EUSTACE &	BROWNSTOWN RD SURV. CLAUSE RENICK AVE 204X254X204X265	174.48		SAMS DEBRA C	MUDDY CK MTN	1634.89
	RENICK AVE RENICK (1.2 A (B).				10,108 SQ FT MONTGOMERY- MARSHALL	
0000005953 TASSA JOHN GAETANO	LT 10 BLK 3 50X150 FOURTH ST RENICK FROM TASSA	322.49		SAMS DEBRA CRITES	6606.48 SQ FT MARSHALL	526.43
DISTRICT-06-FORT SPRING DISTRICT 0000006009 ACR PROFESSIONAL	0.50 AC & R/W GREYROCK RD	4910.26		SAMS DORMAN DOUGLAS &	125X250 0.72 AC	636.84
PROPERTIES 0000006010 ACR PROPERTIES LLC	FROM OTHMAN LTS 1-3 172X150 OR 0.59 AC (C)	365.58		SAMS DORMAN DOUGLAS &	125X50 0.14 AC	100.87
	CONS 3 PRCLS TUCKS S/D RT 63		(2)		Continued or	n next page

Column	L				- 1 - 1			
			entinued from provious page		0000010203	WORKMAN GARY		75.21
March Marc			LOT 9 OR 1.814 A	235.62	0000010254		LOT 14 LONGVIEW ESTATES	100.01
March Marc	0000007707		0.695 AC & 30' R/W	169.12	0000010255	ZOLTOWSKI LINDA M &		383.41
1968 1966 1967 1968	0000007720		PARCEL C 5,920 SQ FT OR	256.49		08-IRISH CORNER DISTRICT		
1969 1969	0000007768	SHIELDS BETTY MCVEY		278.55				722.68
Section Content	0000007769	SHIELDS BETTY MCVEY		767.89	0000010331	ADWELL EDWARD T		79.13
1966 1966	0000007770	SHIRES ARTHUR & CARMELA		133.47	0000010332	ADWELL EDWARD T		75.21
Section Sect	0000007771	SHIRES ARTHUR L & CARMELA		236.05	0000010340			75.21
MATERIAN 1967 1968 196	0000007836	SPENCER STANLEY JR		274.96	0000010341		` /	420.69
MICHIES MICH			LOT 8 BL 3 WHEELER WEIKLE PLAN		0000010342		ACREAGE 10.00 (D) ADWELL	223.02
Section Sect			FAIRLEA 50X177 HUMPHREYS	121.74	0000010407	BALDWIN KENNY E	54.05 AC. RSVY FROM SIMMONS	376.21
Control Cont			FAIRLEA 50X177 HUMPHREYS		0000010415	BB&T	ACREAGE 87.53 (C) 70.00 (D	525.14
Section Sect			WV RT 37, NEAR FAIRLEA		0000010416	BB&T	ACREAGE 160.00 (D) HOYLMAN	1070.00
Memory M			3 BL 2 SULLIVAN S/D 3		0000010421	BELL ANGELA	LOT 30 OR 32.34 AC (FEE)	493.82
Section Sect			TEABERRY RD FROM SARVER		0000010425	BENGE ROGER D	ACREAGE 5.50 (D)	194.11
Section Sect			UNDERWOOD		0000010445	BENNETT ROGER A	ACREAGE 5.00 (D) DOWDY	409.92
Page			APPROX 2 MI BELOW THE TOWN OF		0000010473	BLAND JEFFREY L	298.82 AC (CONS 2 TRACTS)	909.84
Part		TRUST	WHANGER		0000010505	BOONE ROGER TODD	12X252 FT STRIP	75.21
Control Cont	0000008096	WILLIAMS JENNIFER L	(SAMS BROTHERS INC)	450.13	0000010520	BOSWELL JOSEPH W III &		76.52
Page	0000008144	WRIGHT ERNIE & WANDA		351.69	0000010521			73.92
Page	0000008162			101.74	0000010522			72.62
Part			2.05 AC OR LOT 3	366.25	0000010523			268.88
Section Sect			PINE PATCH SUB DIV (CRISCO)			TAMRA F	FROM BOSWELL	
Seminor Common			171.11X246.01X200X271.37			TAMRA F	FROM BOSWELL	
Control Cont			BETWEEN SLS 21 &219/19			(SURV)	HEDRICKS HEIGHTS S/D	
Person			ON GBR. RIVER COLEMAN FEE				W.V. SECONDARY RT 58 CARROLL	
ALLELY			FROM JOHNSON RESIDUE				N SIDE 219 245SX317X435SX500 A	
December		KALLIE C	FROM JOHNSON RESIDUE			IMOGENE E	CHAPMAN	
Page	0000008720							
March Marc			ON W.V. SECONDARY RT. 21				OVERLOOK PHASE 3	
STATE STAT	0000008920	FOGUS J MICHAEL		914.95	0000010736			367.34
SECON SECON PRITEIR S ALVIN SECON SE	0000008927	FORD R GRADY (LIFE ESTATE)		432.77	0000010752	DANIELS SHELBY J	` /	439.72
18000000000000000000000000000000000000	0000008935	FRANKFORD GARAGE LLC		565.11	0000010801	DOBBINS MELVIN J & ROSE M	6.928 AC	616.43
MANDELY OF PROPERTY CONTINUE OF PROPERTY	0000008992	GRAY JEFFREY B & AMY J	1.347 AC (FEE) 5% INT ROADWAY	75.21	0000010817	DOWDY DONNIE JAMES JR	LOT 72 OR 23.72 AC (FEE)	396.03
Month March Marc	0000009095		ACREAGE 19.934 A FEE	270.61	0000010831	DUNBAR MARSHALL E ETALS	105X105 LOT	115.63
	0000009121		0.17 AC. FROM FAULKNER	131.29	0000010919	GODBY SAMUEL & TRACEY	ACREAGE 32.663 RSVY	641.62
	0000009122	HEATH JOSEPH L	LOT 1 OR 0.701 AC	173.04	0000010927	GRAY JACQUELINE RAMSEY	ACREAGE .75 (D) FROM RAMSEY	75.21
Marche M	0000009218		CONS LTS 9 & 10 4.00 AC (D)	384.94			20.093 AC RSVY	
SECONDAY SECONDAY SECONDAY PRISE S	0000009267	JACKSON WILLIAM DOUGLAS	S AC 5.00 (D) (5.0049A (B).	612.50			SECOND CREEK FROM BROWN	
SECURITY CONTINUE	0000009332		E 0.346 AC	75.21		LEE JR	ANTHONY'S RESIDENCE	
MORNINGS LAWRENCY CARRON ACT 13 (D) REVYS ROW 1849-14 0001103 1848 K ANNOR 1849-14 0001104 1849-14 0001104 1849-14 0001104 1849-14 0001104 1849-14 0001104 1849-14 0001104 1849-14 0001104 1849-14 0001104 1849-14 0001104 1849-14 0001104 1849-14 0001104 1849-14 0001104 1849-14 0001104 1849-14 0001104 1849-14 0001104 1849-14 0001104 1849-14 0001104 00	0000009333	KNOTTS JOHN L JR & WANDA F		461.24				
190000958 EVAN JOANNAS QUEEN CHEEN CHE	0000009359	LAWRENCE CAROLYN		1849.44	0000011031	HOKE RAYMOND	,	71.76
December	0000009369	LEVAN JOANNA (SURV)		281.48	0000011032			283.23
	0000009382	LEWIS SHELBY ET AL		201.07	0000011051	HOLLIDAY HUBERT N		119.99
MORNING CONTROLLED CONTRO					0000011068		ACREAGE 3.276 A	128.70
10000014 100000014 100000014 100000014 100000014 100000014 100000014 100000014 100000014 1000000014 100000000014 10000000000			NORTH SIDE OF W.V. 21/7		0000011208		0.20 AC & R/W GREENHOUSE RD	135.21
March Marc			(LOUDERMILK)		0000011234	KIRK ROSALIE M ET AL	ACREAGE .50 (D) KIRK	151.08
MENDAL MEAST-SIDE OF US-19 MEAST-SIDE			HANGING FILE A 166		0000011251	LAFON LISA	CONS. LOTS 47,48, & P/O 49	209.32
March Marc		BRENDA L	ON EAST SIDE OF US 219		0000011379	LYON JONATHAN E &	LOT 32 OR 20.74 AC (FEE)	396.03
MINOR MINO			MCFERRIN		0000011393		21,146 SQ FT (B)	75.21
MORDINGS METERANK MEJISSA MORDINGS MEJISSA MINDEN MINDEN MORDINGS MEJISSA MINDEN M			WEST OF US 219		0000011437	MASTERS CHARLES F ESTATE	ACREAGE 2.435 A FEE	269.54
MINOR MINO			FROM JOHNSON RESIDUE		0000011452	MAY CYNTHIA & KATHLEEN	20,000 SQ FT (B)& 15' EASEMENT	394.06
WILLAMSBURG ROAD	0000009654	NEFF FRANK M & JESSICA D		330.82	0000011462			226.07
WEST SIDE OF U.S. 19	0000009673	OSBORNE DAVID C &		213.46	0000011463			243.88
WISEONDARY RT 21 FÉE	0000009676	OSBORNE KAREN A	. ,	478.19	0000011464			72.62
	0000009693	OWENS PATRICIA LEA STANLEY		405.59	0000011502	MCOUADE JERRY F (SURV)	,	313.86
MICHAMON JAMES & ADKINS S.89 AC OR FLOT S (FEE) 37.2 0.00001158 MORGAN ALICE FAYE E. OF US 219 2 MI FROM RONCEY 7.2 1.0000078 MORGAN ALICE FAYE C. CREAGE 12 (10) 1.00	0000009759	QUICK MICHAEL & VALERIE	0.767 AC OR LOT 8 GBR ESTATES	304.73		,	LILLY	
	0000009800		S 1.589 AC OR PT LOT 8 (FEE)	304.73			E/S OF US 219 2 MI FROM RONCEV	
MORENOONSHERKYFULLER	0000009805		AC 2.30(D) (2.30 A. & R/W (B).	89.57			E OF RONCEVERTE N/S US 219	
Marka	0000009817	ROBERTSON SHERRY FULLER &	z 7.32 AC (CONS 2 TRTS)	394.06			SWEETWOOD LN FROM ALTIZER	
CONSTIGUENCA& CONSTIST 2 & (3) PCLS 433.21 CONSTIST 2 & (3) PCLS 2 & (3) PCLS CONSTIST 2 & (3) PCLS CONSTIST 2 & (3) PCLS 2 & (3	0000009833	SABER MARK A	0.31 A	644.44			COFFMAN HILL ROAD S SIDE GBR R	
SHORTRIDGE JAMES ACREAGE SI (D) (BOGGS) 472.10 100011669 MOSTYN RICHARD LETNIX LOTS 10 R613 AC (FEE) 722.01 720.00000990 SHREWSBURY TRUMAN ACREAGE SO (D) 95.21 1000001172 PADRO LORENZO GECAROL LOTS AC FEE 239.10 1000001990 SHREWSBURY TRUMAN ACREAGE JO (D) 276.71 1000001173 PAYRE ALCE ACREAGE 4.22 (D) 127.39 1	0000009853	SCOTT GIRLONZA &	CONS LTS 1, 2 & (3) PCLS	4333.21		MICHELLE	S OF FRAZIER ON 58/1&43/2	
ODDOOO009000 SHREWSBURY TRUMAN	0000009899		ACREAGE .81 (D) (BOGGS)	472.10			OLD BROOKLYN SCHOOL HOUSE LOT	
DOCUMING SHEWSBURY TRUMAN CREAGE LOO (D) SOUTH SIDE OF SLS 21 SOUTH SIDE OF SLS 2	0000009901		ACREAGE .50 (D)	95.21			OVERLOOK PHASE 4	
DOUDOUS SLATER JERRY WAYNE 2 AC (B) 5 C FW. 19 000001176 PERSINGER GREG N & 2.012 A FEE 291.58	0000009902	SHREWSBURY TRUMAN	ACREAGE 1.00 (D)	276.71			FROM BOWYER	
0000009917 SLATER JERRY WAYNE 2.68 AC (FEB) FROM JEFFRIES 75.21 JENNIFER S (WHITE-SMITH) 20.12 A FEB LAC HOMESITE-MARY 20.15 0000009936 SPENCE CONNIE 24.33 AC (D) CONS 3 TRACTS 812.24 JENNIFER S PERSINGER PERSINGER 76.52 0000009948 SPENCER RYAN ACREAGE 44 (D) 394.94 JENNIFER S ACREAGE 70.95 (D) 765.51 000009972 STEWART CHRISTOPHER O. A ST SIDE OF SL S30 0000011810 RAMSEY STEVEN ACREAGE 70.95 (D) 765.51 000009987 SUTILE AUSTIN & PAMELA A CORRAGE TRY INF 223.88 0000011811 RAMSEY STEVEN S89 QFT & RW 72.62 0000010020 TIPTON WILMA L AC 1.52 (D) (1.52A & RW (B) 354.29 WILD WOOD RIDGE FROM TURLEY WILD WOOD RIDGE FROM TURLEY 0000010020 TRAFELET SUSAN 31.36 AC 470.14 0000011878 SAMS SARL R ET AL ACREAGE .745 AC 420.73 0000010031 WARD CINDTY & ROBERT ACREAGE 1.00 OR LOT I COLLINS 195.85 0000011878 SAMS JOHN D & SUSAN L 15 A & RW (B) SOSTIC 742.03 0000011017 WHITE CHRISTOPHER L & 4 A	0000009916	SLATER JERRY WAYNE		916.12	0000011737	PAYNE ALICE		127.39
0000009936 SPENCE CONNIE 24.33 AC (D) CONS 3 TRACTS 812.24 JENNIFER S PERSINGER 76.52 0000009948 SPENCER RYAN ACREAGE 44 (D) 394.94 UUCK RONNIE L & WANDM IL 2,700 SQ FT 76.52 000009972 STEWART CHRISTOPHER O & EAST SIDE OF SL S30 0000011810 RAMSEY STEVEN ACREAGE 70.95 (D) 765.51 000001987 STEWART CHRISTOPHER O & PARCEL 1 OR 0.828 AC (FEE) 553.33 0000011811 RAMSEY STEVEN 589 SQ FT & RW 72.62 0000010020 TUTLE AUSTIN & PAMELA 0.789 AC INCL.PROPERTY LINE 223.88 0000011811 RAMSEY STEVEN 589 SQ FT & RW 750.62 0000010020 TIPTON WILMA L AC 1.52 (D) (1.52A & RW (B) 354.29 WILD WOOD RIDGE FROM TURLEY 420.79 000001021 TAFELET SUSAN 3.136 AC 470.14 FORT SPGS 100SX80SX510SX10.7 420.79 000001021 TAFELET SUSAN 3.136 AC 470.14 SAMS JOHN D & SUSAN L 15 A RW (B) BOSTIC 742.03 0000011011 WHITE CHRISTOPHER L & 14.62 AC FROM MOORE 612.28 0000011878 SAMS JOHN D & SUSAN L 15 A RW (B) BOSTIC	0000009917	SLATER JERRY WAYNE		75.21	0000011764			291.58
0000009948 SPENCER RYAN ACREAGE .44 (D) EAST SIDE O FS LS30 394.94 MODGES 0000009972 STEWART CHRISTOPHER O & PARCEL I OR 0.828 AC (FEE) 553.33 0000011810 RAMSEY STEVEN ACREAGE 70.95 (D) so (D) so (D) 765.51 0000019987 SUTTLE AUSTIN & PAMELA (AREMENT I EAST) 0.828 AC (FEE) 553.33 0000011811 RAMSEY STEVEN 589 SQ FT & R/W 72.62 0000010020 TIPTON WILMA L AC 1.52 (D) (1.52A & R/W (B)) 354.29 WILD WOOD RIDGE FROM TURLEY 400001187 RETREAT VACATIONS LLC 1.356 AC REVISED OR LOT 16 7150.65 0000010020 TRAFELET SUSAN 3.136 AC 470.14 470.14 ACREAGE .745 AC 95.21 000001001 WARD CINDY & ROBERT ACREAGE 1.00 OR LOT 1 COLLINS 195.85 (SOM) (SOM) 1/5 A & R/W (B) BOSTIC 742.03 000001011 WHITE CHRISTOPHER L & 14.62 AC FROM MOORE 612.28 (SOM) 1/5 A & R/W (B) BOSTIC 742.03 000001011 WHITE JOSEPH R & CRYSTAL G 92 SQ SF F 800001193 SHIVELY BRADFORD C ACREAGE .44 (D) FROM MORGA D 134.99 0000010101 W	0000009936	SPENCE CONNIE		812.24	0000011765			207.15
March Marc	0000009948	SPENCER RYAN		394.94	0000011789	QUICK RONNIE L & WANDA M		76.52
CONSIDERATION CONSIDERATIO			EAST SIDE OF SL S30		0000011810	RAMSEY STEVEN	ACREAGE 70.95 (D)	765.51
Mark			GARDNER RD RT 18/1		0000011811	RAMSEY STEVEN	589 SQ FT & R/W	72.62
SOUTH SIDÈ OF GBR. RIVER ON WV 0000011878 SAMS EARL R ET AL ACREAGE .745 AC 420.79			AGREEMENT (HAMBRICK)		0000011827	RETREAT VACATIONS LLC	1.356 AC REVISED OR LOT 16	7150.65
O000010081 WARD CINDY & ROBERT ACREAGE 1.00 OR LOT 1 COLLINS 195.85 O000011879 SAMS JOHN D O.455 AC SAMS			SOUTH SIDE OF GBR. RIVER ON WV		0000011878	SAMS EARL R ET AL	ACREAGE .745 AC	420.79
WHITE CHRISTOPHER L & WEST OF WV 19 0000011880 SAMS JOHN D & SUSAN L 1/5 A & R/W(B) BOSTIC 742.03			(FROM BAILEY)		0000011879	SAMS JOHN D	0.455 AC	95.21
BEAR CLAW LANE 000001913 SHIVELY BRADFORD C ACREAGE .44 (D) FROM MORGAN 213.46			WEST OF WV 19		0000011880	SAMS JOHN D & SUSAN L	1/5 A & R/W(B) BOSTIC	742.03
0000010114 WHITE CHRISTOPHER L & PT LOT 8 OR 4.629 AC 754.63 E/S US 219 2 MÌ FROM RONCEVERT 0000010117 WHITE JOSEPH R & CRYSTAL G PSON CRADDOCK 309.30 SECOND CREEK 0000010118 FROM CRADDOCK 000001197 STEEP TAMERA AC 0.527(D) FROM HONAKER 381.68 0000010118 WHITE JOSEPH R & CRYSTAL G PSON CREEK 75.21 BUNCHES HILL & WATER RIGHTS 269.53 0000010196 WORKMAN BERTHA ACREAGE 1.00 (D) 178.90 TOLIVER PAUL F ACREAGE .46 (D) CHAMBERS 269.53			BEAR CLAW LANE		0000011932	SHIVELY BRADFORD C	ACREAGE .44 (D) FROM MORGAN	213.46
0000010117 WHITE JOSEPH R & CRYSTAL G 9250 SQ FT 309.30 SECOND CREEK 0000010118 FROM CRADDOCK 000001197 STEEP TAMERA AC 0.527(D) FROM HONAKER 381.68 0000010118 WHITE JOSEPH R & CRYSTAL G 2101 SQ. FT. 75.21 BUNCHES HILL & WATER RIGHTS WILLIAMS 0000012026 TOLIVER PAUL F ACREAGE .46 (D) CHAMBERS 269.53 000001196 WORKMAN BERTHA ACREAGE 1.00 (D) 178.90 BRUSHY RIDGE N OF MONROE CO			BEARCLAW EST FROM HANSHEW	754.63	0000011938	SHUMATE BETTY E	E/S US 219 2 MI FROM RONCEVERT ACREAGE 38.25 RSVY FROM POE	134.99
0000010118 WHITE JOSEPH R & CRYSTAL G 2101 SQ. FT. 75.21 BUNCHES HILL & WATER RIGHTS 0000010196 WORKMAN BERTHA ACREAGE 1.00 (D) 178.90 BRUSHY RIDGE N OF MONROE CO	0000010117	WHITE JOSEPH R & CRYSTAL G	9250 SQ FT	309.30			SECOND CREEK	
0000010196 WORKMAN BERTHA ACREAGE 1.00 (D) 178.90 BRUSHY RIDGE N OF MONROE CO	0000010118	WHITE JOSEPH R & CRYSTAL G	2101 SQ. FT.	75.21			BUNCHES HILL & WATER RIGHTS	
Commission of the commission o	0000010196		ACREAGE 1.00 (D)	178.90			BRUSHY RIDGE N OF MONROE CO	
								-

DISTRICT-0							
	NT TAX LIST 08-IRISH CORNER DISTRICT (Continued from previous page		0000014486		LOT 11 OR 0.2769 AC SWEET GRASS MEADOWS PHASE 1	591.64
		ACREAGE .53 (D)	324.95	0000014488	SWEET GRASS PROPERTIES	LOT 13 OR 0.2552 AC	591.64
0000012100	WARD GARY E & JINA L	FR SPG 80X290SX80X290S 1.002 AC LOT 13	396.03	0000014489	LLC SWEET GRASS PROPERTIES	SWEET GRASS MEADOWS PHASE 1 LOT 14 OR 0.2630 AC	591.64
		WILD WOOD RIDGE	254.04	0000014400	LLC	SWEET GRASS MEADOWS PHASE 1	220.42
0000012158	WHITE LISA F WEIKLE &	1.567 AC WEIKLE	354.94	0000014490	SWEET GRASS PROPERTIES LLC	PT LOT 10 OR 0.178 AC RT 60 W SWEET GRASS SUBDIVISION	220.42
0000012181	WILEY MICHAEL A JR & EMILY L	2.498 AC & R/W SECOND CK NEAR HOKE MILL	614.04	0000014491	SWEET GRASS PROPERTIES LLC	LOT 15 OR 0.38 AC RT 60 W SWEET GRASS SUBDIVISION	340.82
0000012195	WILSON CLELL	ACREAGE 14.25 (D)	176.28	0000014492	SWEET GRASS PROPERTIES	LOT 16 OR 0.38 AC RT 60 W	340.82
0000012235	WYKLE KATRINA	MONROE CO LINE W OF HOKES MILL 1.00 A	317.57	0000014493	LLC SWEET GRASS PROPERTIES	SWEET GRASS SUBDIVISION LOT 17 OR 0.30 AC RT 60 W	340.82
		MORGAN			LLC	SWEET GRASS SUBDIVISION	
0000012236	WYKLE KATRINA M	2.002 AC MORGAN	286.48	0000014494	SWEET GRASS PROPERTIES LLC	LOT 25 OR 0.30 AC RT 60 W SWEET GRASS SUBDIVISION	340.82
0000012239	YODER FINANCIAL SERVICES LLC	ACREAGE .25 (D)FROM ERSKINE E/S OF SLS 64 S OF RONCEVERTE	203.02	0000014495	SWEET GRASS PROPERTIES LLC	LOT 26 OR 0.28 AC RT 60 W SWEET GRASS SUBDIVISION	340.82
	09-LEWISBURG DISTRICT			0000014496	SWEET GRASS PROPERTIES	LOT 27 OR 0.30 AC RT 60 W	340.82
0000012461	BARNES JOHNNY R & MARY L	ACREAGE .40 (D) MEECHAM LOT 14 ADD 3	802.89	0000014497	LLC SWEET GRASS PROPERTIES	SWEET GRASS SUBDIVISION LOT 28 OR 0.30 AC RT 60 W	340.82
	BECK JOHN C & MARY K	394 A.	85.22		LLC	SWEET GRASS SUBDIVISION	
0000012541	BOGGS M RODGER	ACREAGE 2.98 (D) ECHOLS ACRES FR CALES	392.32	0000014498	SWEET GRASS PROPERTIES LLC	LOT 29 OR 0.38 AC RT 60 W SWEET GRASS SUBDIVISION	340.82
0000012550	BOONE DONALD L JR &	ACREAGE 2.46 A LESS 15' STRIP	108.19	0000014499	SWEET GRASS PROPERTIES LLC	LOT 30 OR 0.42 AC RT 60 W	340.82
0000012598	BRACKENRICH JAMES F &	LOT 11 REDEEMED 05-R-26 6/06 ECHOLS ACRES NEAL	525.56	0000014500	SWEET GRASS PROPERTIES	SWEET GRASS SUBDIVISION LOT 31 OR 0.44 AC RT 60 W	340.82
0000012640	ANITA BROTHERS RONALD P	90X132 (11,917.8 SQ FT (B). LOT 11 OR 1.03 AC (FEE)	1301.10	0000014501		SWEET GRASS PROPERTIES LOT 32 OR 0.46 AC RT 60 W	340.82
		PRICE RUN CROSSING S/D			LLC	SWEET GRASS SUBDIVISION	
0000012683	BYARS ADAM W & APRIL S	1.500 AC OR LOT 28 SPRINGDALE ESTATES	1202.38	0000014502		LOT 33 OR 0.43 AC RT 60 W SWEET GRASS SUBDIVISION	340.82
0000012685		2.085 AC NEW TRACT 1	199.10	0000014503	SWEET GRASS PROPERTIES	LOT 34 OR 0.29 AC RT 60 W	340.82
0000012790	CLINE JEFF & BONNIE	HARPER RD FROM MATSON 1.01 AC (FEE) FROM LEMON	1077.61	0000014504		SWEET GRASS SUBDIVISION LOT 35 OR 0.30 AC RT 60 W	340.82
0000012057	CRITZER CATHY &	HOUFNAGGLE RD RT 35	903.96	0000014505	LLC SWEET GRASS PROPERTIES	SWEET GRASS SUBDIVISION LOT 36 OR 0.34 AC RT 60 W	340.82
0000012837		ACREAGE .32 (D) LOT 21 BLOCK 2	903.90		LLC	SWEET GRASS SUBDIVISION	340.82
0000012949	DOTSON BRIAN WYNN &	ACREAGE 3.20 (D) N/S VAGO RD. DOTSON	117.82	0000014506	SWEET GRASS PROPERTIES LLC	LOT 37 OR 0.35 AC RT 60 W SWEET GRASS SUBDIVISION	340.82
0000012950	DOTSON BRIAN WYNN &	ACREAGE 6.70 (D)	161.29	0000014507	SWEET GRASS PROPERTIES	LOT 38 OR 0.32 AC RT 60 W	340.82
0000013045	FAIRVIEW ASSOCIATES LLC	DAWKINS JCT. DOTSON LOT 2 OR 1.047 AC (FEE)	360.82	0000014508	LLC SWEET GRASS PROPERTIES	SWEET GRASS SUBDIVISION LOT 40 OR 0.37 AC RT 60 W	340.82
		PINNACLE S/D FAIRVIEW RD			LLC	SWEET GRASS SUBDIVISION	240.02
0000013114	FORD JANICE M	0.99 A FORD	259.09		LLC	LOT 23 OR 0.50 AC RT 60 W SWEET GRASS SUBDIVISION	340.82
0000013262	HALL TIMOTHY JAY & SANDRA K	2.49 AC NEW PARCEL A (FEE) HARPER ROAD FROM MATSON	100.01	0000014510	SWEET GRASS PROPERTIES LLC	LOT 8 OR 0.265 AC RT 60 W SWEET GRASS SUBDIVISION	340.82
0000013263	HALL TIMOTHY JAY &	ACREAGE .692 (D)	76.52	0000014546	THOMAS DEREK	ACREAGE .46 (D) LOT 2	400.16
0000013280	SANDRA K HAMRICK WILLIAM ARNOLD	HARPERS SIDING RD. AC 0.056	72.55	0000014750	WHITT WARREN H JR &	HARPER ROAD 3.19 AC (FEE) FROM WHITT	98.69
		HARPERS SIDING				STONEHOUSE RD	
0000013281	HAMRICK WILLIAM ARNOLD	AC .05 VIRGINIA GREY ROAD	72.55	0000014778	WINDON BRAD DARREN	ACREAGE 1.25 (D)REDEEMED -6 TOTTEN ROAD WINDON	285.18
0000013282	HAMRICK WILLIAM ARNOLD	AC .23 WV SECONDARY RT 30/3	72.55		10-LEWISBURG CORP		50400
0000013378	HINKLE MARK A & GARRETT A	RT. 30/3 LWSBG. 3.00 AC RESIDUE PCL 22	221.96	0000015049	ADWELL WILLIAM T & DOROTHY	CONS LTS 17 & 18 WALNUT HILL ADD 100X150 MONROE AVE,	584.08
		MIDLAND TRAIL E	72.62	0000015090	ARCHER WILLIAM D &	UNIT 103 OR 0.03 AC (FEE)	1893.42
0000013387	HODGES SUE MORGAN	.007 AC FROM MORGAN	72.62	0000015104	LINETTE O B 3 RENTALS LLC	BLACKBIRD VILLAGE SILO SQ 41.3X150	3529.84
0000013415	HOLLIDAY TIMOTHY T &	AC .15 (D) (6708 SQ FT (B). SOUTH SIDE US 60 FROM MORGAN	165.20	0000015166	BAXTER RICHARD	WASHINGTON ST 90 P. (B)	701.40
0000013441	HUFFMAN JACOB	ACREAGE 1.40 (D)	608.15			66X325X66X318 COURT ST.	
0000013450	HUGHES JAMES LEE &	WEST SIDE OF MUDDY CK MTN ACREAGE 73.59 RSVY 2 TRCTS	753.77	0000015195	BLACK BEAR LLC	FOSTER ST. MONROE 146X59.9X146.8X59.9, LWSBG.	3386.21
	SANDRA K	MUDDY CREEK MT FROM RODGERS		0000015375	CASTO JOHN T & MAXINE A	LOT 11-A OR 1.567 AC	1514.00
0000013476	INVESTMENT HOLDINGS LLC	SWEET GRASS PHASE I TND	472.54	0000015426	COLEMAN ANETHRA LAJUAN	GBR PINES PHASE III GARDNER AVE., 40X110	215.10
0000013499	JKBRDB LLC	ACREAGE 13.48 (D) 1/2 INTERES KING BLUE HEAVEN SUB JOHNSON	119.23	0000015556	ET ALS DOTSON SHIRLEY JEAN	GARDNER AVE., LEWISBURG LOT 102 PATTON HTS SUB DIV	252.70
0000013500	JKBRDB LLC	ACREAGE 19.11 (D) 1/2 INTEREST	127.05	0000013336	DOISON SHIRLET JEAN	140X50 SELDOMRIDGE	232.70
0000013501	JKBRDB LLC	LOT 43 JOHNSON ACREAGE 12.40 (D)1/2 INTEREST	107.17	0000015557	DOTSON SHIRLEY JEAN	LOT 100 SELDOMRIDGE 140X50	252.70
		LOT 44 JOHNSON		0000015558	DOTSON SHIRLEY JEAN	LOT 98 PATTON HTS SUB DIV	252.70
0000013502	JKBRDB LLC	AC 8.90 (D) 1/2 INTEREST LOT 45 JOHNSON SURFACE ONLY	96.74	0000015559	DOTSON SHIRLEY JEAN	140X50 SELDOMRIDGE LOT 96 PATTON HTS SUB DIV	252.70
0000013503	JKBRDB LLC	AC 15.55 (D) 1/2 INTEREST	196.18			50X140 SELDOMRIDGE	
0000013504	JKBRDB LLC	LOT 46 JOHNSON SURFACE ONLY LOT 41 JOHNSON 1/2 INTEREST	83.70		DOWDY JAMES A & CYNTHIA E	50X140	262.70
0000013545	KERNS JERRY W	BLUE HEAVEN SUB ACREAGE .75 (D)	369.50	0000015567	DOWDY JAMES A & CYNTHIA E	LOT 92 PATTON HTS SUB DIV 50X140	754.40
		E/S BRUSH RD.				0.335 AC (FEE) FROM SHERMAN	96.13
0000013580	KRAUSMAN STAN	ACREAGE .19 (C) LOT 2 HILLCREST ACRES	1084.13	0000015598	EPLING RAYMOND & SANDRA	LOT (B) 52X150 FROM WILSON WASHINGTON ST LWBG OFFICE SPCE	2423.93
0000013581	KRAUSMAN STAN	ACREAGE .18 (C)	201.72	0000015694	FRANCIS ERIC M	10,417 SQ FT & R/W EASEMENT	3799.25
0000013635	LILLY PAUL R II	LOT 1 HILLCREST ACRES 2.8713 A. & R/W	116.95	0000015737	GEHRKEN ANNA P	LOT (B) .04 AC OR 2,119.18 SQ FT	509.72
		LILLY				KIRKPATRICK LN PCL A	
0000013038	LILLI SIENNIE & JACQUELINE	LOT 53 GREENBRIER HGTS S/D FROM SMITH	827.01	0000015744	GESNER MARK	DOGWOOD HEIGHTS RT. 219 S. LWSBG, 2.65 A (B) SMITH	2316.17
0000013642	LIPPS M E	16.45 A. (B). JAMES RV. KWHA. TPKE.	271.47	0000015768	GORDON LISA	ACREAGE .75 (D) JOHNSON LTS 16-18 156X195 CONS 2 TR	1117.10
0000013672	LUCKETT BENJAMIN A &	8.98 AC HARPER RD	173.03	0000015782	GREENBRIER HOMELAND LLC	3.789 AC RVY THOMPSON	5128.25
0000013705	MARIEBARBER GAIL	FROM NORTHUP LOTS 12 & 13 OR 5.97 AC	1067.18	0000015783	GREENBRIER HOMELAND LLC	WASH ST 3 075 AC LESS 30' RW	
0000013703	WI HUED! HUBER OF HE	STONEHOUSE WOODS S/D				THOMPSON	264 16
0000012706	MARGHALL FLAME	A CREACE AGO (D)					264.16
0000013706	MARSHALL ELMA B	ACREAGE 4.20 (D) GBR RIVER NEAR CALDWELL	681.83	0000015816	GUEST KERRY R & THERESA S		264.16 866.33
		GBR RIVER NEAR CALDWELL 7.76 AC (FEE) FROM MCKINNEY	461.67		GUEST KERRY R ET AL	LOT 4-30975 SF RSVY MONTVUE DRIVE FROM SCOTT LOT 3-23743 SF RSVY	
0000013767		GBR RIVER NEAR CALDWELL		0000015817	GUEST KERRY R ET AL	LOT 4-30975 SF RSVY MONTVUE DRIVE FROM SCOTT	866.33
0000013767 0000013909	MCKINNEY MARGARET J & NELSON OSCAR III	GBR RIVER NEAR CALDWELL 7.76 AC (FEE) FROM MCKINNEY WV S.L.S. RTE 33 ACREAGE 158.00 MIDLAND TRAIL HWY (FARM)	461.67 808.30	0000015817 0000015819	GUEST KERRY R ET AL GUNN BOBBIE J	LOT 4-30975 SF RSVY MONTVUE DRIVE FROM SCOTT LOT 3-23743 SF RSVY MONTVUE DR LWSBG UNIT 121 0.04 AC BLCKBRD VILG FROM BLACKBIRD VILL LLC	866.33 716.62 2109.58
0000013767 0000013909 0000013910	MCKINNEY MARGARET J & NELSON OSCAR III NELSON OSCAR III	GBR RIVER NEAR CALDWELL 7.76 AC (FEE) FROM MCKINNEY WV S.L.S. RTE 33 ACREAGE 158.00 MIDLAND TRAIL HWY (FARM) ACREAGE 158.00 MIDLAND TRAIL HWY (RENTAL HSE)	461.67 808.30 1123.70	0000015817 0000015819 0000015820	GUEST KERRY R ET AL GUNN BOBBIE J GUY B HOLDINGS LLC	LOT 4-30975 SF RSVY MONTVUE DRIVE FROM SCOTT LOT 3-23743 SF RSVY MONTVUE DR LWSBG UNIT 121 0.04 AC BLCKBRD VILG FROM BLACKBIRD VILL LLC CHURCH ST., 3963 SQ FT & 15' ALLEY FROM PMM PROP INC	866.33 716.62 2109.58 714.82
0000013767 0000013909 0000013910	MCKINNEY MARGARET J & NELSON OSCAR III	GBR RIVER NEAR CALDWELL 7.76 AC (FEE) FROM MCKINNEY WV S.L.S. RTE 33 ACREAGE 158.00 MIDLAND TRAIL HWY (FARM) ACREAGE 158.00	461.67 808.30	0000015817 0000015819 0000015820	GUEST KERRY R ET AL GUNN BOBBIE J GUY B HOLDINGS LLC	LOT 4-30975 SF RSVY MONTVUE DRIVE FROM SCOTT LOT 3-23743 SF RSVY MONTVUE DR LWSBG UNIT 121 0.04 AC BLCKBRD VILG FROM BLACKBIRD VILL LLC CHURCH ST., 3963 SQ FT & 15' ALLEY FROM PMM PROP INC 60X132 FT. (B) WASHINGTON	866.33 716.62 2109.58
0000013767 0000013909 0000013910 0000013911	MCKINNEY MARGARET J & NELSON OSCAR III NELSON OSCAR III NELSON OSCAR III	GBR RIVER NEAR CALDWELL 7.76 AC (FEE) FROM MCKINNEY WV S.L.S. RTE 33 ACREAGE 158.00 MIDLAND TRAIL HWY (FARM) ACREAGE 158.00 MIDLAND TRAIL HWY (RENTAL HSE) ACREAGE 27.775 RESIDUE OSCAR NELSON TRACT .56 AC	461.67 808.30 1123.70	0000015817 0000015819 0000015820 0000015821	GUEST KERRY R ET AL GUNN BOBBIE J GUY B HOLDINGS LLC	LOT 4-30975 SF RSVY MONTVUE DRIVE FROM SCOTT LOT 3-23743 SF RSVY MONTVUE DR LWSBG UNIT 121 0.04 AC BLCKBRD VILG FROM BLACKBIRD VILL LLC CHURCH ST., 3963 SQ FT & 15' ALLEY FROM PMM PROP INC 60X132 FT. (B) WASHINGTON STREET FROM PMM PROP INC WASHINGTON ST., U. S. 60	866.33 716.62 2109.58 714.82
0000013767 0000013909 0000013910 0000013911 0000013912	MCKINNEY MARGARET J & NELSON OSCAR III NELSON OSCAR III NELSON OSCAR III	GBR RIVER NEAR CALDWELL 7.76 AC (FEE) FROM MCKINNEY WV S.L.S. RTE 33 ACREAGE 158.00 MIDLAND TRAIL HWY (FARM) ACREAGE 158.00 MIDLAND TRAIL HWY (RENTAL HSE) ACREAGE 27.775 RESIDUE OSCAR NELSON TRACT	461.67 808.30 1123.70 173.01	0000015817 0000015819 0000015820 0000015821 0000015863	GUEST KERRY R ET AL GUNN BOBBIE J GUY B HOLDINGS LLC GUY B HOLDINGS LLC	LOT 4-30975 SF RSVY MONTVUE DRIVE FROM SCOTT LOT 3-23743 SF RSVY MONTVUE DR LWSBG UNIT 121 0.04 AC BLCKBRD VILG FROM BLACKBIRD VILL LLC CHURCH ST., 3963 SQ FT & 15' ALLEY FROM PMM PROP INC 60X132 FT. (B) WASHINGTON STREET FROM PMM PROP INC	866.33 716.62 2109.58 714.82 6975.05
0000013767 0000013909 0000013910 0000013911 0000013912 0000013913	MCKINNEY MARGARET J & NELSON OSCAR III	GBR RIVER NEAR CALDWELL 7.76 AC (FEE) FROM MCKINNEY WV S.L.S. RTE 33 ACREAGE 158.00 MIDLAND TRAIL HWY (FARM) ACREAGE 158.00 MIDLAND TRAIL HWY (RENTAL HSE) ACREAGE 27.775 RESIDUE OSCAR NELSON TRACT .56 AC HABERMAN (R/W) ACREAGE 1.50 (D) MUDDY CREEK MTN NELSON	461.67 808.30 1123.70 173.01 71.28 71.92	0000015817 0000015819 0000015820 0000015821 0000015863 0000015864	GUEST KERRY R ET AL GUNN BOBBIE J GUY B HOLDINGS LLC GUY B HOLDINGS LLC HAMILTON ROBERT A HAMILTON ROBERT A	LOT 4-30975 SF RSVY MONTVUE DRIVE FROM SCOTT LOT 3-23743 SF RSVY MONTVUE DR LWSBG UNIT 121 0.04 AC BLCKBRD VILG FROM BLACKBIRD VILL LLC CHURCH ST., 3963 SQ FT & 15' ALLEY FROM PMM PROP INC 60X132 FT. (B) WASHINGTON STREET FROM PMM PROP INC WASHINGTON ST., U. S. 60 56.7X150.7 FROM ROBERT'S WASHINGTON ST., 30.5X56.7 U.S. 60 FROM ROBERT'S	866.33 716.62 2109.58 714.82 6975.05 3889.86 280.61
0000013767 0000013909 0000013910 0000013911 0000013912 0000013913	MCKINNEY MARGARET J & NELSON OSCAR III	GBR RIVER NEAR CALDWELL 7.76 AC (FEE) FROM MCKINNEY WV S.L.S. RTE 33 ACREAGE 158.00 MIDLAND TRAIL HWY (FARM) ACREAGE 158.00 MIDLAND TRAIL HWY (RENTAL HSE) ACREAGE 27.775 RESIDUE OSCAR NELSON TRACT .56 AC HABERMAN (R/W) ACREAGE 1.50 (D) MUDDY CREEK MTN NELSON 10.00 AC (RSVY) MUDDY CREEK MT DAWKINS	461.67 808.30 1123.70 173.01 71.28 71.92 294.94	0000015817 0000015819 0000015820 0000015821 0000015863 0000015864 0000015865	GUEST KERRY R ET AL GUNN BOBBIE J GUY B HOLDINGS LLC GUY B HOLDINGS LLC HAMILTON ROBERT A HAMILTON ROBERT A HAMILTON ROBERT A	LOT 4-30975 SF RSVY MONTVUE DRIVE FROM SCOTT LOT 3-23743 SF RSVY MONTVUE DR LWSBG UNIT 121 0.04 AC BLCKBRD VILG FROM BLACKBIRD VILL LLC CHURCH ST., 3963 SQ FT & 15' ALLEY FROM PMM PROP INC 60X132 FT. (B) WASHINGTON STREET FROM PMM PROP INC WASHINGTON ST., U. S. 60 56.7X150.7 FROM ROBERT'S WASHINGTON ST., 30.5X56.7 U.S. 60 FROM ROBERT'S 151 SQ FT OR 10X181.2 FROM ROBERT'S ANTIQUES LIM	866.33 716.62 2109.58 714.82 6975.05 3889.86 280.61 97.93
0000013767 0000013909 0000013910 0000013911 0000013912 0000013913	MCKINNEY MARGARET J & NELSON OSCAR III	GBR RIVER NEAR CALDWELL 7.76 AC (FEE) FROM MCKINNEY WV S.L.S. RTE 33 ACREAGE 158.00 MIDLAND TRAIL HWY (FARM) ACREAGE 158.00 MIDLAND TRAIL HWY (RENTAL HSE) ACREAGE 27.775 RESIDUE OSCAR NELSON TRACT .56 AC HABERMAN (R/W) ACREAGE 1.50 (D) MUDDY CREEK MTN NELSON 10.00 AC (RSVY)	461.67 808.30 1123.70 173.01 71.28 71.92	0000015817 0000015819 0000015820 0000015821 0000015863 0000015864 0000015865	GUEST KERRY R ET AL GUNN BOBBIE J GUY B HOLDINGS LLC GUY B HOLDINGS LLC HAMILTON ROBERT A HAMILTON ROBERT A	LOT 4-30975 SF RSVY MONTVUE DRIVE FROM SCOTT LOT 3-23743 SF RSVY MONTVUE DR LWSBG UNIT 121 0.04 AC BLCKBRD VILG FROM BLACKBIRD VILL LLC CHURCH ST., 3963 SQ FT & 15' ALLEY FROM PMM PROP INC 60X132 FT. (B) WASHINGTON STREET FROM PMM PROP INC WASHINGTON ST., U. S. 60 56.7X150.7 FROM ROBERT'S WASHINGTON ST., 30.5X56.7 U.S. 60 FROM ROBERT'S 151 SQ FT OR 10X181.2	866.33 716.62 2109.58 714.82 6975.05 3889.86 280.61
0000013767 0000013909 0000013910 0000013911 0000013912 0000013913 0000013914 0000013915	MCKINNEY MARGARET J & NELSON OSCAR III	GBR RIVER NEAR CALDWELL 7.76 AC (FEE) FROM MCKINNEY WV S.L.S. RTE 33 ACREAGE 158.00 MIDLAND TRAIL HWY (FARM) ACREAGE 158.00 MIDLAND TRAIL HWY (RENTAL HSE) ACREAGE 27.775 RESIDUE OSCAR NELSON TRACT .56 AC HABERMAN (R/W) ACREAGE 1.50 (D) MUDDY CREEK MTN NELSON 10.00 AC (RSVY) MUDDY CREEK MT DAWKINS 10.00 AC (RSVY) MUDDY CREEK MT DAWKINS 55.14 AC RESIDUE FROM NELSON	461.67 808.30 1123.70 173.01 71.28 71.92 294.94	0000015817 0000015819 0000015820 0000015821 0000015863 0000015864 0000015865 0000015943	GUEST KERRY R ET AL GUNN BOBBIE J GUY B HOLDINGS LLC GUY B HOLDINGS LLC HAMILTON ROBERT A HAMILTON ROBERT A HAMILTON ROBERT A	LOT 4-30975 SF RSVY MONTVUE DRIVE FROM SCOTT LOT 3-23743 SF RSVY MONTVUE DR LWSBG UNIT 121 0.04 AC BLCKBRD VILG FROM BLACKBIRD VILL LLC CHURCH ST., 3963 SQ FT & 15' ALLEY FROM PMM PROP INC 60X132 FT. (B) WASHINGTON STREET FROM PMM PROP INC WASHINGTON ST., U. S. 60 56.7X150.7 FROM ROBERT'S WASHINGTON ST., 30.5X56.7 U.S. 60 FROM ROBERT'S 151 SQ FT OR 10X181.2 FROM ROBERT'S ANTIQUES LIM ACREAGE .46 (D) LOT 128 ROLLING HILLS 0.165 AC WASHINGTON ST.	866.33 716.62 2109.58 714.82 6975.05 3889.86 280.61 97.93
0000013767 0000013909 0000013910 0000013911 0000013912 0000013913 0000013914 0000013915 0000013916	MCKINNEY MARGARET J & NELSON OSCAR III & NELSON OSCAR III &	GBR RIVER NEAR CALDWELL 7.76 AC (FEE) FROM MCKINNEY WV S.L.S. RTE 33 ACREAGE 158.00 MIDLAND TRAIL HWY (FARM) ACREAGE 158.00 MIDLAND TRAIL HWY (RENTAL HSE) ACREAGE 27.775 RESIDUE OSCAR NELSON TRACT .56 AC HABERMAN (R/W) ACREAGE 1.50 (D) MUDDY CREEK MTN NELSON 10.00 AC (RSVY) MUDDY CREEK MT DAWKINS 10.00 AC (RSVY) MUDDY CREEK MT DAWKINS	461.67 808.30 1123.70 173.01 71.28 71.92 294.94 587.80	0000015817 0000015819 0000015820 0000015821 0000015863 0000015864 0000015865 0000015943	GUEST KERRY R ET AL GUNN BOBBIE J GUY B HOLDINGS LLC GUY B HOLDINGS LLC HAMILTON ROBERT A HAMILTON ROBERT A HAMILTON ROBERT A HINKLE DELTA M	LOT 4-30975 SF RSVY MONTVUE DRIVE FROM SCOTT LOT 3-23743 SF RSVY MONTVUE DR LWSBG UNIT 121 0.04 AC BLCKBRD VILG FROM BLACKBIRD VILL LLC CHURCH ST., 3963 SQ FT & 15' ALLEY FROM PMM PROP INC 60X132 FT. (B) WASHINGTON STREET FROM PMM PROP INC WASHINGTON ST., U. S. 60 56.7X150.7 FROM ROBERT'S WASHINGTON ST., 30.5X56.7 U.S. 60 FROM ROBERT'S 151 SQ FT OR 10X181.2 FROM ROBERT'S ANTIQUES LIM ACREAGE .46 (D) LOT 128 ROLLING HILLS	866.33 716.62 2109.58 714.82 6975.05 3889.86 280.61 97.93 1800.44
0000013767 0000013909 0000013910 0000013911 0000013912 0000013913 0000013915 0000013916 0000013996	MCKINNEY MARGARET J & NELSON OSCAR III & NELSON OSCAR III & NELSON OSCAR III ET UX PERKINS JILL C	GBR RIVER NEAR CALDWELL 7.76 AC (FEE) FROM MCKINNEY WV S.L.S. RTE 33 ACREAGE 158.00 MIDLAND TRAIL HWY (FARM) ACREAGE 158.00 MIDLAND TRAIL HWY (RENTAL HSE) ACREAGE 27.775 RESIDUE OSCAR NELSON TRACT .56 AC HABERMAN (R/W) ACREAGE 1.50 (D) MUDDY CREEK MTN NELSON 10.00 AC (RSVY) MUDDY CREEK MT DAWKINS 10.00 AC (RSVY) MUDDY CREEK MT DAWKINS 55.14 AC RESIDUE FROM NELSON W SIDE OF BUNGERS MILL RD ACREAGE 2.00 (D) PERKINS LOT 7 SEC. 3 R.T 38/2	461.67 808.30 1123.70 173.01 71.28 71.92 294.94 587.80 2995.41 446.24	0000015817 0000015819 0000015820 0000015821 0000015863 0000015864 0000015865 0000015943 0000015956	GUEST KERRY R ET AL GUNN BOBBIE J GUY B HOLDINGS LLC GUY B HOLDINGS LLC HAMILTON ROBERT A HAMILTON ROBERT A HAMILTON ROBERT A HINKLE DELTA M HIRT JOHN M HIRT JOHN M	LOT 4-30975 SF RSVY MONTVUE DRIVE FROM SCOTT LOT 3-23743 SF RSVY MONTVUE DR LWSBG UNIT 121 0.04 AC BLCKBRD VILG FROM BLACKBIRD VILL LLC CHURCH ST., 3963 SQ FT & 15' ALLEY FROM PMM PROP INC 60X132 FT. (B) WASHINGTON STREET FROM PMM PROP INC WASHINGTON ST., U. S. 60 56.7X150.7 FROM ROBERT'S WASHINGTON ST., 30.5X56.7 U.S. 60 FROM ROBERT'S 151 SQ FT OR 10X181.2 FROM ROBERT'S ANTIQUES LIM ACREAGE .46 (D) LOT 128 ROLLING HILLS 0.165 AC WASHINGTON ST. 29X155X63X81X36X75 9,243 SQ FT NEW PCL C FOSTER ST FROM GEHRKEN	866.33 716.62 2109.58 714.82 6975.05 3889.86 280.61 97.93 1800.44 2931.94 269.79
0000013767 0000013909 0000013910 0000013911 0000013913 0000013914 0000013916 0000013996 0000014079	MCKINNEY MARGARET J & NELSON OSCAR III & NELSON OSCAR III & NELSON OSCAR III ET UX PERKINS JILL C QUICK WANDA M	GBR RIVER NEAR CALDWELL 7.76 AC (FEE) FROM MCKINNEY WV S.L.S. RTE 33 ACREAGE 158.00 MIDLAND TRAIL HWY (FARM) ACREAGE 158.00 MIDLAND TRAIL HWY (RENTAL HSE) ACREAGE 27.775 RESIDUE OSCAR NELSON TRACT .56 AC HABERMAN (R/W) ACREAGE 1.50 (D) MUDDY CREEK MTN NELSON 10.00 AC (RSVY) MUDDY CREEK MT DAWKINS 10.00 AC (RSVY) MUDDY CREEK MT DAWKINS 55.14 AC RESIDUE FROM NELSON W SIDE OF BUNGERS MILL RD ACREAGE 2.00 (D) PERKINS LOT 7 SEC. 3 R.T 38/2 ACREAGE .41 (D) EAST SIDE	461.67 808.30 1123.70 173.01 71.28 71.92 294.94 587.80 2995.41 446.24 340.60	0000015817 0000015819 0000015820 0000015821 0000015863 0000015865 0000015943 0000015956 0000015958	GUEST KERRY R ET AL GUNN BOBBIE J GUY B HOLDINGS LLC GUY B HOLDINGS LLC HAMILTON ROBERT A HAMILTON ROBERT A HAMILTON ROBERT A HINKLE DELTA M HIRT JOHN M HIRT JOHN M HODGE JAMES E & DEBRA L	LOT 4-30975 SF RSVY MONTVUE DRIVE FROM SCOTT LOT 3-23743 SF RSVY MONTVUE DR LWSBG UNIT 121 0.04 AC BLCKBRD VILG FROM BLACKBIRD VILL LLC CHURCH ST., 3963 SQ FT & 15' ALLEY FROM PMM PROP INC 60X132 FT. (B) WASHINGTON STREET FROM PMM PROP INC WASHINGTON ST., U. S. 60 56.7X150.7 FROM ROBERT'S WASHINGTON ST., 30.5X56.7 U.S. 60 FROM ROBERT'S 151 SQ FT OR 10X181.2 FROM ROBERT'S ANTIQUES LIM ACREAGE .46 (D) LOT 128 ROLLING HILLS 0.165 AC WASHINGTON ST. 29X155X63X81X36X75 9,243 SQ FT NEW PCL C FOSTER ST FROM GEHRKEN LOT 74 110X300X110X300 ROLLING HILLS EST #3	866.33 716.62 2109.58 714.82 6975.05 3889.86 280.61 97.93 1800.44 2931.94 269.79 114.79
0000013767 0000013909 0000013910 0000013911 0000013913 0000013914 0000013916 0000013996 0000014079	MCKINNEY MARGARET J & NELSON OSCAR III & NELSON OSCAR III & NELSON OSCAR III ET UX PERKINS JILL C QUICK WANDA M	GBR RIVER NEAR CALDWELL 7.76 AC (FEE) FROM MCKINNEY WV S.L.S. RTE 33 ACREAGE 158.00 MIDLAND TRAIL HWY (FARM) ACREAGE 158.00 MIDLAND TRAIL HWY (RENTAL HSE) ACREAGE 27.775 RESIDUE OSCAR NELSON TRACT .56 AC HABERMAN (R/W) ACREAGE 1.50 (D) MUDDY CREEK MTN NELSON 10.00 AC (RSVY) MUDDY CREEK MT DAWKINS 10.00 AC (RSVY) MUDDY CREEK MT DAWKINS 55.14 AC RESIDUE FROM NELSON W SIDE OF BUNGERS MILL RD ACREAGE 2.00 (D) PERKINS LOT 7 SEC. 3 R.T 38/2 ACREAGE .41 (D) EAST SIDE 2.49 AC LESS OIL & GAS	461.67 808.30 1123.70 173.01 71.28 71.92 294.94 587.80 2995.41 446.24	0000015817 0000015819 0000015820 0000015821 0000015863 0000015865 0000015943 0000015956 0000015958	GUEST KERRY R ET AL GUNN BOBBIE J GUY B HOLDINGS LLC GUY B HOLDINGS LLC HAMILTON ROBERT A HAMILTON ROBERT A HAMILTON ROBERT A HINKLE DELTA M HIRT JOHN M HIRT JOHN M	LOT 4-30975 SF RSVY MONTVUE DRIVE FROM SCOTT LOT 3-23743 SF RSVY MONTVUE DR LWSBG UNIT 121 0.04 AC BLCKBRD VILG FROM BLACKBIRD VILL LLC CHURCH ST., 3963 SQ FT & 15' ALLEY FROM PMM PROP INC 60X132 FT. (B) WASHINGTON STREET FROM PMM PROP INC WASHINGTON ST., U. S. 60 56.7X150.7 FROM ROBERT'S WASHINGTON ST., 30.5X56.7 U.S. 60 FROM ROBERT'S 151 SQ FT OR 10X181.2 FROM ROBERT'S ANTIQUES LIM ACREAGE .46 (D) LOT 128 ROLLING HILLS 0.165 AC WASHINGTON ST. 29X155X63X81X36X75 9,243 SQ FT NEW PCL C FOSTER ST FROM GEHRKEN LOT 74 110X300X110X300 ROLLING HILLS EST #3 LOT 59 WALNUT HILLS ADD.	866.33 716.62 2109.58 714.82 6975.05 3889.86 280.61 97.93 1800.44 2931.94 269.79
0000013767 0000013909 0000013910 0000013911 0000013913 0000013914 0000013915 0000013916 0000013996 0000014079 0000014212	MCKINNEY MARGARET J & NELSON OSCAR III & NELSON OSCAR III & NELSON OSCAR III ET UX PERKINS JILL C QUICK WANDA M	GBR RIVER NEAR CALDWELL 7.76 AC (FEE) FROM MCKINNEY WV S.L.S. RTE 33 ACREAGE 158.00 MIDLAND TRAIL HWY (FARM) ACREAGE 158.00 MIDLAND TRAIL HWY (RENTAL HSE) ACREAGE 27.775 RESIDUE OSCAR NELSON TRACT .56 AC HABERMAN (R/W) ACREAGE 1.50 (D) MUDDY CREEK MTN NELSON 10.00 AC (RSVY) MUDDY CREEK MT DAWKINS 10.00 AC (RSVY) MUDDY CREEK MT DAWKINS 55.14 AC RESIDUE FROM NELSON W SIDE OF BUNGERS MILL RD ACREAGE 2.00 (D) PERKINS LOT 7 SEC. 3 R.T 38/2 ACREAGE .41 (D) EAST SIDE 2.49 AC LESS OIL & GAS 435.20X249.73X351.60X182.65X 3.60 AC (FEE) ROAD	461.67 808.30 1123.70 173.01 71.28 71.92 294.94 587.80 2995.41 446.24 340.60	0000015817 0000015819 0000015820 0000015821 0000015863 0000015865 0000015943 0000015956 0000015958 0000015975 0000016068	GUEST KERRY R ET AL GUNN BOBBIE J GUY B HOLDINGS LLC GUY B HOLDINGS LLC HAMILTON ROBERT A HAMILTON ROBERT A HAMILTON ROBERT A HINKLE DELTA M HIRT JOHN M HIRT JOHN M HODGE JAMES E & DEBRA L	LOT 4-30975 SF RSVY MONTVUE DRIVE FROM SCOTT LOT 3-23743 SF RSVY MONTVUE DR LWSBG UNIT 121 0.04 AC BLCKBRD VILG FROM BLACKBIRD VILL LLC CHURCH ST., 3963 SQ FT & 15' ALLEY FROM PMM PROP INC 60X132 FT. (B) WASHINGTON STREET FROM PMM PROP INC WASHINGTON ST., U. S. 60 56.7X150.7 FROM ROBERT'S WASHINGTON ST., 30.5X56.7 U.S. 60 FROM ROBERT'S 151 SQ FT OR 10X181.2 FROM ROBERT'S ANTIQUES LIM ACREAGE .46 (D) LOT 128 ROLLING HILLS 0.165 AC WASHINGTON ST. 29X155X63X81X36X75 9.243 SQ FT NEW PCL C FOSTER ST FROM GEHRKEN LOT 74 110X300X110X300 ROLLING HILLS EST #3 LOT 59 WALNUT HILLS ADD. 50X250 ASHLANE JOHNSON LOT 58 WALNUT HILLS ADD.	866.33 716.62 2109.58 714.82 6975.05 3889.86 280.61 97.93 1800.44 2931.94 269.79 114.79
0000013767 0000013909 0000013910 0000013911 0000013913 0000013914 0000013915 0000013916 0000013996 0000014079 0000014212 0000014214	MCKINNEY MARGARET J & NELSON OSCAR III & NELSON OSCAR III & NELSON OSCAR III ET UX PERKINS JILL C QUICK WANDA M RIDGEVIEW INVESTMENT	GBR RIVER NEAR CALDWELL 7.76 AC (FEE) FROM MCKINNEY WV S.L.S. RTE 33 ACREAGE 158.00 MIDLAND TRAIL HWY (FARM) ACREAGE 158.00 MIDLAND TRAIL HWY (RENTAL HSE) ACREAGE 27.775 RESIDUE OSCAR NELSON TRACT .56 AC HABERMAN (R/W) ACREAGE 1.50 (D) MUDDY CREEK MTN NELSON 10.00 AC (RSVY) MUDDY CREEK MT DAWKINS 10.00 AC (RSVY) MUDDY CREEK MT DAWKINS 55.14 AC RESIDUE FROM NELSON W SIDE OF BUNGERS MILL RD ACREAGE 2.00 (D) PERKINS LOT 7 SEC. 3 R.T 38/2 ACREAGE .41 (D) EAST SIDE 2.49 AC LESS OIL & GAS 435.20X249.73X351.60X182.65X	461.67 808.30 1123.70 173.01 71.28 71.92 294.94 587.80 2995.41 446.24 340.60 101.31	0000015817 0000015819 0000015820 0000015821 0000015863 0000015864 0000015943 0000015956 0000015958 0000015975 0000016068 0000016069	GUEST KERRY R ET AL GUNN BOBBIE J GUY B HOLDINGS LLC GUY B HOLDINGS LLC HAMILTON ROBERT A HAMILTON ROBERT A HAMILTON ROBERT A HINKLE DELTA M HIRT JOHN M HIRT JOHN M HODGE JAMES E & DEBRA L JOHNSON JERLEAN JOHNSON JERLEAN	LOT 4-30975 SF RSVY MONTVUE DRIVE FROM SCOTT LOT 3-23743 SF RSVY MONTVUE DR LWSBG UNIT 121 0.04 AC BLCKBRD VILG FROM BLACKBIRD VILL LLC CHURCH ST., 3963 SQ FT & 15' ALLEY FROM PMM PROP INC 60X132 FT. (B) WASHINGTON STREET FROM PMM PROP INC WASHINGTON ST., U. S. 60 56.7X150.7 FROM ROBERT'S WASHINGTON ST., 30.5X56.7 U.S. 60 FROM ROBERT'S 151 SQ FT OR 10X181.2 FROM ROBERT'S ANTIQUES LIM ACREAGE .46 (D) LOT 128 ROLLING HILLS 0.165 AC WASHINGTON ST. 29X155X63X81X36X75 9,243 SQ FT NEW PCL C FOSTER ST FROM GEHRKEN LOT 74 110X300X110X300 ROLLING HILLS EST #3 LOT 59 WALNUT HILLS ADD. 50X250 ASHLANE JOHNSON	866.33 716.62 2109.58 714.82 6975.05 3889.86 280.61 97.93 1800.44 2931.94 269.79 114.79 460.48
0000013767 0000013909 0000013910 0000013911 0000013913 0000013914 0000013916 0000013916 0000014212 0000014214 0000014215	MCKINNEY MARGARET J & NELSON OSCAR III & NELSON OSCAR III & NELSON OSCAR III ET UX PERKINS JILL C QUICK WANDA M RIDGEVIEW INVESTMENT RIDGEVIEW INVESTMENT	GBR RIVER NEAR CALDWELL 7.76 AC (FEE) FROM MCKINNEY WV S.L.S. RTE 33 ACREAGE 158.00 MIDLAND TRAIL HWY (FARM) ACREAGE 158.00 MIDLAND TRAIL HWY (RENTAL HSE) ACREAGE 27.775 RESIDUE OSCAR NELSON TRACT .56 AC HABERMAN (R/W) ACREAGE 1.50 (D) MUDDY CREEK MTN NELSON 10.00 AC (RSVY) MUDDY CREEK MT DAWKINS 10.00 AC (RSVY) MUDDY CREEK MT DAWKINS 55.14 AC RESIDUE FROM NELSON W SIDE OF BUNGERS MILL RD ACREAGE 2.00 (D) PERKINS LOT 7 SEC. 3 R.T 38/2 ACREAGE .41 (D) EAST SIDE 2.49 AC LESS OIL & GAS 435.20X249.73X351.60X182.65X 3.60 AC (FEE) ROAD STONEHENGE PARKWAY 59.87 AC RESIDUE LIMESTONE WOODS LIMITED	461.67 808.30 1123.70 173.01 71.28 71.92 294.94 587.80 2995.41 446.24 340.60 101.31 184.76 738.80	0000015817 0000015819 0000015820 0000015821 0000015863 0000015864 0000015865 0000015956 0000015958 0000015958 0000015975 0000016068 0000016069 0000016070	GUEST KERRY R ET AL GUNN BOBBIE J GUY B HOLDINGS LLC GUY B HOLDINGS LLC HAMILTON ROBERT A HAMILTON ROBERT A HAMILTON ROBERT A HINKLE DELTA M HIRT JOHN M HIRT JOHN M HODGE JAMES E & DEBRA L JOHNSON JERLEAN JOHNSON JERLEAN	LOT 4-30975 SF RSVY MONTVUE DRIVE FROM SCOTT LOT 3-23743 SF RSVY MONTVUE DR LWSBG UNIT 121 0.04 AC BLCKBRD VILG FROM BLACKBIRD VILL LLC CHURCH ST., 3963 SQ FT & 15' ALLEY FROM PMM PROP INC 60X132 FT. (B) WASHINGTON STREET FROM PMM PROP INC WASHINGTON ST., U. S. 60 56.7X150.7 FROM ROBERT'S WASHINGTON ST., 30.5X56.7 U.S. 60 FROM ROBERT'S 151 SQ FT OR 10X181.2 FROM ROBERT'S ANTIQUES LIM ACREAGE .46 (D) LOT 128 ROLLING HILLS 0.165 AC WASHINGTON ST. 29X155X63X81X36X75 9.243 SQ FT NEW PCL C FOSTER ST FROM GEHRKEN LOT 74 110X300X110X300 ROLLING HILLS EST #3 LOT 59 WALNUT HILLS ADD. 50X250 ASHLANE JOHNSON LOT 60 WALNUT HILLS ADD. 50X250 ASHLANE JOHNSON LOT 60 WALNUT HILLS ADD. 250X50 ASHLANE JOHNSON	866.33 716.62 2109.58 714.82 6975.05 3889.86 280.61 97.93 1800.44 2931.94 269.79 114.79 460.48 308.23 284.94
0000013767 0000013909 0000013910 0000013911 0000013913 0000013914 0000013916 0000013996 0000014079 0000014212 0000014214 0000014215 0000014216	MCKINNEY MARGARET J & NELSON OSCAR III & NELSON OSCAR III & NELSON OSCAR III ET UX PERKINS JILL C QUICK WANDA M RIDGEVIEW INVESTMENT RIDGEVIEW INVESTMENT RIDGEVIEW INVESTMENT	GBR RIVER NEAR CALDWELL 7.76 AC (FEE) FROM MCKINNEY WV S.L.S. RTE 33 ACREAGE 158.00 MIDLAND TRAIL HWY (FARM) ACREAGE 158.00 MIDLAND TRAIL HWY (RENTAL HSE) ACREAGE 27.775 RESIDUE OSCAR NELSON TRACT .56 AC HABERMAN (R/W) ACREAGE 1.50 (D) MUDDY CREEK MTN NELSON 10.00 AC (RSVY) MUDDY CREEK MT DAWKINS 10.00 AC (RSVY) MUDDY CREEK MT DAWKINS 55.14 AC RESIDUE FROM NELSON W SIDE OF BUNGERS MILL RD ACREAGE 2.00 (D) PERKINS LOT 7 SEC. 3 R.T 38/2 ACREAGE .41 (D) EAST SIDE 2.49 AC LESS OIL & GAS 435.20X249.73X351.60X182.65X 3.60 AC (FEE) ROAD STONEHENGE PARKWAY 59.87 AC RESIDUE LIMESTONE WOODS LIMITED 2.28 AC (FEE) NEW TRACT 2 STONEHENGE SUBDIVISION	461.67 808.30 1123.70 173.01 71.28 71.92 294.94 587.80 2995.41 446.24 340.60 101.31 184.76 738.80 272.14	0000015817 0000015819 0000015820 0000015821 0000015863 0000015865 0000015943 0000015956 0000015975 0000016069 0000016070 0000016096	GUEST KERRY R ET AL GUNN BOBBIE J GUY B HOLDINGS LLC GUY B HOLDINGS LLC HAMILTON ROBERT A HAMILTON ROBERT A HAMILTON ROBERT A HINKLE DELTA M HIRT JOHN M HODGE JAMES E & DEBRA L JOHNSON JERLEAN JOHNSON JERLEAN JOHNSON JERLEAN W JONES HELEN	LOT 4-30975 SF RSVY MONTVUE DRIVE FROM SCOTT LOT 3-23743 SF RSVY MONTVUE DR LWSBG UNIT 121 0.04 AC BLCKBRD VILG FROM BLACKBIRD VILL LLC CHURCH ST., 3963 SQ FT & 15' ALLEY FROM PMM PROP INC 60X132 FT. (B) WASHINGTON STREET FROM PMM PROP INC WASHINGTON ST., U. S. 60 56.7X150.7 FROM ROBERT'S WASHINGTON ST., 30.5X56.7 U.S. 60 FROM ROBERT'S 151 SQ FT OR 10X181.2 FROM ROBERT'S ANTIQUES LIM ACREAGE .46 (D) LOT 128 ROLLING HILLS 0.165 AC WASHINGTON ST. 29X155X63X81X36X75 9,243 SQ FT NEW PCL C FOSTER ST FROM GEHRKEN LOT 74 110X300X110X300 ROLLING HILLS EST #3 LOT 59 WALNUT HILLS ADD. 50X250 ASHLANE JOHNSON LOT 58 WALNUT HILLS ADD. 50X250 ASHLANE JOHNSON LOT 60 WALNUT HILLS ADD. 250X50 ASHLANE JOHNSON 0.38 AC (CONS 2 TRACTS) GARDNER ST LEWISBURG	866.33 716.62 2109.58 714.82 6975.05 3889.86 280.61 97.93 1800.44 2931.94 269.79 114.79 460.48 308.23 284.94 449.58
0000013767 0000013909 0000013910 0000013911 0000013913 0000013914 0000013916 0000013996 0000014079 0000014212 0000014214 0000014215 0000014216	MCKINNEY MARGARET J & NELSON OSCAR III & NELSON OSCAR III & NELSON OSCAR III ET UX PERKINS JILL C QUICK WANDA M RIDGEVIEW INVESTMENT RIDGEVIEW INVESTMENT	GBR RIVER NEAR CALDWELL 7.76 AC (FEE) FROM MCKINNEY WV S.L.S. RTE 33 ACREAGE 158.00 MIDLAND TRAIL HWY (FARM) ACREAGE 158.00 MIDLAND TRAIL HWY (RENTAL HSE) ACREAGE 27.775 RESIDUE OSCAR NELSON TRACT .56 AC HABERMAN (R/W) ACREAGE 1.50 (D) MUDDY CREEK MTN NELSON 10.00 AC (RSVY) MUDDY CREEK MT DAWKINS 10.00 AC (RSVY) MUDDY CREEK MT DAWKINS 55.14 AC RESIDUE FROM NELSON W SIDE OF BUNGERS MILL RD ACREAGE 2.00 (D) PERKINS LOT 7 SEC. 3 R.T 38/2 ACREAGE .41 (D) EAST SIDE 2.49 AC LESS OIL & GAS 435.20X249.73X351.60X182.65X 3.60 AC (FEE) ROAD STONEHENGE PARKWAY 59.87 AC RESIDUE LIMESTONE WOODS LIMITED 2.28 AC (FEE) NEW TRACT 2 STONEHENGE SUBDIVISION 7.60 AC (FEE) NEW TRACT 4	461.67 808.30 1123.70 173.01 71.28 71.92 294.94 587.80 2995.41 446.24 340.60 101.31 184.76 738.80	0000015817 0000015819 0000015820 0000015821 0000015863 0000015865 0000015943 0000015956 0000015975 0000016069 0000016070 0000016096	GUEST KERRY R ET AL GUNN BOBBIE J GUY B HOLDINGS LLC GUY B HOLDINGS LLC HAMILTON ROBERT A HAMILTON ROBERT A HAMILTON ROBERT A HINKLE DELTA M HIRT JOHN M HIRT JOHN M HODGE JAMES E & DEBRA L JOHNSON JERLEAN JOHNSON JERLEAN	LOT 4-30975 SF RSVY MONTVUE DRIVE FROM SCOTT LOT 3-23743 SF RSVY MONTVUE DR LWSBG UNIT 121 0.04 AC BLCKBRD VILG FROM BLACKBIRD VILL LLC CHURCH ST., 3963 SQ FT & 15' ALLEY FROM PMM PROP INC 60X132 FT. (B) WASHINGTON STREET FROM PMM PROP INC WASHINGTON ST., U. S. 60 56.7X150.7 FROM ROBERT'S WASHINGTON ST., 30.5X56.7 U.S. 60 FROM ROBERT'S 151 SQ FT OR 10X181.2 FROM ROBERT'S ANTIQUES LIM ACREAGE .46 (D) LOT 128 ROLLING HILLS 0.165 AC WASHINGTON ST. 29X155X63X81X36X75 9,243 SQ FT NEW PCL C FOSTER ST FROM GEHRKEN LOT 74 110X300X110X300 ROLLING HILLS EST #3 LOT 59 WALNUT HILLS ADD. 50X250 ASHLANE JOHNSON LOT 60 WALNUT HILLS ADD. 250X50 ASHLANE JOHNSON UOT 60 WALNUT HILLS ADD. 250X50 ASHLANE JOHNSON U. 38 AC (CONS 2 TRACTS) GARDNER ST LEWISBURG GARDNER AVE	866.33 716.62 2109.58 714.82 6975.05 3889.86 280.61 97.93 1800.44 2931.94 269.79 114.79 460.48 308.23 284.94
0000013767 0000013909 0000013910 0000013911 0000013913 0000013914 0000013915 0000013916 0000013996 0000014079 0000014212 0000014214 0000014215 0000014217	MCKINNEY MARGARET J & NELSON OSCAR III & NELSON OSCAR III & NELSON OSCAR III & NELSON OSCAR III ET UX PERKINS JILL C QUICK WANDA M RIDGEVIEW INVESTMENT	GBR RIVER NEAR CALDWELL 7.76 AC (FEE) FROM MCKINNEY WV S.L.S. RTE 33 ACREAGE 158.00 MIDLAND TRAIL HWY (FARM) ACREAGE 158.00 MIDLAND TRAIL HWY (RENTAL HSE) ACREAGE 27.775 RESIDUE OSCAR NELSON TRACT .56 AC HABERMAN (R/W) ACREAGE 1.50 (D) MUDDY CREEK MTN NELSON 10.00 AC (RSVY) MUDDY CREEK MT DAWKINS 10.00 AC (RSVY) MUDDY CREEK MT DAWKINS 55.14 AC RESIDUE FROM NELSON W SIDE OF BUNGERS MILL RD ACREAGE 2.00 (D) PERKINS LOT 7 SEC. 3 R.T 38/2 ACREAGE .41 (D) EAST SIDE 2.49 AC LESS OIL & GAS 435.20X249.73X351.60X182.65X 3.60 AC (FEE) ROAD STONEHENGE PARKWAY 59.87 AC RESIDUE LIMESTONE WOODS LIMITED 2.28 AC (FEE) NEW TRACT 2 STONEHENGE SUBDIVISION 7.60 AC (FEE) NEW TRACT 4 STONEHENGE SUBDIVISION ACREAGE 3.62 RESIDUE	461.67 808.30 1123.70 173.01 71.28 71.92 294.94 587.80 2995.41 446.24 340.60 101.31 184.76 738.80 272.14	0000015817 0000015819 0000015820 0000015821 0000015863 0000015865 0000015943 0000015956 0000015975 0000016068 0000016069 0000016070 0000016096	GUEST KERRY R ET AL GUNN BOBBIE J GUY B HOLDINGS LLC GUY B HOLDINGS LLC HAMILTON ROBERT A HAMILTON ROBERT A HAMILTON ROBERT A HINKLE DELTA M HIRT JOHN M HODGE JAMES E & DEBRA L JOHNSON JERLEAN JOHNSON JERLEAN JOHNSON JERLEAN W JONES HELEN	LOT 4-30975 SF RSVY MONTVUE DRIVE FROM SCOTT LOT 3-23743 SF RSVY MONTVUE DR LWSBG UNIT 121 0.04 AC BLCKBRD VILG FROM BLACKBIRD VILL LLC CHURCH ST., 3963 SQ FT & 15' ALLEY FROM PMM PROP INC 60X132 FT. (B) WASHINGTON STREET FROM PMM PROP INC WASHINGTON ST., U. S. 60 56.7X150.7 FROM ROBERT'S WASHINGTON ST., 30.5X56.7 U.S. 60 FROM ROBERT'S 151 SQ FT OR 10X181.2 FROM ROBERT'S ANTIQUES LIM ACREAGE .46 (D) LOT 128 ROLLING HILLS 0.165 AC WASHINGTON ST. 29X155X63X81X36X75 9,243 SQ FT NEW PCL C FOSTER ST FROM GEHRKEN LOT 74 110X300X110X300 ROLLING HILLS EST #3 LOT 59 WALNUT HILLS ADD. 50X250 ASHLANE JOHNSON LOT 58 WALNUT HILLS ADD. 50X250 ASHLANE JOHNSON LOT 60 WALNUT HILLS ADD. 250X50 ASHLANE JOHNSON LOT 60 WALNUT HILLS ADD. 250X50 ASHLANE JOHNSON 0.38 AC (CONS 2 TRACTS) GARDNER ST LEWISBURG GARDNER AVE 93X152 JONES LOT OR .43 A. (B)	866.33 716.62 2109.58 714.82 6975.05 3889.86 280.61 97.93 1800.44 2931.94 269.79 114.79 460.48 308.23 284.94 449.58
0000013767 0000013909 0000013910 0000013911 0000013913 0000013914 0000013915 0000013916 0000013996 0000014212 0000014214 0000014215 0000014217 0000014241	MCKINNEY MARGARET J & NELSON OSCAR III & NELSON OSCAR III & NELSON OSCAR III & NELSON OSCAR III ET UX PERKINS JILL C QUICK WANDA M RIDGEVIEW INVESTMENT RIDGEVIEW INVESTMENT RIDGEVIEW INVESTMENT RIDGEVIEW INVESTMENT RIDGEVIEW INVESTMENT	GBR RIVER NEAR CALDWELL 7.76 AC (FEE) FROM MCKINNEY WV S.L.S. RTE 33 ACREAGE 158.00 MIDLAND TRAIL HWY (FARM) ACREAGE 158.00 MIDLAND TRAIL HWY (RENTAL HSE) ACREAGE 27.775 RESIDUE OSCAR NELSON TRACT .56 AC HABERMAN (R/W) ACREAGE 1.50 (D) MUDDY CREEK MTN NELSON 10.00 AC (RSVY) MUDDY CREEK MT DAWKINS 10.00 AC (RSVY) MUDDY CREEK MT DAWKINS 55.14 AC RESIDUE FROM NELSON W SIDE OF BUNGERS MILL RD ACREAGE 2.00 (D) PERKINS LOT 7 SEC. 3 R.T 38/2 ACREAGE .41 (D) EAST SIDE 2.49 AC LESS OIL & GAS 435.20X249.73X351.60X182.65X 3.60 AC (FEE) ROAD STONEHENGE PARKWAY 59.87 AC RESIDUE LIMESTONE WOODS LIMITED 2.28 AC (FEE) NEW TRACT 2 STONEHENGE SUBDIVISION 7.60 AC (FEE) NEW TRACT 4 STONEHENGE SUBDIVISION	461.67 808.30 1123.70 173.01 71.28 71.92 294.94 587.80 2995.41 446.24 340.60 101.31 184.76 738.80 272.14 138.24	0000015817 0000015819 0000015820 0000015821 0000015863 0000015864 0000015943 0000015956 0000015958 0000015975 0000016068 0000016069 0000016070 0000016108 0000016115	GUEST KERRY R ET AL GUNN BOBBIE J GUY B HOLDINGS LLC GUY B HOLDINGS LLC HAMILTON ROBERT A HAMILTON ROBERT A HAMILTON ROBERT A HINKLE DELTA M HIRT JOHN M HIRT JOHN M HODGE JAMES E & DEBRA L JOHNSON JERLEAN JOHNSON JERLEAN JOHNSON JERLEAN W JONES HELEN JONES PAUL R ET ALS	LOT 4-30975 SF RSVY MONTVUE DRIVE FROM SCOTT LOT 3-23743 SF RSVY MONTVUE DR LWSBG UNIT 121 0.04 AC BLCKBRD VILG FROM BLACKBIRD VILL LLC CHURCH ST., 3963 SQ FT & 15' ALLEY FROM PMM PROP INC 60X132 FT. (B) WASHINGTON STREET FROM PMM PROP INC WASHINGTON ST., U. S. 60 56.7X150.7 FROM ROBERT'S WASHINGTON ST., 30.5X56.7 U.S. 60 FROM ROBERT'S 151 SQ FT OR 10X181.2 FROM ROBERT'S ANTIQUES LIM ACREAGE .46 (D) LOT 128 ROLLING HILLS 0.165 AC WASHINGTON ST. 29X155X63X81X36X75 9,243 SQ FT NEW PCL C FOSTER ST FROM GEHRKEN LOT 74 110X300X110X300 ROLLING HILLS EST #3 LOT 59 WALNUT HILLS ADD. 50X250 ASHLANE JOHNSON LOT 58 WALNUT HILLS ADD. 50X250 ASHLANE JOHNSON LOT 60 WALNUT HILLS ADD. 250X50 ASHLANE JOHNSON LOT 60 WALNUT HILLS ADD. 250X50 ASHLANE JOHNSON O.38 AC (CONS 2 TRACTS) GARDNER ST LEWISBURG GARDNER AVE 93X152 JONES	866.33 716.62 2109.58 714.82 6975.05 3889.86 280.61 97.93 1800.44 2931.94 269.79 114.79 460.48 308.23 284.94 449.58 295.71
0000013767 0000013909 0000013910 0000013911 0000013913 0000013914 0000013915 0000013916 0000013996 0000014079 0000014212 0000014214 0000014215 0000014217 0000014241 0000014252	MCKINNEY MARGARET J & NELSON OSCAR III & NELSON OSCAR III & NELSON OSCAR III ET UX PERKINS JILL C QUICK WANDA M RIDGEVIEW INVESTMENT ROOKSTOOL JANICE WHITT FORD RUDD JOY & ANDREW	GBR RIVER NEAR CALDWELL 7.76 AC (FEE) FROM MCKINNEY WV S.L.S. RTE 33 ACREAGE 158.00 MIDLAND TRAIL HWY (FARM) ACREAGE 158.00 MIDLAND TRAIL HWY (RENTAL HSE) ACREAGE 27.775 RESIDUE OSCAR NELSON TRACT .56 AC HABERMAN (R/W) ACREAGE 1.50 (D) MUDDY CREEK MTN NELSON 10.00 AC (RSVY) MUDDY CREEK MT DAWKINS 10.00 AC (RSVY) MUDDY CREEK MT DAWKINS 55.14 AC RESIDUE FROM NELSON W SIDE OF BUNGERS MILL RD ACREAGE 2.00 (D) PERKINS LOT 7 SEC. 3 R.T 38/2 ACREAGE .41 (D) EAST SIDE 2.49 AC LESS OIL & GAS 435.20X249.73X351.60X182.65X 3.60 AC (FEE) ROAD STONEHENGE PARKWAY 59.87 AC RESIDUE LIMESTONE WOODS LIMITED 2.28 AC (FEE) NEW TRACT 2 STONEHENGE SUBDIVISION 7.60 AC (FEE) NEW TRACT 4 STONEHENGE SUBDIVISION 7.60 AC (FEE) NEW TRACT 4 STONEHENGE SUBDIVISION ACREAGE 3.62 RESIDUE STONE HOUSE ROAD ACREAGE .14 (D) LOT 13 SEC A	461.67 808.30 1123.70 173.01 71.28 71.92 294.94 587.80 2995.41 446.24 340.60 101.31 184.76 738.80 272.14 138.24 173.26 192.59	0000015817 0000015819 0000015820 0000015821 0000015863 0000015865 0000015956 0000015958 0000015975 0000016069 0000016070 0000016096 0000016115 0000016138	GUEST KERRY R ET AL GUNN BOBBIE J GUY B HOLDINGS LLC GUY B HOLDINGS LLC HAMILTON ROBERT A HAMILTON ROBERT A HAMILTON ROBERT A HINKLE DELTA M HIRT JOHN M HIRT JOHN M HODGE JAMES E & DEBRA L JOHNSON JERLEAN JOHNSON JERLEAN JOHNSON JERLEAN JOHNSON JERLEAN W JONES HELEN JONES PAUL R ET ALS JOST JOAN M KEYS LISA G	LOT 4-30975 SF RSVY MONTVUE DRIVE FROM SCOTT LOT 3-23743 SF RSVY MONTVUE DR LWSBG UNIT 121 0.04 AC BLCKBRD VILG FROM BLACKBIRD VILL LLC CHURCH ST., 3963 SQ FT & 15' ALLEY FROM PMM PROP INC 60X132 FT. (B) WASHINGTON STREET FROM PMM PROP INC WASHINGTON ST., U. S. 60 56.7X150.7 FROM ROBERT'S WASHINGTON ST., 30.5X56.7 U.S. 60 FROM ROBERT'S 151 SQ FT OR 10X181.2 FROM ROBERT'S ANTIQUES LIM ACREAGE .46 (D) LOT 128 ROLLING HILLS 0.165 AC WASHINGTON ST. 29X155X63X81X36X75 9,243 SQ FT NEW PCL C FOSTER ST FROM GEHRKEN LOT 74 110X300X110X300 ROLLING HILLS EST #3 LOT 59 WALNUT HILLS ADD. 50X250 ASHLANE JOHNSON LOT 58 WALNUT HILLS ADD. 50X250 ASHLANE JOHNSON LOT 60 WALNUT HILLS ADD. 250X50 ASHLANE JOHNSON LOT 60 WALNUT HILLS ADD. 250X50 ASHLANE JOHNSON 0.38 AC (CONS 2 TRACTS) GARDNER ST LEWISBURG GARDNER ST LEWISBURG GARDNER ST LEWISBURG GARDNER AVE 93X152 JONES LOT OR .43 A. (B) COURT & CHURCH ST SURV CLAUSE 1/2 OF LOT 4 OR 40X60 FEAMSTER RD ADD HAHN ST	866.33 716.62 2109.58 714.82 6975.05 3889.86 280.61 97.93 1800.44 2931.94 269.79 114.79 460.48 308.23 284.94 449.58 295.71 1153.38 820.52
0000013767 0000013909 0000013910 0000013911 0000013913 0000013914 0000013915 0000013916 0000013996 0000014079 0000014212 0000014214 0000014215 0000014217 0000014241 0000014252	MCKINNEY MARGARET J & NELSON OSCAR III & NELSON OSCAR III & NELSON OSCAR III ET UX PERKINS JILL C QUICK WANDA M RIDGEVIEW INVESTMENT ROOKSTOOL JANICE WHITT FORD RUDD JOY & ANDREW SWEET GRASS PROPERTIES	GBR RIVER NEAR CALDWELL 7.76 AC (FEE) FROM MCKINNEY WV S.L.S. RTE 33 ACREAGE 158.00 MIDLAND TRAIL HWY (FARM) ACREAGE 158.00 MIDLAND TRAIL HWY (RENTAL HSE) ACREAGE 27.775 RESIDUE OSCAR NELSON TRACT .56 AC HABERMAN (R/W) ACREAGE 1.50 (D) MUDDY CREEK MTN NELSON 10.00 AC (RSVY) MUDDY CREEK MT DAWKINS 10.00 AC (RSVY) MUDDY CREEK MT DAWKINS 55.14 AC RESIDUE FROM NELSON W SIDE OF BUNGERS MILL RD ACREAGE 2.00 (D) PERKINS LOT 7 SEC. 3 R.T 38/2 ACREAGE .41 (D) EAST SIDE 2.49 AC LESS OIL & GAS 435.20X249.73X351.60X182.65X 3.60 AC (FEE) ROAD STONEHENGE PARKWAY 59.87 AC RESIDUE LIMESTONE WOODS LIMITED 2.28 AC (FEE) NEW TRACT 2 STONEHENGE SUBDIVISION 7.60 AC (FEE) NEW TRACT 4 STONEHENGE SUBDIVISION ACREAGE 3.62 RESIDUE STONE HOUSE ROAD ACREAGE 1.14 (D)	461.67 808.30 1123.70 173.01 71.28 71.92 294.94 587.80 2995.41 446.24 340.60 101.31 184.76 738.80 272.14 138.24 173.26	0000015817 0000015819 0000015820 0000015821 0000015863 0000015865 0000015956 0000015958 0000015975 0000016068 0000016069 0000016070 0000016108 0000016115 0000016138	GUEST KERRY R ET AL GUNN BOBBIE J GUY B HOLDINGS LLC GUY B HOLDINGS LLC HAMILTON ROBERT A HAMILTON ROBERT A HAMILTON ROBERT A HINKLE DELTA M HIRT JOHN M HIRT JOHN M HODGE JAMES E & DEBRA L JOHNSON JERLEAN JOHNSON JERLEAN JOHNSON JERLEAN JOHNSON JERLEAN W JONES HELEN JONES PAUL R ET ALS JOST JOAN M KEYS LISA G KLAHOLD KEITH D &	LOT 4-30975 SF RSVY MONTVUE DRIVE FROM SCOTT LOT 3-23743 SF RSVY MONTVUE DR LWSBG UNIT 121 0.04 AC BLCKBRD VILG FROM BLACKBIRD VILL LLC CHURCH ST., 3963 SQ FT & 15' ALLEY FROM PMM PROP INC 60X132 FT. (B) WASHINGTON STREET FROM PMM PROP INC WASHINGTON ST., U. S. 60 56.7X150.7 FROM ROBERT'S WASHINGTON ST., 30.5X56.7 U.S. 60 FROM ROBERT'S 151 SQ FT OR 10X181.2 FROM ROBERT'S ANTIQUES LIM ACREAGE .46 (D) LOT 128 ROLLING HILLS 0.165 AC WASHINGTON ST. 29X155X63X81X36X75 9.243 SQ FT NEW PCL C FOSTER ST FROM GEHRKEN LOT 74 110X300X110X300 ROLLING HILLS EST #3 LOT 59 WALNUT HILLS ADD. 50X250 ASHLANE JOHNSON LOT 58 WALNUT HILLS ADD. 50X250 ASHLANE JOHNSON LOT 60 WALNUT HILLS ADD. 250X50 ASHLANE JOHNSON LOT 60 WALNUT HILLS ADD. 250X50 ASHLANE JOHNSON 0.38 AC (CONS 2 TRACTS) GARDNER ST LEWISBURG GARDNER AVE 93X152 JONES LOT OR .43 A. (B) COURT & CHURCH ST SURV CLAUSE 1/2 OF LOT 4 OR 40X60	866.33 716.62 2109.58 714.82 6975.05 3889.86 280.61 97.93 1800.44 2931.94 269.79 114.79 460.48 308.23 284.94 449.58 295.71 1153.38
0000013767 0000013909 0000013910 0000013911 0000013913 0000013914 0000013915 0000013916 0000013996 0000014079 0000014212 0000014215 0000014216 0000014217 0000014252 0000014476	MCKINNEY MARGARET J & NELSON OSCAR III & NELSON OSCAR III & NELSON OSCAR III & NELSON OSCAR III ET UX PERKINS JILL C QUICK WANDA M RIDGEVIEW INVESTMENT RIDGEVIEW INVESTMENT RIDGEVIEW INVESTMENT RIDGEVIEW INVESTMENT RIDGEVIEW INVESTMENT RIDGEVIEW INVESTMENT ROOKSTOOL JANICE WHITT FORD RUDD JOY & ANDREW SWEET GRASS PROPERTIES LLC SWEET GRASS PROPERTIES	GBR RIVER NEAR CALDWELL 7.76 AC (FEE) FROM MCKINNEY WV S.L.S. RTE 33 ACREAGE 158.00 MIDLAND TRAIL HWY (FARM) ACREAGE 158.00 MIDLAND TRAIL HWY (RENTAL HSE) ACREAGE 27.775 RESIDUE OSCAR NELSON TRACT .56 AC HABERMAN (R/W) ACREAGE 1.50 (D) MUDDY CREEK MTN NELSON 10.00 AC (RSVY) MUDDY CREEK MT DAWKINS 10.00 AC (RSVY) MUDDY CREEK MT DAWKINS 55.14 AC RESIDUE FROM NELSON W SIDE OF BUNGERS MILL RD ACREAGE .200 (D) PERKINS LOT 7 SEC. 3 R.T 38/2 ACREAGE .41 (D) EAST SIDE 2.49 AC LESS OIL & GAS 435.20X249.73X351.60X182.65X 3.60 AC (FEE) ROAD STONEHENGE PARKWAY 59.87 AC RESIDUE LIMESTONE WOODS LIMITED 2.28 AC (FEE) NEW TRACT 2 STONEHENGE SUBDIVISION 7.60 AC (FEE) NEW TRACT 4 STONEHENGE SUBDIVISION ACREAGE .14 (D) LOT 13 SEC A LOT 1 OR 0.3457 AC SWEET GRASS MEADOWS PHASE 1 LOT 2 OR 0.4652 AC	461.67 808.30 1123.70 173.01 71.28 71.92 294.94 587.80 2995.41 446.24 340.60 101.31 184.76 738.80 272.14 138.24 173.26 192.59	0000015817 0000015819 0000015820 0000015821 0000015863 0000015864 0000015943 0000015956 0000015975 0000016068 0000016069 0000016070 0000016108 0000016115 0000016138 0000016161	GUEST KERRY R ET AL GUNN BOBBIE J GUY B HOLDINGS LLC GUY B HOLDINGS LLC HAMILTON ROBERT A HAMILTON ROBERT A HAMILTON ROBERT A HINKLE DELTA M HIRT JOHN M HIRT JOHN M HODGE JAMES E & DEBRA L JOHNSON JERLEAN JOHNSON JERLEAN JOHNSON JERLEAN W JONES HELEN JONES PAUL R ET ALS JOST JOAN M KEYS LISA G KLAHOLD KEITH D & LEE KENNETH	LOT 4-30975 SF RSVY MONTVUE DRIVE FROM SCOTT LOT 3-23743 SF RSVY MONTVUE DR LWSBG UNIT 121 0.04 AC BLCKBRD VILG FROM BLACKBIRD VILL LLC CHURCH ST., 3963 SQ FT & 15' ALLEY FROM PMM PROP INC 60X132 FT. (B) WASHINGTON STREET FROM PMM PROP INC WASHINGTON ST., U. S. 60 56.7X150.7 FROM ROBERT'S WASHINGTON ST., 30.5X56.7 U.S. 60 FROM ROBERT'S 151 SQ FT OR 10X181.2 FROM ROBERT'S ANTIQUES LIM ACREAGE .46 (D) LOT 128 ROLLING HILLS 0.165 AC WASHINGTON ST. 29X155X63X81X36X75 9,243 SQ FT NEW PCL C FOSTER ST FROM GEHRKEN LOT 74 110X300X110X300 ROLLING HILLS EST #3 LOT 59 WALNUT HILLS ADD. 50X250 ASHLANE JOHNSON LOT 58 WALNUT HILLS ADD. 50X250 ASHLANE JOHNSON LOT 60 WALNUT HILLS ADD. 250X50 ASHLANE JOHNSON LOT 60 WALNUT HILLS ADD. 250X50 ASHLANE JOHNSON 0.38 AC (CONS 2 TRACTS) GARDNER ST LEWISBURG GARDNER ST LEWISBURG GARDNER AVE 93X152 JONES LOT OR .43 A. (B) COURT & CHURCH ST SURV CLAUSE 1/2 OF LOT 4 OR 40X60 FEAMSTER RD ADD HAHN ST LOT 8 BLK 1 GARNER DETCH ADD 181.3X120.6X182.5X126.5 LOT & STRIP BASS	866.33 716.62 2109.58 714.82 6975.05 3889.86 280.61 97.93 1800.44 2931.94 269.79 114.79 460.48 308.23 284.94 449.58 295.71 1153.38 820.52 884.11 908.29
0000013767 0000013909 0000013910 0000013911 0000013913 0000013915 0000013916 0000013916 0000014212 0000014214 0000014215 0000014217 0000014217 0000014252 0000014476 0000014477	MCKINNEY MARGARET J & NELSON OSCAR III & NELSON OSCAR III & NELSON OSCAR III & NELSON OSCAR III ET UX PERKINS JILL C QUICK WANDA M RIDGEVIEW INVESTMENT RIDGEVIEW INVESTMENT RIDGEVIEW INVESTMENT RIDGEVIEW INVESTMENT RIDGEVIEW INVESTMENT RIDGEVIEW INVESTMENT ROOKSTOOL JANICE WHITT FORD RUDD JOY & ANDREW SWEET GRASS PROPERTIES LLC SWEET GRASS PROPERTIES LLC SWEET GRASS PROPERTIES	GBR RIVER NEÀR CALDWELL 7.76 AC (FEE) FROM MCKINNEY WV S.L.S. RTE 33 ACREAGE 158.00 MIDLAND TRAIL HWY (FARM) ACREAGE 158.00 MIDLAND TRAIL HWY (RENTAL HSE) ACREAGE 27.775 RESIDUE OSCAR NELSON TRACT .56 AC HABERMAN (R/W) ACREAGE 1.50 (D) MUDDY CREEK MTN NELSON 10.00 AC (RSVY) MUDDY CREEK MT DAWKINS 10.00 AC (RSVY) MUDDY CREEK MT DAWKINS 55.14 AC RESIDUE FROM NELSON W SIDE OF BUNGERS MILL RD ACREAGE 2.00 (D) PERKINS LOT 7 SEC. 3 R.T 38/2 ACREAGE .41 (D) EAST SIDE 2.49 AC LESS OIL & GAS 435.20X249.73X351.60X182.65X 3.60 AC (FEE) ROAD STONEHENGE PARKWAY 59.87 AC RESIDUE LIMESTONE WOODS LIMITED 2.28 AC (FEE) NEW TRACT 2 STONEHENGE SUBDIVISION 7.60 AC (FEE) NEW TRACT 4 STONEHENGE SUBDIVISION ACREAGE .14 (D) LOT 13 SEC A LOT 1 OR 0.3457 AC SWEET GRASS MEADOWS PHASE 1 LOT 2 OR 0.4652 AC SWEET GRASS MEADOWS PHASE 1 LOT 3 OR 0.2743 AC	461.67 808.30 1123.70 173.01 71.28 71.92 294.94 587.80 2995.41 446.24 340.60 101.31 184.76 738.80 272.14 138.24 173.26 192.59 591.64	0000015817 0000015819 0000015820 0000015821 0000015863 0000015864 0000015943 0000015956 0000015958 0000015975 0000016068 0000016069 0000016096 0000016115 0000016138 0000016161 0000016209 0000016237	GUEST KERRY R ET AL GUNN BOBBIE J GUY B HOLDINGS LLC GUY B HOLDINGS LLC HAMILTON ROBERT A HAMILTON ROBERT A HAMILTON ROBERT A HINKLE DELTA M HIRT JOHN M HIRT JOHN M HODGE JAMES E & DEBRA L JOHNSON JERLEAN JOHNSON JERLEAN JOHNSON JERLEAN W JONES HELEN JONES PAUL R ET ALS JOST JOAN M KEYS LISA G KLAHOLD KEITH D & LEE KENNETH LEWIS MARGIE R & JAMES W	LOT 4-30975 SF RSVY MONTVUE DRIVE FROM SCOTT LOT 3-23743 SF RSVY MONTVUE DR LWSBG UNIT 121 0.04 AC BLCKBRD VILG FROM BLACKBIRD VILL LLC CHURCH ST., 3963 SQ FT & 15' ALLEY FROM PMM PROP INC 60X132 FT. (B) WASHINGTON STREET FROM PMM PROP INC WASHINGTON ST., U. S. 60 56.7X150.7 FROM ROBERT'S WASHINGTON ST., 30.5X56.7 U.S. 60 FROM ROBERT'S 151 SQ FT OR 10X181.2 FROM ROBERT'S ANTIQUES LIM ACREAGE .46 (D) LOT 128 ROLLING HILLS 0.165 AC WASHINGTON ST. 29X155X63X81X36X75 9,243 SQ FT NEW PCL C FOSTER ST FROM GEHRKEN LOT 74 110X300X110X300 ROLLING HILLS EST #3 LOT 59 WALNUT HILLS ADD. 50X250 ASHLANE JOHNSON LOT 58 WALNUT HILLS ADD. 50X250 ASHLANE JOHNSON LOT 60 WALNUT HILLS ADD. 250X50 ASHLANE JOHNSON L	866.33 716.62 2109.58 714.82 6975.05 3889.86 280.61 97.93 1800.44 2931.94 269.79 114.79 460.48 308.23 284.94 449.58 295.71 1153.38 820.52 884.11 908.29 314.50
0000013767 0000013919 0000013911 0000013913 0000013914 0000013915 0000013916 0000013996 0000014212 0000014214 0000014215 0000014217 0000014241 0000014252 0000014476 0000014478	MCKINNEY MARGARET J & NELSON OSCAR III & NELSON OSCAR III & NELSON OSCAR III & NELSON OSCAR III ET UX PERKINS JILL C QUICK WANDA M RIDGEVIEW INVESTMENT RIDGEVIEW INVESTMENT RIDGEVIEW INVESTMENT RIDGEVIEW INVESTMENT RIDGEVIEW INVESTMENT RIDGEVIEW INVESTMENT ROOKSTOOL JANICE WHITT FORD RUDD JOY & ANDREW SWEET GRASS PROPERTIES LLC	GBR RIVER NEÀR CALDWELL 7.76 AC (FEE) FROM MCKINNEY WV S.L.S. RTE 33 ACREAGE 158.00 MIDLAND TRAIL HWY (FARM) ACREAGE 158.00 MIDLAND TRAIL HWY (RENTAL HSE) ACREAGE 27.775 RESIDUE OSCAR NELSON TRACT .56 AC HABERMAN (R/W) ACREAGE 1.50 (D) MUDDY CREEK MTN NELSON 10.00 AC (RSVY) MUDDY CREEK MT DAWKINS 10.00 AC (RSVY) MUDDY CREEK MT DAWKINS 55.14 AC RESIDUE FROM NELSON W SIDE OF BUNGERS MILL RD ACREAGE 2.00 (D) PERKINS LOT 7 SEC. 3 R.T 38/2 ACREAGE .41 (D) EAST SIDE 2.49 AC LESS OIL & GAS 435.20X249.73X351.60X182.65X 3.60 AC (FEE) ROAD STONEHENGE PARKWAY 59.87 AC RESIDUE LIMESTONE WOODS LIMITED 2.28 AC (FEE) NEW TRACT 2 STONEHENGE SUBDIVISION 7.60 AC (FEE) NEW TRACT 4 STONEHENGE SUBDIVISION 7.60 AC (FEE) NEW TRACT 4 STONEHENGE SUBDIVISION ACREAGE 3.62 RESIDUE STONE HOUSE ROAD ACREAGE .14 (D) LOT 13 SEC A LOT 1 OR 0.3457 AC SWEET GRASS MEADOWS PHASE 1 LOT 2 OR 0.4652 AC SWEET GRASS MEADOWS PHASE 1 LOT 3 OR 0.2743 AC	461.67 808.30 1123.70 173.01 71.28 71.92 294.94 587.80 2995.41 446.24 340.60 101.31 184.76 738.80 272.14 138.24 173.26 192.59 591.64 591.64	0000015817 0000015819 0000015820 0000015821 0000015863 0000015864 0000015943 0000015956 0000015958 0000015975 0000016068 0000016069 0000016096 0000016115 0000016138 0000016161 0000016209 0000016237	GUEST KERRY R ET AL GUNN BOBBIE J GUY B HOLDINGS LLC GUY B HOLDINGS LLC HAMILTON ROBERT A HAMILTON ROBERT A HAMILTON ROBERT A HINKLE DELTA M HIRT JOHN M HIRT JOHN M HODGE JAMES E & DEBRA L JOHNSON JERLEAN JOHNSON JERLEAN JOHNSON JERLEAN W JONES HELEN JONES PAUL R ET ALS JOST JOAN M KEYS LISA G KLAHOLD KEITH D & LEE KENNETH LEWIS MARGIE R & JAMES W	LOT 4-30975 SF RSVY MONTVUE DRIVE FROM SCOTT LOT 3-23743 SF RSVY MONTVUE DR LWSBG UNIT 121 0.04 AC BLCKBRD VILG FROM BLACKBIRD VILL LLC CHURCH ST., 3963 SQ FT & 15' ALLEY FROM PMM PROP INC 60X132 FT. (B) WASHINGTON STREET FROM PMM PROP INC WASHINGTON ST., U. S. 60 56.7X150.7 FROM ROBERT'S WASHINGTON ST., 30.5X56.7 U.S. 60 FROM ROBERT'S 151 SQ FT OR 10X181.2 FROM ROBERT'S ANTIQUES LIM ACREAGE .46 (D) LOT 128 ROLLING HILLS 0.165 AC WASHINGTON ST. 29X155X63X81X36X75 9.243 SQ FT NEW PCL C FOSTER ST FROM GEHRKEN LOT 74 110X300X110X300 ROLLING HILLS EST #3 LOT 59 WALNUT HILLS ADD. 50X250 ASHLANE JOHNSON LOT 58 WALNUT HILLS ADD. 50X250 ASHLANE JOHNSON LOT 60 WALNUT HILLS ADD. 250X50 ASHLANE JOHNSON LOT 60 WALNUT HILLS ADD. 250X50 ASHLANE JOHNSON LOT 60 WALNUT HILLS ADD. 250X50 ASHLANE JOHNSON 0.38 AC (CONS 2 TRACTS) GARDNER ST LEWISBURG GARDNER AVE 93X152 JONES LOT OR .43 A. (B) COURT & CHURCH ST SURV CLAUSE 1/2 OF LOT 4 OR 40X60 FEAMSTER RD ADD HAHN ST LOT 8 BLK 1 GARNER DETCH ADD 181.3X120.6X182.5X126.5 LOT & STRIP BASS COURT ST., LEWISBURG 70X165 RANDOLPH & LAFAYETTE	866.33 716.62 2109.58 714.82 6975.05 3889.86 280.61 97.93 1800.44 2931.94 269.79 114.79 460.48 308.23 284.94 449.58 295.71 1153.38 820.52 884.11 908.29
0000013767 0000013919 0000013911 0000013913 0000013914 0000013915 0000013916 0000013996 0000014079 0000014212 0000014214 0000014215 0000014217 0000014241 0000014252 0000014476 0000014478 0000014478	MCKINNEY MARGARET J & NELSON OSCAR III & NELSON OSCAR III & NELSON OSCAR III & NELSON OSCAR III ET UX PERKINS JILL C QUICK WANDA M RIDGEVIEW INVESTMENT RIDGEVIEW INVESTMENT RIDGEVIEW INVESTMENT RIDGEVIEW INVESTMENT RIDGEVIEW INVESTMENT RIDGEVIEW INVESTMENT ROOKSTOOL JANICE WHITT FORD RUDD JOY & ANDREW SWEET GRASS PROPERTIES LLC	GBR RIVER NEAR CALDWELL 7.76 AC (FEE) FROM MCKINNEY WV S.L.S. RTE 33 ACREAGE 158.00 MIDLAND TRAIL HWY (FARM) ACREAGE 158.00 MIDLAND TRAIL HWY (RENTAL HSE) ACREAGE 27.775 RESIDUE OSCAR NELSON TRACT .56 AC HABERMAN (R/W) ACREAGE 1.50 (D) MUDDY CREEK MTN NELSON 10.00 AC (RSVY) MUDDY CREEK MT DAWKINS 10.00 AC (RSVY) MUDDY CREEK MT DAWKINS 55.14 AC RESIDUE FROM NELSON W SIDE OF BUNGERS MILL RD ACREAGE 2.00 (D) PERKINS LOT 7 SEC. 3 R.T 38/2 ACREAGE .41 (D) EAST SIDE 2.49 AC LESS OIL & GAS 435.20X249.73X351.60X182.65X 3.60 AC (FEE) ROAD STONEHENGE PARKWAY 59.87 AC RESIDUE LIMESTONE WOODS LIMITED 2.28 AC (FEE) NEW TRACT 2 STONEHENGE SUBDIVISION 7.60 AC (FEE) NEW TRACT 4 STONEHENGE SUBDIVISION 7.60 AC (FEE) NEW TRACT 4 STONEHENGE SUBDIVISION ACREAGE 3.62 RESIDUE STONE HOUSE ROAD ACREAGE 14 (D) LOT 13 SEC A LOT 1 OR 0.3457 AC SWEET GRASS MEADOWS PHASE 1 LOT 2 OR 0.4652 AC SWEET GRASS MEADOWS PHASE 1 LOT 3 OR 0.2743 AC SWEET GRASS MEADOWS PHASE 1 LOT 4 OR 0.4891 AC SWEET GRASS MEADOWS PHASE 1	461.67 808.30 1123.70 173.01 71.28 71.92 294.94 587.80 2995.41 446.24 340.60 101.31 184.76 738.80 272.14 138.24 173.26 192.59 591.64 591.64 591.64	0000015817 0000015819 0000015820 0000015821 0000015863 0000015865 0000015956 0000015958 0000015975 0000016069 0000016070 0000016070 0000016108 0000016115 0000016138 0000016161 0000016209 0000016237	GUEST KERRY R ET AL GUNN BOBBIE J GUY B HOLDINGS LLC GUY B HOLDINGS LLC HAMILTON ROBERT A HAMILTON ROBERT A HAMILTON ROBERT A HINKLE DELTA M HIRT JOHN M HIRT JOHN M HODGE JAMES E & DEBRA L JOHNSON JERLEAN JOHNSON JERLEAN JOHNSON JERLEAN W JONES HELEN JONES PAUL R ET ALS JOST JOAN M KEYS LISA G KLAHOLD KEITH D & LEE KENNETH LEWIS MARGIE R & JAMES W	LOT 4-30975 SF RSVY MONTVUE DRIVE FROM SCOTT LOT 3-23743 SF RSVY MONTVUE DR LWSBG UNIT 121 0.04 AC BLCKBRD VILG FROM BLACKBIRD VILL LLC CHURCH ST., 3963 SQ FT & 15' ALLEY FROM PMM PROP INC 60X132 FT. (B) WASHINGTON STREET FROM PMM PROP INC WASHINGTON ST., U. S. 60 56.7X150.7 FROM ROBERT'S WASHINGTON ST., 30.5X56.7 U.S. 60 FROM ROBERT'S 151 SQ FT OR 10X181.2 FROM ROBERT'S ANTIQUES LIM ACREAGE .46 (D) LOT 128 ROLLING HILLS 0.165 AC WASHINGTON ST. 29X155X63X81X36X75 9,243 SQ FT NEW PCL C FOSTER ST FROM GEHRKEN LOT 74 110X300X110X300 ROLLING HILLS EST #3 LOT 59 WALNUT HILLS ADD. 50X250 ASHLANE JOHNSON LOT 58 WALNUT HILLS ADD. 50X250 ASHLANE JOHNSON LOT 60 WALNUT HILLS ADD. 250X50 ASHLANE JOHNSON L	866.33 716.62 2109.58 714.82 6975.05 3889.86 280.61 97.93 1800.44 2931.94 269.79 114.79 460.48 308.23 284.94 449.58 295.71 1153.38 820.52 884.11 908.29 314.50
0000013767 0000013919 0000013911 0000013913 0000013914 0000013915 0000013916 0000013996 0000014079 0000014212 0000014214 0000014215 0000014217 0000014241 0000014252 0000014476 0000014478 0000014478	MCKINNEY MARGARET J & NELSON OSCAR III & NELSON OSCAR III & NELSON OSCAR III & NELSON OSCAR III ET UX PERKINS JILL C QUICK WANDA M RIDGEVIEW INVESTMENT RIDGEVIEW INVESTMENT RIDGEVIEW INVESTMENT RIDGEVIEW INVESTMENT RIDGEVIEW INVESTMENT ROOKSTOOL JANICE WHITT FORD RUDD JOY & ANDREW SWEET GRASS PROPERTIES LLC SWEET GRASS PROPERTIES	GBR RIVER NEAR CALDWELL 7.76 AC (FEE) FROM MCKINNEY WV S.L.S. RTE 33 ACREAGE 158.00 MIDLAND TRAIL HWY (FARM) ACREAGE 158.00 MIDLAND TRAIL HWY (RENTAL HSE) ACREAGE 27.775 RESIDUE OSCAR NELSON TRACT .56 AC HABERMAN (R/W) ACREAGE 1.50 (D) MUDDY CREEK MTN NELSON 10.00 AC (RSVY) MUDDY CREEK MT DAWKINS 10.00 AC (RSVY) MUDDY CREEK MT DAWKINS 55.14 AC RESIDUE FROM NELSON W SIDE OF BUNGERS MILL RD ACREAGE 2.00 (D) PERKINS LOT 7 SEC. 3 R.T 38/2 ACREAGE .41 (D) EAST SIDE 2.49 AC LESS OIL & GAS 435.20X249.73X351.60X182.65X 3.60 AC (FEE) ROAD STONEHENGE PARKWAY 59.87 AC RESIDUE LIMESTONE WOODS LIMITED 2.28 AC (FEE) NEW TRACT 2 STONEHENGE SUBDIVISION 7.60 AC (FEE) NEW TRACT 4 STONEHENGE SUBDIVISION 7.60 AC (FEE) NEW TRACT 4 STONEHENGE SUBDIVISION ACREAGE .14 (D) LOT 13 SEC A LOT 1 OR 0.3457 AC SWEET GRASS MEADOWS PHASE 1 LOT 2 OR 0.4652 AC SWEET GRASS MEADOWS PHASE 1 LOT 3 OR 0.2743 AC SWEET GRASS MEADOWS PHASE 1 LOT 4 OR 0.4891 AC SWEET GRASS MEADOWS PHASE 1 LOT 5 OR 0.3362 AC	461.67 808.30 1123.70 173.01 71.28 71.92 294.94 587.80 2995.41 446.24 340.60 101.31 184.76 738.80 272.14 138.24 173.26 192.59 591.64 591.64	0000015817 0000015819 0000015820 0000015821 0000015863 0000015865 0000015956 0000015958 0000015975 0000016069 0000016070 0000016108 0000016115 0000016138 0000016138 0000016209 0000016350 0000016355	GUEST KERRY R ET AL GUNN BOBBIE J GUY B HOLDINGS LLC GUY B HOLDINGS LLC HAMILTON ROBERT A HAMILTON ROBERT A HAMILTON ROBERT A HINKLE DELTA M HIRT JOHN M HODGE JAMES E & DEBRA L JOHNSON JERLEAN JOHNSON JERLEAN JOHNSON JERLEAN JOHNSON JERLEAN JONES HELEN JONES PAUL R ET ALS JOST JOAN M KEYS LISA G KLAHOLD KEITH D & LEE KENNETH LEWIS MARGIE R & JAMES W MCCLUNG DEBRA P (SURV) MCCLUNG JENNIFER H	LOT 4-30975 SF RSVY MONTVUE DRIVE FROM SCOTT LOT 3-23743 SF RSVY MONTVUE DR LWSBG UNIT 121 0.04 AC BLCKBRD VILG FROM BLACKBIRD VILL LLC CHURCH ST., 3963 SQ FT & 15' ALLEY FROM PMM PROP INC 60X132 FT. (B) WASHINGTON STREET FROM PMM PROP INC WASHINGTON ST., U. S. 60 56.7X150.7 FROM ROBERT'S WASHINGTON ST., 30.5X56.7 U.S. 60 FROM ROBERT'S 151 SQ FT OR 10X181.2 FROM ROBERT'S ANTIQUES LIM ACREAGE .46 (D) LOT 128 ROLLING HILLS 0.165 AC WASHINGTON ST. 29X155X63X81X36X75 9,243 SQ FT NEW PCL C FOSTER ST FROM GEHRKEN LOT 74 110X300X110X300 ROLLING HILLS EST #3 LOT 59 WALNUT HILLS ADD. 50X250 ASHLANE JOHNSON LOT 58 WALNUT HILLS ADD. 50X250 ASHLANE JOHNSON LOT 60 WALNUT HILLS ADD. 250X50 ASHLANE JOHNSON 0.38 AC (CONS 2 TRACTS) GARDNER ST LEWISBURG GARDNER AVE 93X152 JONES LOT OR .43 A. (B) COURT & CHURCH ST SURV CLAUSE 1/2 OF LOT 4 OR 40X60 FEAMSTER RD ADD HAHN ST LOT 8 BLK 1 GARNER DETCH ADD 181.3X120.6X182.5X126.5 LOT & STRIP BASS COURT ST., LEWISBURG 70X165 RANDOLPH & LAFAYETTE 115X49 LT 24 & 25 BLK G CON 2 TRT 200X243X200X240 GDN HTS	866.33 716.62 2109.58 714.82 6975.05 3889.86 280.61 97.93 1800.44 2931.94 269.79 114.79 460.48 308.23 284.94 449.58 295.71 1153.38 820.52 884.11 908.29 314.50 4118.39 871.56
0000013767 0000013919 0000013911 0000013913 0000013914 0000013915 0000013916 0000014079 0000014212 0000014215 0000014216 0000014217 0000014217 0000014252 0000014476 0000014478 0000014479 0000014479	MCKINNEY MARGARET J & NELSON OSCAR III NELSON OSCAR III & NELSON OSCAR III & NELSON OSCAR III ET UX PERKINS JILL C QUICK WANDA M RIDGEVIEW INVESTMENT RIDGEVIEW INVESTMENT RIDGEVIEW INVESTMENT RIDGEVIEW INVESTMENT RIDGEVIEW INVESTMENT RIDGEVIEW INVESTMENT ROOKSTOOL JANICE WHITT FORD RUDD JOY & ANDREW SWEET GRASS PROPERTIES LLC SWEET GRASS PROPERTIES	GBR RIVER NEÀR CALDWELL 7.76 AC (FEE) FROM MCKINNEY WV S.L.S. RTE 33 ACREAGE 158.00 MIDLAND TRAIL HWY (FARM) ACREAGE 158.00 MIDLAND TRAIL HWY (RENTAL HSE) ACREAGE 27.775 RESIDUE OSCAR NELSON TRACT .56 AC HABERMAN (R/W) ACREAGE 1.50 (D) MUDDY CREEK MTN NELSON 10.00 AC (RSVY) MUDDY CREEK MT DAWKINS 10.00 AC (RSVY) MUDDY CREEK MT DAWKINS 55.14 AC RESIDUE FROM NELSON W SIDE OF BUNGERS MILL RD ACREAGE 2.00 (D) PERKINS LOT 7 SEC. 3 R.T 38/2 ACREAGE .41 (D) EAST SIDE 2.49 AC LESS OIL & GAS 435.20X249.73X351.60X182.65X 3.60 AC (FEE) ROAD STONEHENGE PARKWAY 59.87 AC RESIDUE LIMESTONE WOODS LIMITED 2.28 AC (FEE) NEW TRACT 2 STONEHENGE SUBDIVISION 7.60 AC (FEE) NEW TRACT 4 STONEHENGE SUBDIVISION ACREAGE .14 (D) LOT 13 SEC A LOT 1 OR 0.3457 AC SWEET GRASS MEADOWS PHASE 1 LOT 2 OR 0.4652 AC SWEET GRASS MEADOWS PHASE 1 LOT 3 OR 0.2743 AC SWEET GRASS MEADOWS PHASE 1 LOT 4 OR 0.4891 AC SWEET GRASS MEADOWS PHASE 1 LOT 5 OR 0.3362 AC SWEET GRASS MEADOWS PHASE 1 LOT 5 OR 0.3361 AC SWEET GRASS MEADOWS PHASE 1 LOT 5 OR 0.3361 AC SWEET GRASS MEADOWS PHASE 1 LOT 5 OR 0.3362 AC SWEET GRASS MEADOWS PHASE 1 LOT 5 OR 0.3361 AC SWEET GRASS MEADOWS PHASE 1 LOT 5 OR 0.3361 AC SWEET GRASS MEADOWS PHASE 1 LOT 6 OR 0.3711 AC	461.67 808.30 1123.70 173.01 71.28 71.92 294.94 587.80 2995.41 446.24 340.60 101.31 184.76 738.80 272.14 138.24 173.26 192.59 591.64 591.64 591.64	0000015817 0000015819 0000015820 0000015821 0000015863 0000015864 0000015943 0000015956 0000015958 0000015975 0000016068 0000016069 0000016070 0000016108 0000016115 0000016138 0000016161 0000016209 0000016355 0000016355	GUEST KERRY R ET AL GUNN BOBBIE J GUY B HOLDINGS LLC GUY B HOLDINGS LLC HAMILTON ROBERT A HAMILTON ROBERT A HAMILTON ROBERT A HINKLE DELTA M HIRT JOHN M HIRT JOHN M HODGE JAMES E & DEBRA L JOHNSON JERLEAN JOHNSON JERLEAN JOHNSON JERLEAN JOHNSON JERLEAN W JONES HELEN JONES PAUL R ET ALS JOST JOAN M KEYS LISA G KLAHOLD KEITH D & LEE KENNETH LEWIS MARGIE R & JAMES W MCCLUNG DEBRA P (SURV) MCCLUNG JENNIFER H MCCORMICK JOYCE M	LOT 4-30975 SF RSVY MONTVUE DRIVE FROM SCOTT LOT 3-23743 SF RSVY MONTVUE DR LWSBG UNIT 121 0.04 AC BLCKBRD VILG FROM BLACKBIRD VILL LLC CHURCH ST., 3963 SQ FT & 15' ALLEY FROM PMM PROP INC 60X132 FT. (B) WASHINGTON STREET FROM PMM PROP INC WASHINGTON ST., U. S. 60 56.7X150.7 FROM ROBERT'S WASHINGTON ST., 30.5X56.7 U.S. 60 FROM ROBERT'S 151 SQ FT OR 10X181.2 FROM ROBERT'S ANTIQUES LIM ACREAGE .46 (D) LOT 128 ROLLING HILLS 0.165 AC WASHINGTON ST. 29X155X63X81X36X75 9,243 SQ FT NEW PCL C FOSTER ST FROM GEHRKEN LOT 74 110X300X110X300 ROLLING HILLS EST #3 LOT 59 WALNUT HILLS ADD. 50X250 ASHLANE JOHNSON LOT 58 WALNUT HILLS ADD. 50X250 ASHLANE JOHNSON LOT 60 WALNUT HILLS ADD. 250X50 ASHLANE JOHNSON LOT 60 WALNUT HILLS ADD. 250X50 ASHLANE JOHNSON 0.38 AC (CONS 2 TRACTS) GARDNER ST LEWISBURG GARDNER AVE 93X152 JONES LOT OR .43 A. (B) COURT & CHURCH ST SURV CLAUSE 1/2 OF LOT 4 OR 40X60 FEAMSTER RD ADD HAHN ST LOT 8 BLK 1 GARNER DETCH ADD 181.3X120.6X182.5X126.5 LOT & STRIP BASS COURT ST., LEWISBURG 70X165 RANDOLPH & LAFAYETTE 115X49 LT 24 & 25 BLK G CON 2 TRT 200X243X200X240 GDN HTS LOT 17 REDEEMED CERT 96-R-29	866.33 716.62 2109.58 714.82 6975.05 3889.86 280.61 97.93 1800.44 2931.94 269.79 114.79 460.48 308.23 284.94 449.58 295.71 1153.38 820.52 884.11 908.29 314.50 4118.39 871.56 237.64
0000013767 0000013919 0000013911 0000013913 0000013914 0000013915 0000013916 0000013916 0000014212 0000014214 0000014215 0000014217 0000014217 0000014241 0000014252 0000014476 0000014477 0000014479 0000014480	MCKINNEY MARGARET J & NELSON OSCAR III & NELSON OSCAR III & NELSON OSCAR III & NELSON OSCAR III ET UX PERKINS JILL C QUICK WANDA M RIDGEVIEW INVESTMENT RIDGEVIEW INVESTMENT RIDGEVIEW INVESTMENT RIDGEVIEW INVESTMENT RIDGEVIEW INVESTMENT ROOKSTOOL JANICE WHITT FORD RUDD JOY & ANDREW SWEET GRASS PROPERTIES LLC	GBR RIVER NEÀR CALDWELL 7.76 AC (FEE) FROM MCKINNEY WV S.L.S. RTE 33 ACREAGE 158.00 MIDLAND TRAIL HWY (FARM) ACREAGE 158.00 MIDLAND TRAIL HWY (RENTAL HSE) ACREAGE 27.775 RESIDUE OSCAR NELSON TRACT .56 AC HABERMAN (R/W) ACREAGE 1.50 (D) MUDDY CREEK MTN NELSON 10.00 AC (RSVY) MUDDY CREEK MT DAWKINS 10.00 AC (RSVY) MUDDY CREEK MT DAWKINS 55.14 AC RESIDUE FROM NELSON W SIDE OF BUNGERS MILL RD ACREAGE 2.00 (D) PERKINS LOT 7 SEC. 3 R.T 38/2 ACREAGE .41 (D) EAST SIDE 2.49 AC LESS OIL & GAS 435.20X249.73X351.60X182.65X 3.60 AC (FEE) ROAD STONEHENGE PARKWAY 59.87 AC RESIDUE LIMESTONE WOODS LIMITED 2.28 AC (FEE) NEW TRACT 2 STONEHENGE SUBDIVISION 7.60 AC (FEE) NEW TRACT 4 STONEHENGE SUBDIVISION 7.60 AC (FEE) NEW TRACT 4 STONEHENGE SUBDIVISION ACREAGE .14 (D) LOT 13 SEC A LOT 1 OR 0.3457 AC SWEET GRASS MEADOWS PHASE 1 LOT 2 OR 0.4652 AC SWEET GRASS MEADOWS PHASE 1 LOT 3 OR 0.2743 AC SWEET GRASS MEADOWS PHASE 1 LOT 4 OR 0.4891 AC SWEET GRASS MEADOWS PHASE 1 LOT 5 OR 0.3362 AC SWEET GRASS MEADOWS PHASE 1 LOT 6 OR 0.3711 AC SWEET GRASS MEADOWS PHASE 1 LOT 6 OR 0.3711 AC SWEET GRASS MEADOWS PHASE 1 LOT 6 OR 0.3711 AC SWEET GRASS MEADOWS PHASE 1 LOT 6 OR 0.3711 AC SWEET GRASS MEADOWS PHASE 1	461.67 808.30 1123.70 173.01 71.28 71.92 294.94 587.80 2995.41 446.24 340.60 101.31 184.76 738.80 272.14 138.24 173.26 192.59 591.64 591.64 591.64 591.64 591.64	0000015817 0000015819 0000015820 0000015821 0000015863 0000015864 0000015943 0000015956 0000015958 0000015975 0000016068 0000016069 0000016070 0000016108 0000016115 0000016138 0000016161 0000016209 0000016355 0000016355	GUEST KERRY R ET AL GUNN BOBBIE J GUY B HOLDINGS LLC HAMILTON ROBERT A HAMILTON ROBERT A HAMILTON ROBERT A HINKLE DELTA M HIRT JOHN M HIRT JOHN M HODGE JAMES E & DEBRA L JOHNSON JERLEAN JOHNSON JERLEAN JOHNSON JERLEAN JOHNSON JERLEAN W JONES HELEN JONES PAUL R ET ALS JOST JOAN M KEYS LISA G KLAHOLD KEITH D & LEE KENNETH LEWIS MARGIE R & JAMES W MCCLUNG DEBRA P (SURV) MCCLUNG JENNIFER H MCCORMICK JOYCE M	LOT 4-30975 SF RSVY MONTVUE DRIVE FROM SCOTT LOT 3-23743 SF RSVY MONTVUE DR LWSBG UNIT 121 0.04 AC BLCKBRD VILG FROM BLACKBIRD VILL LLC CHURCH ST., 3963 SQ FT & 15' ALLEY FROM PMM PROP INC 60X132 FT. (B) WASHINGTON STREET FROM PMM PROP INC WASHINGTON ST., U. S. 60 56.7X150.7 FROM ROBERT'S WASHINGTON ST., 30.5X56.7 U.S. 60 FROM ROBERT'S 151 SQ FT OR 10X181.2 FROM ROBERT'S ANTIQUES LIM ACREAGE .46 (D) LOT 128 ROLLING HILLS 0.165 AC WASHINGTON ST. 29X155X63X81X36X75 9,243 SQ FT NEW PCL C FOSTER ST FROM GEHRKEN LOT 74 110X300X110X300 ROLLING HILLS EST #3 LOT 59 WALNUT HILLS ADD. 50X250 ASHLANE JOHNSON LOT 58 WALNUT HILLS ADD. 50X250 ASHLANE JOHNSON LOT 60 WALNUT HILLS ADD. 250X50 ASHLANE JOHNSON L	866.33 716.62 2109.58 714.82 6975.05 3889.86 280.61 97.93 1800.44 2931.94 269.79 114.79 460.48 308.23 284.94 449.58 295.71 1153.38 820.52 884.11 908.29 314.50 4118.39 871.56
0000013767 0000013919 0000013911 0000013913 0000013914 0000013915 0000013916 0000014079 0000014214 0000014215 0000014217 0000014217 0000014241 0000014252 000014476 0000014478 0000014478 0000014480 0000014481	MCKINNEY MARGARET J & NELSON OSCAR III & NELSON OSCAR III & NELSON OSCAR III & NELSON OSCAR III ET UX PERKINS JILL C QUICK WANDA M RIDGEVIEW INVESTMENT RIDGEVIEW INVESTMENT RIDGEVIEW INVESTMENT RIDGEVIEW INVESTMENT RIDGEVIEW INVESTMENT RIDGEVIEW INVESTMENT ROOKSTOOL JANICE WHITT FORD RUDD JOY & ANDREW SWEET GRASS PROPERTIES LLC SWEET GRASS PROPERTIES	GBR RIVER NEÀR CALDWELL 7.76 AC (FEE) FROM MCKINNEY WV S.L.S. RTE 33 ACREAGE 158.00 MIDLAND TRAIL HWY (FARM) ACREAGE 158.00 MIDLAND TRAIL HWY (RENTAL HSE) ACREAGE 27.775 RESIDUE OSCAR NELSON TRACT .56 AC HABERMAN (R/W) ACREAGE 1.50 (D) MUDDY CREEK MTN NELSON 10.00 AC (RSVY) MUDDY CREEK MT DAWKINS 10.00 AC (RSVY) MUDDY CREEK MT DAWKINS 55.14 AC RESIDUE FROM NELSON W SIDE OF BUNGERS MILL RD ACREAGE 2.00 (D) PERKINS LOT 7 SEC. 3 R.T 38/2 ACREAGE .41 (D) EAST SIDE 2.49 AC LESS OIL & GAS 435.20X249.73X351.60X182.65X 3.60 AC (FEE) ROAD STONEHENGE PARKWAY 59.87 AC RESIDUE LIMESTONE WOODS LIMITED 2.28 AC (FEE) NEW TRACT 2 STONEHENGE SUBDIVISION 7.60 AC (FEE) NEW TRACT 4 STONEHENGE SUBDIVISION 7.60 AC (FEE) NEW TRACT 4 STONEHENGE SUBDIVISION ACREAGE 3.62 RESIDUE STONE HOUSE ROAD ACREAGE .14 (D) LOT 13 SEC A LOT 1 OR 0.3457 AC SWEET GRASS MEADOWS PHASE 1 LOT 2 OR 0.4652 AC SWEET GRASS MEADOWS PHASE 1 LOT 3 OR 0.2743 AC SWEET GRASS MEADOWS PHASE 1 LOT 4 OR 0.4891 AC SWEET GRASS MEADOWS PHASE 1 LOT 5 OR 0.3362 AC SWEET GRASS MEADOWS PHASE 1 LOT 6 OR 0.3711 AC SWEET GRASS MEADOWS PHASE 1 LOT 7 OR 0.3893 AC SWEET GRASS MEADOWS PHASE 1 LOT 7 OR 0.3893 AC SWEET GRASS MEADOWS PHASE 1 LOT 7 OR 0.3893 AC SWEET GRASS MEADOWS PHASE 1 LOT 7 OR 0.3893 AC	461.67 808.30 1123.70 173.01 71.28 71.92 294.94 587.80 2995.41 446.24 340.60 101.31 184.76 738.80 272.14 138.24 173.26 192.59 591.64 591.64 591.64 591.64 591.64 591.64	0000015817 0000015819 0000015820 0000015821 0000015863 0000015864 0000015956 0000015958 0000015975 0000016069 0000016070 0000016070 0000016108 0000016115 0000016138 0000016161 0000016209 0000016355 0000016355	GUEST KERRY R ET AL GUNN BOBBIE J GUY B HOLDINGS LLC GUY B HOLDINGS LLC HAMILTON ROBERT A HAMILTON ROBERT A HAMILTON ROBERT A HINKLE DELTA M HIRT JOHN M HIRT JOHN M HODGE JAMES E & DEBRA L JOHNSON JERLEAN JOHNSON JERLEAN JOHNSON JERLEAN JOHNSON JERLEAN JOHNSON JERLEAN W JONES HELEN JONES PAUL R ET ALS JOST JOAN M KEYS LISA G KLAHOLD KEITH D & LEE KENNETH LEWIS MARGIE R & JAMES W MCCLUNG DEBRA P (SURV) MCCLUNG JENNIFER H MCCORMICK JOYCE M MCCORMICK MINDY W & BILLY G MCGUIRE WILLIAM PERRY	LOT 4-30975 SF RSVY MONTVUE DRIVE FROM SCOTT LOT 3-23743 SF RSVY MONTVUE DR LWSBG UNIT 121 0.04 AC BLCKBRD VILG FROM BLACKBIRD VILL LLC CHURCH ST., 3963 SQ FT & 15' ALLEY FROM PMM PROP INC 60X132 FT. (B) WASHINGTON STREET FROM PMM PROP INC WASHINGTON ST., U. S. 60 56.7X150.7 FROM ROBERT'S WASHINGTON ST., 30.5X56.7 U.S. 60 FROM ROBERT'S 151 SQ FT OR 10X181.2 FROM ROBERT'S ANTIQUES LIM ACREAGE .46 (D) LOT 128 ROLLING HILLS 0.165 AC WASHINGTON ST. 29X155X63X81X36X75 9,243 SQ FT NEW PCL C FOSTER ST FROM GEHRKEN LOT 74 110X300X110X300 ROLLING HILLS EST #3 LOT 59 WALNUT HILLS ADD. 50X250 ASHLANE JOHNSON LOT 58 WALNUT HILLS ADD. 50X250 ASHLANE JOHNSON LOT 60 WALNUT HILLS ADD. 250X50 ASHLANE JOHNSON 0.38 AC (CONS 2 TRACTS) GARDNER ST LEWISBURG GARDNER ST LEWISBURG GARDNER ST LEWISBURG GARDNER AVE 93X152 JONES LOT OR .43 A. (B) COURT & CHURCH ST SURV CLAUSE 1/2 OF LOT 4 OR 40X60 FEAMSTER RD ADD HAHN ST LOT 8 BLK 1 GARNER DETCH ADD 181.3X120.6X182.5X126.5 LOT & STRIP BASS COURT ST., LEWISBURG 70X165 RANDOLPH & LAFAYETTE 115X49 LT 24 & 25 BLK G CON 2 TRT 200X243X200X240 GDN HTS LOT 17 REDEEMED CERT 96-R-29 ACREAGE 112.694 CONS 8 TRCTS U.S. 219 COLEMAN DRIVE LOT 30, 31 & 9000 SF (CONS	866.33 716.62 2109.58 714.82 6975.05 3889.86 280.61 97.93 1800.44 2931.94 269.79 114.79 460.48 308.23 284.94 449.58 295.71 1153.38 820.52 884.11 908.29 314.50 4118.39 871.56 237.64
0000013767 0000013919 0000013911 0000013913 0000013914 0000013915 0000013916 0000014079 0000014212 0000014215 0000014216 0000014217 0000014217 0000014241 0000014252 0000014477 0000014478 0000014479 0000014480 0000014481 0000014483	MCKINNEY MARGARET J & NELSON OSCAR III & NELSON OSCAR III & NELSON OSCAR III & NELSON OSCAR III ET UX PERKINS JILL C QUICK WANDA M RIDGEVIEW INVESTMENT RIDGEVIEW INVESTMENT RIDGEVIEW INVESTMENT RIDGEVIEW INVESTMENT RIDGEVIEW INVESTMENT ROOKSTOOL JANICE WHITT FORD RUDD JOY & ANDREW SWEET GRASS PROPERTIES LLC	GBR RIVER NEÀR CALDWELL 7.76 AC (FEE) FROM MCKINNEY WV S.L.S. RTE 33 ACREAGE 158.00 MIDLAND TRAIL HWY (FARM) ACREAGE 158.00 MIDLAND TRAIL HWY (RENTAL HSE) ACREAGE 27.775 RESIDUE OSCAR NELSON TRACT .56 AC HABERMAN (R/W) ACREAGE 1.50 (D) MUDDY CREEK MTN NELSON 10.00 AC (RSVY) MUDDY CREEK MT DAWKINS 10.00 AC (RSVY) MUDDY CREEK MT DAWKINS 55.14 AC RESIDUE FROM NELSON W SIDE OF BUNGERS MILL RD ACREAGE 2.00 (D) PERKINS LOT 7 SEC. 3 R.T 38/2 ACREAGE .41 (D) EAST SIDE 2.49 AC LESS OIL & GAS 435.20X249.73X351.60X182.65X 3.60 AC (FEE) ROAD STONEHENGE PARKWAY 59.87 AC RESIDUE LIMESTONE WOODS LIMITED 2.28 AC (FEE) NEW TRACT 2 STONEHENGE SUBDIVISION 7.60 AC (FEE) NEW TRACT 4 STONEHENGE SUBDIVISION 7.60 AC (FEE) NEW TRACT 4 STONEHENGE SUBDIVISION ACREAGE 3.62 RESIDUE STONE HOUSE ROAD ACREAGE .14 (D) LOT 13 SEC A LOT 1 OR 0.3457 AC SWEET GRASS MEADOWS PHASE 1 LOT 2 OR 0.4652 AC SWEET GRASS MEADOWS PHASE 1 LOT 3 OR 0.2743 AC SWEET GRASS MEADOWS PHASE 1 LOT 4 OR 0.4891 AC SWEET GRASS MEADOWS PHASE 1 LOT 5 OR 0.3362 AC SWEET GRASS MEADOWS PHASE 1 LOT 5 OR 0.3362 AC SWEET GRASS MEADOWS PHASE 1 LOT 5 OR 0.3362 AC SWEET GRASS MEADOWS PHASE 1 LOT 6 OR 0.3711 AC SWEET GRASS MEADOWS PHASE 1 LOT 7 OR 0.3893 AC	461.67 808.30 1123.70 173.01 71.28 71.92 294.94 587.80 2995.41 446.24 340.60 101.31 184.76 738.80 272.14 138.24 173.26 192.59 591.64 591.64 591.64 591.64 591.64 591.64 591.64	0000015817 0000015819 0000015820 0000015821 0000015863 0000015865 0000015956 0000015958 0000015975 0000016069 0000016070 0000016070 0000016115 0000016138 0000016138 0000016161 0000016209 0000016350 0000016350 0000016350 0000016370 0000016370	GUEST KERRY R ET AL GUNN BOBBIE J GUY B HOLDINGS LLC GUY B HOLDINGS LLC HAMILTON ROBERT A HAMILTON ROBERT A HAMILTON ROBERT A HINKLE DELTA M HIRT JOHN M HIRT JOHN M HODGE JAMES E & DEBRA L JOHNSON JERLEAN JOHNSON JERLEAN JOHNSON JERLEAN JOHNSON JERLEAN JOHNSON JERLEAN W JONES HELEN JONES PAUL R ET ALS JOST JOAN M KEYS LISA G KLAHOLD KEITH D & LEE KENNETH LEWIS MARGIE R & JAMES W MCCLUNG DEBRA P (SURV) MCCLUNG JENNIFER H MCCORMICK MINDY W & BILLY G MCGUIRE WILLIAM PERRY	LOT 4-30975 SF RSVY MONTVUE DRIVE FROM SCOTT LOT 3-23743 SF RSVY MONTVUE DR LWSBG UNIT 121 0.04 AC BLCKBRD VILG FROM BLACKBIRD VILL LLC CHURCH ST., 3963 SQ FT & 15' ALLEY FROM PMM PROP INC 60X132 FT. (B) WASHINGTON STREET FROM PMM PROP INC WASHINGTON ST., U. S. 60 56.7X150.7 FROM ROBERT'S WASHINGTON ST., 30.5X56.7 U.S. 60 FROM ROBERT'S 151 SQ FT OR 10X181.2 FROM ROBERT'S ANTIQUES LIM ACREAGE .46 (D) LOT 128 ROLLING HILLS 0.165 AC WASHINGTON ST. 29X155X63X81X36X75 9.243 SQ FT NEW PCL C FOSTER ST FROM GEHRKEN LOT 74 110X300X110X300 ROLLING HILLS EST #3 LOT 59 WALNUT HILLS ADD. 50X250 ASHLANE JOHNSON LOT 58 WALNUT HILLS ADD. 50X250 ASHLANE JOHNSON LOT 60 WALNUT HILLS ADD. 250X50 ASHLANE JOHNSON LOT 60 WALNUT HILLS ADD. 250X50 ASHLANE JOHNSON LOT 60 WALNUT HILLS ADD. 250X50 ASHLANE JOHNSON UOT 75 WALNUT HILLS ADD. 250X50 ASHLANE JOHNSON UOT 128 WALNUT HILLS ADD. 250X50 ASHLANE JOHNSON	866.33 716.62 2109.58 714.82 6975.05 3889.86 280.61 97.93 1800.44 2931.94 269.79 114.79 460.48 308.23 284.94 449.58 295.71 1153.38 820.52 884.11 908.29 314.50 4118.39 871.56 237.64 2238.40
0000013767 0000013919 0000013911 0000013913 0000013914 0000013915 0000013916 0000014079 0000014212 0000014215 0000014216 0000014217 0000014217 0000014241 0000014252 0000014477 0000014478 0000014479 0000014480 0000014481 0000014483	MCKINNEY MARGARET J & NELSON OSCAR III & NELSON OSCAR III & NELSON OSCAR III ET UX PERKINS JILL C QUICK WANDA M RIDGEVIEW INVESTMENT RIDGEVIEW INVESTMENT RIDGEVIEW INVESTMENT RIDGEVIEW INVESTMENT RIDGEVIEW INVESTMENT RIDGEVIEW INVESTMENT ROOKSTOOL JANICE WHITT FORD RUDD JOY & ANDREW SWEET GRASS PROPERTIES LLC SWEET GRASS PROPERTIES	GBR RIVER NEAR CALDWELL 7.76 AC (FEE) FROM MCKINNEY WV S.L.S. RTE 33 ACREAGE 158.00 MIDLAND TRAIL HWY (FARM) ACREAGE 158.00 MIDLAND TRAIL HWY (RENTAL HSE) ACREAGE 27.775 RESIDUE OSCAR NELSON TRACT .56 AC HABERMAN (R/W) ACREAGE 1.50 (D) MUDDY CREEK MTN NELSON 10.00 AC (RSVY) MUDDY CREEK MT DAWKINS 10.00 AC (RSVY) MUDDY CREEK MT DAWKINS 55.14 AC RESIDUE FROM NELSON W SIDE OF BUNGERS MILL RD ACREAGE 2.00 (D) PERKINS LOT 7 SEC. 3 R.T 38/2 ACREAGE .41 (D) EAST SIDE 2.49 AC LESS OIL & GAS 435.20X249.73X351.60X182.65X 3.60 AC (FEE) ROAD STONEHENGE PARKWAY 59.87 AC RESIDUE LIMESTONE WOODS LIMITED 2.28 AC (FEE) NEW TRACT 2 STONEHENGE SUBDIVISION 7.60 AC (FEE) NEW TRACT 4 STONEHENGE SUBDIVISION ACREAGE .14 (D) LOT 13 SEC A LOT 1 OR 0.3457 AC SWEET GRASS MEADOWS PHASE 1 LOT 2 OR 0.4652 AC SWEET GRASS MEADOWS PHASE 1 LOT 3 OR 0.2743 AC SWEET GRASS MEADOWS PHASE 1 LOT 4 OR 0.4891 AC SWEET GRASS MEADOWS PHASE 1 LOT 5 OR 0.3362 AC SWEET GRASS MEADOWS PHASE 1 LOT 6 OR 0.3711 AC SWEET GRASS MEADOWS PHASE 1 LOT 7 OR 0.3893 AC SWEET GRASS MEADOWS PHASE 1 LOT 6 OR 0.3711 AC SWEET GRASS MEADOWS PHASE 1 LOT 7 OR 0.3893 AC SWEET GRASS MEADOWS PHASE 1 LOT 8 OR 0.3312 AC SWEET GRASS MEADOWS PHASE 1 LOT 8 OR 0.3312 AC SWEET GRASS MEADOWS PHASE 1 LOT 8 OR 0.3312 AC SWEET GRASS MEADOWS PHASE 1 LOT 8 OR 0.3312 AC SWEET GRASS MEADOWS PHASE 1 LOT 8 OR 0.3312 AC SWEET GRASS MEADOWS PHASE 1 LOT 8 OR 0.3710 AC SWEET GRASS MEADOWS PHASE 1 LOT 8 OR 0.3312 AC SWEET GRASS MEADOWS PHASE 1 LOT 8 OR 0.34740 AC	461.67 808.30 1123.70 173.01 71.28 71.92 294.94 587.80 2995.41 446.24 340.60 101.31 184.76 738.80 272.14 138.24 173.26 192.59 591.64 591.64 591.64 591.64 591.64 591.64	0000015817 0000015819 0000015820 0000015821 0000015863 0000015864 0000015943 0000015956 0000015975 0000016069 0000016070 0000016108 0000016115 0000016138 0000016161 0000016209 0000016355 0000016355 0000016370 0000016386	GUEST KERRY R ET AL GUNN BOBBIE J GUY B HOLDINGS LLC GUY B HOLDINGS LLC HAMILTON ROBERT A HAMILTON ROBERT A HAMILTON ROBERT A HINKLE DELTA M HIRT JOHN M HIRT JOHN M HODGE JAMES E & DEBRA L JOHNSON JERLEAN JOHNSON JERLEAN JOHNSON JERLEAN JOHNSON JERLEAN JOHNSON JERLEAN W JONES HELEN JONES PAUL R ET ALS JOST JOAN M KEYS LISA G KLAHOLD KEITH D & LEE KENNETH LEWIS MARGIE R & JAMES W MCCLUNG DEBRA P (SURV) MCCLUNG JENNIFER H MCCORMICK JOYCE M MCCORMICK MINDY W & BILLY G MCGUIRE WILLIAM PERRY	LOT 4-30975 SF RSVY MONTVUE DRIVE FROM SCOTT LOT 3-23743 SF RSVY MONTVUE DR LWSBG UNIT 121 0.04 AC BLCKBRD VILG FROM BLACKBIRD VILL LLC CHURCH ST., 3963 SQ FT & 15' ALLEY FROM PMM PROP INC 60X132 FT. (B) WASHINGTON STREET FROM PMM PROP INC WASHINGTON ST., U. S. 60 56.7X150.7 FROM ROBERT'S WASHINGTON ST., 30.5X56.7 U.S. 60 FROM ROBERT'S WASHINGTON ST., 30.5X56.7 U.S. 60 FROM ROBERT'S 151 SQ FT OR 10X181.2 FROM ROBERT'S ANTIQUES LIM ACREAGE .46 (D) LOT 128 ROLLING HILLS 0.165 AC WASHINGTON ST. 29X155X63X81X36X75 9,243 SQ FT NEW PCL C FOSTER ST FROM GEHRKEN LOT 74 110X300X110X300 ROLLING HILLS EST #3 LOT 59 WALNUT HILLS ADD. 50X250 ASHLANE JOHNSON LOT 58 WALNUT HILLS ADD. 50X250 ASHLANE JOHNSON LOT 60 WALNUT HILLS ADD. 250X50 ASHLANE JOHNSON 0.38 AC (CONS 2 TRACTS) GARDNER ST LEWISBURG GARDNER AVE 93X152 JONES LOT OR .43 A. (B) COURT & CHURCH ST SURV CLAUSE 1/2 OF LOT 4 OR 40X60 FEAMSTER RD ADD HAHN ST LOT 8 BLK 1 GARNER DETCH ADD 181.3X120.6X182.5X126.5 LOT & STRIP BASS COURT ST., LEWISBURG 70X165 RANDOLPH & LAFAYETTE 115X49 LT 24 & 25 BLK G CON 2 TRT 200X243X200X240 GDN HTS LOT 17 REDEEMED CERT 96-R-29 ACREAGE 112.694 CONS 8 TRCTS U.S. 219 COLEMAN DRIVE LOT 30, 31 & 9000 SF (CONS 3 TR) 93X200X193X90X100 12X68 FT STRIP FROM MCLAUGHLIN	866.33 716.62 2109.58 714.82 6975.05 3889.86 280.61 97.93 1800.44 2931.94 269.79 114.79 460.48 308.23 284.94 449.58 295.71 1153.38 820.52 884.11 908.29 314.50 4118.39 871.56 237.64 2238.40 1326.52 77.17
0000013767 0000013919 0000013911 0000013913 0000013914 0000013915 0000013916 0000014212 0000014214 0000014215 0000014217 0000014217 0000014217 000001427 000001427 0000014478 0000014478 0000014480 0000014483 0000014483	MCKINNEY MARGARET J & NELSON OSCAR III NELSON OSCAR III & NELSON OSCAR III & NELSON OSCAR III & NELSON OSCAR III ET UX PERKINS JILL C QUICK WANDA M RIDGEVIEW INVESTMENT RIDGEVIEW INVESTMENT RIDGEVIEW INVESTMENT RIDGEVIEW INVESTMENT RIDGEVIEW INVESTMENT ROOKSTOOL JANICE WHITT FORD RUDD JOY & ANDREW SWEET GRASS PROPERTIES LLC SWEET GRASS PROPERTIES	GBR RIVER NEÀR CALDWELL 7.76 AC (FEE) FROM MCKINNEY WV S.L.S. RTE 33 ACREAGE 158.00 MIDLAND TRAIL HWY (FARM) ACREAGE 158.00 MIDLAND TRAIL HWY (RENTAL HSE) ACREAGE 27.775 RESIDUE OSCAR NELSON TRACT .56 AC HABERMAN (R/W) ACREAGE 1.50 (D) MUDDY CREEK MTN NELSON 10.00 AC (RSVY) MUDDY CREEK MT DAWKINS 10.00 AC (RSVY) MUDDY CREEK MT DAWKINS 55.14 AC RESIDUE FROM NELSON W SIDE OF BUNGERS MILL RD ACREAGE 2.00 (D) PERKINS LOT 7 SEC. 3 R.T 38/2 ACREAGE .41 (D) EAST SIDE 2.49 AC LESS OIL & GAS 435.20X249.73X351.60X182.65X 3.60 AC (FEE) ROAD STONEHENGE PARKWAY 59.87 AC RESIDUE LIMESTONE WOODS LIMITED 2.28 AC (FEE) NEW TRACT 2 STONEHENGE SUBDIVISION 7.60 AC (FEE) NEW TRACT 2 STONEHENGE SUBDIVISION 7.60 AC (FEE) NEW TRACT 4 STONEHENGE SUBDIVISION ACREAGE .14 (D) LOT 13 SEC A LOT 1 OR 0.3457 AC SWEET GRASS MEADOWS PHASE 1 LOT 2 OR 0.4652 AC SWEET GRASS MEADOWS PHASE 1 LOT 3 OR 0.2743 AC SWEET GRASS MEADOWS PHASE 1 LOT 4 OR 0.4891 AC SWEET GRASS MEADOWS PHASE 1 LOT 5 OR 0.3362 AC SWEET GRASS MEADOWS PHASE 1 LOT 5 OR 0.3362 AC SWEET GRASS MEADOWS PHASE 1 LOT 6 OR 0.3711 AC SWEET GRASS MEADOWS PHASE 1 LOT 7 OR 0.3893 AC SWEET GRASS MEADOWS PHASE 1 LOT 7 OR 0.3893 AC SWEET GRASS MEADOWS PHASE 1 LOT 7 OR 0.3893 AC SWEET GRASS MEADOWS PHASE 1 LOT 7 OR 0.3893 AC SWEET GRASS MEADOWS PHASE 1 LOT 7 OR 0.3893 AC SWEET GRASS MEADOWS PHASE 1 LOT 8 OR 0.3711 AC SWEET GRASS MEADOWS PHASE 1 LOT 9 OR 0.4740 AC SWEET GRASS MEADOWS PHASE 1 LOT 9 OR 0.4740 AC SWEET GRASS MEADOWS PHASE 1 LOT 9 OR 0.4740 AC SWEET GRASS MEADOWS PHASE 1 LOT 10 OR 0.4740 AC	461.67 808.30 1123.70 173.01 71.28 71.92 294.94 587.80 2995.41 446.24 340.60 101.31 184.76 738.80 272.14 138.24 173.26 192.59 591.64 591.64 591.64 591.64 591.64 591.64 591.64	0000015817 0000015819 0000015820 0000015821 0000015863 0000015864 0000015956 0000015958 0000015975 0000016069 0000016096 0000016108 0000016115 0000016138 0000016161 0000016237 0000016355 0000016355 0000016368 0000016370 0000016370 0000016386 0000016406 0000016406	GUEST KERRY R ET AL GUNN BOBBIE J GUY B HOLDINGS LLC GUY B HOLDINGS LLC HAMILTON ROBERT A HAMILTON ROBERT A HAMILTON ROBERT A HINKLE DELTA M HIRT JOHN M HIRT JOHN M HODGE JAMES E & DEBRA L JOHNSON JERLEAN JOHNSON JERLEAN JOHNSON JERLEAN JOHNSON JERLEAN JOHNSON JERLEAN W JONES HELEN JONES PAUL R ET ALS JOST JOAN M KEYS LISA G KLAHOLD KEITH D & LEE KENNETH LEWIS MARGIE R & JAMES W MCCLUNG DEBRA P (SURV) MCCLUNG JENNIFER H MCCORMICK JOYCE M MCCORMICK MINDY W & BILLY G MCGUIRE WILLIAM PERRY MCLAUGHLIN PHILLIP JR & MESSIMER MOLLIE J	LOT 4-30975 SF RSVY MONTVUE DRIVE FROM SCOTT LOT 3-23743 SF RSVY MONTVUE DR LWSBG UNIT 121 0.04 AC BLCKBRD VILG FROM BLACKBIRD VILL LLC CHURCH ST., 3963 SQ FT & 15' ALLEY FROM PMM PROP INC 60X132 FT. (B) WASHINGTON STREET FROM PMM PROP INC WASHINGTON ST., U. S. 60 56.7X150.7 FROM ROBERT'S WASHINGTON ST., 30.5X56.7 U.S. 60 FROM ROBERT'S 151 SQ FT OR 10X181.2 FROM ROBERT'S ANTIQUES LIM ACREAGE .46 (D) LOT 128 ROLLING HILLS 0.165 AC WASHINGTON ST. 29X155X63X81X36X75 9.243 SQ FT NEW PCL C FOSTER ST FROM GEHRKEN LOT 74 110X300X110X300 ROLLING HILLS EST #3 LOT 59 WALNUT HILLS ADD. 50X250 ASHLANE JOHNSON LOT 58 WALNUT HILLS ADD. 50X250 ASHLANE JOHNSON LOT 60 WALNUT HILLS ADD. 50X250 ASHLANE JOHNSON LOT 58 WALNUT HILLS ADD. 50X250 ASHLANE JOHNSON L	866.33 716.62 2109.58 714.82 6975.05 3889.86 280.61 97.93 1800.44 2931.94 269.79 114.79 460.48 308.23 284.94 449.58 295.71 1153.38 820.52 884.11 908.29 314.50 4118.39 871.56 237.64 2238.40 1326.52 77.17 1234.42
0000013767 0000013919 0000013911 0000013913 0000013914 0000013915 0000013916 0000014212 0000014214 0000014215 0000014217 0000014217 0000014217 000001427 000001427 0000014478 0000014478 0000014480 0000014483 0000014483	MCKINNEY MARGARET J & NELSON OSCAR III NELSON OSCAR III & NELSON OSCAR III & NELSON OSCAR III & NELSON OSCAR III ET UX PERKINS JILL C QUICK WANDA M RIDGEVIEW INVESTMENT RIDGEVIEW INVESTMENT RIDGEVIEW INVESTMENT RIDGEVIEW INVESTMENT RIDGEVIEW INVESTMENT ROOKSTOOL JANICE WHITT FORD RUDD JOY & ANDREW SWEET GRASS PROPERTIES LLC SWEET GRASS PROPERTIES LLC	GBR RIVER NEÀR CALDWELL 7.76 AC (FEE) FROM MCKINNEY WV S.L.S. RTE 33 ACREAGE 158.00 MIDLAND TRAIL HWY (FARM) ACREAGE 158.00 MIDLAND TRAIL HWY (RENTAL HSE) ACREAGE 27.775 RESIDUE OSCAR NELSON TRACT .56 AC HABERMAN (R/W) ACREAGE 1.50 (D) MUDDY CREEK MTN NELSON 10.00 AC (RSVY) MUDDY CREEK MT DAWKINS 10.00 AC (RSVY) MUDDY CREEK MT DAWKINS 55.14 AC RESIDUE FROM NELSON W SIDE OF BUNGERS MILL RD ACREAGE 2.00 (D) PERKINS LOT 7 SEC. 3 R.T 38/2 ACREAGE .41 (D) EAST SIDE 2.49 AC LESS OIL & GAS 435.20X249.73X351.60X182.65X 3.60 AC (FEE) ROAD STONEHENGE PARKWAY 59.87 AC RESIDUE LIMESTONE WOODS LIMITED 2.28 AC (FEE) NEW TRACT 2 STONEHENGE SUBDIVISION 7.60 AC (FEE) NEW TRACT 4 STONEHENGE SUBDIVISION ACREAGE .14 (D) LOT 13 SEC A LOT 1 OR 0.3457 AC SWEET GRASS MEADOWS PHASE 1 LOT 2 OR 0.4652 AC SWEET GRASS MEADOWS PHASE 1 LOT 4 OR 0.3893 AC SWEET GRASS MEADOWS PHASE 1 LOT 5 OR 0.3312 AC SWEET GRASS MEADOWS PHASE 1 LOT 6 OR 0.3711 AC SWEET GRASS MEADOWS PHASE 1 LOT 7 OR 0.3893 AC SWEET GRASS MEADOWS PHASE 1 LOT 7 OR 0.3893 AC SWEET GRASS MEADOWS PHASE 1 LOT 7 OR 0.3893 AC SWEET GRASS MEADOWS PHASE 1 LOT 7 OR 0.3893 AC SWEET GRASS MEADOWS PHASE 1 LOT 8 OR 0.3312 AC SWEET GRASS MEADOWS PHASE 1 LOT 9 OR 0.4740 AC SWEET GRASS MEADOWS PHASE 1 LOT 9 OR 0.4740 AC SWEET GRASS MEADOWS PHASE 1 LOT 9 OR 0.4740 AC SWEET GRASS MEADOWS PHASE 1 LOT 9 OR 0.4740 AC SWEET GRASS MEADOWS PHASE 1 LOT 9 OR 0.4740 AC SWEET GRASS MEADOWS PHASE 1 LOT 9 OR 0.4740 AC SWEET GRASS MEADOWS PHASE 1 LOT 9 OR 0.4740 AC SWEET GRASS MEADOWS PHASE 1 LOT 9 OR 0.4740 AC SWEET GRASS MEADOWS PHASE 1 LOT 9 OR 0.4740 AC SWEET GRASS MEADOWS PHASE 1	461.67 808.30 1123.70 173.01 71.28 71.92 294.94 587.80 2995.41 446.24 340.60 101.31 184.76 738.80 272.14 138.24 173.26 192.59 591.64 591.64 591.64 591.64 591.64 591.64 591.64 591.64	0000015817 0000015819 0000015820 0000015821 0000015863 0000015864 0000015943 0000015956 0000015975 0000016069 0000016070 0000016108 0000016115 0000016138 0000016161 0000016209 0000016355 0000016355 0000016370 0000016386	GUEST KERRY R ET AL GUNN BOBBIE J GUY B HOLDINGS LLC GUY B HOLDINGS LLC HAMILTON ROBERT A HAMILTON ROBERT A HAMILTON ROBERT A HINKLE DELTA M HIRT JOHN M HIRT JOHN M HODGE JAMES E & DEBRA L JOHNSON JERLEAN JOHNSON JERLEAN JOHNSON JERLEAN JOHNSON JERLEAN JOHNSON JERLEAN W JONES HELEN JONES PAUL R ET ALS JOST JOAN M KEYS LISA G KLAHOLD KEITH D & LEE KENNETH LEWIS MARGIE R & JAMES W MCCLUNG DEBRA P (SURV) MCCLUNG JENNIFER H MCCORMICK JOYCE M MCCORMICK MINDY W & BILLY G MCGUIRE WILLIAM PERRY MCLAUGHLIN PHILLIP JR & MESSIMER MOLLIE J	LOT 4-30975 SF RSVY MONTVUE DRIVE FROM SCOTT LOT 3-23743 SF RSVY MONTVUE DR LWSBG UNIT 121 0.04 AC BLCKBRD VILG FROM BLACKBIRD VILL LLC CHURCH ST., 3963 SQ FT & 15' ALLEY FROM PMM PROP INC 60X132 FT. (B) WASHINGTON STREET FROM PMM PROP INC WASHINGTON ST., U. S. 60 56.7X150.7 FROM ROBERT'S WASHINGTON ST., 30.5X56.7 U.S. 60 FROM ROBERT'S 151 SQ FT OR 10X181.2 FROM ROBERT'S ANTIQUES LIM ACREAGE .46 (D) LOT 128 ROLLING HILLS 0.165 AC WASHINGTON ST. 29X155X63X81X36X75 9,243 SQ FT NEW PCL C FOSTER ST FROM GEHRKEN LOT 74 110X300X110X300 ROLLING HILLS EST #3 LOT 59 WALNUT HILLS ADD. 50X250 ASHLANE JOHNSON LOT 58 WALNUT HILLS ADD. 50X250 ASHLANE JOHNSON LOT 60 WALNUT HILLS ADD. 250X50 ASHLANE JOHNSON L	866.33 716.62 2109.58 714.82 6975.05 3889.86 280.61 97.93 1800.44 2931.94 269.79 114.79 460.48 308.23 284.94 449.58 295.71 1153.38 820.52 884.11 908.29 314.50 4118.39 871.56 237.64 2238.40 1326.52 77.17 1234.42

DELINOUE	NT TAX LIST			0000018795	DINGESS DAVID ARNOLD	1 A.	76.52
DISTRICT-1	10-LEWISBURG CORP continue PETRIE ALLEN (LE)	ed from previous page CON LTS17,18 & 1/2 LT16 BLK7	1043.36			BLENDEN ACREAGE .685 (D)	
	,	GRAHAM A 126X180X127X180			DRENNEN MICHELLE L	RIVER AVE., HINES, WV	411.68
	PIERCE SUZANNE	P/O LT 4 72.3X85X122.9X DAVIS ST. LWBG	931.71	0000018889	EDENFIELD SHANE M	ACREAGE .32 (C) CAVALLARO LOT 167 LESLIE S/D A, LESLIE,	306.48
0000016626	QUICK BRYAN SCOTT &	AC 132X139X108 CONS 2 PRCLS LOT 12 JUDYVILLE ROAD	1091.88	0000018919	ELAZALY SAID	AC 2.00 (D)(LOTS 5,6 (B). MEADOW RIVER FROM J&S	618.25
0000016712	REYNOLDS ETHAN	51.142 AC (FEE) US 219 N JEFFERSON STREET N	3208.32	0000018920	ELAZALY SAID	AC .43 OR PT LT 7 (B) MEADOW RIVER FROM MEADOWS	666.13
0000016730	RICHMOND JAMES S	ACREAGE 2.00 (D) N. SIDE RT 60 RICHMOND	650.35	0000018998	FEDERAL HOME LOAN	LOT 137 FROM EPPERSON	1905.27
0000016804	SAMS ORVILLE L	1.39 A	743.48	0000019034	FITZWATER HEATHER ET AL	. /	247.36
0000016805	SAMS ORVILLE L	(CYRUS) 0.70 RESIDUE PCL 108.2	444.38	0000019046	FLANAGAN JESSICA RYAN	LOT 25 LESLIE S/D A, ST RT 20, AC .44 OR 7,500 SQ FT(SURFACE	1167.59
0000016825	SCOTT GIRLONZA N &	(FEE) WASHINGTON ST W 0.509 A	3948.98	0000019081	FLESHMAN NORMAN L &	NORTH OF U.S. 60 FROM MCCLUNG CONS LOTS 23 & 36	319.08
0000016826	SCOTT GIRLONZA N &	U.S. 219 DUNAWAY 5.324 AC LOT 4 E-45 (FEE)	5321.03	0000019148	FREEMAN FERN	84X94X84X94 (C) LOT 32, LESLIE SUBDIV. A	266.93
0000016831	SCOTT ROY F & BONNIE J	JEFFERSON STREET N RT 219 0.56 AC. (CONS 2 TRACTS)	772.00			ST.RT.20(LOT 32 LESS 100 SF(B) AC 11.63 RSVY 3 TRACTS	968.95
	SEARS ROBERT M & BERNICE	LOTS 73 & 74 100X245X100X246	1309.66		GARDNER TRACI	SMOOT ROAD FROM MCCLUNG 0.554 ACRES KIEFFER RD	328.86
	TOLLIVER JAMES ET AL	OR 18350 SQ FT FROM GRUIA LOT 36 FEAMSTER RD. ADD.	401.37			FROM GARDNER	
		149X100X110 (1986)				LOT 61, LESLIE SUBDIV. A LESLIE, W.VA. 55X136X57X135	85.65
	TRIPLETT FREDA E & DONALD L	11,137 SQ FT (B) OAK ST.	205.83		GIBSON JACK E & MARY E	ACREAGE 1.49 (D) GIBSON ON BIG CLEAR CK RD KESSLER WV	277.35
0000017114	WARNER KENNETH C	LT 43 WILDWOOD ACRES CARPENTER 75X125 MONTUVE DR. LWSBG.	1416.24	0000019204	GILKESON STEPHANIE MAY	LOT 175, VALLEY AVE., RAINELLE, W.V. GILKESON	368.64
0000017142	WEYAND ROBYN RAE	50X75 LOT OR 3,749 SQ FT MAPLE ST. LEWISBURG	213.30	0000019206	GILKESON THOMAS L	240X200 OR 1.08 AC (4 TRACTS) LTS 144-147 VALLEY AVENUE LP	376.45
0000017214	WOODS JEFF C	OAK ST., 96X75 LEWISBURG TURNER	803.66	0000019211	GIROFALO BARBARA V (SURV)	ACREAGE 8.10 (D) (LEATHERMAN) WATERS OF LITTLE SEWELL CK AT	708.34
0000017215	WOODS JEFF C	WALNUT ST., 83X64 LEWISBURG (BROWN)	478.41		GLADWELL FRANCES GOLDEN BARBARA L	AC 8.40(D) BIG CLEAR CK W OF ACREAGE .14 (CONS 3 TRACTS)	176.93 286.48
	11-MEADOW BLUFF DISTRICT ADKINS ELIZABETH M &		231.70		(LIFE EST) GOLDEN BARBARA L	LOTS 11,13 & 15 BLOCK 5,GOLDEN ACREAGE .10 (C) GOLDEN	94.79
	RANDISAS ADKINS HAZEL	58X200X95X180 FROM ADKINS 110.37X204.68X110.34X200.78 OR	433.20		(LIFE EST)	LOT 10, BLOCK 5	94.79
		22,362 SQ FT RSVY HONAKER			GOLDEN BARBARA L (LIFE EST)	ACREAGE .10 (C) GOLDEN 75.21 LOT 12, BLOCK 5	
	ADKINS OWEN J (LIFE ESTATE)	MARFRANCE ROAD FROM ADKINS	219.97		GROSSL DALE H	0.91 AC (FEE) FROM MILLER BIG MOUNTAIN RD	469.05
0000017502	AKERS KAREN H &	27.45 AC (FEE) NEW TRACT 4 N. SIDE OF S.L.S. 60/32	573.38	0000019283	GUILLIAMS GLADYS ET AL	LOT 1 TROUT KEENER	85.65
0000017503	AKERS KAREN H &	6.88 AC (FEE) TRACT 1 JAMES RIVER KANAWHA TPK	93.04	0000019284	GUILLIAMS GLADYS NADINE (LIFE EST)	1 ACRE RUSSELLVILLE RD FROM KEENER	150.65
0000017517	ALLEN ORLAND OR SARAH		103.47	0000019285	GUILLIAMS SHERRY	.98A (D) W OF BIG MTN. RD. GUILLIAMS	780.73
0000017519	ALLEN SARAH ELIZABETH &		271.07	0000019308	GWINN THOMAS E & KATHY	ACREAGE 6.55 (D) FOX	226.27
0000017552	ANGLE GARNIE WOODROW JR	LOT 124 OR .19 AC (FEE)	126.07	0000019334	HALL PAUL RICHARD JR	E. SIDE OF WV SEC. RT. 24 AC 2.43 A. (B). SANDERS MEADOWN CROZIER RD. MCROSS	407.76
0000017554	ANGLE KENNETH J	LESLIE SUBDIVISION 1.272 A & R/W	454.38	0000019369	HAMRICK BRYAN A	MEADOW R., CROZIER RD., MCROSS CONS 6 LTS)AC 1.17(D)HAMRICK	110.23
0000017559		(ANGLE) PT LOT 12 LESS EXCEP BVNS HIL	407.76	0000019376	HAMRICK RAY N	LTS 38-40,47-49 CLEAR CK ADD LOT 211 VALLEY AVE.,	313.87
0000017587	LTD CO AYERS JANET	BOWMAN 0.49 AC & 20FT R/W LOTS 34-36 (CONS 3 TRACTS)	109.12	0000019382	HANNA JASON & SANDRA	RAINELLE, W.V. FROM KEENEY 0.99 AC CONS 2 PCLS	423.41
0000017588	AYERS JANET	0.44 AC, BELLBURN S/D WV LOTS 37 & 38 (CONS 2 TRACTS)	356.47	0000019384	HANSHAW JOSEPH & ANGELA	ON WV 20 RAINELLE ACREAGE 20 (C) LOT	24 95.21
	BAILEY WANDA L	0.31 AC, BELLBURN SUBDIV. LOTS 48-50 (CONS 3 TRACTS), CH	170.20		HANSHAW JOSEPH & ANGELA	BOGGS AVE 60X140X60X155	308.86
	BAILEY WANDA L	WANDA'S 1980 MH, ETC & GARAGE LOTS 48-50 (CONS 3 TRACTS), CH	153.46			BOGGS AVE 60X155X60X158	
		WOODRUM 1973 MH ON PP (1/2 LAN			HANSHAW JOSEPH & ANGELA	BOGGS AVE 60X178X60X187	116.52
	BEAVERS JEFFREY A & SHERRI L	LOT 11 CRICHTON S/D 1ST ST. & CRICHTON AVE., 60X90	245.62		HANSHAW JOSEPH & ANGELA	BOGGS AVE 60X157X60X124	108.69
		2.83 AC RSVY FROM MEADOWS E SIDE OF J R K T	447.75		HEASTER DARLENE G	LOT 48 68X100 SECOND STREET	83.05
0000017723	BENNETT ROBERT & DELORES	109.91 AC (CONS 4 TRACTS) ON STONEY RUN SLS 8 RT 8	1538.39	0000019494	HEDRICK FREDDIE W & DELORIS	ACREAGE 1.17 (D) N SIDE OF WV SLS 60/8	278.44
0000017724	BENNETT ROBERT G ET ALS	107.00 (D) ON STONEY CR. & SLS 8 SHAWVERS	504.25	0000019495		AC 25.648 A BEAVER CREEK USA/FHA	559.47
0000017953	BOYD MATTHEW A & REBEKAH L	ACREAGE .26 (C) FROM MCCLUNG LOT 16 W.V. RT. 20, RAINELLE	360.93	0000019496	HEDRICK FREDDIE W SR &	9.76 AC	145.64
0000017954	BOYD MATTHEW A &	ACREAGE .48 (C)FROM MCCLUNG	149.60	0000019853	DELORIS HOBBS JAMES A JR & ANNIE C		121.96
0000017961		LOT 15 W.V. RT. 20, RAINELLE 2.30 AC. (D) (1.21 AC MAPPED)	489.49	0000019872	HOLLIDAY ANDREW & TARRA	LOT 131 WV 20, RAINELLE, W.V. 0.767 AC & R/W(CONS 2 TRACTS)	484.27
0000017978	(LIFE ESTATE) BRACKENRIDGE JOSEPH	NEAR HINES, W.V. LOT 113 OR 0.27 AC	195.20	0000019945	HOWARD STEPHEN D &	1.3 MI. W./ INT. OF .RT.27 ACREAGE 0.50 LOTS 80 & 81 RSVY	475.57
0000018163	BRENTMOORE LLC	LESLIE S/D FROM BRACKENRIDGE LOT 63, LESLIE SUBDIV. A.	92.17	0000019946	HOWARD STEPHEN D &	1 PRCL W.V. RT. 20, RAINELLE 1049 SQ FT	79.13
0000018164	BRENTMOORE LLC	FROM WHITE/DEPUTY COMM .11 AC (D) 236X78X193X111	75.21	0000019966	HUGHART JULIAN R &	P/L 79 1.26 AC CONS 2 TRCTS (B)	402.75
0000018165	BRESENHAM MALENA L	LOT 79 RIVERSIDE ADD. MCROSS 4.55 AC (CONS 2 TRACTS)	333.44		MADONNA	US RT 60 HINES WV LTS 3,4,17 & 18 1.91 AC	214.75
	(SURV) BROWN MICHAEL	U.S. 60 LOT 10 MIDDLETOWN RUPERT WV	77.84		CRYSTAL R &	FAIRVIEW ADD. MCROSS	
		25X90 FROM DONAHOE/DEP COMM			HUNDLEY JEFFREY & NANCY	THOMAS	75.21
0000018263	BURDETTE BONNIE BURDETTE BONNIE	1.00 A DYER VERNON VANDALL JR MH/PP 1/2 A	89.13 133.26		HUNDLEY JEFFREY & NANCY	THOMAS	285.18
	BURNS AGNES (LIFE ESTATE)	FROM CONNARD	314.73	0000019976	HUNDLEY JEFFREY & NANCY	1/2 AC LESS UTILITY R/W FROM THOMAS	79.13
0000018340	CALES DARRELL K	TRUST LOT 3/4(B) 94X40X94X50	110.44	0000019977	HUNDLEY JEFFREY W & NANCY	1.944 A HUNDLEY	204.31
0000018341	CALES DARRELL K	TRUST LOT 108 HUGHART ADD TO E OF RAINELLE 110X125X50	90.87	0000019982		LOT 3 SUB A FR CROWE	582.50
0000018342	CALES DARRELL K	TRUST P/O LOT 113 HUGHART ADD TO E RAINELLE 119.75X82X63.33X38.75	111.74		HUNTER RAY	1/7 INT IN 14 A. HALL LOT 56 10TH ST. & HUGHART ST	75.21 329.52
0000018343	CALES DARRELL K	TRUST PT LOT 38 PUCKETT	84.36			RAINELLE 50X95	
0000018344	CALES DARRELL K	TRUST 0.269 AC OFF WV RT 60/32 NEAR	93.47		JENSEN RANDY D	RSVY 0.79 AC FROM SAYRE 125.30X194.39X131.69X190.91	181.93
0000018345	CALES DARRELL K	RAINELLE FROM SHAWVER TRUST 20 FT. STRIP	75.21	0000020173		0.67 AC BIVENS-FARNACK	2271.27
0000018351	CALES LOIS JEAN	FROM CALES AC48 (CONS 2 TRACTS)	290.83	0000020212	KELLAM VICKI FORBES	0.33 AC (FEE) PT LOTS 8 & 9 RESIDUE MIDLAND TRAIL W	76.52
	CALLISON THERESA ANN	LOTS 76 & 77 RT. 20 LOT 104 LESLIE S/D A MCCLUNG	323.00	0000020239	KESSLER CLARENCE JAMES		253.88
	CAMPBELL JOAN M	LESLIE, W.V. 90X115X105X65 12,967 SQ FT FROM NEAL	310.60	0000020243	KEVIN W HARPER NANCY	LOT 116 LESLIE S/D AM GNR FIN LESLIE W.V. 70X150X58X160	108.69
	CANALE TAMMY	WV S.L.S. RT 1 ANJEAN RD 0.29	101.31	0000020249	KINCAID DAVID	LOT 109X254 FT.	133.26
		ACREAGE .62 (D) LAUREL CK. MTN.		0000020255	KING CHARLOTTE L	CAMPBELL RD FROM SHAFFER LOT 56 BELLBURN S/D DUNCAN	208.23
	CANALE TAMMY D	ACREAGE 1.45 (C) 1.03 (D LAUREL CREEK MTN.CITIFINANCAL	713.78	0000020257	KING MARK A & PEGGY S	AVE BELLBURN 61X174 LOT 54 BELLBURN S/D JAMES AVE	174.33
	CANFIELD CARL EDWARD	AC.64 (D) (LOT 13 OR 0.64A (B) E.SIDE OF U.S. RT. 60 CANFIELE	77.84	0000020302	LEGG KAREN S ET ALS	BELLBURN WV 61X112 DUNCAN 132.857 AC (LEGG)	403.93
0000018399	CANFIELD CARL EDWARD	ACRE 0.76 (D)RSVY CANFIELD PT LT 14,15 HOME REALTY CO	241.49		LILLY ROBERT F II	CONS 2 TRACTS ACREAGE 9.827 (D)	961.34
0000018400	CANFIELD CARL EDWARD	1.13 AC P/O LOTS 14 & 15 CONS 2 TRTS HOME REALTY CO. AD	581.63		LILLY ROBERT F II	WV. 60/6 N. U.S. RT. 60 .61 AC (D) (CONS 2 TRAC)	911.12
0000018402	CANFIELD JOSHUA ET AL	CON LT21 &P/L22 ,1.90 AC HOME REALTY CO ADD	429.28		LOUDERMILK JAMES D JR	LTS 7 & 8 486 RIVERVIEW DR 0.23 AC M/L (FEE) (TROUT)	229.11
0000018436	CARTE JEFFREY F & DONNA JO		184.77			NICHOLAS ROAD W OF RUPERT	
0000018456	CASTILE LLC	LOT 9 CRICHTON S/D HENDRIX AVE., CRICHTON WV 50X90	92.17		LOWE VELMA & JERRY	LOT 23, BLK 8 (ROACH)	75.21
0000018457	CASTILE LLC	LOT 8 CRICHTON S/D CRICHTON	93.47		MANNING BRIAN K &	PT. OF LOT 5, FAIRVIEW SUBDIV. MCROSS 80X175X90X410XIRR	81.74
0000018459	CASTO PAMELA MCCLUNG	AVE., CRICHTON 65X90X50X95 ACREAGE .80 (CONS 2 TRACTS)	576.63		MARTIN CHARLES E	AC 1.50 A (B) HOLLAND W SIDE OF WV SLS 60/6 WV SLS	514.25
0000018510	CLARK ROGER DALE &	N. SIDE OF RT. 60, S. CRAWLEY ACREAGE .70 (D)	110.44		MARTIN CLAUDIA J	0.014 AC STRIP FROM MARTIN	75.21
0000018511	CLARK ROGER DALE &	LOT 42 HOME REALTY CO. ADD., N ACREAGE .64 (D)	106.52	0000020458	MARTIN KAYLA & ERIC K	LOTS 50-53 MAPLE GROVE S/D 172X171X160X128 CONS 4 TRTS	86.95
	COLLINS HERBERT H	LOT 43, HOME REALTY CO ADD., N 5 A	212.59	0000020479	MARTIN THOMAS DWAYNE	AC 1.078 RESIDUE (D) BOGGS CREEK 200 YDS. N. OF	240.19
	COLLINS HERBERT H	ODELL 5 A (1 AC HOMESITE & RENTAL H 405.14	/	0000020519	MCCLUNG CURTIS W	ACREAGE 1.30 (D) PLUMMER	307.35
		ODÈLL	10470	0000020540	MCCLUNG GAIL & JON	WATERS OF MEADOW RIVER .50 A (D) OR P/LOT 3	739.64
	CROOKSHANKS ARVEL L	31,145 SQ FT CROOKSHANKS	184.68	0000020563	MCCLUNG MICHAEL A	ORIENT HILL FROM WHISMAN ACREAGE 1.94 (D) FR RIPLEY	83.05
	CROOKSHANKS ARVEL L	31,145 SQ FT CROOKSHANKS	176.93	0000020564	MCCLUNG MICHAEL A (SURV)	WATERS OF MEADOW RIVER MCROSS LOT 77 RIVERSIDE ADD. MCROSS	1031.11
	CROOKSHANKS FAMILY	ACREAGE 8.90(D) GRIFFIN SE SIDE OF WV SECONDARY RT 24	90.44		MCCLUNG NANCY LOUISE	168X324X409X110XIRR FR RIPLEY .60 A	101.74
0000018671	CROOKSHANKS ROBERT D &	AC 81.00(D) S E SIDE OF WV RT 25 MEADOW R.	214.31		MCCOLL KIMBERLY	MCCLUNG LOT 25 QUINWOOD HTS ADD 2	406.46
0000018737	DAWSON MARY ESTATE	AC 7.70(D)W SIDE OF BLACK SEC.RT 8 (7.69A LESS 25'ST.(B)	737.68		MCGRAW BENJIMAN W &	40X87X110X87 (FROM WINDON) 12.25 AC	360.73
0000018738	DEAN CHAD A & CHRISTINA M	LOT 27 CRICHTON SD MCCLUNG AVE CRICHTON WV 80X90 FROM DEAN	645.09		WENDY MCMILLION BRENDA	GODDARD 2.69 AC RSVY PCLS 1,2, & 3	
0000018755	DEITZ CHARLES &	AC .69 (D) FROM ANGLE HOME REALTY CO. ADD., W. SIDE	131.29		MOMILLION DRENUA	U.S. RT. 60 300X435	1759.22
		TOTAL REALITE CO. ADD., W. SIDE		(5)		Continued on	next page

			LEC	ı A L			
	ENT TAX LIST 11-MEADOW BLUFF DISTRICT	continued from provious page		0000022069	THOMAS CHRISTIE ET AL	ACREAGE .19 (D) REDEEMED 12/00	75.21
	MCMILLION BRENDA J	0.165 AC (2 TRACTS)	489.93	0000022078	THOMAS LOWELL JR &	LOT 21, BLOCK 2, BIVENS ADD. 22.416 AC & MINERAL VALUES	1463.83
0000020667	MCMILLION DWAYNE & AMY	U.S. RT. 60 HART ACREAGE .10 (C)LEGG	328.64	0000022079	DARLA THOMAS LOWELL JR &	OWNER'S RESIDENCE 22.416 AC	625.10
		LOT 6 ,BLOCK 10			DARLA	MOTHER-IN-LAW'S RESIDENCE	
0000020668	MCMILLION DWAYNE & AMY	LOT 8, BLOCK 10 SOLD TO ST	95.21	0000022081	THOMAS LOWELL JR & DARLA J	AC .17 (C) (HARRIS) LOT 52 CIRCLE ST. & FIFTH ST.,	461.45
0000020669	MCMILLION FRANKLIN D & AMY	LOTS 37 & 38 (CONS 2 TRACTS) 100X150 / 0.32 AC, DOGWOOD ST.	452.10	0000022082	THOMAS LOWELL JR & DARLA J	AC .24 (C) (HARRIS) LOT 53 CIRCLE AVE., RAINELLE,	103.47
0000020689	MEADOWS ALVIN & VIRGINIA		77.03	0000022093	THOMAS ROBERT S & ROBIN L	1.10 A.	604.23
0000020710	MEADOWS VIRGINIA & ALVIN	ACREAGE 7.09 (D)	98.31	0000022112	THORNTON KIMBERLY D	DEITZ AC.13.69(D)(CO LTS 271&272	331.03
0000020711	(LIFE ESTATE) MEADOWS VIRGINIA & LINDA	AT CRAWLEY LYING ON THE W. 1.24 AC. (2 TRACTS)	200.15	0000022173	TREADWAY GLENDON WAYNE	RR AVE LILLY PARK AD 30.80 AC (FEE) FROM TREADWAY	275.61
	(LIFE ESTATE)	W. SIDE OF U.S. 60, CRAWLEY 4.742 AC (SURFACE) OFF RT 60	323.00			COLD HOLLOW ROAD	351.04
		FOOT BIVENS HILL FROM HOLLIDAY			TREMBLAY JOHN & FUNK RAY	WATERS OF MEADOW RIVER	
0000020820		2.0 AC (1 A HS AND MH ON CD 1) FROM MURPHY	392.22	0000022338	VESTAL DAVID WILLIAM	& 0.16 OR 6842 SQ FT FROM VESTAL	93.47
	NELSON ELIZABETH J NEWMAN WAYNE E &	AC 8.40(D) BIG CLEAR CK W OF AC 1.00 (D) MILL CREEK 210X210	176.93 272.80	0000022350	VIPPERMAN ANNAGAIL M	LOT 131 & .93 = 1.49 AC SURFACE ONLY CONS 2 TRCT	968.95
	JACQUELINE	JIM WALTER INC/REDEEMED FR ST		0000022378	WALKUP DELFORD & SANDRA	1.65 AC (2 TRACTS)	154.54
0000021041		LOT 50 QUINWOOD HTS ADD 4TH ST QUINWOOD WV 97X92X87X97	261.71	0000022386	WALKUP JAMES ROY SR &	E OF BIG CLEAR CR AT THE END ACREAGE 2.30 (D)	452.75
0000021072	NUTTER RODNEY DON & NANCY B	ACREAGE 5.00 (D)SOLTES HICKORT FLAT TR. #9	137.81	0000022390	LORAINE WALKUP PATRICIA (LF ES)	HILLTOP LANE CHARMCO ACREAGE 19.40 (D)	463.73
0000021078	OCHELTREE KEVIN &	1.87 (D)OCHELTREE	455.85		` '	WV RT 22 150' E OF INT OF	
0000021079	MARSHA KAY OCHELTREE KEVIN R &	W SIDE OF WV SLS 60/5 4.52 AC SURFACE ONLY	427.55	0000022432	WAY BRANDY	LOT 114 OR .31 AC (FEE) LESLIE SUBDIVISION RD	329.52
0000021089		FROM HOLLIDAY 0.26 A WESTVACO CORP	98.69	0000022702	WHITE TIMOTHY W & CRYSTAL L	3.28 AC SMITH	419.50
0000021094		NANCY AVE P/O LOT 62 QUINWOOD HTS ADD	778.34	0000022706	WHITEWATER RESOURCES LLC	780.00 AC COAL ONLY FROM HEARTWOOD FORESTLAND	80.22
		4TH ST QUINWOOD WV		0000022720	WICKLINE LACY EUGENE &	2.00 AC	111.74
0000021122		AC .94 (D) FROM SHATLEY LOT 129 S SIDE OF US RT 60	811.60	0000022760	WILSON BETTY L	TRACT 2 ACREAGE .83 (D)	536.86
0000021123		AC 1.08 (D) FROM SHATLEY LOT 130 S SIDE OF US RT 60	505.55	0000022764	WILSON LARRY	LOT 93 FROM STOVER 1.52 A	225.19
0000021124	OSBORNE CATINA NACOLE	0.844 RSVY OR PARCEL A	549.46			CARTE	
0000021196	PATTERSON EDWIN CURTIS	N SIDE OF US RT 60 HINES .027 A	75.21		WOLFE LESTER ET AL	ACREAGE .70 (D) (GIBSON) P/O LOT 10 YOAKUM EST. E. OF	410.36
		SAUNDERS 1.47 A.	175.63	0000022814	WOLFORD ELMER	1.58 A. SMITH	244.55
		MEADOWS	318.21	0000023071	YEAGER ROTHER & ETHEL	ACREAGE .08 (C)	90.87
		LOT 32 MARFRANCE WV, MARFRANCE ROAD 50X141 BANKERS TRUST CO		0000023080	YONEY JOHNATHAN &	LOT 39, ANJEAN 17,292.10 SQ FT	427.32
0000021204		LOT 32 MARFRANCE WV, MARFRANCE ROAD 50X141 BANKERS TRUST CO	337.74	0000023082	NICOLE YONEY JONATHAN M &	(PITSENBARGER) PT LT 25, & P/LTS 26 OR	711.18
0000021205		LOT 31 MARFRANCE RD, MARFRANCE WV 50X141 FROM WITHROW	174.86		NICOLE L	0.73 AC (CONS 3 TRACTS) AC .10 (D) (LOT 2, B3 (B).	87.25
0000021206		LOT 31 MARFRANCE RD, MARFRANCE	167.38		ET AL	LOT BLOCK 3, RT. 60 CHARMCO	01.23
0000021211	PAYNE RICHARD A & JOYCE S		134.17		12-QUINWOOD CORPORATIO: ADKINS LINDA G & MARK	LOT 7 CITY NATIONAL	437.01
0000021216		MARFRANCE 100X140 AC 0.48A & R/W (B).	149.57	0000023570	BEAVERS DAVID JR & TERRI	QUINWOOD HTS. ADD. 0.95 MCKENZIE ADD	1038.35
		71X334X85X340 FROM BAYVIEW AC .19 (C) FROM NELSON)	328.22		DAVIS THOMAS & ANNA	43X130X40X133 (NUTTER) CONS P/L 9 & LT 8 BLK K	526.58
		LOT 96 OSBORNE DRIVE,				16X72X49X88 LITTLEPAGE DR	89.74
		AC .19 (C) (NELSON) LOT 95, OSBORNE DRIVE,	103.90		DAVIS THOMAS & ANNA	CONS P/L 6 & LT 7A BLK K 27X55X31X68 LITTLEPAGE DR	
0000021225		AC .19 (C) (NELSON) LOT 94, OSBORNE DRIVE	77.84	0000023632	DAVIS THOMAS (SURV)	CONS LTS 3,4 & 4A BLK N WV RT 20 QUINWOOD	424.51
0000021256		AC16 (CONS 2 TRACTS) LOT 153 & 1/2 LOT 152,	218.67	0000023638	GEORGE PATTY (LIFE EST)	LOTS 15-20 BLK C CONS 6 PRCLS 165X100 GEORGE (PATTYS RES.)	77.82
0000021271	PHILLIPS KEVIN W & PAULA R		643.88	0000023661	JOHNSON BEN LEWIS &	LOTS 2 & 3, BLK 3 & LOT 2A (CON 3 TRACTS) DIETZ ADD.	182.60
0000021291	PIERCY BRIAN S	AC 15.00 (D) FROM HUNDLEY	792.67	0000023679	LIVELY TONYA A	LTS 5 & 6 BLK M CONS OF 2 LTS	475.67
0000021309	POSTEN SAMANTHA	N. SIDE OF WV. SEC. RT. 60/8 1.80 AC	618.59	0000023683	LUNSFORD CHARLES E &	LITTLEPAGE DR SURFACE ONLY ACREAGE 2.00 OR 296X352X300X38	529.00
0000021341		FROM POSTEN 2.34 A	223.24	0000023706	NOTTINGHAM BRUCE K ET AL	0 CONS 3 PRCLS HOME DR LOT 1 LIVELY	281.93
0000021364		CARTE ACREAGE 14.27 (D)	266.93	0000023732	QUINWOOD EMERGENCY	QUINWOOD HTS. ADD. LT 48 BLK N 58X73.5X89.5	97.08
		MEADOW RIVER LESS PIPELINE R/W			AMBULANCE	RT 20 QUINWOOD BK LT 4B	
		2.72 AC OR (2A 31,373 SF (B) MEADOW RIV LESS PIPELINE R/W	170.41		QUINWOOD EMERGENCY AMBULANCE	LT 48 BLK N 58X73.5X89.5 RT 20 QUINWOOD BK LT 4B	96.50
0000021366		AC 3.00 (D) (3 A., R/W (B). MEADOW RIVER MCROSS, W.V.	180.85			ACREAGE 1.35 (D) REDEEMED 55-9 65 LT 7 BK LOT 2 FROM NICHOLS	330.88
0000021513		1.012 AC MCKENZIE	90.87		13-RAINELLE CORPORATION ADKINS ERIC & NICKY	50X100X50X100 0R .11 AC. (D)	263.42
0000021552	RIPLEY PATRICIA	1.4 A. HAMONS	145.65		ADKINS MICHAEL ET UX	GRB AVE LT 35 RAINELLE ACREAGE .11 (D) (REDDEN)	434.28
0000021558	ROBERTS AARON	1.04 AC (CONS 3 TR)FR WILLIAMS	244.32			GBR AVE LT 19 RAINELLE	
0000021601	RODRIQUE ROSEL FELICITAS	LTS 68, 69 & 70 DEEGANS ST 1 3/4 A.	297.57		BARKER DENVER L SR	LT 6 BLK 1 W SIDE SURBAUGH ADD 11TH ST 50X110X70X94	636.84
0000021645		DUNBAR ACREAGE 1.84 RSVY PER PLAT 466	136.51	0000023964	BLACKBURN JEFFERY L II	LT 64 BLK 29 LEVELTON LAND & IMPROVE CO 2ND ST 50X94 RAINELL	470.91
0000021646		/745 FEAMSTER ROAD RUPERT AC .92 RSVY PER PLAT 466/745	96.95	0000023990	BRADLEY GARY W ET UX	LOTS 5 & 162 12TH STREET 102X120X80X126 GWINN	262.86
	IMPROVEMENT	E OF RUPERT N OF RT 60 SURV CL		0000024029	BROWNING WILLIAM ROBERT	LOTS 3 & 4 (CONS 2 TRACTS)	159.75
	IMPROVEMENT CO	47.51 AC MIDLAND TRAIL W & FEAMSTER RD	385.60	0000024067	CANTERBURY RICHARD DALE		387.84
0000021662		21.514 AC KESSLER W OF SLS N OF RUPERT LTS 6-19&P/L 4,5,	1 445.59	0000024068	ET UX CANTERBURY RICHARD DALE	LOCUST ST & N SEWELL ST RAINEL ACREAGE .12 (D) HANNA	413.96
0000021663		P/O LOT 20 ,21,22,23 OF SLS 1 N/ RUPERT 4 TRACTS(CRANE)	103.90	0000024076	ET UX CARPENTER LONNIE A ET UX	LOCUST ST & N SEWELL ST RAINEL	115.61
0000021664	SAMS BROTHERS INC	ACREAGE 2.10 (D) LTS 1,2,3 (3	201.72		CASTLE FRANKIE LEE	1283 SQ FT FROM GILBERT	112.34
0000021727		TRCTS)KESSLER W OF SLS 1 N OF ACREAGE 4.76 (D) (FINLEY)	224.97	0000024121	CLINE BONNIE J ET VIR	30.83'X40.0'X27.0'X55.83' ACREAGE .10 (D) (LIVELY)	631.01
		S SIDE OF WV RT 25 NEAR ACREAGE .06 (D) FROM BOWLES	95.21		CLINE JEFFREY ET UX	S SIDE COTTONWOOD PLCE LT 70 ACREAGE .10 (D) (HANSON)	638.91
		FAIRVIEW ADD. PT. OF LOT 10	99.12			LOCUST ST LT 84 RAINELLÉ	
	` /	LTS 44,45 & 46 CONS 4 TRTS BELLBURN SD/SECOND ST			CLINE JEFFREY L & BONNIE J	US RT 60 LT 5 KANAWHA AVE	878.13
		ACREAGE .50 (D) FROM CRANE W. OF U.S. RT. 60 N. SAM BLACK	420.14		CLINE JEFFREY L ET UX	BLK 27 MAIN ST RAINELLE 30X85 (PAULEY)	704.06
0000021839		CONS P/L 3 & P/LTS 4 RIVRVEW ADD 100X173X100X200 OR	148.68	0000024149	CROWE DAVID W & TIFFANY J	LT 1361 HIGHLAND ADD OHIO AVE RAINELLE 50X125	819.47
0000021866	SOUTH FORK COAL COMPANY		6706.40	0000024167	DAY BRIAN & PEARL	LT 13 BLK 21 LEVELTON LAND & IMPROVE CO 5TH ST 50X94 RAINELL	452.77
0000021906	SPURLOCK RONALD	CONS 1/2 LT 218,219 LILLY PK	144.35	0000024168	DAY BRIAN & PEARL	LT 12 BLK 21 5TH ST RAINELLE	100.96
0000021944	STIGLER DAVID MATTHEW JR		152.16	0000024211	DURHAM HALEY NICOLE	50X94 FROM HATFIELD ACREAGE .09 (D)	363.19
0000021948		ORIENT HILL STAT. CHARMCO 29.33 A. 23 A(C)	265.61		FEDERAL NATIONAL	FAYETTE AVE LT 119 RAINELLE LTS 64 & 65 8TH ST RAINELLE	159.82
		FROM DRENNEN			MORTGAGE	THOMPSON 95.05X88.02X93.31X88	
	SURBAUGH JAMES & KATHY		322.56 277.80		FOLEY ELSIE	1/2 LOT 11 50X62.5 FIRST ST FROM RHODES	392.52
0000021992	TALBOTT HEATHER RENEE	S. SIDE OF WV. RT. 24/2 OF ACREAGE .20 (D) THOMAS	221.27	0000024314	GIPSON AMANDA	LT 121 E RAINELLE S/D 10TH ST RAINELLE 50X94	517.93
0000022004		US 60 N SIDE OF US RT 60	1675.31	0000024328	GRAY WILLIAM R ET UX	ACREAGE .11 (D)BK LOT 57 US RT 60 KANAWHA AVE	636.84
	TAYLOR FREDERICK J ET UX	5.50 AC RSVY LESS R/W TO WVDOH PRINCESS POLLYANNA COAL CO INC	106.52	0000024330	GREENBRIER DAIRY LLC	LT 20 BLK 9 8TH ST RAINELLE 50X94 FROM NUTTER	216.83
0000022024	TAYLOR NATHAN & CYNDI	1.059 AC FROM JONES ROCKCLIFF ROAD	80.44	0000024331	GREENBRIER DAIRY LLC	LT 21 BLK 9 8TH ST RAINELLE 50X94 FROM NUTTER	125.61
0000022025	TAYLOR NATHAN J &	1.79 AC CONS 3 TRACTS	1022.18	0000024340	GRUBB JASON &	LOT 5 & PT 4 (CONS 2 TRACTS)	479.66
0000022039	TERRY J R	S SIDE OF WV SECONDARY RT. 8, AC .20 (D) (PT LOT 2 (B).	510.34		HALL ROBERT L	RAINELLE 75X215X75X230 0.60 A BENNETT	959.89
0000022040		LOT 2 RIVERVIEW ADD. AC .09 (C) KING REDEEMED	268.22	0000024350	HALL ROBERT L & NORMA J	0.191 AC (FEE) PENNSYLVANIA AVE (DITCH)	78.14
		LOT 42, AT INT. OF WATTS AVE. AC .09 (C) KING REDEEMED	283.78	0000024371	HARRIS ROGER DALE	CONS LTS 97 & 98 LOCUST ST RAINELLE 87.03X96.76X87X96.76	589.60
		LOT 42, AT INT. OF WATTS AVE.		0000024440	HUTSENPILLER JOHN	LOT 4 OR 0.152 AC (FEE)	486.98
		ACREAGE .02 (C) PART OF LOT 42, CHARMCO HGTS S	85.21	0000024463	KEATON ROBIN &	GRACE VILLAGE CHESTNUT ST LT 15 BLK 25 3RD ST/BK=LOT 15	494.32
		ACREAGE .02 (C) PART OF LOT 42, CHARMCO HGTS S	85.68	0000024488	LILLY ROBERT F II ET AL	50X94 FROM APP SERV PROJ 2ND ST & KANAWHA TURNPIKE RAIN	850.44
0000022044	TERRY JAMES & MILDRED	ACREAGE .13 (C) CARR LOT 41 CHARMCO HEIGHTS SUB	79.13			ELLE 113X40X90X9582X55X63X95 UNIT 2 OR 2281 SQ FT	3148.69
0000022045	TERRY JAMES & MILDRED	ACREAGE .13 (C) CARR LOT 41 CHARMCO HEIGHTS SUB	79.90		LYTLE STEPHEN & STEPHANIE	FROM ALLEN	534.22
0000022064	THOMAS CHRISTIE ET AL	ACREAGE .12 (D) REDEEMED 12/00	75.21			W SIDE OF LOCUST	
0000022065	THOMAS CHRISTIE ET AL	LOT 12, BLOCK 2, BIVENS ADD. ACREAGE .13(D) REDEEMED 12/00	75.21		MEADOW VALLEY COMPANY	31X75 OR 0.05 AC RAINELLE	104.45
0000022066		LOT 13, BLOCK 2, BIVENS ADD. ACREAGE .09 (D) REDEEMED 12/00	75.21	0000024596	NEAL MINNIE L	LOTS 144 & 145 (CONS 2 TRACTS) 12TH ST, RAINELLE	379.21
		LOT 14, BLOCK 2, BIVENS ADD. ACREAGE .12 (D) REDEEMED 12/00	402.55	0000024613	NUTTER WESLEY TRAVIS	LT 11 BLK 25 LEVELTON LAND & IMPROVE CO 4TH ST 50X94	115.61
		LOT 19, BLOCK 2, BIVENS ADD. ACREAGE .13(D)REDEEMED 12/00	75.21	0000024614	NUTTER WESLEY TRAVIS	LT 10 BLK 25 LEVELTON LAND & IMPROVE CO 50X94	115.61
. 5550022000		LOT 20, BLOCK 2, BIVENS ADD.	, J.21	(6)		Continued on	next page

				JAL			
	NT TAX LIST 13-RAINELLE CORPORATION	continued from previous page		0000026043	OBRIEN DOROTHY (SURV)	LTS 38 & 39 160X160 CONS OF 2 TRCTS OBRIEN ADDN RONCEVERTE	116.57
0000024615	NUTTER WESLEY TRAVIS	LT 9 BLK 25 SURFACE ONLY LEVELTON LAND & IMPROVE CO	123.76	0000026045	OBRIEN KURT P	0.277 AC OR 12,066 SQ FT(FEE) WV STATE RT 63 VOSS	750.65
0000024616	NUTTER WESLEY TRAVIS	LT 8 BLK 25 LEVELTON LAND & IMPROVE CO 4TH ST 50X94 RAINELLE	491.87	0000026075	PENNYMAC LOAN SERVICES LLC		1332.04
0000024649	PHILLIPS BERTHA KAREN	0.287 AC 15TH STREET FROM PHILLIPS	97.69	0000026076	PERKINS MICHAEL E	3.3123 AC RSVY HIGHLAND TRAIL FORMERLY P/O M19P27 FT SPRGS	100.46
0000024662	RAINELLE REAL ESTATE INC	LT 19 BLK 21 4TH ST RAINELLE 50X94 LOCKHART	81.41	0000026131	QUICK JERRY D & DRAMA	LR 39 W GBR AVE 50X100 HANCOCK	537.81
0000024664	RAWLINGS M TODD & RENA G	LT 1501 HIGHLAND ADD OHIO AVE	158.42	0000026143	RATLIFF GLENVILLE W &	LT 7 VIRJEWLEENDA 100X87X40X61 330.4	47
0000024665	RAWLINGS M TODD & RENA G	RAINELLE FROM MTNEER INV LT 1503 HIGHLAND ADD OHIO AVE	166.55	0000026160	CARMEN L RET HOLDINGS LLC	X85 RT 63 LT 59 W 50X99 GBR AVE	1190.54
0000024666	RAWLINGS M TODD & RENA G	RAINELLE FROM MTNEER INVEST LT 1505 HIGHLAND ADD OHIO AVE	166.55	0000026161	REYES INEZ L & JESUS M	FROM TURNER LT 57 46X100X45X100 POCAHONTAS	601.70
0000024667	RAWLINGS M TODD & RENA G	RAINELLE 300X125 LT 1507 HIGHLAND ADD OHIO AVE	166.55	0000026162	REYES INEZ L & JESUS M	AVE LESS STRIP FROM WALTON W 1/2 LT 55 25X100 POCAHONTAS	107.17
0000024668	RAWLINGS M TODD & RENA G	RAINELLE FROM MTNEER INVEST LT 1509 HIGHLAND ADD OHIO AVE	166.55	0000026163	REYES JESUS & INEZ	AVENUE FROM WALTON LOTS 56 & 58 (CONS 2 TRACTS)	1003.22
		RAINELLE FROM MTNEER INVEST LT 1511 HIGHLAND ADD OHIO AVE	1073.82		REYNOLDS DOUGLAS A &	90X105X93X100 RONC AVE 1/2 LT 24 WEST & 3RD ST BAKER	421.38
		RAINELLE FROM MTNEER INVEST WV AVE & 15TH ST RAINELLE	01.41		RHODES RAYMOND	90X50 WEST & THIRD ST P/O LOT 42 RSVY	97.93
	ROBBINS TERRY & AMANDA	20X97X99 BK LOT 20 1/2X82 ETC	490.25		RHODES RAYMOND	27X100X27X100 P/O LOT 42 RSVY	99.44
		GRACE VILLAGE CHESTNUT ST				27X100X27X100	
	AFFAIRS	CONS LTS 58,59 & 60 SEC 28 150X94 2ND STREET	288.95		RHODES RAYMOND	LT 44 MAIN ST 50X65 RONC FROM ABSHER	116.60
0000024774	STANLEY CENDLELYN	ACREAGE .14 (D) FROM RUDD LT 13 & 14 US RT 60 KANAWHA AV	890.92	0000026175	RHODES RAYMOND	LT 44 MAIN ST 50X65 RONC FROM ABSHER	116.57
0000024830	TUCKER SHARLENE	ACREAGE .14 (D) 5 LT 9 & 10 US RT 60 KANAWHA AVE	87.98	0000026176	RHODES RAYMOND	LT 44A MAIN ST 35X50 RONC FROM STOVER	108.88
0000024837	VANDALL DORIS J (SURV)	CONS LTS 11,12 & 13 BLK 10 8TH ST HORTON AVE RAINELLE WV	143.85	0000026177	RHODES RAYMOND	LT 44A MAIN ST 35X50 RONC FROM STOVER	107.62
0000024839	VANDALL KEVIN C & MOLLY		405.63	0000026178	RHODES RAYMOND	P/O LT 41 E CHESTNUT ST 27X40X15X35X10X100 OR 14305 SF	99.71
0000024855	VIERS DONETTA L	ACREAGE .11 (D) VIERS	397.04	0000026179	RHODES RAYMOND	P/O LT 41 E CHESTNUT ST	101.38
0000024937	WORKMAN CENDLELYN	LT 125 POPLAR ST RAINELLE LT 135 CHERRY ST RAINELLE	794.82	0000026180	RHODES RAYMOND	27X40X15X35X10X100 OR 14305 SF 10 X 25 RSVY	86.13
0000024943	WORKMAN CENDLELYN	50X100 FROM FARREN LT 4 BLK 7 W SIDE OF 10TH ST	581.46	0000026181	RHODES RAYMOND	E CHESTNUT ST 10 X 25 RSVY	87.50
0000024944	WORKMAN CENDLELYN	RAINELLE 55SX83SX50X90S LOTS 52 & 53 (CONS 2 TRACTS)	1058.69	0000026235	SCOTT HENRY PAUL JR	E CHESTNUT ST (CONS 2 PCLS) LOT 67	820.52
0000024973	WRIGHT ROGER & KIMBERLY	88X94, FROM HAYES LT 8 BLK 1 BOGGS S/D RAINELLE	462.56	0000026269	SIMPSON VENRIS S &	0.67 AC FR CAMPBELL LT 13B 50X190	593.34
	14-RONCEVERTE CORPORATI	65X90 FROM HICKS			STEVENS ANDREW W &	OF WV RONC (LOT 13 (B). LTS 23 & 24 N OF POCAHON AVE	496.31
	AMBLER GARY M & SHARON R	LT 73A EDGAR AVE 55X225	87.93		GLORIA A	& E OF WALNUT ST	
0000025254	ARBAUGH WILLIAM E &	(PART OF 0.75 A (B). LT 57 WALKER ST	206.74			LOT 1 OR 50X107 OR 0.12 AC CORNER OF WALNUT & POCAHONTAS	1726.11
0000025279	BAKER JAMES A	485X100X500X100 RONC LTS 9 & 10 BLK 10 WALNUT HILL	826.93		VANCE MIKE	LOTS 85 , 87, 89 & 91 200X100	396.89
0000025287	BAKER ROBERT P &	ADD 100X100 CONS 2 PRCLS LOT 33,34,35,36,37,38 150X200	1059.79		WALTON EDWARD & SANDRA WILMER NATHAN R	LT 33 E 50X90 GBR AVE	163.14 80.76
	BENNETT ALAN KEITH	W MAIN ST, RONC FROM BAKER LT 31 E POCAHONTAS AVE 50X100	580.49	0000026461	WILMER NATHAN R	FROM CHRIST TEMPLE CHURCH LT 35 GBR AVE 50X90	381.68
		FROM GESSIE LT 8 BLK F FRANKFORD RD E 45X1	77.17		WILMER RENEE A	OLD FORT INC LT 26 40.5X133X40X135 WALKER ST	80.76
	TRESSIA N	00C40X110 TALBOTT LT 7 FRANKFORD RD 97X130X107X1	1037.26		WILMER RENEE A	MCKENNEY P/O LT 27 40.5X135X40X140 WALKER	458.70
		45 RONCERVERTE TALBOTT				ST MCKENNEY	438.70
	BOBBITT JAMES L	P/O LT 1 OR 0.426 AC (RSVY) (BOBBITT)	583.47		15-RUPERT CORPORATION ANDERSON J MICHAEL ET UX		1831.29
0000025343	BOBBITT JAMES LEE	P/O LT 1 OR 0.574 AC (RSVY) GREENBRIER AVE	103.30	0000026754	BENNETT ROBERT G &	MCCLUNG AVE., RUPERT 0.285 AC RSVY	1093.14
0000025364	BOWYER RUSSELL M	LOT 23 URBAN PROPERTIES, INC.	473.02	0000026765	BOOTHE JACOB & SHANNON	2 TRACTS FROM JOHNSON PEAR CLARK ST. & R.R., RUPERT	182.38
0000025365	BOWYER RUSSELL M	LOT 23 URBAN PROPERTIES, INC.	496.42	0000026793	BURKHOLDER ROBERT A &	124X230X193 (12,068 SQ FT.(B). 6200 SQ FT	353.07
	BROWN GEORGE H BROWN JANICE R ET AL	BEECH ST 82X182X72X172 MAIN ST EXTENSION 100X122	91.50 588.56		COHENOUR DALE L & DONNA J	TAYLOR	838.82
	BROWN OZELLA G	(E 1/2 LOT 1 (B). ALLEN BEECH ST 100X72X100X60 RONC	460.78			& C & O RAILROAD	
		(50X100 FT (B). BROWN			CURRENCE DIANNA	LOTS 9 & 10, BLK 21, SEC. 1 (CONS 2 TRACTS) 50X125 GBR ST	538.29
	BRUNO BRUCE W &	87.59 X 72.36 X 86.14 X 73.38 LONGANACRE	241.97			LOT 31, BLOCK 5, SEC. 2 25X125 POCAHONTAS ST., RUPERT	233.44
0000025389	BRUNO BRUCE W &	87.59 X 73.38 X 88.80 X 74.43 LONGANACRE	1108.90	0000026900	CURRENCE THERESA K	LOT 32, BLOCK 5, SEC. 2 25X125 POCAHONTAS ST., RUPERT	99.31
0000025415	CAMPSITE LLC LT 51 &	P/L 53 POCAHONTAS AVE 62X143X70X150 CONS 2 PRCLS	468.15	0000026925	DORSEY DOROTHY JEAN ESTATE	ACREAGE 2.10 (D) BIG MTN. (CROOKSHANKS)	89.55
0000025420	CARPENTER THOMAS	PT LOT 59 30X80 EDGAR AVE FROM FRY	727.38	0000026928	DORSEY WILLIS & LISA	LOT 9 BLOCK 1 SHAFERS ADD. RUPERT 50X213.5X50X	551.54
0000025432	CASTILE LLC	LT 9A BLK C E GBR AVE 50X75X50 X60 CEDAR STREET	539.31	0000026957	FOLEY CHRISTOPHER B &	1.00 AC MARRINAN	698.73
0000025433	CASTILE LLC	LT 51 W MAIN ST 100X50X55X100	759.62	0000026958	FORREN OTTO C	LTS 5-9 BLK 35 SEC. IA	172.58
0000025442	CLUTTER TODD	FROM WILLIAMS/DEPUTY COMM LTS 5 & 6 BLK B E POCA AVE	155.24	0000027018	HUNDLEY DOLLY DAWN	125X125 LOGAN ST. POCAHONTAS ST., RUPERT	450.33
	COLLINS RUSSELL R & MARY J		100.46	0000027020	HUNTER DAVID J & KATHY L	100X125 FROM COUGHLIN ACREAGE .42 FROM BOWLES	835.55
0000025457	COMMONWEALTH BUSINESS	30.71 AC (FEE) FROM BARE KNOWN AS ROCK HILL NEAR	1332.80	0000027032	JOHNSTON LOUIS F JR &	F. STREET, RUPERT LOT 7, BLOCK 7, SEC II	99.31
0000025481	COX PEGGY L	P/O LT 48 SELLARS ST 190X25 RONCEVERTE (25X200 FT. (B).	77.17	0000027119		25X125 POCAHONTAS ST., RUPERT LT 26 & 27, BLOCK 7 SEC. 11	403.90
0000025506	DANIELS SHANE	LOTS 7 & 8 WALNUT HILL ADD 100X100 FAIRMONT AVE	1046.19		BETTY J PERKINS SARAH	50X125 GBR ST., RUPERT LOT 104 STADIUM DRIVE	250.66
0000025512	DEFIBAUGH TOMMY G &	LT 10 O'BRIEN ADD 80X160	316.89			FROM POMEROY	
0000025566	EMBERLAND LLC	RONCEVERTE MCGRAW LT 9 EAST SIDE OF FRANKFORD RD	77.17			CLAY ST., RUPERT 100X125 BK 12,500 SQ FT.	200.16
0000025567	EMBERLAND LLC	50X165X50X172 LT 7 EAST SIDE OF FRANKFORD RD	619.91			CLAY ST., RUPERT 100X125 BK 12,500 SQ FT.	190.76
0000025618	GALE GEORGE T	50X172X50X180 50X175 FT FROM DEITZ	96.86	0000027172	QUEEN RANDY L & SHELLY	LOT 4, BLOCK 4, SEC. 2 25X124X25X126 CHURCH ST RUPERT	446.71
0000025632	GREEN LARRY E	LEWISBURG AVE AC 1.01 (D) (30,621 S F (B).	1047.99	0000027173	QUEEN RANDY L & SHELLY	LOT 5, BLOCK 4, SEC. 2 24.9X126.7X25X125	119.31
0000025641	GREYROCK DEVELOPMENT	167X233X101X85X63X317 39.635 AC (FEE) FROM JOHNSON	10095.30	0000027175	REBUILD AMERICA INC	LOT 7, BLOCK 17, SEC, I 25X125 GREENBRIER ST., RUPERT	1089.65
	CORP GROVE GREGORY G &	ANNEXED FROM FT SPRINGS AC 2.00D (2A LESS R/W(B), HARR	926.19	0000027176	REBUILD AMERICA INC	LOT 8, BLOCK 17, SEC.I 25X125 GBR. ST., RUPERT	133.52
		PRICE ST 340X300X100X150X320X	377.19	0000027196	ROOKSTOOL APRIL ELAINE	LEWIS ST., RUPERT	298.86
	GROVE PHILLIP B III & GREGORY G	ACREAGE 1.99 (D) LT 16 KESTER ADD IRREGULAR		0000027200	RUPERT LAND &	100X125 (12,449 SQ FT. (B). 130 X 412	234.52
	GROVE PHILLIP B JR & MARY B	LTS 1 & 2 KESTER ADD RUSH AVE 166X160X60X165 (CONSOLIDATION)	104.03	0000027201	IMPROVEMENT CO RUPERT LAND &	LOT 1 BLOCK 34	76.52
	HANSON WALTER	TAYLOR ST 60X75X10X70X75X150 TAYLOR ST RONCEVERTE MINES	312.86	0000027202	IMPROVEMENT CO RUPERT LAND &	RUPERT LOT 2 BLOCK 34	76.52
0000025707	HEDRICK DONALD W &	LTS 48A & 49 KESTER ADD SELLARS ST145X100X140X100	834.09		IMPROVEMENT CO RUPERT LAND &	RUPERT LOT 3 BLOCK 34	76.52
0000025719	HICKS GARY & JONNA	LT 41 E MONROE AVE 50X100 RONC FROM ANDERSON	276.00		IMPROVEMENT CO RUPERT LAND &	RUPERT LOT 4, B34	76.52
0000025738	HOLLANDSWORTH JACKIE D &	W 1/2 LT 51 7 LT 51A 50X100 GBR	563.77		IMPROVEMENT CO	,	
0000025741	HOLLIDAY JAMES R	AVE WORKMAN LT 18 OBRIEN ADD RT 63 80X160 PONCEYERTE (HOLLIDAY)	224.34		IMPROVEMENT CO	LOT 5, B34	76.52
0000025742	HOLLIDAY JAMES R	RONCEVERTE (HOLLIDAY) LT 19 OBRIEN ADD RT 63 80X160	1483.55		RUPERT LAND & IMPROVEMENT CO	LOT 6, B34	76.52
0000025782	JACKSON HATTIE M	HOLLIDAY ACREAGE .27 (D) JACKSON	515.27		RUPERT LAND & IMPROVEMENT CO	19.717 AC (FEE)	646.60
0000025792	JNL PROPERTIES LLC	PT LT 42 W RONCEVERTE ADD 224 LT 94 E MAIN ST 50X75 RONC	470.26	0000027208	RUPERT LAND AND IMPROVEMENT CO	1.47 AC FROM MEADOW BLUFF DIST	260.58
	JOHNSON DREAMA D &	FROM WEIKLE LT 25 RONCEVERTE AVE 50X100	354.80	0000027213	RYDER JUDY L	CONS 1/2 LTS 1-4 BLK 5 SUB 2 67X100 CABELL ST., RUPERT	509.19
	JOHNSON DREAMA D ET ALS	FROM BLAND	112.54	0000027231	SMALL NEVA T (LIFE ESTATE)		148.18
		FROM BLAND		0000027232	SMALL NEVA T (LIFE ESTATE)	LOT 2, BLOCK 37 SEC. I	846.95
	JOHNSON DREAMA DET ALS	FROM BLAND	92.54	0000027233	SMITH CAROLYN S	185.74.4X199.8 SIXTH ST RUPERT CONS LTS 24,25 & P/LTS	460.11
		LT 27 RONCEVERTE AVE 50X100 FROM BLAND	92.54	0000027246	TASKER MATTHEW S & LORI R	26,27,BLK29 50X63 & 50X125 2.30 AC RSVY FROM FRANCIOSE	519.39
	LANDERS ANDREW K	LT 65 50X98 GBR AVE FROM AMBLER	385.25	0000027260	THOMAS LOWELL JR &	ANJEAN RD ROUTE 1 LOT 4, BLOCK 22, SEC. 1	143.52
	LANDERS MATTHEW	LTS 20 & 22A POCAHONTAS AVE 50X85 FROM NEUNER	765.88	0000027261	DARLA J THOMAS LOWELL JR &	25X125 GBR. ST., RUPERT LOT 5, BLOCK 22, SEC 1	143.52
0000025842	LARUE BARRY W	LT 5 FRANKFORD RD & FRONT ST 100X100X85 (PT. LOT 5 (B).	77.17		DARLA J THOMAS LOWELL JR &	25X125 GBR. ST., RUPERT LOT 6, BLOCK 22, SEC I	143.52
0000025926	MOHLER DON & ALICE	LT 36 E MONROE AVE 50X120 RONC FREEMAN REDEEMED FROM STATE	408.69		DARLA J	25X125 GBR. ST., RUPERT	
0000025976	MORGAN SHARON P	LOT 18 PHASE II 100X218X92X	306.44		THOMAS LOWELL JR & DARLA J	LOT 7, BLOCK 22, SEC. 11 25X125 GBR. ST., RUPERT	143.52
0000026022	MURPHY SHARON P	220 BRIER HILLS INC LT 19 BRIER HILLS SUB PHASE II	1153.67		THOMAS LOWELL JR & DARLA J	LOT 8, BLOCK 22, SEC. I 25X125 GBR. ST., RUPERT	143.52
0000026029	NEUNER MILDRED AMBLER		93.30		THOMAS LOWELL JR & DARLA J	LOT 9, BLOCK 22, SEC. I 25X125 GBR. ST, RUPERT	179.37
0000026041	ET ALS OBRIEN ANNA GAIL	FROM AMBLER LT 38 WEST 50X100 RONC AVE	171.06		THOMAS LOWELL JR & DARLA J	LOT 10, BLOCK 22, SEC. I 25X125 GBR. ST., RUPERT	2036.20
		RONCEVERTE		(7)		Continued on r	next page

			LE	GAL			
	ENT TAX LIST			0000029764	WEBB CURTIS A & TESSA L	ACREAGE 2.99 RSVY STEELE MOTEL	909.83
	15-RUPERT CORPORATION co WESTERN RIVER PROPERTIES		206.83	0000029770	WEDDEL DAVID W ET UX	TRACT 2 S/W OLD JAMES RIV & 1.162 AC OR LOT 91 (FEE)	982.85
	LLC	180X56X175 FROM CRITTENDEN				EAST RIDGE NORTH-SOUTH PROP	
000002/341	YOAKUM BRYAN CHRIS	ACREAGE .22 (C) SIXTH ST. & POCAHONTAS ST.	511.42	0000029846	WILLIAMS BRENDA L	ACREAGE 2.86 (D) DAVIS 800' E OF WV 92 N OF WSS	363.85
0000027342	YOAKUM MORRIS ALLEN	N. SIDE OF POCAHONTAS ST. 62X100 CONS 2 TRCTS RUPERT	332.70	0000029884	WON ONE REAL ESTATE LLC		3656.20
0000027352	ZOPP JAMES P & VAUGHN E	MCCLUNG AVE., RUPERT	756.64	0000029933	YOUNG TODD C ET AL	THE RIDGES PHASE 3 ACREAGE .82 AC GUILIANO	416.89
0000027353	ZOPP JAMES PRESTON &	80X435X108X145 (LOT 5 (B). MCCLUNG AVE LOT 7 CONS OF 2 TR	1383.05	DISTRICT-	17-WHITE SULPHUR CORPOR	HIGHWAY 60/14 E RR NEAR HOWARD	
		96X299X83X291 OR .61 AC ZOPP	1505.05			LT 38 GREATER GRETNA GREEN ADD	643.36
	16-WHITE SULPHUR DISTRIC ' BEALE D ANTHONY	T 3.889 AC OR LOT 68 REVISED	396.03	0000030127	ARTHUR JAMES K (SURV)	51.5X130X53X144 MAIN ST LT 6 GREATER GRETNA GREEN ADD	302.06
		WESTRIDGE HARTS RUN			, ,	40X118X40X119.5 GBR AVE	
000002/546	BEAVER ELLEN MAE	ACREAGE 1.11 (D) P/O TRACT 3 BEAVER	88.28	0000030192	BLC INVESTMENTS LLC	LOT PALM BEACH AVE & MAIN ST APARTMENT HOUSE FROM LESIA	3840.95
0000027547	BEAVER ELLEN MAE	ACREAGE .34 (D) LOT 17 BEAVER	75.21	0000030193	BLC INVESTMENTS LLC	LT 39 GREATER GRETNA GREEN ADD 48X154X51.5X144	2077.38
0000027548	BEAVER ELLEN MAE	AC34 (D) BEAVER LOT 16	75.21	0000030206	BONDS GARY CORNELL SR	LOT 22, ROSE G. HALL ADD.,	339.56
0000027586	BHATTI NASIR	P/O TRACTS EAST & WEST OF LOTS 0.40 AC OR LT 13 OR 17,847SF	3992.20	0000030207	ET AL BOOKER ELSIE M	W.S.S. 55X150 BONDS LOT 23	275.24
		HOWARD CREEK PHASE I				REDEEMED	
0000027625	BOGGS RUSSELL L	2.33 AC BOGGS	246.06	0000030208	BOONE ANTHONY L & SHANNON R	CONS P/O LOTS 1,2, & 3 59X150 HALL ADDITION	545.84
0000027626	BOGGS RUSSELL L	ACREAGE 7.00 (D)	117.39	0000030273	BREWSTER BOBBIE J	LTS A & 17 & 1/2 LT 16 125X196	1322.07
0000027627	/ DBA BOGGS BOGGS RUSSELL LEE	6 MI N OF US 60 690' E OF WV 3 ACREAGE 3.69 AC (D)	1128.91	0000030275	BRINLEY DAROLD C &	HUDDLESTON HILL ADD. ROWAN RD. LTS 19,20 & P/L 18 115X115	576.40
		NORTH SIDE OF RT 60 615X590X			JOSEPH A	GEORGE W. DICKSON ADD. PINE ST	
0000027628	BOGGS VALERIE J M	14.57 A BOGGS	323.65	0000030290	BRYANT WILDA V	CONS LOTS 17 & 18 0.29 AC OR 100X125 ALLAHER RD.	364.83
0000027629	BOGGS VALERIE J M	11.08 A	144.78	0000030305	BURNS STACEY ANN C (SURV)	LOT 20 HOPE VILLAGE	380.82
0000027665	BOWES ROGER	BOGGS 620X212 SQ. FT. (B)	336.68	0000030307	BUTLER CASEY L & KRISTA E	SPORTING MEMBERS WAY LOT 9 OR 0.033 AC (FEE)	710.58
0000027688		1.5 MI.EAST OF THE TOWN OF	104.55			SUMMER ELM S/D 30X48	110.67
0000027688	BRANNON BILLY J	ACREAGE .37 (D) BRANNON S.E. OF WV. 15/7 270X150X200X1	184.55	0000030436	CURRENCE BRENDA	OLD SWEET SPGS. RD., TUCKAHOE ROAD 50X310 LOT 1 HOKE	110.67
0000027690	BRANNON BILLY J	ACREAGE .20 (D)	110.44	0000030452	DEAVER JACK H (LF EST)	LOT 389 VILLA AVE.	219.86
0000027706	BROWN BENNIE RICHARD	S.E. OF WV. 15/7 ACREAGE 1.00 (D)	1241.04	0000030453	DEAVER JACK H (LIFE EST)	40X140 GBR. AVE. EXT. LOT 388 VILLA AVE.	424.82
		ON WTRS OF HOWARDS CK HARTS RU			`	40X140 GBR. AVE. EXT.	
0000027728	BULLARD FAMILY TRUST	1.28 AC OR LOT 62 THE RIDGES ON GBR MTN PHASE II	3014.16	0000030455	DELONG HOLLY D ET AL	LOT 80 REVISED BLK 1 ADD FORREN LANE 40X120 MURPHY	801.34
0000027731	BUNN JAMES O II & BROOKE H	0.315 AC LOT 15	9746.83	0000030456	DELONG HOLLY D ET AL	1/2 LT 81A RVSD BLK 1 ADD	115.61
0000027765	C WEST PROPERTIES LLC	LODGE COTTAGES PHASE 3 0.34 AC LOT 2 FROM ORDERS	14035.70	0000030464	DINEEN JEREMIAH R &	FORREN LANE 20X120 MURPHY CONS LTS 412, 413 & 40'	329.85
		COPELAND HILL			JUANITA W	ALLEY 100X190X100X165	
0000027819	CHAMBERS ELLEN	ACREAGE 11.10 (C) 7.18 (D ADJOINS C & O RAILROAD E/S OF	118.69	0000030491	EGGLESTON DAVID E	LOT 28 HOPE VILLAGE GARNETT WAY	330.35
0000027900		LOT 41 0.55 AC	8955.20	0000030569	FISHER DOROTHY	LOT 27 HOPE VILLAGE	326.80
0000027908	FAMILY TRUST COOK BRYSON L & CYNTHIA E	WS HILL NEIGHBORHOOD 0.360 AC OR LOT 28	4383.41	0000030613	FURY JASON W	NICELY WAY P/O LOT 32 & LOT 33 (CONS 2	247.55
		HOWARD'S CREEK PHASE 2	580.23		FURY JASON WYATT	TRACTS) CRIZER AVE. 70X120 OR LOT 31 & PT 32 ADD #1	315.38
0000027918	CORNWELL EDWARD LET UX	BENNETT	580.23	0000030614	FURY JASON WYAIT	CRIZER AVE. 50X120	315.38
0000027919	CORNWELL EDWARD L ET UX		887.66	0000030644	GILLILAN JOSEPH D	CONS LTS 394 & 395 80X140 WOODLAND AV	785.06
0000027955	DANRON INC	0.472 AC (RESTAURANT)	3687.04	0000030650	GODFREY GARY TYRONE	LOT 29 EDGEWOOD ADD ALLEGHANY	640.09
		RT 60 EAST FROM DIXON				AVE., W.S.S. 40X103	
0000027956	DANRON INC	31,711 SQ FT OR 0.73 AC PARKING LOT RT 60 EAST	563.38	0000030651	GODFREY GARY TYRONE	LOT 28 EDGEWOOD ADD ALLEGHANY AVE., 40X103	117.24
0000027957	DANRON INC	0.892 AC (GARAGE/SHOP)	820.71	0000030658	GORDON LISA	ACREAGE .05 (D)	508.60
0000027990	DENT TIMOTHY & AMY	RT 60 EAST FROM DIXON LOT 2 OR 0.747 AC SURFACE	6104.79	0000030699	HANNA MELLIE A	GUM STREET 58X42 GODFREY P/O LOTS 6 & 7 OR 90X100 FT	570.05
0000027001	DENT TIMOTHY & AMY	GBR SUMMIT VILLAGE PHASE 1 LOT 3 OR 0.850 AC SURFACE	6759.87	0000020925	HOUSE OF DRAVED CHURCH	MAPLE AVE. VALLEY GREEN ADD. LOT 3 RICHARDS ADD WSS 50X100	477.22
0000027991		GBR SUMMIT VILLAGE PHASE 1	0/39.87	0000030833	HOUSE OF PRATER CHURCH	JOAN WILMER'S DAUGHTER'S RES	4/1.22
0000028003	DILLON KATHY E	CONS LTS 4,5 & P/O LOT 3 & PCL DILLON RESIDENCE	346.36	0000030841	HPH PROPERTIES LLC	LOT 3 MARTIN CLARK ADD ST RT50 W.S.S. 40X156	864.86
0000028008	DNA HOLDINGS LLC	LOT 1 OR 20.44 AC (FEE)	601.64	0000030868	JACKSON KEVIN EUGENE &		295.59
0000028000		OVERLOOK AT GBR PHASE 2 LOT 2 OR 20.47 AC (FEE)	340.82	0000030028	KOEKENBERG HOWARD C II	GLEN HAVEN, STONE LEIGH	446.71
0000028009		OVERLOOK AT GBR PHASE 2	340.62	0000030928	KOEKENBEKO HOWAKD C II	W/S RIP VAN WINKLE ROAD	440.71
0000028020	DODRILL JAMES G II ET UX	0.356 AC OR LOT 39 HOWARD'S CREEK PHASE 2	3841.93	0000030987	LEWIS JORDON WYATT	LOT 9 BLK 10 W.S. CITY ADD. MAMICK ST 50X100 FROM GALLAHER	819.26
0000028023	DOLIN BRIAN S	0.529AC & R/W CONS 2 TRTS	160.03	0000031018	LINTON STEPHEN L ET UX	P/O LT 20 GREATER GRETNA GREEN	594.70
0000028020	DOLIN GARY W & BRENDA	US RT 60 ACREAGE .36 (D	284.97	0000021066	MAIN CTREET WHITE CHI DHID	ADD 65X90 GBR AVE KIRKPATRICK LOTS 48 & 77 (C0NS 2 TRACTS)	252.43
	(LIFE ESTATE)	EAST SIDE RT 60	204.97	0000031000	MAIN STREET WHITE SULPHUR	145X112.5X40X60X120 OR 0.27 AC	252.45
0000028046	DOWDY PHILLIP L & WANDA L		697.48	0000031081	MARO ANTHONY W &	LOT 38 ATKINSON PLACE ADD.	326.06
0000028047	DOWDY PHILLIP L ET UX	LESS TRACT E/S SHOP HOLLOW RD ACREAGE 1.46 (D) & R/W	903.96	0000031082	CARLA D MARO ANTHONY W &	40X110 OAK STREET {STACY} LOT 39 40X110	124.29
0000020061	DUDCT E MADION III ET LIV	SHERMAN HOLLÓW	624.24	0000021101	CARLA D	CENTRAL AVE. (STACY)	205.22
0000028061	DURST F MARION III ET UX	1.145 AC OR LOT 62 WESTRIDGE	624.24	0000031101	MCALLISTER EDWARD F	LOTS 7 & 8 BLK 4 (CON 2 TRACTS) BENNETT ST.	305.33
0000028133	FLORES DANIEL MARCOS &		787.25	0000031111	MCCORMICK JEFF & SUSAN	LOT 2A BLK 2 W.S. CITY ADD	127.00
0000028135	FOGUS EARL C ET ALS	EAST RIDGE ACREAGE .18 (D)	97.39	0000031112	MCCORMICK JEFFREY A &	NUTTER AVE. 50 FT. SQ. P/LT 1 BLK 2 W S CITY ADD	397.39
0000020147	(ESTATE) FORD S KATHY	W 1/2 LOT 46 HAMILTON PLACE AD ACREAGE .17 (D) HAMMOND	364.29	0000021115	SUSAN M MCCORMICK SUSAN M &	BENNETT ST. 77.2X50X77.8X50 PT LOT 1	120.06
0000028147	FORD 5 KAITI	LOT 14 BLOCK 2 MANOR PARK	304.29	0000031113		(KESSINGER)	120.96
0000028183	GABBERT MARSHALL R &	5477 SF & R/W	228.99	0000031131	MCQUADE JERRY	LOT 40 EDGEWOOD OR .0965 AC	127.24
0000028191	GARTEN DEVELOPMENT LLC	SUNSET HILL FROM GABBERT 1.268 AC OR LOT 25 (FEE)	135.21	0000031132	MCQUADE JERRY	ALLEGHANY AVE 40X103.67 RSVY LOT 41 EDGEWOOD ADD ALLEGHANY	117.24
0000029206	CICCEND A CILEDED ET LIV	WILD WOOD RIDGE S/D	92.05	0000021122	MCQUADE JERRY S	ST WSS. 40X103.67 OR 0.095 AC	457.21
0000028206		PT LOT 36 (B) EAST OF W.S.S NORTH SIDE RT 60	83.05	0000031133	MCQUADE JERRY S	LOT 19 EDGEWOOD ADD. ALLEGHANY AVE., W.S.S. 40X103	457.31
0000028351	HAWKINS KATHY M	19.144 AC PT LOT 20 (MACATOL)	379.94	0000031143	MILLER JENNIFER C	0.215 AC (FEE) FROM LAWRENCE	926.75
0000028355	HAYES DONNA	GREENBRIER HIGHLANDS CORP ACREAGE .29 (D)	591.64	0000031251	PATTERSON MARILYN L &	142.48X83.13X144.63X49.04 LOT 39 GARING ADD., CHURCH ST.	480.47
		MTN.HOME ESTATES LOT 9 100X125				40X127X40X123 REDEEMED F/STATE	
0000028386	HOKE DOUGLAS G II & ALICIA A	21,000 SQ FT (B) FROM FEURY 1.75 MI S OF WSS W/S RT 50 120	1067.18		PATTERSON ROGER W ET UX	ROSE G HALL ADD WSS	377.84
0000028387	HOKE DOUGLAS G II &	ACREAGE 0.34 OR LOTS 79 & 80	311.26		PATTERSON WALTER ET UX	LOT 24& 25 & R\W	275.78
0000028468	ALICIA A IACOVELLI PATRICIA	HAMILTON PLACE ADD 58.59 AC LOT 39	612.83		PENTECOSTAL CHURCH	LOT 87 INGLESIDE AVE DREWERY MEADOW ADD	897.44
	(LIFE EST) JEFFRIES CHARLES	GREENBRIER HIGHLAND CORP AC. 1.128 (D)	1632.71	0000031269	PERRY JOHN P ET UX	3.56 AC PERRY LAND USED FOR MH PARK	388.08
	WILLIAM III	BIG DRAFT RD SURV CLAUSE			PERRY JOHN P ET UX	0.472 PERRY	83.03
0000028525	JORDON ANDREW B & BECKY J	LOT 501 THE OLD WHITE GBR VILLAGE-LONG MEADOW SUB.DI	6761.83		PHILLIPS DARLA GERALDENA	CONS LTS 42,43 & 44 120X110 CENTRAL AVE	773.06
0000028615	LANDIS LISA	ACREAGE 19.20 (D)	429.28	0000031407	SCOTT GREG E	CONS LTS 18 & 19 GARING ADD	996.79
0000028618	LANDIS LISA	NORTH EAST OF W.S.S. SLS 15/7 ACREAGE 4.00 (D)	96.09	0000031408	SCOTT GREG S	CHURCH ST 60X100 (SAMS) LOT 40 GARING ADD., CHURCH ST.	835.55
		ON WATERS OF WAIDS CREEK				40X123X40X119	
0000028684	LOCKHART PAMELA C	ACR .43 (D) FROM LOCKHART LOT 5 BLOCK 1 MANOR PARK SUB-	504.90	0000031409	SCOTT GREG S	LOT 42 & P/L 43 50X112X50X108 GARING ADD. CHURCH ST. WSS, WV	1161.31
0000028694		1.072 AC OR LOT 92 (FEE)	357.32	0000031472	STATEN RICHARD H JR	LOT 11	767.95
0000028817	MCKULA THOMAS J JR	EAST RIDGE FROM WHITE ROCK 0.44 AC OR LT 17 OR 19,338 SF	6868.10	0000031482	(ESTATE) STONE PROPERTIES &	GEORGE LYNCH SUB	2298.45
		HOWARD CREEK PHASE I				0.58 A PT LOT 4,5,6	
0000028865	MOORE BETTY ESTATE	LT 12 & STRIP 60X126.5 OR .17 AC. HAMILTON TEN ACRE TRACT	148.24	0000031571	VINEY KRISTIE	35 POLES BRANCH ST FROM MOSLEY	102.58
0000028866	MOORE BETTY ESTATE	ACREAGE .14 (D)	389.51		18-WILLIAMSBURG DISTRICT		
0000028886	MORGAN JOHN D &	LOT 14, HAMILTON TEN ACRE TRAC ACREAGE .05 (D) SOLD TO ST	75.21	0000032201	BUTLER LISA ANN	16.962 AC RSVY 2 TRACTS OWNER'S RESIDENCE	186.93
	CHARLOTTE D	GBR PARK RESERVE LT 460		0000032303	CLUTTER ROBERT D &	2.00 AC TRACT 2 (FEE)	249.98
0000028922	NAJDEK THOMAS C	ACREAGE .215 RSVY S OF RT 60 VILLAGE OF CALDWELL	75.21	0000033335	CONSIDINE JUDY VANCE	TROUT RD FROM CLUTTER ACREAGE 1.40(D) 2A PER BK	79.13
0000028942	NEWSOME CHARLEEN R	ACREAGE .95 (D) CARTER	76.52			WATERS OF BIG LAUREL CREEK	
0000028000	ONEILL JAMES P	SOUTH C & O RAILROAD SOUTH 38,040 SQ. FT. (B) RANSOM	101.74	0000032444	DARLINGTON DAVID M &	5.01 AC (FEE) WV S.L.S. RT 9 FROM HEDRICK	856.15
		MONROE DRAFT ROAD 237X90X200X		0000032452		1.02 AC & R/W	248.65
0000029047	PERRY JOHN P ET UX	ACREAGE 21.99 (D) WEST SIDE OF BIG DRAFT	610.97	0000032525	LEWIS ERVIN JULIUS E & LISA J	FROM GIBSON 3.14 A RSVY PARTITION DEED	445.69
0000029053	PICKERING MARGARET H	ACREAGE 52.33 (D)	867.43			FROM ERVIN GERMANY RD	
0000020220	ESTATE SHAFER HARRY A & NANCY A	W WV 92 N OF WSS ACREAGE 1 32 (D)	166.41	0000032538	EVANS PATSY E .	60 AC (FEE) FROM HARRAH SINKING CREEK ROAD	77.84
		E/S OF SHOP HOLLOW RD		0000032578	FORD RICHARD E ET ALS	ACREAGE 82.00 (D)	622.48
0000029237	SHORTRIDGE MELISSA D & PAUL W	0.814 AC (RSVY) LESS EXCEPTION H F DICKSON ESTATES (GAS STAT)	3731.39			NORTHSIDE OF RT 10/2 ACREAGE 35.24 (D)	321.89
0000029258		H F DICKSON ESTATES (GAS STAT) CONS LTS 86,87,88 & 89	771.59		· · · · · · · · · · · · · · · · · · ·	DIVIDE WATERS OF MCMILLION CK.	
		100X302 .68AC. (D)	166.51	0000032671	HAMRICK RONALD R & KAREN SUE	3.60 AC RUTHERFORD	319.73
		LOTS 40 & 41 (CONS 2 TRACTS) CALDWELL PLAN OF LTS.,		0000032812	HINTERSTEINER ALICE	ACREAGE 3.95 (D)	311.27
0000029341	TACTICAL TECHNOLOGIES	1.600 AC OR LOT 37 (FEE) WILD WOOD RIDGE S/D	493.82		CLOE & MANSHEIM THOMAS L	ON ROARING CREEK IN TROUT 2.079 A & R/W	432.87
0000029516	LLC THE GREENBRIER SPORTING	LOT 21 OR 0.443 AC E-34	6590.33			RUTLEDGE	
	CLUB	PHASE IV LODGE COTTAGES ACREAGE 61.98(D) BIG DRAFT RD	1244.00	0000033024	MARTIN JAMES E & PEGGY	121.00 AC MINERALS ONLY RESERVED IN DEED 591/617	75.21
		FROM ENGLAND		0000033102	MCMILLION KEVIN & HOPE	2.18 A MCCOY	416.23
0000029663	TRUITT CRAIG D &	0.29 AC OR LT 14 OR 12,660 SF HOWARD CREEK PHASE I	8589.90	(8)		REDEEMED 02 R 36 CERT127 12/02 Continued on	next nage
		C.S.LIKTINOD I		(~)		Continued Off	page

193.24

802.89

402.06

2,743,44

35.00

DELINQUENT TAX LIST			
DISTRICT-18-WILLIAMSBU	RG DISTRICT	Γ continued from previous page	
0000033117 MIDKIFF TIMOT		23 A. 10,590 SO FT	352.98
		WHANGER	
0000033119 MILLER TERESA	A J	2.146 AC DICKENS	641.19
		FR REDDEN	
0000033126 MORAN MOLLY	JO ET ALS	AC .28 45 P (BK)	75.21
		FR PAYNE	
0000033203 OBRIEN ELZIE I	DALE &	ACREAGE .22 (D)	75.21
		LT 3 ON E SIDE OF RT 60/7	
0000033204 OBRIEN ELZIE I	DALE &	ACREAGE .22 (C) LOT 2 E OF Rt 60/7	381.02
0000033205 OBRIEN ELZIE I	DALE &	ACREAGE .22 (C)	75.21
		NEAR CLINTONVILLE, LOT 1	
0000033212 OSCAR JAMES S	3 & WANDA L	ACREAGE 0.32 A	75.21
		FK 9/7 & 9/8	
0000033284 PIERCY ERIKA	G	49 A 31P MINERAL	75.21
		PIERCY	
0000033285 PIERCY ERIKA (G	16 A 40 P	75.21
		PIERCY	
0000033286 PIERCY ERIKA (G	43 A 98 P MINERAL	75.21
		PIERCY	
0000033357 RUDD DANIEL A	A	136 POLES (B)	217.37

LEGAL

IN WMSBG 253X267X64X231X85 E O

INCLUDES COMMON AREA) ROARING

(CONS 3 TRACTS) 32.06 AC (D)

1.25 ACRES CATHOLIC CHURCH

RD STIDON COCHRAN

(2020-S-00000029 - Greenbrier County - LESLIE & DONNA MCKINNEY TRUST)

0000033405 SHORTRIDGE JAMES E &

0000033447 SUTTLE ALVIN JR

To: MICHAEL HOWARD MASSIE, ESTATE OF HOWARD W WRIGHT, CATHERINE WRIGHT, KIMBERLY A MASSIE, HARLEY D. MASSIE, CATHERINE WRIGHT, LAWRENCE WRIGHT, STATE OF WEST VIRGINIA, SHERIFF OF GREENBRIER COUNTY, or heirs at law, devisees, creditors, representatives, successors, assigns, all known heirs, guardians, conservators, fiduciaries, administrators, lienholders, co-owners, other parties having an undivided interest in the delinquent property, and other parties that may have any interest in the subject property.

You will take notice that LESLIE & DONNA MCKINNEY TRUST, the purchaser of the tax lien(s) on the following real estate, Certificate of Sale: 2020-S-00000029, 3.37 AC (D) FROM WRIGHT BTWN GBR RVR & WV RT 11, located in FALLING SPRINGS, which was returned delinquent in the name of WRIGHT CATHERINE ET AL (LE), and for which the tax lien(s) thereon was sold by the sheriff of Greenbrier County at the sale for the delinquent taxes made on the 18th day of November, 2020, has requested that you be notified that a deed for such real estate will be made to him or her on or after April 1, 2022, as provided by law, unless before that day you redeem such real estate. The amount you will have to pay on the last day, March 31, 2022, will be as follows:

Amount equal to the taxes and charges due on the date of the sale, with interest, to March 31, 2022. Amount of subsequent years' taxes paid on the property, since the sale, with 508.08 interest to March 31, 2022. 1.101.12 Amount paid for the Title Examination and preparation of the list to be served and for preparation and service of notice with interest from January 1, 2021, following the sheriff's sale to March 31, 2022. Amount paid for other statutory costs with interest from following the sheriff's sale 301.91 to March 31, 2022. Total Amount Payable to Sheriff - cashier check, money order or certified check 2.313.17

must be made payable to the The Honorable Bruce Sloan, Sheriff and Treasurer of Greenbrier County. Cost of Certification of Redemption - cashier check, money order or certified check 35.00 must be made payable to the The Honorable John B. McCuskey, State Auditor. You may redeem at any time before March 31, 2022, by paying the above total

less any unearned interest.

Return this letter and both certified funds to the WV State Auditor's Office, **County Collections Division** 1900 Kanawha Boulevard East, Building 1, Room W-114 Charleston, West Virginia 25305 Questions please call 1-888-509-6568 option 2

LEGAL

(2020-S-00000071 - Greenbrier County - KIKI LLC) To: RONALD HOLLAND, RONALD HOLLAND, COURTNEY WITHROW, COURTNEY WITH-

ROW, PATRICIA MARIE HOLLAND, PATRICIA MARIE HOLLAND, J. MICHAEL ANDERSON, J. MICHAEL ANDERSON, RONALD HOLLAND, MILDRED HOLLAND, FIRST STATE BANK & TRUST, COURTNEY WITHROW, PATRICIA HOLLAND, MILDRED HOLLAND, MILDRED HOL-LAND, OCCUPANT, or heirs at law, devisees, creditors, representatives, successors, assigns, all known heirs, guardians, conservators, fiduciaries, administrators, lienholders, co-owners, other parties having an undivided interest in the delinquent property, and other parties that may have any interest in the subject property.

You will take notice that KIKI LLC, the purchaser of the tax lien(s) on the following real estate, Certificate of Sale: 2020-S-00000071, AC 33.75 SECONDARY 26/3 1.82 MI. N. OF DAWSON, located in MEADOW BLUFF, which was returned delinquent in the name of HOLLAND RONALD (LIFE ES-TATE), and for which the tax lien(s) thereon was sold by the sheriff of Greenbrier County at the sale for the delinquent taxes made on the 18th day of November, 2020, has requested that you be notified that a deed for such real estate will be made to him or her on or after April 1, 2022, as provided by law, unless before that day you redeem such real estate. The amount you will have to pay on the last day, March 31, 2022,

Amount equal to the taxes and charges due on the date of the sale, with interest, 398.29 to March 31, 2022. Amount of subsequent years' taxes paid on the property, since the sale, with 292.00 interest to March 31, 2022 1,306.20 Amount paid for the Title Examination and preparation of the list to be served and for preparation and service of notice with interest from January 1, 2021, following the sheriff's sale to March 31, 2022. Amount paid for other statutory costs with interest from following the sheriff's sale 746.95 to March 31, 2022.

must be made payable to the The Honorable Bruce Sloan, Sheriff and Treasurer of Greenbrier County.

Total Amount Payable to Sheriff - cashier check, money order or certified check

Cost of Certification of Redemption - cashier check, money order or certified check 35.00 must be made payable to the The Honorable John B. McCuskey, State Auditor.

You may redeem at any time before March 31, 2022, by paying the above total less any unearned interest. Return this letter and both certified funds to the WV State Auditor's Office,

County Collections Division 1900 Kanawha Boulevard East, Building 1, Room W-114 Charleston, West Virginia 25305

Questions please call 1-888-509-6568 option 2

LEGAL

(2020-S-00000073 - Greenbrier County - KIKI LLC)

To: RONALD HOLLAND, RONALD HOLLAND, COURTNEY WITHROW, COURTNEY WITH-ROW, PATRICIA MARIE HOLLAND, PATRICIA MARIE HOLLAND, J. MICHAEL ANDERSON, J. MICHAEL ANDERSON, RONALD HOLLAND, MILDRED HOLLAND, FIRST STATE BANK & TRUST, COURTNEY WITHROW, PATRICIA HOLLAND, MILDRED HOLLAND, MILDRED HOL-LAND, OCCUPANT, OCCUPANT, or heirs at law, devisees, creditors, representatives, successors, assigns, all known heirs, guardians, conservators, fiduciaries, administrators, lienholders, co-owners, other parties having an undivided interest in the delinquent property, and other parties that may have any interest in the

You will take notice that KIKI LLC, the purchaser of the tax lien(s) on the following real estate, Certificate of Sale: 2020-S-00000073, ACREAGE 2.80 (D) N.W. OF SMOOT 1.06 MI. N.W. OF, located in MEADOW BLUFF, which was returned delinquent in the name of HOLLAND RONALD (LIFE EST), and for which the tax lien(s) thereon was sold by the sheriff of Greenbrier County at the sale for the delinquent taxes made on the 18th day of November, 2020, has requested that you be notified that a deed for such real estate will be made to him or her on or after April 1, 2022, as provided by law, unless before that day you redeem such real estate. The amount you will have to pay on the last day, March 31, 2022, will be as follows:

Amount equal to the taxes and charges due on the date of the sale, with interest, Amount of subsequent years' taxes paid on the property, since the sale, with 492.91 interest to March 31, 2022. Amount paid for the Title Examination and preparation of the list to be served 1,357.98 and for preparation and service of notice with interest from January 1, 2021, following the sheriff's sale to March 31, 2022. Amount paid for other statutory costs with interest from following the sheriff's sale 746.95

to March 31, 2022. Total Amount Payable to Sheriff - cashier check, money order or certified check 3,225.24 must be made payable to the The Honorable Bruce Sloan, Sheriff and Treasurer of Greenbrier County.

Cost of Certification of Redemption - cashier check, money order or certified check

must be made payable to the The Honorable John B. McCuskey, State Auditor. You may redeem at any time before March 31, 2022, by paying the above total

less any unearned interest.

Return this letter and both certified funds to the WV State Auditor's Office, **County Collections Division** 1900 Kanawha Boulevard East, Building 1, Room W-114 Charleston, West Virginia 25305 Questions please call 1-888-509-6568 option 2

LEC	GAL			
	0000033477	THOMAS CORLEY ROBERT	5.65 A THOMAS FEE	453.83
52.98	0000033558	WAID LESTER W & SHEILA ODELL	23.54 AC RESIDUE OF PCL 54 (FEE) INTER SLS 9 & 9/7	457.53
41.19	0000033566	WEAKLEY WARREN B & SHEILA M	LOT 1 OR 3.57 A. COCHRAN	331.90
75.21	0000033567	WEAKLEY WARREN B & SHEILA M	LOT 2 OR 3.84 A. COCHRAN	103.90
75.21	0000033681	WISE NITA	4.21 AC BABER	128.75
81.02 75.21	0000033690	WORKMAN CHARLEY W II	45.29 AC (RSVY) WORKMAN	361.26
75.21	0000033720	WYLIE KENNETH DBA COOLIN IT	ACREAGE .56 (PITTS) INTERSECTION OF RT 9 & 9/7	517.31

Any of the aforesaid tracts or lots, or part thereof or an undivided interest therein, may be redeemed by the payment to the undersigned sheriff (or collector) by the day before the sale, of the total amount of taxes, interest and charges due thereon up to the date of redemption. Redemption is not permitted the morning of the sale. Payment received within fourteen business days prior to the date of sale must be paid by cashier check, money order, certified check or United States currency. The 2020 property taxes are for assessments as of July 1, 2019, therefore, property sold or otherwise conveyed to another person after the assessment date will still appear in the name of the owner of record as of July 1, 2019. Given under my hand this 22nd day of September 2021.

Bruce A. Sloan, Sheriff of Greenbrier County

35.00

LEGAL

(2020-S-00000031 - Greenbrier County - LESLIE & DONNA MCKINNEY TRUST)

To: ELNORA PONDEXTER, FRANCES P MOSES, KNOWN AND UNKNOWN HEIRS OF RUFF-NER PONDEXTER, WILLIAM B SMITH, ESTATE OF RUFFNER WAYNE PONDEXTER, ESTATE OF EVELYN PONDEXTER, VIVIAN MOSES, ALBERT A PONDEXTER, DORIS PONDEXTER, EVELYN L SMITH, CLARA E MOORE, CLARA E MOORE, ESTATE OF RUFFNER PONDEXTER, PERSY PONDEXTER, JOHN S PONDEXTER, SHERIFF OF GREENBRIER COUNTY, or heirs at law, devisees, creditors, representatives, successors, assigns, all known heirs, guardians, conservators, fiduciaries, administrators, lienholders, co-owners, other parties having an undivided interest in the delinquent property, and other parties that may have any interest in the subject property.

You will take notice that LESLIE & DONNA MCKINNEY TRUST, the purchaser of the tax lien(s)

on the following real estate, Certificate of Sale: 2020-S-00000031, 2 A HUGHES (JOHN & SISTERS HEIRS), located in FORT SPRING, which was returned delinquent in the name of PONDEXTER RUFF-NER ESTATE, and for which the tax lien(s) thereon was sold by the sheriff of Greenbrier County at the sale for the delinquent taxes made on the 18th day of November, 2020, has requested that you be notified that a deed for such real estate will be made to him or her on or after April 1, 2022, as provided by law, unless before that day you redeem such real estate. The amount you will have to pay on the last day, March 31,

2022, will be as follows: Amount equal to the taxes and charges due on the date of the sale, with interest, 303.78 to March 31, 2022. Amount of subsequent years' taxes paid on the property, since the sale, with 404.27 interest to March 31, 2022. Amount paid for the Title Examination and preparation of the list to be served 1,085.87 and for preparation and service of notice with interest from January 1, 2021, following the sheriff's sale to March 31, 2022. Amount paid for other statutory costs with interest from following the sheriff's sale 258.78 Total Amount Payable to Sheriff - cashier check, money order or certified check 2,052,70 must be made payable to the The Honorable Bruce Sloan, Sheriff and Treasurer

Cost of Certification of Redemption - cashier check, money order or certified check must be made payable to the The Honorable John B. McCuskey, State Auditor. You may redeem at any time before March 31, 2022, by paying the above total less any unearned interest.

Return this letter and both certified funds to the WV State Auditor's Office. County Collections Division 1900 Kanawha Boulevard East, Building 1, Room W-114

Charleston, West Virginia 25305 Questions please call 1-888-509-6568 option 2

LEGAL

(2020-S-00000072 - Greenbrier County - KIKI LLC) To: RONALD HOLLAND, RONALD HOLLAND, COURTNEY WITHROW, COURTNEY WITH-

of Greenbrier County.

ROW, PATRICIA MARIE HOLLAND, PATRICIA MARIE HOLLAND, J. MICHAEL ANDERSON, MICHAEL ANDERSON, RONALD HOLLAND, MILDRED HOLLAND, FIRST STATE BANK & TRUST, COURTNEY WITHROW, PATRICIA HOLLAND, MILDRED HOLLAND, MILDRED HOL-LAND, OCCUPANT, OCCUPANT, or heirs at law, devisees, creditors, representatives, successors, assigns, all known heirs, guardians, conservators, fiduciaries, administrators, lienholders, coowners, other parties having an undivided interest in the delinquent property, and other parties that may have any interest in the subject property.

You will take notice that KIKI LLC, the purchaser of the tax lien(s) on the following real estate, Certificate of Sale: 2020-S-00000072, 8.534 A. HOLLAND, located in MEADOW BLUFF, which was returned delinquent in the name of HOLLAND RONALD (LIFE ESTATE), and for which the tax lien(s) thereon was sold by the sheriff of Greenbrier County at the sale for the delinquent taxes made on the 18th day of November, 2020, has requested that you be notified that a deed for such real estate will be made to him or her on or after April 1, 2022, as provided by law, unless before that day you redeem such real estate. The

amount you will have to pay on the last day, March 31, 2022, will be as follows: Amount equal to the taxes and charges due on the date of the sale, with interest, 865.58 to March 31, 2022. Amount of subsequent years' taxes paid on the property, since the sale, with 716.08 interest to March 31, 2022. Amount paid for the Title Examination and preparation of the list to be served 1,306,20 and for preparation and service of notice with interest from January 1, 2021, following the sheriff's sale to March 31, 2022. Amount paid for other statutory costs with interest from following the sheriff's sale 746.95 to March 31, 2022 Total Amount Payable to Sheriff - cashier check, money order or certified check 3,738.38 must be made payable to the The Honorable Bruce Sloan, Sheriff and Treasurer

of Greenbrier County. Cost of Certification of Redemption - cashier check, money order or certified check 35.00

must be made payable to the The Honorable John B. McCuskey, State Auditor. You may redeem at any time before March 31, 2022, by paying the above total less any unearned interest.

Return this letter and both certified funds to the WV State Auditor's Office, **County Collections Division** 1900 Kanawha Boulevard East, Building 1, Room W-114 Charleston, West Virginia 25305

Questions please call 1-888-509-6568 option 2

LEGAL

NOTICE OF SALE

Notice is hereby given that the Board of Education of the County of Pocahontas will sell at a public auction to the highest bidder, the following hereinafter described real estate, together with any buildings, structures and other improvements located thereon (the "Real Estate") on: Friday, November 12, 2021 AT 2:00 p.m., at the Real Estate (parking will be available at the Green Bank Fire and Rescue Department parking lot). A site visit for interested bidders will occur on November 1, 2021 at 2:00 p.m. (also beginning at the Green Bank Fire and Rescue Department parking lot). REAL ESTATE DESCRIPTION:

All of that certain tract of land in the Green Bank District, Pocahontas County, West Virginia, situate along State Route 92 and 28, consisting of approximately 96.40 acres, and comprising Parcels 3 and 3.1 on Tax Map 66B for the year 2020. Reference is made to Deed Book 129, Page 402, and Deed Book 356, Page 357.

A complete legal description and plat as surveyed are available upon request. TERMS OF SALE:

Sale of the Real Estate will be made by the Board by public auction to the highest bidder. The Board has set a minimum bid of \$250,000 for the sale of the Real Estate. At the conclusion of the sale, the successful bidder will be required to tender a deposit of ten (10) percent of the sale price by cash, certified check, or cashier's check at sale, the balance in cash or by certified check due and payable within thirty days after the date of sale, by mailing or delivering the same to the Board. If the successful bidder fails to deliver the total purchase price within the prescribed time, the deposit shall be returned and the Board may proceed to resell the property or, at the discretion of the Board, convey the property to the next highest bidder if such bidder will honor his bid. The Board reserves the right to reject any bid that in its opinion is inadequate. The Board reserves the right to accept or reject such other terms as to payment or delivery of payment as may be made and to be agreed to by the Board and the bidder in advance of the sale.

The Board also reserves the right to continue the sale of the Real Estate from time to time by oral proclamation, which continuation shall be in the sole discretion of the Board. Should the Board not appear at the time appointed for the sale and there is no notice posted of a continuance, please contact the office of the Board to make further inquiry. Please direct any inquiries regarding the sale to Sherry Radcliff, 304-799-5017 or email sradcliff@k12.wv.us. Any sale may be conducted or adjourned by the designated agent

Conveyance will be made by Deed, subject to all governmental charges and assessments, utility charges, easements, covenants, rights-of-way, conditions and restrictions of record. Every lot or parcel of the Real Estate, and any improvements located thereon, are sold in "AS IS" condition. The Board does not make any representations or warranties as to the physical condition of the Real Estate. Risk of loss or damage will be the purchaser's from and after the sale. All settlement fees, costs of conveyance, examination of title and recording charges shall be at the expense of the purchaser. The Board makes no representations regarding the state of title to the Real Estate. Additional terms and conditions shall be announced at sale.

$L\,E\,G\,A\,L$

GREENBRIER COUNTY, WEST VIRGINIA STATEMENT OF NET POSITION June 30, 2021

Activities Activities Total Health Board	Protection Board	
ASSETS	-	
Current assets:		
Cash and cash equivalents \$ 18,235,068 \$ 14,951 \$ 18,250,019 \$ 811,114 \$ 2,1	55,739	
Receivables:		
Taxes 587,643 - 587,643 -	-	
Accounts		
Total current assets 18,822,711 14,951 18,837,662 930,651 2,1	55,739	
Restricted assets:		
Restricted cash 2,722,098 - 2,722,098 -	-	
Capital assets:		
Nondepreciable:		
Land 375,400 - 375,400 15,875	-	
Depreciable:		
Buildings 1,930,936 - 1,930,936 22,410	-	
Machinery and equipment 4,848,947 - 4,848,947 164,631	-	
Less: accumulated depreciation (5,660,369) - (5,660,369) (121,834)	-	
Total noncurrent assets 4,217,012 - 4,217,012 81,082		
Total assets \$ 23,039,723 \$ 14,951 \$ 23,054,674 \$ 1,011,733 \$ 2,1	55,739	
DEFERRED OUTFLOWS		
Deferred outflows of resources		
related to OPEB 429.913 - 429.913 -		
Deferred outflows of resources	-	
related to pensions 1,398,869 - 1,398,869		
•		
Total deferred outflows of resources		
LIABILITIES		
Current liabilities payable from current assets:		
	42,500	
Payroll payable 7,405	-	
Unearned revenue		
Federal Grants 3,366,399 - 3,366,399 -	_	
Noncurrent liabilities:		
Compensated absences payable 347,394 - 347,394 27,619	_	
Net OPEB liability 468,455 - 468,455 138,527	_	
Net pension liability 2,005,662 - 2,005,662 44,350	_	
	42.500	
1,517,710 0,517,710 217,701	12,500	
DEFERRED INFLOWS		
Deferred inflows of resources		
related to OPEB 1,485,358 - 1,485,358 -	-	
Deferred inflows of resources		
related to pensions 308,602 - 308,602 -	_	
Total deferred inflows of resources 1,793,960 - 1,793,960 -		
NET POSITION		
Invested in capital assets, net of related debt 1,494,914 - 1,494,914 81,082	-	
	13,239	
	13,239	
Total liabilities and net position $\frac{$23,074,545}{$14,951}$ $\frac{$23,089,496}{$1,011,733}$ $\frac{$2,1}{$12,012}$	55,739	

The notes to the financial statements are an integral part of this statement

GREENBRIER COUNTY, WEST VIRGINIA STATEMENT OF ACTIVITIES For the Fiscal Year Ended June 30, 2021

200 000 1 0000 2000 0000 0000 0000 0000									
		Program Reve	Operating	Capital	Drimory (Net (Expense Government) Revenues and C	hanges in Net Pos	ition nent Units
	Expenses	for Services	Grants and Contributions	Grants and Contributions	Government Activities	Business-type Activities	Total	Board of Health	Farmland Protection Board
Functions / Programs Primary government: Governmental activities:	<u></u>						<u></u>		
General government Public safety Health and sanitation Culture and recreation Interest on long-term debt Total primary government Business type activities:	\$ 6,380,138 5,657,185 168,801 1,791,811 233,453 \$ 14,231,388	\$ 2,366,154 - - - - \$ 2,366,154	\$ 47,296 1,792,833 - - \$ 1,840,129	\$ 514,436 - 514,436 - 514,436	\$ (3,966,688) (3,349,916) (168,801) (1,791,811) (233,453) (9,510,669)	\$	\$ (3,966,688) (3,349,916) (168,801) (1,791,811) (233,453) (9,510,669)		
Building Commission Total business type activities Total primary government	88 88 \$ 14,231,476	\$ 2,366,154	\$ 1,840,129	\$ 514,436	(9,510,669)	(88) (88) (88)	(88) (88) (9,510,757)		
Component units: Board of Health Farmland Protection Board Total component units	1,077,982 18,458 \$ 1,096,440	836,351 <u>-</u> \$ 836,351	338,618 	- 		- - -	- - -	\$ 96,987 	(18,458)
General revenues:	Ad valorem proper Alcoholic beverage Hotel occupancy ta Animal tax Gas and oil severar Other taxes Coal severance tax Licenses and permi Unrestricted invest Refunds Reimbursement Gain on sale of cap Miscellaneous Total general reven Change in net posit Net position - begin Net position - endin	es tax ex			10,135,247 218,502 1,133,396 10,390 37,531 1,018,506 55,167 262,407 20,925 477,579 164,418 3,754 747,541 14,285,363 4,774,694 11,981,941 \$ 16,756,635	56 (32) 14,983 \$ 14,951	10,135,247 218,502 1,133,396 10,390 37,531 1,018,506 55,167 262,407 20,981 477,579 164,418 3,754 747,541 14,285,419 4,774,662 11,996,942 \$ 16,771,586	1,475 7,462 - 36 8,973 105,960 687,872 \$ 793,832	490,457 471,999 1,541,240

The notes to the financial statements are an integral part of this statement

GREENBRIER COUNTY, WEST VIRGINIA BALANCE SHEET - GOVERNMENTAL FUNDS June 30, 2021

ASSETS	<u>General</u>	Coal Severance <u>Tax</u>	White Sulphur <u>TIF</u>	TIF Debt <u>Service</u>	American Rescue Plan	Other Nonmajor Governmental Funds	Total Governmental Funds
Current: Cash and cash equivalents	\$ 4,985,546	\$ 419,559	\$ 6,095,043	\$ -	\$ 3,366,527	\$ 3,368,393	\$ 18,235,068
Receivables:	505,444	_	82,199	_	_	_	587,643
Due from:		_	02,177	_	_	_	367,043
Other funds Restricted cash	1,483	-	-	2,722,098	-	-	1,483 2,722,098
Total assets	\$ 5,492,473	\$ 419,559	\$ 6,177,242	\$ 2,722,098	\$ 3,366,527	\$ 3,368,393	\$ 21,546,292
LIABILITIES, DEFERRED INFLO	OWS AND FUND I	BALANCES					
Due to:							
Other funds	-	-	-	-	2 266 200	1,483	1,483
Unearned revenue Total liabilities					3,366,399 3,366,399	131,483	3,366,399 3,497,882
Deferred Inflows:							
Unavailable revenue - taxes	417,360	<u> </u>	36,924				454,284
Total deferred inflows of resources Total liabilities and deferred inflows	<u>417,360</u>	-	36,924		-	-	454,284
of resources	417,360	-	36,924		3,366,399	131,483	3,952,166
Fund balances:							
Restricted	5 075 112	419,559	6,140,318	2,722,098	128	3,237,980	12,520,083
Unassigned Total find balances	5,075,113 5,075,113	419,559	6,140,318	2,722,098	128	$ \begin{array}{r} (1,070) \\ 3,236,910 \end{array} $	5,074,043 17,594,126
Total liabilities, deferred inflows and							
fund balances	<u>\$ 5,492,473</u>	<u>\$ 419,559</u>	\$ 6,177,242	\$ 2,722,098	\$ 3,366,527	\$ 3,368,393	<u>\$ 21,546,292</u>

The notes to the financial statements are an integral part of this statement

Continued on next page

Greenbrier Co. Statement continued from previous page

GREENBRIER COUNTY, WEST VIRGINIA STATEMENT OF REVENUES, EXPENDITURES AND CHANGES IN FUND BALANCE - BUDGET AND ACTUAL - COAL SEVERANCE TAX FUND For the Fiscal Year Ended June 30, 2021

GREENBRIER COUNTY, WEST VIRGINIA STATEMENT OF FIDUCIARY NET POSITION FIDUCIARY FUNDS June 30, 2021

		get Amounts	— Fina	1	Actual Budget	Amounts			ASSETS Non-pooled cash		Agency Funds 1.474.134
REVENUES	<u> </u>		1 1110	-	24010		(1105	<u> </u>	Total assets	\$	1,474,134
Taxes:											
Other taxes	\$	-	\$	-	\$	2,900	\$	2,900	NET POSITION		
Coal severance tax		85,000		85,000	\$	49,686	\$	(35,314)	Restricted for		
Intergovernmental:									Individuals, organizations, other governments		1,474,134
Federal		-		-		5,470		5,470	Total Net Position	\$	1,474,134
Interest and investment earnings						637		637			
Total revenues		85,000		85,000		58,693		(26,307)	The notes to the financial statements are an integral	part of th	is statement
EXPENDITURES											
Current:											
General government		335,000		445,866				445,866			
Total expenditures		335,000		445,866				445,866			
Net change in fund balance		(250,000)		(360,866)		58,693		419,559			
Fund balance - beginning		250,000		360,866		360,866		<u> </u>			
Fund balance - ending	\$		\$		\$	419,559	\$	419,559			

The notes to the financial statements are an integral part of this statement

GREENBRIER COUNTY, WEST VIRGINIA STATEMENT OF REVENUES, EXPENDITURES AND CHANGES IN FUND BALANCES - GOVERNMENTAL FUNDS For the Fiscal Year Ended June 30, 2021

	<u>General</u>	Coal Severance <u>Tax</u>	White Sulphur <u>TIF</u>	TIF Debt <u>Service</u>	American Rescue <u>Plan</u>	Other Nonmajor Governmental <u>Funds</u>	Total Governmental <u>Funds</u>
REVENUES							
Taxes:							
Ad valorem property taxes	\$ 6,943,576	\$ -	\$ 2,735,504	\$ -	\$ -	\$ 370,778	\$ 10,049,858
Alcoholic beverages tax	218,502	-	-	-	-	-	218,502
Hotel occupancy tax	1,133,396	-	-	-	-	-	1,133,396
Animal tax	-	-	-	-	-	10,390	10,390
Gas and oil severance tax	37,531	-	-	-	-	-	37,531
Other taxes	705,707	2,900	-	-	-	-	708,607
Coal severance tax		49,686	-	-	-	5,481	55,167
Licenses and permits	244,892	-	-	-	-	17,515	262,407
Intergovernmental:							
Federal	1,477,652	5,470	-	-	-	349,932	1,833,054
State	521,511	-	-	-	-	-	521,511
Charges for services	483,129	-	-	-	-	1,797,828	2,280,957
Fines and forfeits	33,854	-	-	-	-	51,343	85,197
Interest and investment earnings	8,428	637	8,205	285	138	3,232	20,925
Refunds	477,579	-	-	-	-	-	477,579
Reimbursements	-	-	163,813	-	-	605	164,418
Payments in lieu of taxes	309,899	-	-	-	-	-	309,899
Contributions and donations	373,017	-	-	-	-	-	373,017
Miscellaneous	347,722					26,802	374,524
Total revenues	13,316,395	58,693	2,907,522	285	138	2,633,906	18,916,939
EXPENDITURES							
Current:							
General government	6,764,153				10	38,121	6,802,284
Public safety	5,290,130	-	-	-	10	485,836	5,775,966
Health and sanitation	168,801	-	-	-	-	465,650	168,801
Culture and recreation	1,128,032	-	-	-	-	664,927	1,792,959
Economic development	1,128,032	-	233,453	-	-	004,927	233,453
Total expenditures	13,351,116		233,453		10	1,188,884	14,773,463
Excess (deficiency) of revenues	13,331,110		233,433		10	1,100,004	14,773,463
	(24.721)	58,693	2,674,069	285	120	1,445,022	4 1 42 476
over expenditures	(34,721)		2,074,009	283	128	1,445,022	4,143,476
OTHER FINANCING SOURCES (USES)						
Transfers in	1,470,757	-	-	-	-	532,383	2,003,140
Transfers (out)	(532,383)	-	-	-	-	(1,470,757)	(2,003,140)
Proceeds from the sale of assets	3,754	<u></u> -					3,754
Total other financing sources (uses)						(938,374)	3,754
Net change in fund balances	907,407	58,693	2,674,069	285	128	506,648	4,147,230
Fund balances - beginning	4,167,706	360,866	3,466,249	2,721,813	- -	2,730,262	13,446,896
Fund balances - ending	\$ 5,075,113	\$ 419,559	\$ 6,140,318	\$ 2,722,098	\$ 128	\$ 3,236,910	\$ 17,594,126

The notes to the financial statements are an integral part of this statement

GREENBRIER COUNTY, WEST VIRGINIA STATEMENT OF REVENUES, EXPENDITURES AND CHANGES IN FUND BALANCE - BUDGET AND ACTUAL - GENERAL FUND For the Fiscal Year Ended June 30, 2021

	Budgeted Am Original	<u>iounts</u> Final	Actual Modified Accrual Basis	Adjustments Budget Basis	Actual Amour Budget Basis	Variance with nts Final Budget Positive (Negative)
REVENUES						
Taxes:						
Ad valorem property taxes	\$ 7,065,842	\$ 7,065,842	\$ 6,943,576	\$ 81,346	\$ 7,024,922	\$ (40,920)
Alcoholic beverages tax	100,000	100,000	218,502	-	218,502	118,502
Hotel occupancy tax	1,250,000	1,250,000	1,133,396	-	1,133,396	(116,604)
Gas and oil severance tax	55,000	55,000	37,531	-	37,531	(17,469)
Other taxes	360,000	360,000	705,707	-	705,707	345,707
Licenses and permits	180,900	180,900	244,892	-	244,892	63,992
Intergovernmental:						
Federal	50,000	50,000	36,223	-	36,223	(13,777)
State	400,000	522,842	593,308	-	593,308	70,466
Local	-	-	1,369,632	-	1,369,632	1,396,632
Charges for services	405,232	405,232	483,129	-	483,129	77,897
Fines and forfeits	200	200	33,854	-	33,854	33,854
Interest and investment earnings	65,000	65,000	8,428	-	8,428	(56,572)
Refunds	400,000	2,162,081	477,579	(96,246)	381,333	(1,780,748)
Payments in lieu of taxes	270,000	270,000	309,899	-	309,899	39,899
Contributions and donations	-	-	373,017	-	373,017	373,017
Miscellaneous	326,600	326,600	347,722	<u> </u>	347,722	21,122
Total revenues	10,928,774	12,813,697	13,316,395	(14,900)	13,301,495	487,798
EXPENDITURES						
Current:						
General government	5,930,908	10,457,618	6,764,153	536,151	7,300,304	3,157,314
Public safety	6,168,760	6,284,375	5,290,130	-	5,290,130	994,245
Health and sanitation	87,600	172,201	168,801	-	168,801	3,400
Culture and recreation	1,250,000	1,255,147	1,128,032		1,128,032	127,115
Total expenditures	13,437,268	18,169,341	13,351,116	536,151	13,887,267	4,282,074
Excess (deficiency) of revenues						
over expenditures	(2,508,494)	(5,355,644)	(34,721)	(551,051)	(585,772)	4,769,872
OTHER FINANCING SOURCES						
Transfers in	1,958,494	1,958,494	1,470,757	100,000	1,570,757	(387,737)
Transfers (out)	-	-	(532,383)	(532,383)	-	-
Proceeds from the sale of assets			3,754	(3,754)		
Total other financing						
sources (uses)	1,958,494	1,958,494	942,128	628,629	1,470,757	(387,737)
Net change in fund balance	(550,000)	(3,397,150)	907,407	277,578	984,985	4,382,135
Fund balance - beginning	550,000	3,397,150	4,167,706	(167,145)	4,000,561	603,411
Fund balance - ending	\$ -	\$ -	\$ 5,075,113	\$ (89,567)	\$ 4,985,546	<u>\$ 4,985,546</u>

The notes to the financial statements are an integral part of this statement

3. Pistol; 4. Mentor 1. Dense 2. Serve; uoiznios

SCRAMBLERS

PUZZLE ANSWERS

November 4, 2021 7:00 p.m. The City of Lewisburg Planning Commission will meet in person in regular session on Thursday, November 4, 2021 in the Paul R. Cooley Council Chambers, or by Zoom tele-conference. For information on how to participate, contact Marsha Cunningham at 304-645-2080 no later than 4:00 p.m. on Thursday, November 4. On the agenda:

LEGAL

Notice of Public Hearing

Lewisburg Planning Commission

- 1. Call to Order.
- Approval of the Minutes October 2021
- Comments from the public:
- Public Hearing: Rezoning request, Brian Richards, 1347 Jefferson Street North, from R1 to OR Public Hearing: Rogers Holdings LLC, and James Wrzosek,
- rezoning request from R1 to OR
- Public Hearing: Janet Weikle and James Brackenrich II, rezoning request, deed book 414 page 673, district 10 map 15, parcel 118, rezoning from R1 to OR
- Public Hearing: Janey Kortas, 1329 Jefferson Street North, request for rezoning from R1 to OR
- Comments from the Commissioners: Comments from the Planning and Zoning Officer Marsha
- Cunningham 10. Adjournment

The next scheduled meeting for the Lewisburg Planning Commission will be held on Thursday, December 2, 2021 with a deadline of De-

GOT LEGALS?

LEGALADS@MOUNTAINMEDIANEWS.COM

Ļ	3	7	2	9	L	G	8	6
6	9	8	ω	G		Þ	2	L
2	G	L	ħ	8	6		ω	9
9	8	ŀ	۷	2	3	6	9	7
3	6	5	8	ħ	9	7	ŀ	2
7	۷	2	6	ŀ	G	8	9	3
9	ŀ	6	9	3	†	2	L	8
L	2	9	ŀ	6	8	3	ħ	9
8	7	3	9	۷	2	9	6	ŀ

_			_			_		_			_		_	_		-			.,	_
=	S	N	3	S		3	N	0	M	Α	а		а	3	N	3	К	Я	A	а
3	В	0	٦	Ξ		N	A	9		٨	3		Ξ	1	A	Я	၁	3	Х	3
S	S	3	В	U	N	A	γ	Э	Я	0	Ы		Э	Ν		Τ	1	0	∃	Я
- [A	٦	A		Ξ	٦	Я	Э	В		0	Э	а	0	Я		S	A	٦	A
			S	0	٦	0	В			Н	Э	Я	3	Ь	Τ	0	Я	Я	A	В
Я	Э	Ν	0	Э	A	M		A	Ν	A	S	A			S	В	A			
3	К	Ι	Ь	П	Н	Τ	Ν	M	0	О			N	A	U	Н	0	3	Z	S
3	٦	A	Ь				0	Ι	1		Я	Τ	A	a	A			S	I	0
D	Э	Я	0	Τ	N	3	Μ		S	D	A	Μ	0	N		3	Τ	n	0	Я
				1	0	Ь		Ι	N	0	8	A	Я	3	а	N	n	0	٦	Ь
3	N	Ι	S	0	Я	A		Α	٦	0	S	Ι		а	Ε	N	0	Я	Ь	A
I	n	C	Н	1	A	Н	Ι	Э	٦	٦	n	M		а	٦	0				
S	Э	A	0	٦		S	Э	Ν	0	В	I		Ι	A	Ь	a	Ν	A	Ι	S
A	0	В			a	3	0	0	0		A	Я	Ι				3	I	S	3
Τ	N	A	Ν	Э	3	Я	Ь			Э	T	A	К	S	Т	3	К	О	0	Н
			Т	Я	I			S	3	S	S	3		Я	3	ī	M	0	Н	S
Т	A	Я	a	Ξ	Я	A	Я	4	N	Ī			人	3	٦	7	A			
I	N	Ξ	а		3	0	3	ī	N		Α	Ν	A	۸	ī		Н	S	3	Τ
S	Э	Я	A	Ν	S	N	3		Y	Τ	Я	Э	В	0	Я	Ь	3	7	0	S
n	1	n	7	0	N	0	Н		Я	3	9	a	3	1		Ī	3	3	В	A
a	Ξ.	٦	A	Я	I	Ч	S		<u>-</u>	M	A	3	-	ď		S	Μ	3	0	٦
_				_	<u> </u>							_								

VISIT US ONLINE AT WWW.MOUNTAINMESSENGER.COM

West Virginia Division of Highways **Greenbrier County**



146 Stonehouse Road Lewisburg, WV 24901

HIRING EVENT

Wednesday, October 27, 2021 9:00 am to 4:00 pm

Great Benefits!!

*Open Interviews

- Must bring your driver's license!
 No paper applications accepted!

*Assistance with the application will be available at the event. Bring a copy of your work history, in addition to driver's license.

To expedite the process, complete an online application online - Go to www.transportation.wv.gov - type "careers" in the search box".

Highway Engineer Design or Evaluation Unit

Office Assistants II & III

Transportation Worker I

Transportation Worker II

Equipment Operator

*requires A or B CDL

*requires PE

Opportunities for Pay Increases & Advancement!

Jobs Postings Are Already Available on Our Site

For application assistance or more information regarding WVDOH jobs, contact DOH Career Services via email at dohcareers@wv.gov or by calling 304-558-3111.



New Application Process & Site for WVDOH

This is <u>ONLY</u> for the WVDOH jobs

How to Find Current Open Job Postings!

There is a new process to apply for jobs with the West Virginia Division of Highways. WVDOH will only post jobs when there is a true vacancy. Postings are ONLY listed for application for a limited number of days. You will need to visit the new DOH Career website frequently to find the latest postings.





Go to our DOT website transportation.wv.gov



Scroll down until you see "WVDOT Careers" and click on it



View WVDOH Job Postings for Public Application