

Seven Virus Cases See Page 2

Halloween Events

See Inside This Issue

The Calhoun Chronicle



The Grantsville News

"Good Government, Pure Homes and Godly Hearts"

Whole Number 6984

Grantsville, West Virginia 26147

Thursday, October 6, 2022

Serving Calhoun County Since June 12.

1883



Calhoun's Tyler Nelson (72) and Jayton Gibson (20) block the right side of the Paden City defense as Ian Persinger (7) picks up 22 yards during the Red Devils' 36-0 victory on Friday during the annual homecoming game. See story on Page 5 and additional photos on Page 16.

FRN Awarded \$250,000 Grant To Fund Family **Support Center**

by Jamie Mullins, FRN Board Vice President

In late March, Calhoun within the community.

Center grant, made avail- case management. ablethrough W. Va. DHHR, allows organizations to

request up to \$250,000 to operate a family support center in their county.

Family support centers Family Resource Network are direct service-providdirector Tina Persinger ing organizations that was made aware of a are able to provide remajor grant opportunity sources and assistance, that could transform the such as food, clothing, FRN services provided utility expenses, cleaning products, job assistance, The Family Support referrals, trainings, and

> When Persinger learned (Continued on Page 2)



2022 Homecoming Scenes





Breast Cancer Awareness Month Recognized At Co. Courthouse

National Breast Cancer courthouse, along with hearts we leave behind, was previously juried survived breast cancer. and hung in the West Vir- A plaque with the qu Charleston.

Awareness Month is being a corkboard on which is not to die (--Thomas recognized at Calhoun people may place a free Campbell).' Pieced by County Courthouse with pink ribbon honoring a Martha J. Harris, and the display of a quilt that loved one who died or quilted by Shirl Badgett in

A plaque with the quilt ginia Cultural Center in states, "In loving memory have a loved one honored, The quilt, pieced by 1970). A woman I never to the courthouse, can call Martha Harris and quilted met, but through her 354-6725 and a ribbon will by Shirl Badgett in 2014, daughter, Patty Cain, be filled out with the name is part of a display in the I learned . . . 'To live in and put on the board.

People who want to of Lenore Collins (1928- but are unable to make it



Shown with the Breast Cancer Awareness quilt on display at the courthouse are Patty Cain (left) and Martha Harris. The quilt was made in honor of Cain's mother, Lenore Collins.

Commission Lists Tuesday's Agenda --Approve

Calhoun county commission has announced Sept. 12 and Sept. 22. the following agenda for Tuesday's 9 a.m. meeting in the courthouse little and OES; ambulance 1234; by Park; password, toll free):

- -- Call to order.
- --Pledge of Allegiance. quest Halloween parties;
- -- Delegations/requests.
- --Reports:E-911,LEPC
- courtroom (also by Zoom service; Wood Festival; meeting, #5936021621; CRI; Calhoun County 4-H programs; phone, +13126266799 or FRN; home confinement;
 - Area Development Corp. --New business: Re-
- minutes: Financial Statement for FY22.
 - --Old business: Sheriff's vehicles.
 - --Personnel items.
- --Appointments boards and authorities: Resignation, Donald Pitts, Little Kanawha Area +19292056099 (both are sheriff; Little Kanawha Development; Resignation, Donald Pitts, County Planning Commission.
 - (Continued on Page 2)

BITUARIES

No obituaries reported.

Obituaries of local interest are free and subject to editing for space, conciseness, and content, which includes direct descendants, their spouses, if clearly stated as such and are local residents, number of grandchildren, etc. Information must come from a funeral home. Memorials and obituaries are available as a paid advertisement.

Conservation District Lists New Approved Landowner Programs

According to Little Kanawha Conservation District, the following county landowners have been approved for the Agricultural Enhancement Program for FY23 in the district:

Critical Area Planting: Mike Murphy, James 1,095 probable.

Exclusion Fence: Jean Freeland, Roman Rader, cases remain the lowest of Justin Ellison, Ott Martin.

Heavy Use Protection Area: Mike Murphy, Justin Dennis, Douglas West, Craig Karwacki, Chad Ward, Tina Knopp, Delores Longfellow, Henry Linden, Jr., Adam Linkinogger, Tony McVey, Michael Sutton, remained at 15 since May

Erin Nichols, William Rogers, Justin Ellison, Holly Divins-Stoll, Danny Cox, Sandra Hoverkamp. Invasive Species Management: Charles Price, counties, in Brian Tackman, Scott Matheney, Keith Pavlischek, to Calhoun, in the last cases were 2,891,969,

Mark Tolley, Sandra HoverKamp, Gary Joy, Jamie week (and county totals/ Huffman, Daniel Harper, Johnny Jones, Roman Rader, Timothy Crooks, Justin Dennis, Andrew Theys, Eric Conrad, Ott Martin, Doy Harris, Todd Cole, Ben Morgan, Roger Pettit, Ronnie Harper, John Whippen. **Lime**: Keith Pavlischek, James Westfall, Jason (2,627/50); Ritchie, Stewart, Mahlon Miller, Jason Wood, William Rogers, (2,852/32); and Wirt, 1

Eric Conrad, Greg Carden, Thomas Lauderman, (1,695/26). Brian Fields, Russell Moore, Justin Stewart, George Somerville, Danny Cox, Jerry Ellison. Pasture Division Fence: Gary Joy, Ronnie fourth straight week.

Harper, Steven Jett, Paulette Burdette, Christiana **Pollination**: Sharon Christ, Gilbert Brooks,

Jr., Greg Carden, Scott Sigley, Teresa Wagoner, Dale crease from the previous Cunningham, Herbert Andrick, Jackie Griffith, Chad Duvall, Neil Christiansen, Richard Bonar, Joseph Garrett, Sharon Christ, Scott Sigley, Jackie Griffith.

Urban Agriculture: Brian Tackman.

Watering System: Linda Smith, Troxel Metheney, Carrol Collins, Paulette Burdette, Denver Nelson, reported by DHHR in the Adam Linkinoggor, Mike Sutton, Charles Hibner.



USPS 083200 -- ISSN: 1040-399Y INDEPENDENT DEMOCRATIC **NEWSPAPER** ESTABLISHED JUNE 12, 1883

Published by Mountain Media, LLC Published weekly as a periodical postage paid at the

Post Office in Grantsville, WV 26147, under the act of March 3, 1979. Subscription price in Calhoun County is \$35; other West Virginia residents, \$40; and out-ofstate, \$45. Minimum subscription: 6 months. Bundle with online for \$59 per year. **POSTMASTER:** Send address changes to:

THE CALHOUN CHRONICLE 353 Main St., P.O. Box 400, Grantsville, WV 26147

> Phone 304-354-6917 Fax 304-354-6917 email contact@calhounchronicle.com

PUBLISHER Michael Showell, 354-6917 EDITOR Newton Nichols, 354-6917 ADVERTISING Bill Bailey, 354-6917 TECHNICIAN Bill Bailey, 354-6917 OFFICE MANAGER ... Gabriella Brown, 354-6917

Calhoun Chronicle Subscriptions

Please fill out the form below and mail to:

The Calhoun Chronicle PO Box 400, Grantsville, WV 26147

For information, call 304-354-6917

SUBSCRIPTION RATES:

	1 year	6 months
In-County:	\$35.00	\$19.50
In-State:	\$40.00	\$22.00
Out-of-State:	\$45.00	\$24.50
Bundle with o	nline for \$59	per year.

Name	 	
Address		

Address			

Town

Zip

Subscription: New Renewal

State

Make check or money order payable to: Mountain Media, LLC

11 New Cases: 1,097 Confirmed, 1,095 Probable

Dept. of Health and Human are 7,436. Resources, Calhoun had the previous week.

green since Sept. 21.

three confirmed and eight was 348,744, a decrease probable. The county's for the 11th straight week total is 2,192 cases since from 396,479, 414,344, the pandemic began--1,097 confirmed

all counties, and probable cases remain the highest percentage in West Virginia. County deaths have 3, the lowest in the state.

Net new cases in area addition are: Braxton, (4,757/48); Roane, (4,123/43);Gilmer, (2,445/22); Clay, 3

Cases now total 20,691.

New West Virginia cases were 2,084, a defour weeks of 2,727, 3,668, 5,707 and 5,696. Total cases during the residents have been fully pandemic are 601,520.

The number of deaths last seven days was 34, two more than last week's previous week's 26. Total from last week.

According to W.Va. deaths in West Virginia

The daily percent posi-11 COVID-19 cases in the tivity for West Virginia last week, up from seven was 9.0 on Tuesday, and has averaged 7.0 percent The county has been other the past week.

The number of new The 11 cases included cases in the United States 468,755, 614,482, 655,and 697, 657,690, 778,018, 827,955,887,303,919,743 Calhoun's confirmed and 936,492. Total cases since the pandemic began are 98,254,659.

> New deaths in the U.S. were 3,178, an increase for the third straight week from 3,052, 2,995 and 2,722. Total deaths are 1,084,893. New weekly worldwide

> showing a decrease from 3,103,662, and closely matching the previous week's total of 2,871,031. Since the pandemic began,

worldwide cases reported

total 622,839,567.

Worldwide deaths in New cases in the area the last week were 9,797. were 48, down for the nearly the same number from the previous week, 9,760, and higher than the

> 6,861 deaths two weeks ago. Total deaths from the pandemic are 6,555,344. DHHR reported that 995,043 West Virginia

vaccinated (55.5%), an increase of 1,242 in the

last week. There have 571,481 booster shots 32 and six more than the given, an increase of 6,064

SPECIAL EVEN

Wednesday, October 5 Calhoun's Landon Ben-

nett plays the last round in the state golf tournament p.m. at Oglebay Resort.

Thursday, October 6

CM/HS cross country team participates in Elk River Trail Invitational, Clay, 4 p.m.

CMS football team hosts Webster County, 6 p.m.; 8th grade night.

Calhoun County Commission public forum for citizens, courthouse little courtroom, 6 p.m.

Friday, October 7

Bluegrass style music Bear Fork Trading Post, Rt. 33E, Stumptown, beginners, 7 p.m.; advanced, 8 p.m.

Saturday, October 8

CM/HS cross country team participates in Wirt County Wetlands Invitational, 9 a.m. CCHS volleyball team

hosts Paw Paw and Clay County, 11 a.m.

Calhoun Youth football teams play at Ravens- Stump St., 6 p.m. wood, 1 p.m.

country music, Lions Club building, Grantsville, 6

Sunday, October 9 Homecoming at Strait

Creek Baptist Church, 10 a.m. throughout the afternoon. Monday, October 10

COLUMBUS DAY.

Calhoun County board of education meeting, Arnoldsburg Elementary School, with Local School

Improvement Committee, 5:30 p.m.; work session, 4:30 p.m. Tuesday, October 11 County commission meets in courthouse little courtroom and also virtually (using zoom),

9 a.m.; #5936021621,

phone, +13126266799 or

+19292056099 (tall free)

1234;

password,

Wednesday, October 12 CCHS volleyball team plays at Gilmer County, 6

football team plays at Gilmer County,

Democrats will meet in the courthouse little courtroom, 6 p.m.

Thursday, October 13

CCHS volleyball team hosts Braxton County, 6

Friday, October 14

CCHS varsity football team plays at Gilmer County, 7 p.m.

Bluegrass-style music classes, Bear Fork Trading Post, Rt. 33E, Stumptown, beginners, 7 p.m.; advanced, 8 p.m.

Saturday, October 15 Calhoun Youth playoffs

begin, seedings and times to be announced.

CCHS volleyball team plays at St. Marys, with Gilmer County and Roane County, 10 a.m. Bingo, Lions Club, 103

Night in the Village,

Bluegrass, gospel and Heritage Village, Calhoun County Park, 6 to 8 p.m.

Agenda--(Continued from Page 1)

contracts,

--Grants,

applications, resolutions: Proclamation, **Breast** Cancer Awareness Month; Office rental agreement, Little Kanawha Area Development Corp.; Local Economic Development grant program resolution; Courthouse facilities grant and resolution.

--Erroneous tax assessments/consolidations.

--Fiduciary items. --Financial

Financial report, Sept., 2022; Invoices paid, need to be approved. --Bonds, wills, settle-

ments and orders.

--Adjournment: Next meeting is Monday, Nov.

Around Calhoun

We seem to be in the middle of the annual fall avian migration doldrums. Even with four squirrels and two chipmunks stuffing their little cheeks full of sunflower seeds, as well as a menagerie of birds, we are ending every day with for all those who would our feeders still about half full of seeds.

Once everything settles down, I figure we will be back to having an empty feeder at the end of the day, but we don't mind.

We love to watch the antics of the critters, as they posture themselves and jockey for position at the feeders, or just hang out and watch for an opening they can ex-

I guess the fact that Halloween is right around the corner is the reason that we are starting to

see more cobwebs in our house. I mean, spiders are not making these things are they?

Jeanne uses the duster

on these webs every day and they just keep coming back. Who knew that spiders were so helpful with decorating at least for one holiday? I hope they don't get mad at us for destroying their Halloween decorations,

I hear that some folks have an elf on a shelf that helps with Christmas decorations, or sometimes just causes mischief. What's going to be next, leprechauns for St. Patrick's Day?

A little half-naked flying imp with a bow and arrow helping out with St. Valentine's Day?

I guess I will have to watch and see.

I accidentally stepped on a woolly bear weather prognosticator over the weekend. Of course, it was all black, and we know what that is supposed to mean: winter weather like it used to be--cold, snowy and just plain miserable rather be warm and cozy.

I, on the other hand, like my winters to be, well, wintry, with no damaging snow storms or blizzards, just plain old winter.

We have had at least one of our subscribers, who is a snowbird (heads down to Florida to spend the winter), call our office early last week to have their subscription put on hold until spring, and call us back on Monday to say that they were going to remain here for a while, so keep the Chronicle coming locally.

Unfortunately, winter home was in the path of last week's hurricane Ian.

I am very glad that they were still here in Calhoun County, instead of being in the hurricane's path themselves. Property can be rebuilt or sold, lives cannot.

Without saying anything political, I want to remind everyone that voting is one of the most important things that we do as Americans. Please think very hard before you cast your vote.

Who do you honestly think will be the best person in the post that you are appointing them to, because that person is going to hold that office until the next election, and it matters more what they can do, not what they promise they will do.

FRN Awarded--

(Continued from Page 1) of the available funding, she had just two weeks application; however, she on emergency situations. knew this was money that

Persinger and the neighbors create current data compiled by WVU Extension, develop grant proposal.

Calhoun was awarded the \$250,000 grant.

"This grant is 'program' changing for FRN, and hopefully, lifechanging for residents of the Calhoun community," celebrated the award.

"We have strived to items, etc.) in the past, but munity. it was always dependent upon donations smaller grants. So, the scope was limited. "This assures fully

stocked--the ability to assist with food, utilities, cleaning, hygiene, baby supply, laundry services, and even finding and gaining employment." While the grant award

was officially announced in July, FRN has been renovating its facilities, developing FSC usage guidelines, and learning about case management resources, and awaiting the arrival of funds. During that time, they

refurbished the former Thrift Store area (located in the basement) into a drop-in center, complete with meeting space, kitchen, children's area, and more.

"This grant allows

said Persinger of the opportunities it brings. "We have the ability to do to complete the grant more than put a band-aid

"We can now, more was needed in the county. effectively, help plans board worked through the to decrease the various weekend to prove organi- economic and emotional zational capacity, gather stressors in their lives and, old needs assessments and ultimately, get to a point of sustainability.

"I love the success a budget, and finalize the stories--watching people go from rock bottom to gainfully employed, in their own apartment, and secure."

While the center is in its early stages, services are now available to any family in Calhoun with said Persinger, as she youths under the age of

Be on the lookout for provide this variety of more on the opportunities services (food, clothing, for support this brings cleaning products, baby to members of the com-

Vaccinations Free COVID-19 vacci-

nations are available to all West Virginians ages 5 and older. Anyone interested in

being vaccinated may visit Vaccinate.wv.gov or call West Virginia Vaccine Line, 1-833-734-0965, Monday to Saturday.

Nobe Cemetery Money is needed to

put a roof on the shelter. Send donations to Barb Roberts, 359 Nobe Road, Big Bend, WV 26136. For info., call 354-7329.

Lions Club Bingo Lions Club bingo will

be held in the Lions Club Building, 103 Stump St., Grantsville, on the first FRN to directly help and third Saturdays of

This Week In History

The following reports are taken from The Calhoun Chronicle archives:

1922, 100 years ago

The enrollment to date at **Grantsville Graded School** is as follows:

15, Fifth Grade 16, Fourth Grade 13, Third Grade 11, Second Grade 26, First Grade 27; total 135.

Work is progressing very nicely and the teachers desire the cooperation of all the parents.

The attendance for the first month was very good, averaging about 98 percent. A large number was neither absent nor tardy for the first month.

Alma Ayers made the highest score in the first monthly test--88 percent, while Greta Stalnaker was a are realistically limited to going as far as Jupiter. The close second with 87.67 percent. In the seventh grade, planets beyond could not be reached by a spacecraft of Evangeline Miller had the highest average, with Louise reasonable size without uncontrollable drifting. Stump a close second.

for the school. They were placed in the first and second grade rooms.

Some repair work is being done about the building at the present time. Some new equipment has been added and we are daily expecting our supplementary readers for the lower grades.

Louise Stump and Mary Harris have been appointed librarians for the seventh and eighth grades.

Report of Lemuel's Run School for the first month beginning Sept. 24 and ending Sept. 29 is as

Boys enrolled 11, girls 11; total, 22. Average daily attendance, boys, 96 percent; girls, 100 percent. Those perfect in attendance:

Harold Knight, Willard Kirby, Forest Kirby, Harry Rothwell, Asher Stockwell, Charles Thomas, Minnie Knight, Melba Kirby, Estelle Rothwell, Almeda Thomas and Minnie Thomas.

1947, 75 years ago

Trivia facts from across the country:

Only three states in the nation do not require driving tests before an automobile driver's license is issued. They are Kansas, South Dakota and Missouri.

In the 24 years that records of car accidents and fatalities have been kept, about 750,000 Americans have died on the country's streets and highways, over half as many as have been killed in all the wars in which this country has been engaged.

Nearly 30,000 Americans will lose their lives in automobile accidents in 1947.

The experts say that a dollar today is worth about as little as it will be at any time until a war or until an inflation that might follow a deep depression

Alaskan Red Salmon packers expect to equal their 10-year average pack this year, which is 900,000 cases against 600,000 in 1946.

Career training will be founded by Ford Motor Co. to the outstanding students of the country between the ages of 20 and 29. Selection will be made from 120 colleges beginning this fall. Only those will be selected who can meet high standards of scholarship, enterprise and personality.

One California company is planning on shipping eight car loads of orange juice a week to the East, where it will be delivered each day by Eastern dairies to homes on their milk routes.

According to a recent report by the American Anthracite Institute, a worldwide shortage of fuels will

Canada is making plans to transport some 3,000 persons displaced by the war from Europe each month. Twenty planes will be added to the Trans-Canada Airlines to assist in the job. The movement is being handled by the Canadian Reconstruction Dept. The program will get under way this month. Canadian officials will select desirable men and women and settle them in the wide open spaces of that great country.

Illinois has just finished harvesting one of the largest peach crops in recent years. The crop was estimated at 2,300,000 bushels, worth about six million dollars. Wholesale prices ranged from \$2.25 to \$2.50 a bushel.

1972, 50 years ago

occur this winter.

The first major school bus accident in Calhoun County occurred last Friday at 7:55 a.m. on the White Pine road. Fortunately, only the bus was damaged, and the driver and seven students aboard were unhurt, except for some very minor abrasions.

The 54-passenger bus was making the morning trip through White Pine, traveling over the narrow pavement. Met was a Datsun pickup truck, less than Parkin a quarter of a mile from Cherry Fork Church. The driver eased the wheels off one side of the road and then attempted to get back on the pavement. The rock and soil on the berm gave way, and the bus overturned, landing about 25 to 30 feet from the highway. Both vehicles were estimated to be going seven or less miles per hour when the mishap occurred.

Property damage to the bus was estimated to be

The students were taken to the hospital emergency for examination.

TAKING APPLICATIONS!

Efficiencies and 1, 2, &3 Bedrooms

We pay gas, water & trash service. Tenant pays electric.

Calhoun Homes, Inc.

Mt. Zion, WV 26151

Office Hours Monday - Friday, noon to 4 p.m. Call 304-354-6884 with questions





by Dr. Jerry D. Wilson, Emeritus Professor of Physics, Lander University



Question: I read that using rockets alone, a Eighth Grade 16, Seventh Grade 17, Sixth Grade spacecraft can only visit as far out as Jupiter, but we have a spacecraft that that can travel to Saturn and beyond. How is this possible? (Asked by a curious

> **Reply**: This is a good scientific question, so get your thinking caps on! When it comes to rockets, one of the main considerations is fuel versus payload. The more fuel, the smaller the payload, and vice versa. Using current rocket technology, planetary spacecraft

After using up fuel, the spacecraft would still The board of education had two sand tables built be moving, but space is pretty big. The idea is to get there in a reasonable time frame. You couldn't use the rockets to speed things up or to navigate and change

> Even so, consider a spacecraft on its way to Saturn. An example would be the spacecraft Cassini, which was scheduled to get to Saturn in 2004, almost seven near present Moorefield years after its 1997 launch. This was accomplished by using the freebie of gravity in a clever scheme called "gravity assist" (also known as the "flyby" or "sling shot" maneuver). In its spiraling path, the spacecraft flew by Venus twice, Earth once and then on to a Jupiter flyby in 2000.

In coming close to a planet, the gravitational interaction between the spacecraft and the planet increases, and there is an exchange of momentum and energy. Basically, the spacecraft approaches from "behind" the planet and leaves in "front" (relative Rothwell, Pearl Rothwell, Annabelle Rothwell, Nellie to the planet's orbital motion). As a result of this interaction, the spacecraft receives a "kick" of energy Eva Starcher, Teacher in the forward direction. You probably know from physics that things are "equal and opposite," and the planet gets an opposite kick. The planet is so much more massive than the spacecraft that the planetary effect is unnoticeable.

> This is a bit complicated, but let me try to make it easier to understand using an analogy. Consider a roller derby "sling shot" maneuver. A skater approaches a teammate from behind. They interact (join hands) and the teammate pulls the skater on by, giving them more energy and he moves off faster in the forward direction.

> The first swing by was used in 1973, and since then, there have been quite a few in our space program. A good example was the Voyager 2 spacecraft that made a swing by of Jupiter, Saturn and Uranus, while on its way to Neptune. After reaching Neptune, there was another swing by that sent the spacecraft out of the solar system--and, it's still going. Far out!

C.P.S. (Curious Postscript): "Only those who highway from a set of his will risk going too far can possibly find out how far crosses. one can go." --T.S. Eliot.

Curious about something? Email your questions copal Church created the to Dr. Jerry Wilson at curiosity.corner@yahoo.com. Selected questions will appear in the Curiosity Corner.

Youth Teams Sweep Visiting Webster Co. Oct. 9, 2014: Following court rulings and

visitors.

Calhoun A Team recorded a 6-0 forfeit over Webster.

and came away with a 33- contests. 14 victory.

Heiney 7-141 Colten (TDs, 84, 17, and 1 EP), Quinten Parkin Raines Riddel 1-2.

C Team defense: tackles, Haygan Houchin top playoff seed. 10, Carper Summers 3, Raines Riddel 3, Quinten Braxton Carter 2, Colten Heiney recovery), (fumble Michael McClain 1, Scarlett Probasco 1, Thorin Gungle 1.

Calhoun's undefeated B Team shutout Webster 56-0.

B Team offense: rushing, Bentley Snodgress 4 carries-106 yards (TDs, 4, 34), Josh Hardbarger 7-101 (2 TDs, 11, 14), Tyler Mayle 2-57 (1 TD, 40), Grayson Laughlin 2-29 (TD, 6), Liam Yeager 1-32 (TD, 32), Jase Farley 4-58 (TD, 32), Brantley Schoolcraft 3-42 (TD, 9), Silas Cunningham 2-4, Chandler Cottrell 1-8 (1 EP) Carter Thompson 1-3 games play at Roane. (1 EP).

B Team defense: tac- Sunday, Oct. 30, winners kles, Grayson Laughlin of Oct. 22 and Oct. 23 recovery)

The Calhoun Little Red fumble recoveries), Tyler Devils hosted Webster Mayle 4, Tristan Rogers County at CM/HS on 3, Silas Cunningham 2, Sunday, and swept the Carter Thompson 2, Liam Yeager 2, Josh Hardbarger 2, Chandler Cottrell 1.

Next Games

Calhoun will travel to The C Team played its Ravenswood on Saturday best game of the season for the final regular season

A Team and C Team will C Team offense: rush- be playing for bragging ing, Haygan Houchin 11 rights and trying to finish carries-137 yards (TDs, up the season with two 61, 27, 10, and 2 EP), consecutive wins, as both are statistically eliminated from the playoffs.

B Team will try to finish off its undefeated season and hold onto the

Youth Football

Calhoun Youth football teams, A (5th and 6th grades), B (3rd and 4th grades), and C (kindergarten, 1st and 2nd grades) schedule:

Ravenswood, 1 p.m.

Playoff schedule for South Division begins on Oct. 15.

First round, Saturday, Oct. 15, 1st and 3rd seeds play at Clay; Sunday, Oct. 16, 2nd and 4th seeds play at Tyler.

Second round, Saturday, Oct. 22, winners of Oct. 17 games play at New Martinsville; Sunday, Oct. 23, winners of Oct. 16

Championship game, games play at Ritchie

This Week In West Virginia History

happened www.wvencyclopedia.

Oct. 6, 1864: Labor activist Sarah "Mother" Edmond, Fayette County. She was involved in the United Mine Workers of America from the organization's early beginnings in the late 19th century.

Oct. 7, 1747: Pioneer Ebenezer Zane, founder of Wheeling, was born on the South Branch of the Potomac River, in Hardy County.



Oct. 7, 1900: Poet Roy Boone County. He was the founder of the West Virginia Poetry Society and served as the state's poet laureate for 38 years.

Oct. 8, 1993: The Rev. Bernard Coffindaffer died unexpectedly of a heart attack. Starting in 1984, he began erecting clusters of crosses in West Virginia and other states. He was buried in Nicholas County, just across the

Oct. 9, 1877: The Epis-Diocese of West Virginia. the new diocese met at St. John's Episcopal in Charleston, with 14 clergy and 16 lay delegates.

Oct. 9, 2014: Follow- Virginia. by Kevin Cunningham Bentley Snodgress 5 (2 announcements by the governor and the attorney general, same-sex marriage was effectively legalized in West Virginia.

Oct. 10, 1774: Shawnee warriors led by Cornstalk were defeated at the Battle of Pt. Pleasant. It was the only major engagement of Dunmore's War and the most important battle fought in present West Virginia.



Saturday, Oct. 8, at Lazzell was born in

The following events Maidsville, Monongalia from Sept. County. She was one 6-Oct. 12 in West Virginia of West Virginia's most history. To read about notable artists and is West Virginia's people, recognized as one of history, places, science, America's leading abstract arts and culture, visit painters and print makers.

Oct. 10, 1948: During a boat-racing event in Charleston, Chuck Yeager flew a Lockheed P-80 Blizzard was born in Shooting Star up the river and under the South Side Bridge, surprising boaters, audience and news media at the event.



Oct. 11, 1811: State founder and U.S. Sen. Waitman Thomas Willey was born near Farmington. He proposed the West Virginia Statehood Bill in the Senate and saw to its passage and later signing by President Lincoln. He was then elected as one of West Virginia's first two Lee Harmon was born in U.S. senators and served from 1863 to 1871.



Oct. 12, 1877: Howard The initial convention of Mason Gore was born in Harrison County. He served as U.S. secretary of agriculture and the 14th governor of West



Oct. 12, 2020: Actress Conchata Ferrell died. in Loudendale, Kanawha County, she was best known as Berta, the housekeeper, on the CBS sitcom "Two and a Half Men." She enjoyed a long career on stage, film and television.

e-WV: The West Virginia Encyclopedia is a project of the W.Va. Humanities 1310 Kanawha Blvd. E., Charleston, WV 25301; 304-346-8500 or www. wvencyclopedia.org.

DENTAL Insurance

from Physicians Mutual Insurance Company

Call to get your FREE Information Kit

1-855-405-3412

Dental50Plus.com/press

Product not available in all states. Includes the Participating (in GA: Designated) Providers and Preventive Benefits Rider. Acceptance guaranteed for one insurance policy/tertificate of this type. Contact us for complete details about this insurance solicitation. This specific offer is not available in CO, NY; call 1-800-969-4781 or respond for similar offer. Certificate C250A (ID: C250E; PA: C2500); Insurance Policy P150 (GA: P150GA; NY: P150NY; OK: P150OK; TN: P150TN). Rider kinds: B438, B439 (GA: B439B)

My Home Among the Hills

by Mellody Walburn

Fall didn't make me wait long this year, and for that I am thankful. The new season rolled in, and Mother Nature, with the help of Hurricane Ian, brought all things autumn. We have had cool, crisp, sunny days, and gray, gloomy ones. The temperatures dropped into the 60s during the day and 40s at night, and even the leaves have begun to change and fall. I flipped the calendar to October on Saturday morning, and it looked and felt like fall, both inside and out.

I was really glad that I had taken the time to move all of my warmer clothes into my bedroom last weekend. I wore sweaters, sweatshirts, jeans, and dress pants all week. I even wore my Ugg boots one day. I haven't needed a coat yet, but those are in the hallway closet when the time comes, along with scarves, hats and gloves.

My air-conditioner units have been turned off for the season, and I am gradually lighting the gas heaters in my home among the hills. I started with the main one in the basement to take the chill off the house, and after a rainy, chilly day lit the one in my upstairs bathroom too.

I had company visiting from Ohio this weekend, so on Friday I lit the fireplace in my living room and the heater in my bedroom. They are all set on low, but they have run quite a bit since I lit them.

Since I was warm and toasty in my house, I thought I better take care of my little feathered friends outside. My dad bought me a 50-lb. bag of sunflower seed, and I filled all of my feeders late last week. It didn't take long for the word to get out that my feeders were full. By Friday morning, the birds were back and quickly emptying all four feeders. I have already filled them again, and they will need my attention after school on Monday.

I had forgotten how calming it is to sit on my couch by the fireplace and just watch the birds come and go. My friend Amy, who was visiting, enjoyed it so much that she decided to buy a bird feeder for her

After the busy week I had, I was ready for some peace and quiet. The last week of September was homecoming week. This meant that I had to let go of my normal routine and schedule, and just go with the flow quite a bit. I will readily admit that this is not easy for me, but I tried. All of the special activities culminated on Friday with a pep rally and a parade. I am a senior advisor this year, so I am happy to report that the class of 2023 won the coveted Spirit

After lunch, we all boarded the buses and headed downtown for the parade. The kids look forward to this event, and everyone participating in the parade did a great job. I got a nice surprise when some of my family showed up in town to join the festivities. My nephew Michael and his girlfriend Sarah came in for the day to visit my parents, and they and my dad walked up to see the parade. They joined me on the courthouse steps to watch everyone go by. When the parade was over, I told them that I would be back soon, and boarded the bus to return to school.

Maricia made lasagna for dinner, and we all met up at my parents' house. I supplied the salad and garlic bread. We spent an enjoyable few hours catching up and meeting Michael's new little beagle Cletus, who is adorable. After we said goodbye to Michael and Sarah, I headed home to do a few more things before Amy arrived at 9:00. I wanted to add a blanket to her bed and make sure that I had everything I would need for breakfast.

We had a great weekend with Amy and her mom Jenn. We spent hours talking, laughing, and catching up on what had been going on in our lives since we had seen each other last. I love friendships where you can pick up right where you left off last. We also had the chance to show off some of the improvements that have happened at our homes and in our town.

We didn't let a little rain stop us. We took them to see the park and the new stargazers' cabin, and then we headed to the Sisters' Mercantile for a little shopping. It was fun to buy Jenn a birthday present, and I got a fall pillow and Thanksgiving sign for my

Our friends left early on Sunday, so I gave myself the day to just rest and relax. It was lovely, and now I feel ready to face the week ahead. October is going to be a busy month, but that's okay with me.

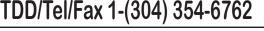


For the elderly 62 years of age or older, and disabled regardless of age.

- . Beautiful, quiet surrounds!
- Free trash pick-up, water & sewer
- Affordable rent
- On-site Management · Heating and A/C
- · Meals on wheels service
- Community room for resident's use!

ramblewood **V**





cordance with Federal law and U.S. Department of Agriculture policy, this institution is prohibited from discriminating on the sis of race, color, national origin, age, disability, religion, sex, familial status, sexual orientation, and reprisal. (Not all prohibits bases apply to all programs). To file a complaint of discrimination, write USDA to USDA, Assistant Secretary for Civil Rights, 1400 independence Avenue, SW. Stop 94.01, Washington, D.C. 20250-9410 or call toll free at (866) 632-9992 (English) or (800) 877-8339 (TDD) or (866) 377-8642 (English Federal-relay)

Letters to Mary and Other Communications

(This series is made possible through the efforts of Michael A. Ayers' descendants. The letters were preserved by Ayers' grandson Ashford Ayers and compiled into booklet form by Alice Ann Ayers Brown, great-granddaughter of Michael and Mary

Michael A. Ayers--A Calhoun Native In the Civil War

(Continued from Last Week)

We reformed our line, and rested on our arms during the afternoon, no further demonstrations being made but skirmishing along the whole line, till dark, when our troops were all withdrawn from the field, it being ascertained that the rebs had received heavy reinforcements and were too strong for us, and now commenced a march, such I scarcely ever expect to

We marched night and day, with the rebel cavalry in our rear fighting us all the time, and for 150 miles we marched thus scarcely resting long enough to cook our scanty meals, which was wholly obtained from the country across the Alleghany mountains. Numbers of men died from starvation and fatigue. John Sigler died at the eastern foot of Otter Mountain. Levi Proudfoot¹ died at Meadow Bluffs.

Oh, this march will cause an untold amount of anguish among friends at home. Those named as killed we could not even render them the poor and humble service of a soldiers grave, being so close to the rebel works we could not get them away. Oh, how it makes my heart ache to think of the poor fellows left there. What will be the feelings of their friends; God only can comfort them.

Dearest Mary: I can scarcely imagine how it is that I am here today, for its more than I ever expected, but I am safe, and untouched, though dangers have been thick on every side; God certainly has been with me, for I know the prayers of many friends have been continually offered for me, and I have never forgotten to daily implore His blessings, and I believe I have been protected by His power.

I hope that we may meet soon, for I will try to get back, if possible. I know you feel very anxious about me, and I would be so glad to meet you once more.

Martin is safe and well, I have not seen Alfred

If I could see you I could tell you a great deal that I have not room to write. My health is good, and I hope

In hope of seeing you, I remain as ever, your true and affectionate, Michael

Mollie S.

¹Levi Proudfoot is listed in "Calhoun County In the Civil War" as a Calhoun soldier, born in Barbour Co., died June 25, 1864, at Meadow Bluffs, Nicholas County, of exposure as a 24-year-old Private; joined the Union Army on Dec. 22, 1861.

U.S. Gen'l Hospital Parkersburg, W.Va. July 10th., 1864 Dearest Mary:

I again embrace the opportunity of writing you a fiew lines to inform you of my safe return to this

I am somewhat unwell, and last week was quite sick for a day or two, feel weak and weary, and think I shall remain in hospital for a week or two, indeed I am almost wore down. I came here at my own request. Col. Bukey, however desired me to go on with the Regiment, which left some time last night on the train for what point I do not know. Co. C. is however left and will leave this evening.

I saw Alfred this morning, and he told me what you said, about writing, and most gladly do I accept the invitation. I would be pleased to have a letter from you. Probably you have written in answer to my last but, it will go to "Piatt" and then to the Regiment, before it will come to me. But I would much rather see your own self now than to have a letter. I have tried to get my veteran furlough but failed, and now I don't know how I will manage to get the chance to come, for see you I will and must before I go to the Regiment again.

We came by steamboat from "Piatt" to this place, but had to change boats, about four times on account of the low water.

Mother is very unwell, but I hope she will soon recover. Mrs. Simpson is also sick, brother Adolphus has been fortunate enough to get a furlough for fifteen days and will rest very much in that time.

Indeed I have hardly spirit enough in me this evening to write anything of interest, and you must excuse me if my letter does not possess its usual

My kind regards to your mother and Rachel and all the rest of the family. With sentiments of esteem, I am as ever yours most truly,

M.A. Ayers

Miss Mollie Smith (Continued Next Week)

Absentee **Voting Applications** Absentee voting appli-

cations for the Nov. 8 General Election will be accepted in the Calhoun County clerk's office until Wednesday, Nov. 2.

Anyone needing an application can go to GOVOTEWV.COM call the clerk's office, 354-6725, and you will be

Middle School Football Schedule and Results September

1 8 So. Harrison 72 ... L

No statistics 8 28 George Wash. 12 W 14 30 Clay 52 L 22 0 Braxton 56 L

No statistics 0 Ravenswood 22 ... L 15 Wirt Co. 7th of 8 No statistics

October 6 Webster H 6 p.m. 12 Gilmer A 6 p.m. 20 Spencer A 6 p.m. 26 Regional at

Senior Citizens Menu

Menu for the Senior raw and margarine available garlic toast.

(Dining hall is open cook's choice. from 8:30 a.m. to 12:15

Thursday, Oct. 6: bean soup with ham, apple-cabbage slaw, fruit cocktail, whole wheat cornbread.

turkey, peas and carrots, mashed potatoes, fruit, whole wheat biscuit.

Monday, Oct. closed.

Tuesday, Oct. 11: fish, whole wheat roll.

spaghetti with meat sauce, placed on a list.

vegetable Citizens Center (2% milk applesauce, whole wheat

Thursday, Oct.

soup, fruit, whole wheat bread and crackers.

scale for meals: Individual monthly income, \$700 Friday, Oct. 7: cream or less, \$1.25 per meal; \$701 to \$800, \$1.50; \$801 to \$900, \$1.75; \$901 or above, \$2.

Friday, by

Volleyball Squad At Home, Saturday

Marys in straight sets, 25- Houchin 6 (2 kills, 1 assist, 5, 25-20, 25-23, on Sept. 11 digs), Marlee Hall (4 26. Chelsea McCumbers kills, 4 digs). (11) and Abi Waldron (10) scored in double figures for Calhoun. The Lady Red Devils

came within two points of sending their match against Wirt to a fifth and deciding set on Sept. 28.

Calhoun lost the fourth set, 29-27, and the match, 3 sets to 1.

Christee Craddock Joselynn Yeager (19), Chelsea McCumbers (14), Lauren Lovejoy (13) and Karlee Garrett (10) scored in double figures. Other leaders were

Craddock (13 assists, 12 digs), Yeager (13 kills, 15 digs), Garrett (23 digs), and Abi Waldron (9 assists, 11 digs).

Calhoun is scheduled to host Paw Paw and Clay County on Saturday at 11 a.m., and play at Gilmer County on Oct. 12 at 6

Monday, Sept. 26, Calhoun loses to St. Marys 25-5, 25-20, 25-23

Calhoun individual scoring: Chelsea McCumbers 11 points (2 aces, 4 kills, 1 assist, 12 digs), Abi Waldron 10 (2 aces, 9 assists, 10 digs), Joselynn Yeager, 8 (1 ace, 2 kills, 1 assist, 9 digs), Christee Craddock 7 (2 aces, 10 kills, 11 assists,

JV Results

Monday, Sept. 26, Calhoun JV loses to St. Marys JV 25-21, 25-12

Calhoun JV individual scoring: Faith McClain 7 points, Nyla Warner 7 (1 ace), Ashlyn Boak 6, Maycee Carter 6, Tiara Rogers 4, Emily Dennison 3.

Calhoun JV loses to Wirt JV 25-19, 25-13

Calhoun JV individual scoring: Nyla Warner 9 points, Faith McClain (1 ace), Tiara Rogers 5 (2 aces), Maycee Carter 4 (1 ace), Ashlyn Boak 4, Emily Dennison 3.

2022 Calhoun Varsity Golf Schedule and Results (All contests on the road)

August

3 North Bend

9th of 12 teams

5 Mingo Bottom 6th of 9 10 Glenville 3rd of 6

11 St. Marys 8th of 9 15 North Bend 3rd of 4

18 Roane Co. 3rd of 5

23 Riverside 3rd of 3 25 Mingo Bottom

2nd of 3 September

7 Roane 2nd of 2

8 Mingo Bottom 7th of 8

12 Roane Co. 5th of 6

14 Gilmer Co. 2nd of 4

17 Riverside 6th of 6 19 LKC 9th of 12

20 Roane Co. non-scoring 21 Gilmer Co. 3rd of 3

Friday, Oct. 14: light chicken salad, tomato

Suggested donation

Guests under age 60,

You may drive-by and macaroni and cheese, pick-up meals from 11 mustard green, fruit, to 11:30 a.m., Monday-Wednesday, Oct. 12: CCCOA, 354-7017, to be

The CCHS varsity vol- 15 digs), Karlee Garrett leyball team lost to St. 6 (1 kill, 23 digs), Mia

Wednesday, Sept. 28 Calhoun loses to Wirt 21-25, 25-22,

25-16, 29-27

Calhoun individual scoring: Christee Craddock 23 points (5 aces, 5 kills, 13 assists, 12 digs), Joselynn Yeager 19 (3 aces, 2 blocks, 13 kills, 3 assists, 15 digs), Chelsea McCumbers 14 (3 aces, 4 kills, 1 assist, 9 digs), Lauren Lovejoy 13 (1 ace, 1 block, 2 kills, 1 dig), Karlee Garrett 10 (23 digs), Abi Waldron 6 (9 assists, 11 digs), Marlee Hall 5 (1 block, 2 kills, 3 digs), Mia Houchin (3 kills, 5 digs).

2022 Calhoun Varsity Volleyball Schedule and Results

August 27 Ravenswood 2-0 W Sherman 2-1 W Ripley 1-2 L September Greenbrier West 0-2. L Webster 2-0 W Ritchie 0-2 L Roane 0-2 L

So. Harrison 3-1 W 13 Roane Co. 3-1 L 14 Ritchie Co. 2-0 L

Liberty-Harrison 2-0 L Lewis Co. 2-1 L Liberty-H 2-0 L Ritchie Co. 2-0 L.

RCB 2-0 L 21 Wirt Co. 3-0 L 22 Doddridge 3-0 W 26 St. Marys 3-0 L

28 Wirt Co. 3-1 L October 3 Webster Co. . A 6 p.m. 8 Paw Paw H 11 a.m.

(with Clay Co.) 12 Gilmer Co. ... A 6 p.m. 13 Braxton Co. H 6 p.m.

15 St. Marys A 10 a.m. (with Gilmer, Roane) 18 Webster Co. H 6 p.m. 20 LKC Placement... TBA

22 LKC Champ. TBA

24 Lewis Co. ... H 6 p.m.

JV Results

at South Harrison 2-0 ... W at Roane Co. 0-2 L at Wirt Co. 2-1 L vs. Doddridge Co. 2-1 .. W at St. Marys 2-0 L vs. Wirt Co. 2-0 L

Cross Country Saturday, Oct. 1,

at Ritchie County Calhoun cross country

teams (not enough runners to compete for team titles). Calhoun individual

places: High school girls,

Emily Sillaman 27:42.5 (59th of 79, 13th freshman), Chloe Sillaman 32:08.6 (76th, 20th freshman). High school boys,

Joshua Hixon 22:02.3 (58th of 87), Levi M. Morris 22:58.9 (68th). Middle school girls,

Carissa Sands 17:29.8 (87th of 115th, 25th sixth grader). Middle school boys,

Levi Sillaman 12:02.2



Jayton Gibson (20) is ready to fend off opposing Paden City tacklers. He picked up 64 yards on seven carries in the win.

Taylor Scores 22, Persinger 14 As Calhoun Limits Paden City

by Robert F. Bonar

On a cool, clear night, perfectly suited for football, the Calhoun County High School Red Devils hosted Paden City in the annual homecoming game on Friday.

CCHS made homecoming a truly happy occasion by dominating the Wildcats and handing them a 36-0 defeat. It was Calhoun's first homecoming victory since 2015 against Tygarts Valley.

The Red Devils won the toss and elected to receive. Following a 25yard kickoff return by Jayton Gibson, Calhoun moved the ball 66 yards to the Paden City three-yard

A 12-yard loss on fourth down ended the scoring threat and turned the ball a over to the visitors.

City took possession, carrier, resulting in a long Hunter Thacker picked off a Wildcat pass to reclaim possession at the visitors'

the Wildcats pay for their miscue, scoring on a 16yard touchdown run, just the Red Devils--without one play after having a either starting running touchdown called back for back--drove 50 yards in holding. Persinger added eight plays to score the the extra points, staking final touchdown of the the CCHS to an 8-0 lead.

Calhoun scored again early in the second quarter, began in the third quarter, with Owen Taylor racing culminated in the fourth, 49 yards down the left with Taylor covering the sideline to put the home final eight yards.

ball over on downs after scoreboard, but failed. only four plays, and the The first possession ended Red Devils embarked on with the Wildcats turning a drive that resulted in a the ball over on downs on

third touchdown. Taylor chewed up most of snagged a pass to seal the the yardage on the drive, game for Calhoun. which ended with Taylor running the ball over outstanding job on both from the one, and adding sides of the ball. Persinger the two-point conversion.

into halftime. half kickoff, Paden City three touchdowns were had a long drive that took a personal single-game them deep into Calhoun high. Gibson carried seven territory, but ultimately times for 64 yards. turned the ball over at the Red Devils' 20.

Three plays later, Persinger raced around the allow Paden City left end and sprinted 61 yards to the endzone for and intercepted three of the Red Devils' fourth the eight passes that the score. Taylor ran for the Wildcats attempted. extra points and increased the margin to 30-0.

Paden City ran four plays before Zander Quick intercepted a pass and returned it seven yards.

Late in the third period,

Calhoun Varsity Football Schedule August

26 Cal.	8 Wirt 53 L
Septemb	
2 Cal. :	34 Valley 62 L
9 Cal.	6 St. Marys 49 . L
16 Cal.	0 Doddrid. 40 . L
30 Cal. 3	36 Paden City 0.W

October 4 Trinity 6:30 Home Paden City 0 0 0 0-- 0

14 Gilmer Co. Away 21 Wahama Home C--Ian Persinger, 16 run (Senior Night)

28 Clay-Battelle Away November 4 Ritchie Co. Away **TEAM STATISTICS**

Calhoun Paden City First Downs 43-373 Rush-Yds. 38-125 19 Pass Yds. 2-5-1 PC-PA-Int. 0-8-3 Return Yds. 2-38.0 Punts-Avg. 1-37.0 0-0 Fumbles-Lost 1-0 9-100 Pen.-Yds. 5-42

OFFENSE

Calhoun rushing -- Ian Persinger 16-194, Owen Taylor 15-102, Jayton Gibson 7-64, Cole Lane 1-7, Owen Grose 3-6, Landon Hardway Total 43- 473.

Calhoun passing - Owen Taylor 2-5-1, 19 yds.

Calhoun receiving Cole Lane 1-10, Logan Tingler 1-9.

minute-long scuffle broke out when both Five plays after Paden teams piled on the ball delay while game officials decided to eject five players from the game for participating in the scrum, Ian Persinger made three for Calhoun and two for Paden City.

Once play resumed, game.

The drive,

Paden City turned the more tries to get on the the CCHS 13. In the final Persinger, Gibson and minutes, Owen Taylor

The Red Devils did an earned his first 100-yard Calhoun took a 22-0 lead rushing game (194) of the season, and Owen Taylor Following the second added 102 yards. Taylor's

> Even better was the performance of the defense. Calhoun did not complete a single pass,

> The visitors managed only 125 yards on the ground on 38 attempts.

> The outstanding performance gave Calhoun its first shutout since Aug. 28, 2015 (13-0), against Gilmer.

> Calhoun was scheduled to host Trinity Christian School (4-1) on Tuesday, Oct. 4, at 6:30 p.m., in a game originally planned for Sept. 23. No change had been announced by presstime.

Calhoun 8 14 8 6--36

(Persinger run), 3:05, 1st C--Owen Taylor, 49 run (run failed), 11:19, 2nd C--Taylor, 1 run (Taylor min) 1.50 2nd

DEFENSE

Calhoun tackles (soloassist-total), furnished by coaches -- Ian Persinger 2-6-8, Owen Taylor 3-3-6, Jayton Gibson 1-5-6, Adam Hughes 0-5-5, Logan Tingler 4-5-9, Levi Stump 1-5-6, Landon Hardway 0-3-3, Trent Nelson 1-6-7, Owen Grose 1-2-3, Hunter Thacker 1-3-4, Tyler Nelson 2-2-4, Shane Dooley 1-6-7, Cole Lane 1-3-4. Total 18-54-72.

Interceptions (yds. returned) -- Owen Taylor 1-14, Zander Quick 1-7, Hunter Thacker 1-4.

Fumble recoveries (yds. returned) -- None.

C--Persinger, 61 run (Taylor run), 4:53, 3rd C--Taylor, 8 run (run failed), 10:29, 4th

Arison Wins Week

Five contestants finished Week 6 of the 2022 Football Prognostication Contest tied with 10-3

Shara Arison edged out Rick Blankenship by one point in the tie breaker. Arison guessed that Penn St. would defeat Northwestern, 37-10, 23 points off the exact score of 17-7. She wins a \$25 gift certificate from Grantsville Foodland and 30 bonus points for finishing in first place.

Blankenship's prediction was a 40-6 win for Penn St., 24 points off. He receives 15 points for placing second. The entry that would have finished in third place

was eliminated (no name or phone number). Third place and eight bonus points went to Jim Erlewine (42-21, 39 off). Fourth place and five bonus points went to Judy Wolfram (42-23, 41 off).

Weekly winners receive a \$25 gift certificate from Grantsville Foodland. The contestant with the most points after 10 weeks will receive a \$50 gift certificate from Foodland. Entry is on page five.

Bonus points after six weeks are as follows:

Brenton Slider 65
Shara Arison 30
Jack Cottrell 25
Jim Erlewine 22.5
Alice Cottrell 20
Angie Slider 20
Rick Blankenship 15

Λ	weeks are as follows	•
	Mike Propst	13
	Joe Dennison	10
	Judy Wolfram	8
	Levi Ferrell	7.:
	Missy Cunningham	5
	Louise Wolverton	4
	Jessa Ferrell	3

This Week In Red Devil Football History

"Celebrating 100 Years"

by Robert F. Bonar County defeats Clay County, 40-0, in Grants- Clayton and Ken Johnson ville. This is the first score the touchdowns meeting between the two for Calhoun, and Garrett neighboring schools.

Oct. 8, 1927: Elkview extra point. and Calhoun face off at attraction during the state 4-H fair. Red Bennett and Ross Hays each score a touchdown in leading Calhoun to a 15-0 victory over the Elk Herd.

Oct. 3, 1936: The Red Raiders narrowly Dragons, 13-7, in Grantsville. This is Calhoun's first game against a much

effort to beef up the Red Oct. 4, 1924: Calhoun Raiders' schedule and statewide reputation. Oren "Bat" Poling kicks an

Oct. 8, 1948: Ravensthe State 4-H grounds wood becomes Calhoun's in Dunbar as a featured fifth straight victim of the season when it falls to the Red Devils, 41-14, in Grantsville. Jimmy White leads the scoring parade, rushing for three touchdowns and three extra points.

Lennis Johnson crosses defeat the St. Albans Red the goal line twice and catches a pass from Joe Riddel for an extra point. James Waldo scores a larger opponent, and is part touchdown and James of Coach M.T. Hamrick's Blosser adds an extra point to round out the scoring.

> Oct. 8, 1965: The Red Devils score a 20-0 homecoming victory over the Harrisville Gators. Halfback Terry Richards scores all three touchdowns for the home team, two rushing and one on a pass from Mike Elliott. Bob Stevens kicks two out of three extra points.

> halts a three-game losing streak in the best possible way, thumping Doddridge County, 59-7, on home-Tracy coming night. Haught's 42 points (six rushing touchdowns and a punt return) falls two points short of the singlegame record set by Jimmy White against Burnsville in 1948.

Haught also rushes for 231 yards on only 14 adds nine points by rushing for a two-point converpoints and booting a field little courtroom.



goal. Billy Korsen has a rushing touchdown and Larry Bailey scores two points on a conversion pass from Matt McPhail.

Oct. 4, 1991: On another memorable homecoming night, Calhoun thrashes Gilmer, 72-14. Offensive stars abound in the game, starting with Brian Stump (five touchdowns, 201 yards rushing) and Brian Evans (three touchdowns and 115 yards rushing).

Dallas Brown and Steve Whited also rush for touchdowns. Brazilian foreign exchange student Neto Delicato sets a single game record by kicking 9-of-10 extra points, and adds a field goal.

Oct. 3, 2008: Following two consecutive losses to Parkersburg Catholic and Williamstown, Calhoun keeps its playoff hopes alive by defeating South Harrison, 39-32, Oct. 5, 1984: Calhoun homecoming night. Randy Fluharty rushes for five touchdowns and 329 yards, and Zach Moore kicks three of five extra points. Defensively, Aaron Yoak and Nick Stevens pick off Hawk passes, and Jeremy Conley records a quarterback sack.

Public Forum

Calhoun County Comcarries. Scott Erlewine mission will have its public forum for citizens on Thursday, Oct. 6, 6 sion, kicking four extra p.m., in the courthouse

FOOTBALL Prognostication CONTEST



Pick the most winners each week and win a

\$25 gift certificate

team ahead by 14 points. Paden City had two Season champion wins a \$50 gift certificate

Drop off your entry at



The Calhoun Chronicle

Entry Deadline is 4 p.m. Friday

Last Week's Winners 1st Place Shara Arison 30 bonus points \$25 gift certificate 2nd Place Rick Blankenship 15 bonus points 3rd Place Jim Erlewine 8 bonus points 4th Place Judy Wolfram 5 bonus points Paden City - Calhoun Doddridge -- Wirt Ravenswood - Ritchie St. Marys - Williamstown Washington -- UCLA Kentucky -- Ole Miss N.C. State - Clemson West Liberty -- Glenville State

CONTEST RULES

Circle the winning teams on the entry printed below. Persons playing the FOOTBALL PROGNOSTICATION CONTEST must submit their entries on the official entry form only. No other entry forms will be accepted. Entries will be judged by members of the newspaper staff who are ineligible to enter the contest. All decisions are final. A tie breaker is used only in the event of a tie. Weekly entries must be submitted to Grantsville Foodland Deli or the Chronicle office by 4 p.m. Friday. Only one entry per person.

A PROGNOSTICATION PRIZE of \$25 gift certificate will be awarded for the best entry each week. \$50 gift certificate will be awarded at the end of the season to the person who earns the most bonus points after 10 weeks. Bonus points will be awarded as follows:

AACCK	1.0	~	3	7	3	U		0	9	10
1st place	20	20	20	20	20	30	30	30	30	40
2nd place	10	10	10	10	10	15	15	15	15	20
3rd place	5	5	5	5	5	8	8	8	8	12
4th place	3	3	3	3	3	5	5	5	5	8

Games played after Sunday will not count.

Hundred -- Paden City

Wahama -- Ravenswood

Wirt -- St. Marys

Tennessee -- LSU TCU -- Kansas

Utah -- UCLA

Florida State -- N.C. State

Kansas State -- Iowa State

BYU -- Notre Dame

Glenville State -- U. of Charleston

L.A. Chargers -- Cleveland

N.Y. Giants -- Green Bay

Pittsburgh -- Buffalo Tie Breaker Score

Wake Forest

Name

Phone

Tie Breaker Score Northwestern 7 Penn St.

Gardner Webb - Marshall

WVU - Texas

Buffalo - Baltimore

OFFICIAL ENTRY FORM

Cleveland - Atlanta N.Y. Jets -- Pittsburgh

CALHOUN

DEREK L. VILLERS, TEAM LEADER/SALESPERSON (304) 532-4907 - derek.villers@exprealty.com

JAMES J. MORRIS, ASSOCIATE BROKER/SALESPERSON (304) 488-4172 - james.morris@exprealty.com

> JERRY D. MANN, SALESPERSON (719) 281-5955 - jerry.mann@exprealty.com

CRYSTAL A, ELKINS, SALESPERSON

(304) 651-8056 - crystal.elkins@exprealty.com

SHEILA R. RADER, SALESPERSON

(304) 786-6813 - sheila.rader@exprealty.com

Calhoun Realty Team welcomes our newest team members...

Jerry D. Mann - Jerry is a Veteran that served our country with the US Army and has moved to Calhoun County to build his real estate career.

Crystal A. Elkins - Crystal prides herself in providing excellent customer service and always strives to exceed her clients expectations. With a BA in Advertising/ Graphic Design, she has the knowledge to effectively market you property and help you reach your buying or selling goals.

Sheila R. Rader - Sheila worked as a real estate agent in Ohio for several years. Serving the North Central West Virginia area, Sheila is ready to take on new clients to help them reach their goals.

723 Nobe Road, Big Bend, WV | 1.841 Acres +/- | Ridgetop living with new updates! This 2-bedroom, 2-bathroom home is located just 6 miles from Grantsville. Everything in this home is on the main level. The inside boasts lots of beautiful handcrafted wood walls and cabinets made by a local craftsman. So many new upgrades to list: HUGE brand new wrap around the both that reads down to the new greenhouse, new gutter drains, new stampers between appliances and a carrier central heating cooling system with transaty that was installed this year. Need storage space? The full leaveling system and 12X20 outbuilding with power is space? The full length basement, cold cellar and 12X20 outbuilding with power is perfect for all your needs. Underneath the home is a garage perfect for mowers, a small tractor and equipment. Have a family coming in with an RV? No problem, RV hookups on the property ready to use. Home also has natural gas for cooking, heat and hot water with two natural gas wall heaters installed in case the power is lost to the main gas furnace. \$159,900

1395 Big Root Road, Big Bend, WV | 1 Acre +/- | Looking for a move-in ready home? This is it! This home has 3 bedrooms with 2 bathrooms. The home has a true Master Bedroom with a Master Bathroom. No appliances? No need! This home has all appliances needed that have been purchased recently. In the living room you will find a wood fireplace for the brisk nights. The dedicated dining room is ready for many more family dinners. The large back deck is great for entertaining multiple guests. The front yard is flat and easy to maintain. The backyard is mostly uphill with a few benches in the ground perfect for a garden (current use). For the price, this is a perfect move-in ready home just minutes from Grantsville. \$129,900

955 Vaughan Road, Grantsville, WV | 1 Acre +/- | Great quiet neighborhood just a few miles from the Town of Grantsville. This charming 3-bedroom 2-bathroom home is perfect for the first-time homebuyer or elderly counts looking for one-level living. The living room flows easily into the kitche point area with a door onto the back porch. All of the bedrooms are of one and of the home. This home does feature a Master Bedroom and Backmoom. This home has central heating and air. The basement of the home is accessed from outside and has a garage door. The property has 1 acre of land. Bring your personal belongings and move into this VERY CLEAN home.

3670 E. Little Kanawha Highway, Grantsville, WV | 1.58 Acres +/- | Remodeled from the studs, this house looks brand new on the inside! The living room, kitchen and dining room all wraps into one big open floor plan making it perfect for hosting guests. Sliding glass doors in the dining room lead out into the carport making it an easy walk with a handful of groceries. All on one end of the horse, you will find 3 bedrooms and the guest bathroom. With no stairs, this hope is perfect for one-level living. Outside, there is a large fenced of great for kids and pets to roam. Did I mention Riverfront? Bring four layer, ishing pole and cooler and have a great float down the Little Rayal and River. Need a mother-in-law suite or guest house? The garages have an apartment perfect for the occasion! The rest of the garage has stalls perfect for the car enthusiast or mechanic. Storage is not an issue on this property. Want to just purchase the house or garage? Contact the listing agent for details. ** The owner of this property is offering a 14 month home warranty paid for at closing! ** This property is located in the 100-year flood zone. If you are financing this property, you will need to obtain flood insurance. \$179,900

452 Sycamore Road, Millstone, WV || 2.19 Acres +/- || A very quiet and private home with FREE GAS! This split-level home sits back off of a quiet county road in Calhoun County, WV. There are 2 bedrooms up stairs with another partial finished bedroom in the basement. There is a full bathroom on each level as well as a family/ living room. If you are two families living together, the downstairs does have a private entrance through the garage without going through the main door, Speaking of garage, you have 2 over-sized 1 car garages. One attached to the house, the other detached. The FREE GAS and water well make utilities cheap! You have a backup metered gas already in place. Sitting on 2.19 Acres +/- this is the perfect country setting relaxation. Less than 5 miles to town! Don't wait on this one! \$199,900

435 High Street, Grantsville, WV | In the 1930's, they built them to last! This beautiful 4-bedroom 1.5-bathroom brick home sits in downtown Grantsville, WV. Original hardwood floors, oak steps/handrailing and 6 fireplaces! (Currently housing gas space heaters) On the main level you have a living room, family room, kitchen, dining room, sunroom, mud room and a half bath. Upstairs you will find all 4 bedrooms and a full bathroom. Inside the main bedroom there is a huge walk-in closet and a normal closet with a window that overlooks the Koi Pond in the side yard. Almost all windows have been replaced with new vinyl windows. Washer and dryer are in the basement. Have children or animals? The private back yard has a brand-new privacy fence that was installed in 2021. This property is on street city parking or, you can use one of the 2 off-street single car garages. If you are looking for that historic style home with a small-town feel, this is it! This home is conveniently located across the street from a 24/7 critical access hospital and within walking distance to a few stores, restaurants and more! \$199,900

256 Carroll Road, Big Bend, WV | 1.21 Acres +/- || Looking for your very own fishing camp or mini-RV camp?? This 1.21-acre lot with three 30amp hookups with water and septic in place may be what you're looking for. This river camp comes with a large storage shed to store all your camp necessities and toys. Site also has a metal car port that can be used for vehicle cover or picnic tables. So, if you're looking for a place to just get away or maybe a way to make some extra income this camp has loads of potential. Also, with today's housing costs you could live cheap with your own RV on this site. Located next to the property is a natural gas compressor that does make noise when turned on.



CLASSIFIEDS

Bring Classifieds to the Chronicle office or mail to Box 400, Grantsville, WV 26147. Classifieds Ads must be paid in advance. Classifieds are \$3 plus 10¢ a word after 20 words.

Help Wanted

WANT someone to brush hog meadow/pasture, 2 weeks or more work in the Big Bend area. 304-655-8304.

2tc/9/29-10/6

HELP WANTED -- Pleasant Hill PSD needs a licensed WD operator to perform various duties, including fixing leaks, reading meters and maintaining system. Send resumes to 122 Nobe Road, Big Bend, WV 26136, by October 12, 2022.

2tp/9/29-10/6

Sales

MULTI-Family Yard Sale -- Four houses past Pleasant Hill School, on the right, coming from Grantsville: Thursday, Oct. 6, 9 a.m.-6 p.m.; Friday, Oct. 7, 9 a.m.-6 p.m.; Saturday, Oct. 8, 9 a.m.-4 p.m.

For Rent

FOR RENT -- Rivers Edge Apartments, unfurnished, utilities included except wifi and phone; 2-bedroom, 1 bath, with loft, \$725, plus deposit; 3-bedroom, 1 bath, \$800, plus deposit. Lease required. Close to Grantsville, Minnie Hamilton Health System. Call 304-532-8117. 9/2/rtn

Notice

THERE will be no trespassing on 671 Hog Knob Road or 683 Hog Knob Road. Violators will be prosecuted to the fullest extent of the

> Robert Gaylen Duskey 3tp/10/6-20

<u>Personals</u>

WANTED -- Shapely school teacher lady, 26-38, with nice figure, for relationship in Calhoun County. She must have car and house. Please call 354-6688, Emory King, 4167 Yellow Creek Road. She come see me. No male calling, please. 4tp/10/6-27

Career

TRAIN Online To Do Medical Billing. Become a Medical Office Professional online at CTI. Get trained, certified and ready to work in months. Call 877-635-0244. The Mission, Program Information and Tuition is located at CareerTechnical. edu/consumer-information UPDATE YOUR HOME (M-F 8 a.m.-6 p.m. ET).

Internet/TV

DIRECTV Stream -- The best of live and on-demand on all your favorite screens. CHOICE package, \$84.99/ mo. for 12 months. Stream on 20 devices in your home at once. HBO Max included for 3 mos. (with CHOICE package or higher.) No annual contract, no hidden fees! Some restrictions apply. Call IVS 1-855-656-0296.

4G LTE Home Internet now available -- Get GotW3 with lightning fast speeds, plus take your service with you when you travel! As low as \$109.99/mo. 833-586-1598.

AT&T Internet -- Starting at \$40/month with 12-month agreement. Includes 1 TB of data per month. Get more for your high-speed internet thing. Ask us how to bundle and save! Geo & svc today, 1-844-358-7158.

HD DVR. Free streaming

Card. Free voice remote. Free

Business Directory

Betty Clark Gregory, Attorney

Adoption and Guardianship



(304) 389-0401

BettyGregoryLaw@gmail.com

Miller's **Kwik Stop**

Your One Stop Place to get your snacks & drinks while you fill up with gas -Mt. Zion across from the Highway Dept.

(304) 354-5945

on all devices. Call today, 1-855-736-4350.

HUGHESNET Satellite Internet -- 25 mbps starting at \$49.99/mo. Get more data. Free off-peak data. Fast download speeds. WiFi built in. Free standard installation for lease customers. Limited time, call 1-877-567-2866.

EARTHLINK High Speed Internet. As low as \$49.95/ month (for the first 3 months). Reliable high speed fiber optic technology. Stream videos, music and more! Call Earthlink today, 1-866-305-7264.

Miscellaneous

BATH & SHOWER Updates in as little as one day! Affordable prices - No payments for 18 months. HANDS On The River Lifetime warranty and professional installs. Senior and military discounts available. Call 844-601-2044.

SAFE STEP. NORTH AMERICA'S #1 walk-in tub. Comprehensive lifetime warranty. Top-of-the-line installation and service. Now featuring our free shower package and \$1,600 off for a limited time. Call today! Financing available. Call Safe Step, 1-844-803-1282.

with beautiful new blinds and shades. Free in-home estimates make it convenient to shop from home. Professional installation. Top quality - Made in the USA. Call for free consultation, 877-802-8381. Ask about our specials!

WESLEY Financial Group, LLC, Timeshare cancellation experts over \$50,000,000 in timeshare debt and fees cancelled in 2019. Get free informational package and learn how to get rid of your timeshare! Free consultations. Over 450 positive reviews. Call 844-738-0094.

PREPARE For Power Outages today with a GENERAC home standby generator. \$0 money down + low monthly payment options. Request a free quote. Call now before the next power outage: 1-844-901-2301.

THE GENERAC PWRCELL a solar plus battery storage system. Save money, reduce your reliance on the grid, prepare for power outages and power your home. installation services available. \$0 down financing option. Request a free, no obligation, quote today. Call 1-833-310-1895. swc

Western Auto

OUTDOOR POWER **EQUIPMENT** SALES, PARTS &

SERVICE for Husqvarna, Stihl, **Briggs & Stratton**

Western Auto is also your home and garden store.

315 Main St., Glenville 304-462-5631



24/7 Towing and Roadside Assistance

Spencer and surrounding areas 304-373-9531 • 304-519-0327

cleaning forever! LeafFilter, the most advanced debrisblocking gutter protection. Schedule a free LeafFilter estimate today. 15% off entire purchase. 10% senior and military discounts. Call 1-844-295-2840.

Massage, Geraldine Gardner, LMT, 3422 Pennsylvania Ave., Charleston, W.Va. Call 304-541-9139 for an appointment.

Medical STROKE And Cardiovas-

cular Disease are leading causes of death, according to the American Heart Association. Screenings can provide peace of mind or early detection! Contact Life Line Screening to schedule your screening. Special offer - 5 screenings for just \$149. Call 1-855-915-3562. swc

APPLYING for Social Security Disability appealing a denied claim? Call Bill Gordon & Assoc. Our case managers simplify the process and work hard to help with your case. Call 1-844-448-0317 for free consultation. Local attorneys nationwide [Mail: 2420 N. St. NW, Washington, D.C. Office: Broward Co., Fla. (TX/NM Bar.)]

UPTO \$15,000 of guaranteed life insurance! No medical exam or health questions. Cash to help pay funeral and other final expenses. Call Physicians Life Insurance Co., 1-888-217-5559 or visit www.life55plus.info/wv.

DENTAL insurance from Physicians Mutual Insurance Co. Coverage for 350-plus (Continued on Next Page)

WANTED:

Calhoun Banks Stock. Fast cash turn around. Call/ Text: 304-

997-0611.

restrictions apply. Call us DISH Network -- \$64.99 for 190 channels. Blazing fast internet, \$19.99/month (where available). Switch and get a free \$100 Visa Gift

LEGAL NOTICE --**LEGAL NOTICE LEGAL NOTICE**

TRUSTEES' SALE OF VALUABLE REAL ESTATE

The undersigned Substitute Trustee, by virtue of the authority vested in it by that certain Deed of Trust dated October 15, 2019, and duly recorded in the Office of the Clerk of the County Commission of Calhoun County, West Virginia, in Deed of Trust Book 179, at Page 470, Stephen L. Sisson and Pamela L. Sisson did convey unto Drew Patton, Trustee, certain real property described in said Deed of Trust; and the beneficiary has elected to appoint Pill & Pill, PLLC as Substitute Trustee by a Substitution of Trustee recorded in the aforesaid Clerk's Office; and default having been made under the aforementioned Deed of Trust, and the undersigned Substitute Trustee having been instructed by the secured party to foreclose thereunder, will offer for sale at public auction at the front door of the Calhoun County Courthouse, in Grantsville, West

October 20, 2022, at 8:00 AM

The following described real estate, with its improvements, easements and appurtenances thereunto belonging, situate in the Lee District, Calhoun County, West Virginia, and more particularly described as follows: All those certain lots, tracts or parcels of land, situate on the waters of Millstone Creek, in Lee District.

Calhoun County, West Virginia, and being more particularly bounded and described as follows First Tract: BEGINNING at a stake in the original line and on the north edge of the State Road, thence with original line N. 4 W. 140 feet to a stake, thence leaving the original line S. 79 E. 245 feet to a stake; S. 4 W. 110 feet to a stake in the edge of the State Road, thence with the State Road N. 85 W. 225 feet to

the beginning, containing six tenths (6/10) of an acre, more or less Second Tract: BEGINNING at the corner of the Millstone School House Lot and the stake in the State Road, and running with said School House Lot No. 4 E. 8 poles to a stake, thence S. 64 1/2 E. 20 poles to a stake; S. 4 W. 8 poles to a stake in the road, thence with said road S 64 1/2 W. 20 poled to the beginning, containing one (1) acre, more or less.

Third Tract: BEGINNING at a chestnut oak and running with original line S. 4 E, 8 poles to a stake in the north edge of the State Road, S. 78 W. 46 poles to a stake in the State Road, N. 64 1/2 W. 20 poles to a Beech, now gone, and corner to the old school house lot, thence with the old school house lot line N. 10 E. 10 poles to a stake; thence with another of the school house lot lines N. 80 W. 7 poles to a stake in the original line, N. 13 1/2 W. 39 poles to a hickory, N. 27 E. 13 poles to a point, N. 48 E. 14 poles to pointers, N. 73 3/4 E. 8.3 poles to pointers, S. 78 3/4 E. 18.2 poles to pointers, N. 86 1/4 E. 13 poles to pointers, N. 44 1/2 E. 20 poles to the beginning, containing thirty-five and one-half (35 1/2) acres, more or less. There is excepted and reserved from the said Third Tract a parcel of 1.0 acres, which is now called Second Tract in this description.

There is hereby excepted and reserved from this conveyance, that certain tract of 7,500 square feet conveyed unto Thurl Wilmoth by Gordon D. McKee and Mary E. McKee, his wife, by Deed dated February 27, 1954, of record in the said Clerk's Office in Deed Book 93, at Page 21, more particularly bounded and described as follows:

Beginning at a stake in the edge of the road 20 ft from the center of a culvert and a corner to a lot sold to Thurl Wilmoth by Carl Strum and wife, and running thence up the road with the original line S 60 3/4 E 90 feet to a stake in the original line and in the road, thence leaving the road N. 17 1/2 W 205 ft to a stake, thence N 80 W 8 ft to a stake a corner to the lot referred to above, thence with the line of said Lot S 13 E 170 ft to the beginning, containing 7,500 square feet, more or less

At the time of the execution of the Deed of Trust, this property was reported to have a mailing address of 417 Sand Ridge Road, Millstone, WV 25261.

AND BEING the same real estate which was conveyed to Stephen L. Sisson and Pamela L. Sisson by

Deed dated October 25, 2019, from Mary E. McKee, and recorded in the Office of the Clerk of the County Commission of Calhoun County, West Virginia, in Deed Book 282, at Page 57. The above-described property will be sold subject to any covenants, restrictions, easements, leases and

conditions of record, and subject to any unpaid real estate taxes.

The subject property will be sold in "AS IS" condition. The Substitute Trustee shall be under no duty to cause any existing tenant or person occupying the subject property to vacate said property

TERMS: Ten percent (10%) of the purchase price as a deposit with the balance due and payable within 30 ys of the day of sale.

Pill & Pill, PLLC, Substitute Trustee days of the day of sale.

Richard A. Pill, Member

P. O. Box 440, 85 Aikens Center, Martinsburg, WV 25404 Phone (304) 263-4971, Fax (304) 267-5840, e-mail: foreclosures@pillwvlaw.com

LEGAL NOTICE LEGAL NOTICE LEGAL NOTICE

PUBLIC SERVICE COMMISSION OF WEST VIRGINIA CHARLESTON

CASE NO. 22-0793-E-ENEC MONONGAHELA POWER COMPANY and,

THE POTOMAC EDISON COMPANY

Petition and General Investigation to determine reasonable rates and charges on and after January 1, 2023

NOTICE OF FILING AND HEARING

On August 25, 2022, Monongahela Power Company and The Potomac Edison Company (collectively, Companies) requested that the Commission initiate its annual review of Expanded Net Energy Costs (ENEC), including a review of actual costs and recoveries for the review period of July 1, 2021 through June 30, 2022, and to establish new rates to go into effect on January 1, 2023. The Companies request that the Commission approve rates that will result in a projected total annual revenue of \$183,796,693. This amount consists of a deferred ENEC under-recovery balance of \$144,861,585 as of June 30, 2022, and a projected \$27,338,472 under-recovery for the 2023 forecasted rate effective period. The proposed increase also includes continued recovery of boiler modernization capital costs for MATS/CSAPR compliance in the amount of an \$11,596,636 revenue requirement for 2023. In support of the rate request, the Companies filed direct testimony from five witnesses.

The proposed ENEC rates represent a 12.2% increase in total rates with an impact to the average residential customer using 1,000 kWhs per month being an increase in monthly bills from \$115.05 to \$126.10 or 9.6%

This matter is scheduled for an evidentiary hearing on Thursday December 8, 2022. The hearing will begin at 9:30 a.m. in the Howard M. Cunningham Hearing Room at the Public Service Commission, 201 Brooks Street, Charleston, West Virginia. The Commission may cancel the evidentiary hearing for good cause shown. Interested persons intending to attend the hearing should monitor the Commission web docket.

Anyone desiring to intervene should file a written petition to intervene not later than November 10, 2022. All petitions to intervene should briefly state the reason for the request to intervene and comply with the rules on intervention set forth in the Commission's Rules of Practice and Frocedure. The Commission will receive public comments until the beginning of the hearing. All written comments and petitions to intervene should state the case name and number and be addressed to Karen Buckley, Executive Secretary, P.O. Box 812, Charleston, West Virginia 25323. Public Comments may also be filed online at http://www.psc.state, wv.us/scripts/onlinecomments/default.cfm by clicking the "Formal Case" link.

MONONGAHELA POWER COMPANY and THE POTOMAC EDISON COMPANY

> No Tests Spencer Division of

Motor Vehicles Regional

office will not give

driver's license road skills

tests from Oct. 11-14 due

to heavy traffic and road

closures for the Black

transactions and knowl-

edge testing will continue

as normal, and road skills

tests will be offered again

beginning on Monday,

nearby offering driver

skills tests include Kana-

wha City, Flatwoods, and

website at dmv.wv.gov.

Democrats

crats will have a meeting

in the courthouse little

courtroom on Wednesday,

Oct. 12, at 6 p.m.

Calhoun County Demo-

For information, visit

Other regional offices

All other business

Walnut Festival.

Oct. 17.

Winfield.

LEGAL NOTICE -- LEGAL NOTICE

ORDER OF PUBLICATION

IN THE MAGISTRATE COURT OF CALHOUN COUNTY, WEST VIRGINIA

Ronald Vannoy and Paul Vannoy

510 Windsor Drive

Civil Action No. 22-M07C-00043

Mineral Wells WV 26150, Plaintiff

William Bunner

637 Yellow Creek Road

Big Bend WV 26136, Defendant The object of the above entitled action is to obtain judgment against the defendant in the amount of \$3,200.00 plus interest and court costs incurred in the filing of this action.

And it appearing by an affidavit filed in this action that even after due diligence, the plaintiffs were unable to discover the residence or whereabouts of the defendant and the process, delivered to the Sheriff of the county in which the defendant resides was not served either personally or by way of service upon an appropriate family member, after service was twice attempted by the Sheriff of the county.

It is ordered that William Bunner do serve upon Lora Davis, magistrate, whose address is 363 Main street, Suite 104, Grantsville, WV 26147, an answer or other defense to the complaint filed in this action on or before October 28, 2022, otherwise judgment by default will be taken against William Bunner at any time thereafter. A copy of said complaint can be obtained from the undersigned Clerk at her office.

Entered by the Clerk of said Court September 22, 2022

das Smith Magistrate Court Clerk

CLASSIFIEDS (Continued)

procedures. Real dental DON'TLETThe Stairs Limit com/press. #6258.

PORTABLE Oxygen Concentrator may be covered LOOKING for assisted

Call 833-274-3943.

24 hrs.a day.

insurance, not just a discount Your Mobility! Discover the plan. Do not wait, call ideal solution for anyone now. Get your free dental who struggles on the stairs, information kit with all the is concerned about a fall, details. Call 1-855-405-3412 or wants to regain access or visit www.dental50plus. to their entire home. Call swc AmeriGlide today! 1-844-592-5113.

by Medicare! Reclaim inde- living, memory care, or pendence and mobility with independent living? A Place the compact design and long- for Mom simplifies the proclasting battery of Inogen ess of finding senior living at One. Free information kit. no cost to your family. Call swc 1-888-918-8270 today! swc

> **Crisis Hotline** 1-800-579-5844

Brought to vou by Westbrook Health Services

LEGAL NOTICE -- LEGAL NOTICE --

NOTICE OF TRUSTEE'S SALE Notice is hereby given that by virtue of the authority under that certain deed of trust executed by Lafawn aughlin, to Samme L. Gee and Lew G. Tyree, Trustee dated April 9, 2004, and recorded in the office of the Clerk of the County Commission of Calhoun County, West Virginia, in Trust Deed Book 133, at page 214 and re-recorded in Trust Deed Book 134, at page 228, by which was conveyed to said Trustee the hereinafter described real estate to secure the payment of a certain promissory note set out and described therein, and default having been made in the payment of said note, the undersigned Substitute Trustee(s) having been appointed Substitute Trustee by an Appointment of Substitute Trustee dated August 27, 2014, and having been requested in writing by the holder of said note, will sell to the highest and best bidder on October 20, 2022 at 8:02 a.m., at the front door of the courthouse of Calhoun County, West Virginia, the real estate conveyed by said deed of trust and situate in Lee District, Calhoun County, West Virginia, together with easements, improvements and appurtenances thereunto belonging, and at the time of the signing of the Deed of Trust it was reported that the address was HC 73 Box 552, Arnoldsburg, WV and being more particularly bounded and described therein as follows:

LEGAL NOTICE

Situate on the waters of the West Fork of the Little Kanawha River, in Lee District, Calhoun County,

West Virginia and more particularly described as follows:

BEGINNING at a wild cherry; thence S 7 degrees 12' E, 315 feet to a hox elder near the West Fork; thence running with the meandering of the West Fork, N 65 degrees 25' E, 650 feet; S 89 degrees 35" E, 350 feet; S. 72 degrees 30" E, 365 feet to a stake; thence leaving the West Fork, N 19 degrees 30" E, 365 feet to a stake; thence leaving the West Fork, N 19 degrees 30" E, 365 feet to a stake; thence leaving the West Fork, N 19 degrees 30° E, 80 feet to a stake at the public road; thence running with the meanders of said road, N 59 degrees 30° W. 218 feet to a stake; N 72 W, 260 feet to a stake; thence West 162 feet to a stake; S 75 degrees 30° W, 146 feet to a stake; S 69 degrees 30° W, 210 feet to a stake; thence N. 84 W, 332 feet to a stake; thence N 26 W, 95 feet to a stake; thence leaving said road, S 28 W, 110 feet to the place of beginning, containing 2.4 acres, more or less.

Being the same real estate heretofore conveyed to LaFawn Laughlin, by Wayne Hardway and Vickie Hardway, by deed dated 12th day of November, 2003, and recorded in the Office of the Clerk of the County Commission of Calhoun County, West Virginia.

This deed is made subject to all and singular the conditions, rights of way, restrictions, exceptions, reservations and limitations as contained in all other prior deeds or instruments conveying the said real estate as though set out herein in extensor.

Subject to the conditions, right of way, restrictions, exceptions, reservations and limitations aforesaid, the parties of the first part covenant to warrant generally title to the real estate hereby conveyed. Less and excepting that property partially released in Release Book 46, at page 164, and re-recorded in

Release Book 46, at page 242, and more particularly described as follows: Beginning at a point in the center of County Route 18, corner to Tract 2, thence with the center of County Route 18 for sixteen (16) lines;

N 69-07-40 E 5.65 feet to a point, thence;

N 67-10-50 E 71.31 feet to a point, thence;

N 71-32-40 E 47.40 feet to a point, thence;

N 77-19-10 E 64.42 feet to a point, thence; N 81-17-10 E 56.81 feet to a point, thence;

N 88-55-50 E 52.84 feet to a point, thence;

S 85-39-40 E 65.89 feet to a point, thence; S 79-29-30 E 53.24 feet to a point, thence;

S 74-35-20 E 51.30 feet to a point, thence;

S 70-51-40 E 54.85 feet to a point, thence; S 68-33-40 E 67.13 feet to a point, thence;

S 66-26-20 E 43.56 feet to a point, thence;

S 64-23-00 E 55.04 feet to a point, thence:

S 62-05-30 E 57.95 feet to a point, thence;

S 59-08-20 E 60.08 feet to a point, thence;

S 57-20-50 E 62.12 feet to a point, corner in a line of Lynch, from which 1/2 inch rebar, found in a line of Shamblin and Lynch, bears N 19-22-50 E at 20.00 feet and a 1/2 inch rebar, found corner to Shamblin and Snider in a line of Lynch bears N 19-22-50 E at 195.58 feet, thence; S 19-22-50 W at 29.42 feet passing a 1/2 inch by 30 inch reinforcing rod hereinafter referred to as a

"rebar", set in all 58.45 feet to a point at the edge of the West Fork of the Little Kanawha River, from which a 28-inch sycamore bears N 53-25 W at 12.1 feet, thence with said West Fork of the Little Kanawha River for eight (8) lines;

N 56-46-20 W 88.50 feet to a point, thence;

N 63-20-40 W 74.48 feet to a point, thence;

N 76-46-50 W 62.14 feet to a point, thence;

N 72-46-20 W. 202.02 feet to a point, thence; N 83-24-50 W 111.57 feet to a point, thence;

N 76-43-40 W 77.07 feet to a point, thence; S 83-10-40 W 64.75 feet to a point, thence;

S 69-14-40 W 137.01 feet to a point, corner to Tract 2, thence leaving said fork and with Tract 2; N 20-36-00 W at 16.04 feet passing an 8-inch red elm, at 47.37 feet passing a rebar, set, in all 64.15 feet to the place of beginning, containing 1.41 acres, more or less, subject to 0.30 acres, more or less, contained in the right-of-way of County Route 18, hereby leaving a net area of 1.11 acres, more or less, as surveyed by HUPP Surveying and Mapping in February, 2004.

This sale is made subject to any special assessments, unpaid taxes, easements, conditions, reservations and restrictions affecting the aforesaid real estate.

The property will be conveyed in an "AS IS" condition by Deed containing no warranty, express or implied, subject to all property taxes, prior Deeds, liens, reservations, encumbrances, restrictions, rights of ways, easements, covenants, conveyances and conditions of record in the Clerk's office or affecting the subject property.

Pursuant to the terms of said deed of trust, the Substitute Trustee(s) may postpone the sale by public announcement at the time and place designated for the sale. The West Virginia Housing Development Fund or its designee may purchase the property at any sale.

The Substitute Trustees shall be under no duty to cause any existing tenant or person occupying the property to vacate said property, and any personal property and/or belongings remaining at the property after the foreclosure sale will be deemed to constitute ABANDONED PROPERTY AND WILL BE DISPOSED OF ACCORDINGLY.

TERMS OF SALE: Cash in hand on day of sale. DATED this 27th day of September, 2022.

Richard A. Pill, Substitute Trustee Richard A. Pill 304-263-4971 foreclosures@pillwvlaw.com

David D. Pill, Substitute Trustee BY: David D. Pill 304-263-4971 foreclosures@pillwvlaw.com

LEGAL NOTICE LEGAL NOTICE LEGAL NOTICE

WEST VIRGINIA DEPARTMENT OF TRANSPORTATION Division of Highways NOTICE TO CONTRACTORS

Bids will be received electronically by the West Virginia Department of Transportation, Division of Highways through the Bid Express Bidding Service (www.bidx.com) and by sealed proposals (only when prequalification is waived) being received at its office in Building 5, Room 843, 1900 Kanawha Boulevard East, Charleston, West Virginia until November 15, 2022 at 10:00 AM (Eastern Standard Time). The bids will be downloaded and/or opened and read publicly thereafter for the constructions of the following project(s):

Call Contract 2018000107

BRIDGE: 11551

State Project \$307-16-25,62.00

Federal Project HWI(0016)314D Description

STRUCTURE REPLACEMENT Philip Run Bridge Midpoint

COUNTY: CALHOUN PRESTRESSED CONCRETE BOX GIRDER

STRUCTURE STEEL: SPAN(S): 1

DBE GOAL: 5% OF CONTRACT BID AMOUNT. BIDDER MUST PROVIDE WRITTEN

ASSURANCE OF MEETING GOAL ON FORM IN PROPOSAL. REMARKS:

Proposals will be received from prequalified and West Virginia licensed contractors only except that on Federal-Aid Projects a contractors' licence is not required at time of bid, but will be required before work can begin. Registration is required with the Department of Administration, Division of Purchasing, in accordance with Chapter 5A, Article 3, Section 12 of the West Virginia Code. All contractors submitting bids on project(s) must include one of the following forms properly executed with each proposal: Proposal Guaranty Bond, Cashier's Check, or Certified Check for \$500.00 or 5% of the total bid, whichever is greater.

*These are projects on which any contractor with a Category "W' Prequalification Rating may be eligible

The West Virginia Department of Transportation, Division of Highways reserves the right to defer, delay or postpone the date for receiving and publicly opening proposals for any project designated in this advertisement, without the necessity of renewing such advertisement. All bidders holding valid bidding proposals will be notified of such deferment, delay or postponement and the date that proposals will be received and publicly opened.

The West Virginia Department of Transportation, Division of Highways hereby notifies all bidders that it will affirmatively ensure that in any contract entered into pursuant to this advertisement, minority business enterprises will be afforded full opportunity to submit bids in response to this invitation and will not be discriminated against on the grounds of race, color, religion, sex or national origin in consideration for an award.



November 1, 2 2022, for the to made by credit please note afto VV Auditor at Ticket DISTRICT-01 20000000033 2000000046 2000000047 20000000276 2000000277 2000000278 2000000279 2000000279 20000000338 20000000338 2000000338 2000000338 2000000338 2000000338 2000000038 2000000038 2000000038 2000000038 2000000038 20000000000	2022. Any of the tracts may be redeemed tal amount of taxes, interest and charge card, cashier's check, money order, come to Cotober 31, 2022, redemptions must also as a constant of the company of the	terests will be certified to the Auditor by the ed by payment to the Sheriff on or before O ges due on the date of redemption. Paymen ertified check or United States currency. It be made at the auditor's office. You must of Land/Co collections. Property Description 14/30 17 YELLOW 1/12 86 YELLOW 1/12 86 YELLOW 1/24 72 BEE FORK G PARR (MIKE 1/16 8 1/2 YELLOW 1/35 104 LEADING 2/35 5 LEADING	ectober 31, ts must be contact the otal Due 75.01 75.39 75.39	0000004653 0000004654 0000004655 0000004656 0000004667 0000004675	MASIARCZYK FRANK J III MOLLOHAN ALAN B MOLLOHAN ALAN B MOLLOHAN ALAN B MOLLOHAN ALAN B MONTANA SKY MORRIS JAMES J MORRIS JAMES J	5346 FT COURT & MILL 1/4 MILL OGM 1/4 MILL OGM 1/4 NORTH RIVER STREET OGM 15 HIGH BURROWS 0.20 AC HAMILTON ADDN .695 AC FEE BURROWS .695 AC FEE BURROWS	670.49 77.01 77.01 77.01 77.01 191.99 77.01
November 1, 2 2022, for the to made by credit please note afto VV Auditor at Ticket DISTRICT-01 20000000033 2000000046 2000000047 20000000276 2000000277 2000000278 2000000279 2000000279 20000000338 20000000338 2000000338 2000000338 2000000338 2000000338 2000000038 2000000038 2000000038 2000000038 2000000038 20000000000	2022. Any of the tracts may be redeemed tal amount of taxes, interest and charge card, cashier's check, money order, come to Cotober 31, 2022, redemptions must also as a constant of the company of the	ed by payment to the Sheriff on or before O ges due on the date of redemption. Paymen ertified check or United States currency. It be made at the auditor's office. You must of Land/Co collections. Property Description 14/30 17 YELLOW 1/12 86 YELLOW 1/12 86 YELLOW 1/24 74 YELLOW 1/24 72 BEE FORK G PARR (MIKE 1/16 8 1/2 YELLOW 1/35 104 LEADING 2/35 5 LEADING	ectober 31, ts must be contact the otal Due 75.01 75.39 75.39	0000004655 0000004656 0000004667 0000004676 0000004677	MOLLOHAN ALAN B MOLLOHAN ALAN B MONTANA SKY MORRIS JAMES J MORRIS JAMES J	1/4 MILL OGM 1/4 NORTH RIVER STREET OGM 15 HIGH BURROWS 0.20 AC HAMILTON ADDN .695 AC FEE BURROWS	77.01 77.01 77.01 191.99 77.01
Please note afto VV Auditor at Ficket To DISTRICT-01 000000033 7 000000046 7 000000048 9 0000000048 9 00000000276 1 0000000278 1 00000000279 1 0000000338 1 0000000338 1 0000000338 1 0000000354 1 0000000358 1 0000000358 1 00000000582 0 0000000582 0 0000000583 0 00000000583 0 000000000583 0 00000000583 0 00000000583 0 00000000583 0 00000000583 0 00000000583 0 00000000583 0 00000000583 0 00000000583 0 000000000583 0 00000000583 0 00000000583 0 00000000583 0 000000000583 0 000000000583 0 000000000583 0 000000000583 0 0000000000	er October 31, 2022, redemptions must 888-509-6568 or online at wvsao.gov Taxpayer Name PI-CENTER ANDERSON JAMES A OR HRS ARBUCKLE RESOURCES GROUP LLC ARBUCKLE RESOURCES GROUP LLC ARBUCKLE RESOURCES GROUP LLC BIGLER GRANT D BIGLER GRANT D BIGLER JANE A BIGLER JANE A BLACK GOLD GROUP LTD BLOSSER KATE BOWERS GRAYSON BOWIE JOYCE	t be made at the auditor's office. You must of Land/Co collections. Property Description 14/30 17 YELLOW 1/12 86 YELLOW 1/24 74 YELLOW 1/24 72 BEE FORK G PARR (MIKE 1/16 8 1/2 YELLOW 1/35 104 LEADING 2/35 5 LEADING	75.01 75.39 75.39	0000004667 0000004675 0000004676 0000004677	MONTANA SKY MORRIS JAMES J MORRIS JAMES J	0.20 AC HAMILTON ADDN .695 AC FEE BURROWS	191.99 77.01
DISTRICT-01 0000000033 0000000046 0000000047 0000000049 00000000276 1000000277 1000000278 1000000279 10000000279 1000000338 1000000338 1000000339 1000000354 10000000354 10000000582 0000000582 0000000582 0000000717 0000000718 0000000719	Taxpayer Name I-CENTER ANDERSON JAMES A OR HRS ARBUCKLE RESOURCES GROUP LLC ARBUCKLE RESOURCES GROUP LLC ARBUCKLE RESOURCES GROUP LLC ARBUCKLE RESOURCES GROUP LLC BIGLER GRANT D BIGLER GRANT D BIGLER JANE A BLACK GOLD GROUP LTD BLOSSER KATE BOWERS GRAYSON BOWIE JOYCE	Property Description To 14/30 17 YELLOW 1/12 86 YELLOW 1/24 74 YELLOW 1/24 72 BEE FORK G PARR (MIKE 1/16 8 1/2 YELLOW 1/35 104 LEADING 2/35 5 LEADING	75.01 75.39 75.39	0000004676 0000004677	MORRIS JAMES J		
0000000046 0000000047 0000000048 00000000276 1000000277 1000000278 1000000279 1000000279 1000000333 1000000338 1000000338 1000000354 1000000456 1000000583 0000000583 0000000717 0000000718	ARBUCKLE RESOURCES GROUP LLC ARBUCKLE RESOURCES GROUP LLC ARBUCKLE RESOURCES GROUP LLC ARBUCKLE RESOURCES GROUP LLC BIGLER GRANT D BIGLER GRANT D BIGLER JANE A BIGLER JANE A BLACK GOLD GROUP LTD BLOSSER KATE BOWERS GRAYSON BOWIE JOYCE	1/12 86 YELLOW 1/24 74 YELLOW 1/24 72 BEE FORK G PARR (MIKE 1/16 8 1/2 YELLOW 1/35 104 LEADING 2/35 5 LEADING	75.39 75.39	000000000000000000000000000000000000000	MORRIS JAMES J &	TWO LOTS HIGH 28X34X95X71X97 PT LOT HIGH 40X80X40X95	77.01 145.60 130.20
0000000049 / 0000000276 1	ARBUCKLE RESOURCES GROUP LLC BIGLER GRANT D BIGLER GRANT D BIGLER JANE A BIGLER JANE A BLACK GOLD GROUP LTD BLOSSER KATE BOWERS GRAYSON BOWIE JOYCE	1/16 8 1/2 YELLOW 1/35 104 LEADING 2/35 5 LEADING	THE PLANTS		MORRIS JAMES J & MORRIS JAMES J & MORRIS JAMES J &	12 PLS BURROWS 9 PLS BURROWS 36X60X33X79	127.40 119.00
0000000277 1 0000000278 1 0000000279 1 0000000290 1 0000000313 1 0000000338 1 0000000354 1 0000000456 1 0000000582 0 0000000583 0 0000000717 0 0000000719 0	BIGLER GRANT D BIGLER JANE A BIGLER JANE A BLACK GOLD GROUP LTD BLOSSER KATE BOWERS GRAYSON BOWIE JOYCE	2/35 5 LEADING	75.39 75.39 75.39	0000004682	MORRIS JAMES J & MORRIS JAMES J & LYNN C GILBERT MORRIS JAMES J & LYNN C GILBERT		170.79 767,07 1441.77
0000000290 0000000313 1 0000000338 1 0000000339 1 0000000354 1 0000000456 1 0000000582 0000000583 0000000609 0000000717 0000000718 0000000719 0000000719 0000000719 0000000719 0000000719 0000000719 0000000719 0000000719 0000000719 0000000719 0000000719 0000000719 0000000719 00000000719 00000000719 00000000719 00000000719 00000000719 00000000719 00000000719 00000000719 0000000000719 000000000719 00000000000000000000000000000000000	BLACK GOLD GROUP LTD BLOSSER KATE BOWERS GRAYSON BOWIE JOYCE	2/35 5 LEADING	75.39 75.39	0000004697 0000004700	MOUNTAIN TOP DEVELOPMENT MULDUHN MIKAL & NANCY	32986 SQ FT PINE ST SUR 19002 SQ FT	2711.34 100.11
0000000338 1 0000000339 1 0000000354 1 0000000582 0 0000000583 0 0000000609 0 0000000717 0 0000000719 0	BOWERS GRAYSON BOWIE JOYCE	1/35 104 LEADING R'LTY MEGAN 1/2 INT ROYALTY CAIN-RIDDLE W-	75.39 75.39 75.39	0000004702	MULDUHN MIKAL & NANCY MULDUHN MIKAL & NANCY OSHOWAY REAL ESTATE LLC	PT LOT 27 PINE SR .38 AC BACK LOT 22 HATHAWAY PT 7-8-9 MAIN TO MILL	540,79 107.11 1331.39
0000000456 I 0000000582 (0000000583 (0000000609 (0000000717 (0000000718 (0000000719 (1/10 1/2 1 L K BIG ROOT 72.96 AC SUR	75.39 473.98	0000004813	SAMPSON PATTY SATTERFIELD STEPHEN	PT LOT 7 CALHOUN 232 FT BURROWS	230.97 77.01 86.10
0000000609 0 0000000717 0 0000000718 0		ROYALTY C A JARVIS ROYALTY JAMES BRYNER #1 W-57 L K 1.5 AC SUR	75.39 75.39 489.05	0000004841 0000004890	SATTERFIELD STEPHEN SPIGNER PATRICIA ANN & TACKETT JIMMY & STELLA	695 AC FEE BURROWS PT 42 MILL & ELIZABETH ST LOT 10 BLIZZARD ADDN	298.16 538.91
0000000718 0 0000000719 0		L K 1/2 AC 70X500 SUR 1/4 20 PHILLIPS 1/270 25 YELLOW OGM	400.72 75.39 75.39	0000004897	THOMAS FAITH THURMER JENNIFER WHYTSELL RICHARD	PT 55 PINE ST 50X228X50X237 LOT COURT & MILL 90 X 45 LOT 21 HATHAWAY 200X50	249.87 210.13 263.18
	CUNNINGHAM DANNY R CUNNINGHAM DANNY R	1/270 6 YELLOW OGM 1/270 21 YELLOW OGM	75.39 75.39	0000004943 0000004955	WILSON JOHN L ZAKAIB SHANNON & STEFAN	.49 AC SUR HIGH 1/4 OF LOT MILL & FLORENCE	564.82 654.41
0000000721	CUNNINGHAM DANNY R	1/270 1 YELLOW OGM 3/270 30 YELLOW OGM 1/1680 33 YELLOW OGM	75.39 75.39 75.39		ADAMS JEAN S ADAMS PEGGY JUNE SHREVE	RLTY RICHARDSON UNIT RLTY RICHARDSON UNIT	75.39 75.39
0000000724	CUNNINGHAM DANNY R	1/2310 76 YELLOW OGM 1/2310 89 YELLOW OGM 1/270 32 YELLOW OGM	75.39 75.39 75.39	0000005076	AETNA OIL & GAS CO AKINS SHARON AKINS SHARON	RLTY RICHARDSON UNIT 30.75 AC FEE JESSES RUN 20. 5 AC FEE JESSES RUN	75.39 183.11 144.32
0000000777 0 0000000778 0	CUNNINGHAM TOSSIE GAE CUNNINGHAM TOSSIE GAE	1/45 25 YELLOW OGM 3/45 30 YELLOW OGM	75.39 75.39	0000005078 0000005079	AKINS SHARON AKINS SHARON	10 AC FEE JESSES RUN 15 AC FEE JESSES RUN	245.59 250.99
0000000780		1/280 33 YELLOW OGM 1/45 6 YELLOW OGM 1/45 21 YELLOW OGM	75.39 75.39 75.39	0000005369	ATKINSON RAYMOND II BENDER IVA BENNINGER PAUL &/OR FAY B	SUR 4.70 LEATHERBARK 1/4 INT 1 ROWELS R'LTY MORGAN 843-845	521,90 75,39 75,39
0000000782 0000000783 0	CUNNINGHAM TÖSSIE GAY CUNNINGHAM TÖSSIE GAY	1/45 1 YELLOW OGM 1/385 89 YELLOW OGM	75.39 75.39	0000005521	BLOSSER KATE BLOSSER KATE BOGGESS LUCY A	ROY'T THOM G MCLAUGHLIN R'LTY HARDMAN LEASE R'LTY CNG L KNOTTS	75.39 75.39
0000000785 0 0000000883 I	CUNNINGHAM TOSSIE GAY CUNNINGHAM TOSSIE GAY HRS EARL PHILLIP & SHERRY	1/385 76 YELLOW OGM PINE 6 AC SUR	75.39 75.39 110.94	0000005576 0000005584	BOWEN VICKIE LYNN BOWERS GRAYSON	1/12 125 WF - WF GAS CO 1/10 - 1/2 15 9/10 LITTLE C	75.39 75.39
000000884 I 000001013 I 000001092	EARL PHILLIP L & SHARON D ERICKSON IRENE FLUHARTY BETTY & ANNA	PINE 6 A SUR ROYALTY MEGAN ROBERT P 4/16.121 LEADING	100.47 75.39 78.45	0000005585 0000005586	BOWERS GRAYSON	1/10 - 1/12 28 ROWELS RUN 1/10 - 1/6 247 ROWELS RUN 1/10 - 1/6 3 ROWELS RUN	75.39 75.39 75.39
0000001094 I	FLUHARTY DONALD FLUHARTY ROBERT	1/24 121 LEADING FOX W-57 1/24 121 LEADING FOX W-57	75.39 75.39	0000005602 0000005646	BRACEWELL HENRY R SR BRIGHT TIMBERLANDS LLC	ROWELS SUR 50 AC 3 AC OMG BEECH	428,87 75,39
0000001112 J	FLUHARTY ROY J FORREN ARTHUR J & SYLVJA H FOWLER EDNA FOX F FLOYD HRS	STATE RT 16 2 3/4 A SUR	78.45 482.92 101.60	0000005702 0000005703	BROUGHTON PAUL. BROUGHTON PAUL BROUGHTON PAUL	2/6 23 BARNES 1/2 INT 5/6 50 BARNES RUN 62 BARNES RUN 1/2 INT 101 BARNES RUN 1/2 INT	75.39 75.39 89.76
0000001137 I		1/9 93 LEADING (LIFE) #22083B	75.39 75.39 75.39	0000005704	BROUGHTON PAUL BUSCH GREGORY T	R'LTY MORGAN S-159-1	79.52 75.39 75,39
0000001161 0 0000001322 0	GAINER EVERETT JR &/OR GODFREY JAMES EARL &	1/2 82 BELL RUN PINE 1 AC SUR	84.19 139.09	0000006043	CARPENTER ALEX	R'LTY MORGAN S-189-2 65 SUGAR RUN R'LTY PRIME 1/2 50 BARNES RUN	78.62
000001356 0 000001357 0 000001372 0	GREEN ALVA GREEN ALVA GREENE JESSIE EST	1/2 63 PINE OGM 1/2 4 PINE OGM 42-1/2 BIG ROOT BUCKEYE 6% 212 PINE A GAINER 09054	80.97 75.39 77.01	0000006182	CARPENTER WM C CNG DEVELOPMENT COMPANY COOPER HAROLD		75.39 75.39 75.39
0000001382 0	GRIMM KARLETA S	6% 212 PINE A GAINER 09054 1/4 289 ROBINSON #26242 OGM ROYALTY C A JARVIS	75.39 75.39 75.39	00000006406	CRAWFORD LARRY	7/72-150 WF STARKEY R*LTY MORGAN S-189-2 2/72 150 AC STARKEY	75.39 75.39 75.39
0000001427 I 0000001583 I	HALL ELIZA W HEINEY LARRY & SHEILA	ROYALTY LOU W-630 LEAFBANK 57.75 AC SUR	75.39 478.29	0000006407 0000006511	CRAWFORD LARRY V DAGUE RUTH A	8/72 135 W F R'LTY MORGAN S-159-1	75.39 75,39
0000001585 1	HEINEY LARRY & SHEILA HEINEY LARRY & SHEILA HEINEY LARRY W & SHEILA O	LEAFBANK 5.6 AC 5-6/10 A SUR	171.26 481.51 270.92	0000006513		R'LTY MORGAN S-189-2 R'LTY MORGAN S-189-2 3/27 31/160 JESSES RUN O&G	75.39 75.39 75.39
000001589 I 0000001590 I	HERRON SUSAN D HERRON SUSAN D HIPP BRIAN & MICHELLE JETER JAMES C	13/20 270 PINE 30 L K HW-1200 BUILLING 5 82 AC SUID	75.39 75.39 571.24	00000006670	DUKE RONALD R	2/7 11 AC FEE ROWELS RUN R'LTY PRIME HIGGINBOTHAM 1/4 40 CARIN RUN	90.66 75.93 75.39
000001763 J 000001790 J	JETER JAMES C JONES HALLIE B ET AL	ROYALTY MEGAN YELLOW 50 A SUR	82.58 165.71	0000006918 0000006924	EVERSON GILBERT	I/4 40 CABIN RUN I.II AC SUR WF R'LTY EVERSON GAS CO	250.99 75.39
000001791 J 000001799 J 000001800 J	JONES HALLIE B ET AL JONES HALLIE V ETAL JONES JENNY MARIE JONES JENNY MARIE	I.18 AC SUR YELLOW YELLOW 33 A FEE YELLOW 2.51 AC SUR	72.64 99.27 125.81	0000006954	FINCANNON COLLEEN	9 BARNES 1/2 60 BARNES 1/2 27 BARNES	75.39 125.83 75.39
0000001823 1	KEENER DENNIS	YELLOW 2.51 AC SUR LOT # 3 STUMP ADDN LOT # 4 STUMP ADDN LOT # 7 STUMP ADDN	87.24 81.85 86.16	0000006957	FINCANNON COLLEEN	50 BARNES 1/8 50 BARNES 1/2 103 DANIELS	87.24 75,39 99,99
000001928 1 000001931 1	KNIGHT W W KNOTTS ANGELA RACHELLE	1/2 57-1/2 YELLOW ROYALTY SELLERS W-370	83.83 75.57	0000007063	GAINER C J HRS GAINER C J HRS	103 DANIELS 1/8 49 SPRING RUN DON HARRIS	105.56 85.09
000001938 1 000001940 1 000001975 1	KUHN AUSTIN C	ST RT 16 .25AC 83X138X82X134 R'LTY DW WILSON ROYALTY C A JARVIS	75.39 75.39 75.39	0000007066	GAINER C J HRS GAINER C J HRS GAINER C J HRS	1/8 8 SPRING RUN 1/4 100 SPRING RUN 3/16 70 SANDRIDGE	75,39 78.62 75.39
000001983 1 000002019 1	LINVILLE SCOTT MACE RICHARD D & HILDA I	1/27 33 YELLOW OGM LOT 25 STUMP ADDN YELLOW 5 AC FEE	75.39 85.09 77.19	0000007172	GIBSON AMOS HRS GIBSON VERL D GIBSON VERL D	9 HUGHES FEE 1/11 8 HUGHES FEE 1/11 8 HUGHES W FORK GAS	75.39 72.71 75.39
000002050 1 000002236 1	MARSHALL ROBERT L MOORE CATHERINE	YELLOW 5 AC FEE 42-1/2 BIG ROOT BUCKEYE ROYALTY LOU W-630	75.39 75.39	0000007332	GRIMM KARLETAS	1/4 146 ROWELS	75.39
000002239 1 000002242 1 000002248 1	MORGAN BETTY FATTY MORRIS BARBARA MORRIS JAMES J	ROYALTY FOX LEASE-HAYS & CO- BELL RUN I AC SUR 1.79 AC SUR LEAFBANK	94.43 74.86 82.95	0000007429 0000007430	HAINES SHARON P HAINES SHARON P	1/36 12 HALL RUN 1/36 27 CABIN RIDGE 1/18 25 CABIN RIDGE 1/18 17 MILLSTONE	75.39 75.39 75.39
000002250 N 000002251 N	MORRIS JAMES J & LYNN GILBERT MORRIS JAMES J & LYNN GILBERT	LEAFBANK 15 AC	192.63 159.42 75.39	0000007431 0000007432	HAINES SHARON P HAINES SHARON P HAINES SHARON P	1/18 60 MILLSTONE	75.39 75.39 75.39
000002380 1	PACKETT RICHARD H	ROYALTY C A JARVIS	75.39 270.38	0000007443 0000007469	HALL DONALD R&CHARLOTTE MURPHY HALL MONA-MATTIE KEYS ETALS	721 AC SUR SPRING RUN CRUMMIES SUR 91 AC	420.64 621.03
000002589 I 000002600 I	RIDDLE ADELIA FAE RITCHIE BRIAN	ROYALTY LA GAINER #1 W-57 NICUT 40A SUR	267.67 72.64 337.70	0000007485 0000007599	HALL RONALD HARRIS JASON	MILLSTONE 1-41/100 4/6 26 CABIN RUN OGM PRIME BARNES RUN 26.36 AC SUR	436.81 75.74 381.34
000002601 I 000002602 I	RITCHIE BRIAN & KRISTIE RITCHIE BRIAN & KRISTIE	PHILLIPS SUR I AC PHILLIPS SUR I AC PHILLIPS SUR I AC	498.22 75.93 73.25	0000007600 0000007613 0000007871	HARRIS JESSE OWEN HARRIS RONALD L& KIMBERLY A HEDGES DOUGLAS PAUL	6/35 66 ROAD RUN OGM SPRING RUN 2,90 AC SUR LITTLE CREEK 33 AC SUR	75,39 361,42 455,67
000002604 1 000002605 1	RITCHIE BRIAN & KRISTIE RITCHIE BRIAN & KRISTIE	PHILLIPS .97 AC SUR PHILLIPS .96 AC SUR PHILLIPS .92 AC SUR	78.62 84.02 79.16	0000007876 0000007990	HEINEY DONALD H	1/2 40 MILLSTONE RLTY ROMINE 245 772 & R'LTY GREER INC	75,39 75,39 88,32
000002607 I 000002608 I	RITCHIE BRIAN & KRISTIE RITCHIE BRIAN & KRISTIE	PHILLIPS SUR 182X97X209X104 2.04 AC SUR PHILLIPS	127.10 77.01	0000008040 0000008055	HORTON OLIVE HOUCHIN DOUGLAS & JEREMY	R'LTY FERRELL-ALTIZER HRS #1 40.59 AC FEE BEECH	89.02 227.19
000002629 1	RITCHIE BRIAN & KRISTIE ROBERTS MICHAEL & CHRISTA ROBERTS MICHAEL & CHRISTA		247.76 396.41 311.31	0000008196	SOUTH DATE IN CONTRACT	RLTY CHENOWETH (M CAIN) .21 AC SUR RT 16	75,39 75,39 72,71
000002757	SATTERFIELD STEPHEN I	R'LTY MARY MARSHALL LOT # 8 STUMP ADDN SUR	75.39 86.16	0000008249	JOHNSON PHYLLIS JONES KEATON IMOGENE KELLEY KATHLEEN	1/4 82 ISAAC RUN R'LTY STUTLER #986 R'LTY STUTLER #986	82.58 75.39 75.39
000002883	SHAFER MARY L SHRIVER MARY M	RLTY MARSHALL CNX ROYALTY TUNIS ROBERTS W-70	75.39 75.39	0000008324 0000008330	KERBY BENJAMIN JAMES KERBY DONALD DARRELL	R*LTY STUTLER #986 R*LTY STUTLER #986 1/6 29 BARNES SUR 1/8 - 29 BARNES RUN	75.39 90.55
000002925 000002942 000002997	SMITH GREGORY SMITH MELANIE SUE SMYTH NATALIE SMITH	LOT 9 STUMP ADDN RLTY MARSHALL CNX ROYALTY TUNIS ROBERTS W-70 1/16 85 YELLOW ROYALTY A HARDMAN W-1800 ROYALTY A HARDMAN W-600	75.39 77.91 77.91	0000008411	KING JUANITA KIRBY EVELYN S KIRBY EVELYN S	R'LTY KEITH-POWELL 1/16 10 HENRY'S FORK 1/16 15 HENRY'S FORK 1 AC O & G W F	75.39 75.39 75.39
0000003003	SNIDER VITTA F	YELLOW 33 A FEE	75.39 249.01 75.39	0000008430	KIRBY EVELYN S KNOPP JUNE AGT KYER BETTY	R'LTY WT RAFFERTY R'LTY ANNA MILLER	75.39 75.39 75.39
0000003078 5 0000003092 5	STEELE DELORIS STEVENS MITCHELL W & SHELLY A	1/4 25 YELLOW OGM LEAFBANK 11,48 AC SUR	75.39 399.40	0000008511 0000008634	LANE RONALD	24.72 AC SUR WF R'LTY LOCKNEY BROTHERS	3087.70 83.28 75.39
0000003431	SWISHER ANTHONY K II WAGONER LEIGH C WAGONER, CONSTANCE	YELLOW 3.5 AC SUR	563.38 92.98 366.53	0000008713	MACE FRED W	1/16 21 1/4 LEATHERBARK HENRYS FORK 1/2 26 HENRY'S FORK	449.73 75.39
000003448 1 0000003551 1	WALLBROWN PAUL WILSON FREDERICK WILSON JOHNSON FAMILY LLC	R*LTY	75.39 75.39 75.39	00000002700	MACE MARIAT	1/2 12 HENRY'S FORK	157.27 75.39 938.82
0000003564	WILSON JOHNSON FAMILY LLC WILSON RUFUS PIERS	L/55 89 YELLOW 38 YELLOW	75.39 83.11	0000008811 0000008817 0000008818	MCCOY JOHN I HRS MCCOY JOHN I HRS	R'LTY DAUGHERTY #869 29 BARNES RUN 3/4 25 BARNES RUN - CNG 104 BARNES RUN R'LTY RICHARDSON UNIT #1	84.02 80.07 75.39
000004302 I	2-GRANTSVILLE BRACEWELL ROSCOE.	317 YELLOW HW-1200 M SOMMERS PT 42 MILL 30X72	513.71	0000008819 0000008842	MCCOY JOHN I HRS MCDONOUGH KITTY	104 BARNES RUN R'LTY RICHARDSON UNIT #1	75.39 75.39 75.39
000004387 1		PT LOT MILL 36X72 LOT NEXT TO RIVER 100X90 LOT 26 LIBERTY & S RIVER	117.60 78.41 230.97	0000008883	MCKEE FRANCES MCKOWN JAMES D & CARRIE L MCKOWN JAMES D & CARRIE L	W.F. 13.2 AC SUR	75.39 78.09 508.45
000004504 I 000004508 I	HEINEY LARRY & SHEILA HEINEY LARRY W & SHEILA D	2.07 AC SUR N RIVER ST 26 MAIN ST 99X115	92.41 116.21	0000008967 0000008968	MCNEAL DORIS MCNEAL DORIS	1/15 1 DANIELS 1/15 1 DANIELS	75.39 75.39
000004510 1	HERRON SUSAN D	I/4 MILL OGM I/4 MILL OGM I/4 NORTH RIVER STREET OGM	77.01 77.01 77.01	0000009091 0000009096	MILLER ANNA DEAN MILLS JIELEN MITCHELL AVA DAWN	R'LTY TRIAD ENERGY R'LTY C DORER #1 R'LTY DON HARRIS #1-2	75,39 75,39 75,39
000004512 I 000004517 I	HERRON SUSAN D HORVAT BRADY	15 HIGH BURROWS .53 AC SUR RIVER BANK PT LOT PT LOT N RIVER .14 AC SUR	77.01 90.22 167.99	0000009189 0000009249	MORGAN MARTHA MOUNTAINEER NATURAL RESOURCES MOUNTAINEER NATURAL RESOURCES	R'LTY MORGAN HAYS & CO 1/4 1 CRUMMIES	80.07 75.39 75.39
0000004545 J 0000004567 I	JOHNSON HELEN S KRUGMAN RHONDA	.28 AC SUR PINE & HATHAWAY PT LOT N RIVER 40X115X40X110	131,36 77.01	0000009251 0000009305	MOUNTAINEER NATURAL RESOURCES NELSON NICOLE	3/4 58 CRUMMIES ROWELS 6.96 AC SUR	80.07 95.33
0000004569	KRUGMAN RHONDA	PT LOT N RIVER (GARAGE) PT LOT MILL 99X22 HATHAWAY ADDN LOT 20	79,09 93.80 94.27		NELSON NICOLE NELSON NICOLE	1.29 AC SUR ROWELS SUR 12.57 AC ROWELS Continued on	217.06 113.08 next page

```
LEGAL NOTICE -- LEGAL NOTICE -- LEGAL NOTICE
                                                                                      LEGAL NOTICE -- LEGAL NOTICE -- LEGAL NOTICE
FALL PUBLICATION LIST TAX YEAR 2021
                                                                                     0000013729 KRUGMAN RHONDA
                                                                                                                             3/10 89 LK SUR
                                                                                                                                                                254.21
                                                                                                                             SUR 32.19 AC SUR
DISTRICT-03-LEE continued from previous page
                                                                                    0000013730 KRUGMAN RHONDA
                                                                                                                                                                319.40
                                        R'LTY WILLIAM J NUTTER #1
                                                                            97.65
                                                                                                                             1.59 AC SUR LEADING
0000009422 NUTTER JOHANNA
                                                                                    0000013733 KYLE FLOYD & ELLEN M
                                                                                                                                                                222,98
0000009425 O'DONNELL ANDREW EST
                                        1/2 17 MILLSTONE TUCKER
                                                                            76.47
                                                                                    0000013917
                                                                                               MCCRAY LULA
                                                                                                                             1/4 3 LEADING
                                                                                                                                                                 75,39
0000009426 O'DONNELL ANDREW EST
                                        1/2 50 MILLSTONE
                                                                            95.86
                                                                                     0000013918 MCCRAY LULA L
                                                                                                                             1 & 25 RDS THREE MILE
                                                                                                                                                                 75.39
                                                                                                                             2/60-21 TWO MILE
0000009427 O'DONNELL ANDREW EST
                                         1/2 6 MILLSTONE
                                                                            75.39
                                                                                     0000014076 MORRISON BLAINE
0000009440 OHIO VALLEY UNIVERSITY LLC 1/2 78 LEATHERBARK
                                                                                    0000014077 MORRISON BLAINE
                                                                                                                             3/100 50 TWO MILE
                                                                            75.39
                                                                                                                                                                 75.39
0000009441 OHIO VALLEY UNIVERSITY LLC 1/2 12 LEATHERBARK 0000009442 OHIO VALLEY UNIVERSITY LLC 3/4 50 LITTLE CREEK PRIME
                                                                                                                             ROYALTY
                                                                            75,39
                                                                                     0000014089 MORROW BLANCHE
                                                                                                                                                                 75.39
                                                                            75.39
                                                                                    0000014117 NEWELL MICHAEL
                                                                                                                                                                198.20
                                                                                                                             8.01 AC ANNAM
                                                                                    0000014132 OHIO VALLEY UNIVERSITY LLC 1/2 3 LEADING
0000009463 PARKIN HEATHER-EMILY WOOD ARNOLDSBURG 28X81 SUR
                                                                            86.16
                                                                                                                                                                 75,39
                                                                                    0000014133 OHIO VALLEY UNIVERSITY LLC 20 LEADING COAL ONLY
0000009464 PARKIN HEATHER-EMILY WOOD ARNOLDSBURG 70X73 SUR
                                                                           108.79
                                                                                                                                                                 75.39
0000009576 POULIMAS JANET
                                        94 W F
                                                                            86.16
                                                                                    0000014134 OHIO VALLEY UNIVERSITY LLC 169 LEADING HOLPP MARTIN
                                                                                                                                                                 75.39
0000009577
           POULIMAS JANET
                                        20 W.F
                                                                            75.39
                                                                                    0000014191 OLSEN WILL & BONNIE STROUSE 5.26 AC SUR BIG ROOT
                                                                                                                                                                134.65
0000009578.
           POULIMAS JANET
                                        1/4 20 W.F
                                                                            75.39
                                                                                    0000014431 ROSE BILLIE
                                                                                                                             1/24 28-3/4 ANNAM
                                                                                                                                                                 75.39
                                                                            75.39
                                                                                    0000014432 ROSE BILLIE
                                                                                                                             2/72 28 3/4 ANNAM OGM
0000009579
                                         1/4 18 W F
           POULIMAS JANET
                                                                                                                                                                 75.93
                                                                                    0000014557 SCOTT JOAN S HRS
                                                                                                                             1/6 49 KATYS OGM
                                                                            75.39
0000009580
          POULIMAS JANET
                                        1/29 WF
                                                                                                                                                                 75,39
                                                                                                                             10/21 40 LEADING OGM
                                         1/2 64 BARNES
                                                                            80.97
0000009581
                                                                                    0000014558 SCOTT JOAN S HRS
           POULIMAS JANET
                                                                                                                                                                 76.64
00000009582
                                                                                                                             R'LTY R R AMOS 5671
           POULIMAS JANET
                                        1/2 23 WF
                                                                            75.39
                                                                                    0000014571 SHELTON KENT
                                                                                                                                                                 75.39
0000009583
          POULIMAS JANET
                                        1/2 66 WF
                                                                            81.50
                                                                                    0000014574
                                                                                               SHIMER DONALD
                                                                                                                             2 LEADING OGM
                                                                                                                                                                 75.39
           POULIMAS JANET
                                        1/2 120 BARNES RUN
                                                                                     0000014597 SHIMER PHILLIP
                                                                                                                              76 1/2 LEADING FREDERICK OGM
0000009584
                                                                            90.66
                                                                                                                                                                 75,39
0000009585 POULIMAS JANET
                                         1/2 54 BARNES RUN
                                                                                                                                                                 75.39
                                                                            79,33
                                                                                    0000014598 SHIMER PHILLIP
                                                                                                                             25 LEADING
0000009586
           POULIMAS JANET
                                         1/2 20 BARNES RUN
                                                                            75.39
                                                                                    0000014599 SHIMER PHILLIP
                                                                                                                             2 LEADING OGM
                                                                                                                                                                 75,39
                                                                                                                             ROYALTY - 1/7 INT
                                                                                                                                                                 75.39
0000009587
          POULIMAS JANET
                                        1/2 55 BARNES RUN
                                                                            79.52
                                                                                    0000014601 SHIMER PHILLIP
                                                                            75.39
                                                                                                                             ROYALTY - 1/7 INT OGM
0000009588
                                                                                    0000014602 SHIMER PHILLIP
                                                                                                                                                                 75,39
           POULIMAS JANET
                                         1/2 4 BARNES RUN
                                                                                                                                                                 75,39
                                                                                                                              1/96 OF 1/4 LEADING OGM
0000009589
          POULIMAS JANET
                                         1/22 BARNES RUN
                                                                            75.39
                                                                                    0000014603 SHIMER PHILLIP
0000009590
           POULIMAS JANET
                                         3/8 161 BARNES RUN
                                                                            90.83
                                                                                    0000014604 SHIMER PHILLIP
                                                                                                                              1/48 OF 1/2 LEADING OGM
                                                                                                                                                                 75.39
0000009591
           POULIMAS JANET
                                         1/4 35 AC BARNES RUN
                                                                            75.39
                                                                                    0000014609 SHIMER PHILLIP
                                                                                                                             11 TRIPPETT RUN OGM
                                                                                                                                                                 75.39
0000009592
           POULIMAS JANET
                                         1/2 4 BARNES RUN
                                                                            75,39
                                                                                     0000014611 SHIMER PHILLIP
                                                                                                                             2 LEADING OGM
                                                                                                                                                                 75,39
0000009648
           POWELL JESSIE
                                         R'LTY KEITH-POWELL
                                                                            75.39
                                                                                     0000014612 SHIMER PHILLIP
                                                                                                                             14 LEADING OGM
                                                                                                                                                                 75,39
                                         R'LTY CHEDISTER
0000009702
          PP&D INVESTMENT CO
                                                                            75.39
                                                                                    0000014613 SHIMER PHILLIP
                                                                                                                             29 2/5 LEADING OGM
                                                                                                                                                                 75,39
                                        BARNES 62 1/8 AC SUR
0000009737
                                                                                                                             1/4 LEADING OGM
           PURSLEY ROY L & SHARON R
                                                                           310.24
                                                                                    0000014614 SHIMER PHILLIP
                                                                                                                                                                 75.39
                                         1/24 70LEATHERBARK PRIME
0000009753 READING CHARLES W
                                                                                    0000014696 SNIDER SUSAN & STEPHEN
                                                                                                                                                                 75,39
                                                                                                                             1/27 3-1/2 ANNAM
                                                                            96.76
0000009754
           READING CHARLES W
                                         1/4 39 W F OGM
                                                                            75.39
                                                                                    0000014697 SNIDER SUSAN & STEVEN
                                                                                                                              1/27 14-2/10 ANNAM
                                                                                                                                                                 75.39
0000009755
          READING CHARLES W
                                         200 MUSHROOM OGM
                                                                           137.33
                                                                                    0000014698 SNIDER SUSAN & STEVEN
                                                                                                                              1/54 65 ANNAM
                                                                                                                                                                 75.39
0000009756 READING CHARLES W
                                         1/16 61 MUSHROOM OGM
                                                                            75.39
                                                                                     0000014699 SNIDER SUSAN & STEVEN
                                                                                                                              1/27 56 ANNAM
                                                                                                                                                                 75.39
0000009757
                                         1/4 83 MUSHROOM PRIME
                                                                                     0000014700 SNIDER SUSAN & STEVEN
                                                                                                                             1/84 34 ANNAM
           READING CHARLES W
                                                                            75.39
                                                                                                                                                                 75.39
0000009758 READING CHARLES W
                                                                                                                             1/33 35 ANNAM
                                                                                    0000014701 SNIDER SUSAN & STEVEN
                                         1/4 4 MUSHROOM OGM
                                                                            75.39
                                                                                                                                                                 75.39
           ROBERTS GOLDIE
                                         R'ITY WR STARCHER #1 W-110
                                                                                    0000014702 SNIDER SUSAN & STEVEN
                                                                                                                             1/33 15 ANNAM
                                                                                                                                                                 75.39
0000009872
                                                                            75.39
                                         R'LTY PRIME GUNN #1039
                                                                            75.39
                                                                                    0000014703 SNIDER SUSAN & STEVEN
                                                                                                                                                                 75.39
0000009873 ROBERTS GOLDIE
                                                                                                                             1/33 15 ANNAM
0000009943 ROOP KAYLA B
                                         HUGHES 5AC SUR
                                                                                    0000014761 STEIGLEDER SHANE AND DONNA 8.04 L.K. SUR
                                                                           633.41
                                                                                                                                                               1032,00
1010100000
           SCHMITTAUER CYNTHIA
                                         R'LTY NATURAL STEAM ENERGY
                                                                            75.39
                                                                                    0000014764 STEVENS EUGENE JR & CHARLIE L BIG ROOT 39.65 AC SUR
                                                                                                                                                                343.63
           SCHOOLCRAFT ERIC & SHEILA 5.7 AC SUR WF
                                                                           237.87
                                                                                    0000014831 SWINDELL LAURA A
                                                                                                                             ROYALTY BUCKEYE OIL PROD CO
                                                                                                                                                                 75,39
0000010171
           SCHOOLCRAFT ERIC KEITH &
                                         .32 AC SUR WF
                                                                                               TRIPLETT NANCY N
                                                                                                                             1/3 ROYALTY #861
0000010172
                                                                            72.71
                                                                                     0000014941
                                                                                                                                                                 75,39
0000010177
           SCHOOLCRAFT SHYRICK &
                                                                                    0000014989
                                                                                               UNKNOWN RLTY OWNER
                                         W F 3.58 AC SUR
                                                                           601.63
                                                                                                                             UNKNOWN RLTY OWNER
                                                                                                                                                                 75.39
                                                                                    0000015039 WALTERS HARRY W
           SCHOOLCRAFT SHYRICK & NANCY 3,28 AC SUR WF
                                                                                                                             1/6 79 SUGAR CAMP
0000010178
                                                                            81.31
                                                                                                                                                                 75.39
          SCOTT JOAN S HRS
                                                                                                                             2.37 AC SUR ISLAND RUN
0000010188
                                         1/12 31 LITTLE CREEK
                                                                            75.39
                                                                                    0000015040 WARD RYAN
                                                                                                                                                                161.03
                                                                                    0000015094 WENTZ JACKSON
0000010189
          SCOTT JOAN SHRS
                                         1/6 48 LITTLE CREEK OGM
                                                                            75,39
                                                                                                                             1/9 14 2/10 ANNAM
                                                                                                                                                                 75,39
           SCOTT JOAN STIRS
                                                                                                                              1/9 3 1/2 ANNAM
0000010190
                                         1/6 50 LITTLE CREEK ARTHUR #1
                                                                            75,39
                                                                                    0000015095 WENTZ JACKSON
                                                                                                                                                                 75.39
0000010191
          SCOTT JOAN SHRS
                                         1/6 20 LITTLE CREEK OGM
                                                                            75.39
                                                                                    0000015096 WENTZ JACKSON
                                                                                                                              1/27 34 ANNAM
                                                                                                                                                                 75,39
           SCOTT JOAN SHRS
                                         1/54 200 PEACH CAMP FORK
                                                                                     0000015097 WENTZ JACKSON
                                                                                                                             1/9 56 ANNAM
0000010192
                                                                            75.39
                                                                                                                                                                 75.39
           SCOTT JOAN SHRS
                                                                            75.39
                                                                                    0000015098 WENTZ JACKSON
0000010193
                                         1/6. 5 HONEY RUN OGM
                                                                                                                             1/18 65 ANNAM
                                                                                                                                                                 75,39
                                        1/12 50 GOOSE NEST OGM
1/24 10 W F OGM
                                                                            75.39
75.39
                                                                                                                             ROYALTY BUCKEYE OIL PROD CO
                                                                                    0000015205 WRIGHT SHERYLL
                                                                                                                                                                 75,39
0000010195
           SCOTT JOAN'S HRS
                                                                                                                             1/12 72 YELLOW A T YOAK
0000010197
                                                                                    0000015243 YOAK WM J
                                                                                                                                                                 75.39
           SCOTT JOAN S HRS
                                                                                    0000015244 YOAK WM J
0000015245 YOAK WM J
                                        1/24 60 BEAR FORK OGM
                                                                            75.39
                                                                                                                             1/12 2 YELLOW
                                                                                                                                                                 75.39
0000010198
           SCOTT JOAN'S HRS
0000010199
           SCOTT JOAN S HRS
                                        FEE 1/3 - 5 1/4 LITTLE CREEK
                                                                            87,24
                                                                                                                             1/12 11 YELLOW
                                                                                                                                                                 75,39
                                         R'LTY ORIS BAILEY #2
           SHACKELFORD BARBARA L
0000010218
                                                                            75.39
                                                                                    DISTRICT-05-SHERMAN
0000010219
           SHACKELFORD KATHERINE L
                                         R'LTY ORIS BAILEY #2
                                                                            75.39
                                                                                    0000015626 BEALL ROBERT JAMES H
                                                                                                                             2/3 1-1/2 AC HOG KNOB
                                                                                                                                                                 75,39
0000010220 SHACKELFORD RICHARD D
                                         R'LTY ORIS BAILEY #2
                                                                            75.39
                                                                                    0000015639 BELT PHYLISS Q
                                                                                                                                                                 75.39
                                                                                                                             1/56 140 LAUREL
                                                                                     0000015640 BELT PHYLLIS-Q
0000010222
           SHAFFER CE HRS
                                         1/20 90 L C OGM
                                                                            75,39
                                                                                                                             1/28 91-1/4 LAUREL
                                                                                                                                                                 75,39
                                         1/20 90 L C OGM
                                                                            75,39
0000010223
          SHAFFER CLARENCE
                                                                                    000001564) BELT PHYLLIS Q
                                                                                                                              1/7 ROYALTY CHURCH #1396 #1397
                                                                                                                                                                 75,39
                                                                                    0000015770 BOGGS GUY F JR ET ALS
0000015771 BOGGS GUY F JR ET ALS
0000010284 SIERS RALPH, DANNY ALBERT
                                        LOT NO 34 ARNOLDSBURG
                                                                                                                             107/672 73 AC LAUREL.
                                                                                                                                                                 75.39
                                                                           186.89
                                                                                                                             61/1344 42.3 AC LAUREL
                                        LOT NO 33 ARNOLDSBURG
                                                                                                                                                                 75.39
0000010285 SIERS RALPH-DANNY-ALBERT
                                                                            92.62
0000010302
          SIMMONS C J
                                         R'LTY PRATT BARR
                                                                            75.39
                                                                                    0000015772 BOGGS GUY F JR ET ALS
                                                                                                                             1/16 33 LAUREL
                                                                                                                                                                 75.39
0000010304
           SIMMONS CHARLES J
                                         1/8 14 MILLSTONE
                                                                            75.39
                                                                                    0000015774 BOLING MAXINE
                                                                                                                             2/9 26 LAUREL O&G
0000010327
           SLADE CONSTANCE
                                         R'LTY SA HAYS #2
                                                                            75.39
                                                                                     0000015775 BOLING MAXINE
                                                                                                                             ROYALTY W T KELLEY #1 & #2
                                                                                                                                                                 77.91
                                                                                     0000016003 BYRUM MURDAYNE MARSHALL 1/4 29 BENNETT MILL W-57
0000010348
           SLIDER NELLIE G
                                         1/7 38 BARNES
                                                                            75.39
                                                                                                                                                                 75.39
                                        R'LTY KEITH/CHANEY
                                                                            75.39
0000010387
           SMITH EVELYN F
                                                                                    0000016004 BYRUM MURDAYNE MARSHALL 1/8 26 BENNETT MILL
                                                                                                                                                                 75.39
                                                                                    0000016103 CAMPBELL DEBRA F & CAROL BETH 1/400 77 LAUREL #23750 OGM 0000016175 CHURCH JACK JR & ALICE 1/5 31 STEER CREEK OGM
0000010391
                                                                                                                                                                 75.39
           SMITH JASON D
                                         1.81 AC SUR BEECH
                                                                           414.73
                                                                                                                                                                 75,39
                                        R'LTY THELMA SMITH #1
0000010419
           SMITH MELANIE SUE
                                                                            75,39
0000010420
           SMITH MELANIE SUE
                                         R'LTY A HARDMAN #3 - BLAZER
                                                                            75.39
                                                                                    0000016183 CLOTHIER CAI
                                                                                                                             SYCAMORE 110.58 AC SUR
                                                                                                                                                                133,02
0000010422
           SMITH MICHELE D
                                         3/256 236 WF RICHARDSON
                                                                            80.97
                                                                                    0000016184 CLOTHIER CAL
                                                                                                                             1.86 AC SUR
                                                                                                                                                                421.19
0000010423
           SMITH NATALIE SMITH
                                         R'LTY A HARDMAN #3 - BLAZER
                                                                            75.39
                                                                                     0000016256 COOK JEFFREY ALLEN
                                                                                                                             STEER CREEK 60 AC SUR
                                                                                                                                                                610.79
0000010504
           SPEEDY MART INC
                                         SUR 1.56 AC STATE RT 33 & 16
                                                                           566,63
                                                                                     0000016262 COOPER KAYLAR
                                                                                                                              2 AC SUR LAUREL
                                                                                                                                                                349.00
0000010529 STANLEY BEULAH AGT
                                        R'LTY WT RAFFERTY
                                                                                    0000016301 CRESTON OIL CORP
                                                                            75,39
                                                                                                                             1/88 28 PHILLIPS RUN
                                                                                                                                                                 75,39
0000010590
           STARCHER GARY G
                                         1/14 5 1/2 SINKING SPRINGS OGM
                                                                            75,39
                                                                                    0000016302 CRESTON OIL CORP
                                                                                                                             1/22 63.06 PHILLIPS RUN
                                                                                                                                                                 75,39
0000010591
                                                                                                                             1/22 82 PHILLIPS RUN
          STARCHER GARY G
                                                                            75.39
                                                                                    0000016303 CRESTON OIL CORP
                                                                                                                                                                 75.39
                                        1/56 32 HUGHES RUN
           STARCHER GARY G
                                        1/14 9 1/2 SINKING SPRINGS O
                                                                                    0000016356 DASCOLI ADRIENNE
                                                                                                                              1/8-2 & 20 SQ RDS LAUREL
0000010593
                                                                            75.39
                                                                                                                                                                 75.39
                                                                                    0000016357 DASCOLI ADVINNE
0000010594
           STARCHER GARY G
                                         1/4 28 W F OGM
                                                                            75,39
                                                                                                                             ROYALTY CHURCH #1396 #1397
                                                                                                                                                                 75,39
0000010634
          STARCHER MARSHA D & DAVID ARNOLDSBURG 39X162-4455 SUR
                                                                            95.86
                                                                                     0000016362 DAVIS ELEANOR
                                                                                                                             ROYALTY BARR WOODS (A FRANCIS)
                                                                                                                                                                 75.39
           STARCHER RUTH SCHOOLCRAFT R'LTY SPHICKMAN W-6
                                                                                                                             A FRANCIS 2 ROYALTY
0000010667
                                                                            75.39
                                                                                     0000016363 DAVIS ELEANOR
                                                                                                                                                                 75.39
0000010751 STURM ERNEST
                                        R'LTY PRIME HICKMAN #964
                                                                            75.39
                                                                                    0000016364 DAVIS GENEVIEVE K
                                                                                                                             ROYALTY CALVIN ELLIOTT W-57
                                                                                                                                                                 75.39
                                                                                    0000016434 DIVERSIFIED PRODUCTION LLC ROYALTY L V ASH 1A W-800
0000016436 DIVERSIFIED PRODUCTION LLC ROYALTY RHOADES 1A W-1540
0000016483 DOMINION EXPLORATION & PROD ROYALTY L V ASH 2A W-1060
0000010752
           STURM ERNEST D
                                        R'LTY (KIMCO)
                                                                            75.39
                                                                                                                                                                 75.39
                                        4/135 2 W F
4/135 2 W F
0000010755
          STURM JESSE D
                                                                            75.39
                                                                                                                                                                 75.39
                                                                                                                                                                 75,39
0000010768 STURM TRESSIE M
                                                                            75.39
0000010789
          STUTLER RUSSELL
                                         R'LTY STUTLER #999
                                                                            75.39
                                                                                    0000016484 DOMINION EXPLORATION & PROD ROYALTY BRAKE 1A W-820
                                                                                                                                                                 75.39
0000010791
           STUTLER WENDALL G
                                         1/88 68 RICHARDSONVILLE
                                                                            75,39
                                                                                    0000016497 DREAM HOME COMMUNITY
                                                                                                                             LAUREL 16,48 AC SUR
                                                                                                                                                                475.06
0000010809
                                         1/320 110 DANIELS RUN UPL
                                                                            75,39
                                                                                     0000016505 DUNAWAY RICHARD
                                                                                                                             BULL RIVER SUR .52AC SUR
           SWIGER ANNE
                                                                                                                                                                741.15
0000010811 TAMMAC HOLDINGS CORP
                                                                          1030,92
                                                                                    0000016521 EARL PHILLIP L
                                                                                                                             PHILLIPS 38 21/100 AC SUR
                                         2,00 AC SUR BARNES RUN
                                                                                                                                                                369.84
                                         RLTY JOHN PELL
                                                                                    0000016522 EARL PHILLIP L
                                                                                                                              19 33/100 AC SUR PHILLIPS
0000010894 THOMAS JOYCE
                                                                            75.39
                                                                                                                                                                 78.62
          THOMAS WILLIAM RAY
                                         PELOT NO 8 ARNOLDSRURG 50X56
                                                                                    0000016523 FART PHILLIPL & SHARON D.
0000010898
                                                                           283 30
                                                                                                                             PHILLIPS 31 AC SUR
                                                                                                                                                                 85 09
0000010899 THOMAS WM RAY
                                                                                                                             PHILLIPS 31 AC SUR
                                                                                                                                                                 94.02
                                                                                    0000016524 EARL PHILLIP L & SHARON D
                                         PT LOT NO 8 ARNOLDSBURG 50X30
                                                                            82.95
                                                                                    0000016525 EARL PHILLIP L & SHARON D
                                                                                                                              51 AC SUR PHILLIPS
0000011009
          TURNER JUNE E
                                         R'LTY WALKER #329
                                                                            75,39
                                                                                                                                                                 72:71
0000011052 VANOSSE LOIS JEAN
                                         1/8 INT 1/2 LEATHERBARK
                                                                            75.39
                                                                                    0000016555 EDCO MINERALS LLC
                                                                                                                              1/32 LK
                                                                                                                                                                 75.39
                                         1/16 5 ROWELS
                                                                                    0000016593 EDCO MINERALS LLC
0000011271
           WEINER BARBARA
                                                                            75.39
                                                                                                                              1/4 I SYCAMORE
                                                                                                                                                                 75.39
0000011272
                                         R'I.TY A&N HARDMAN PENN
                                                                            75.39
                                                                                    0000016599 EDCO MINERALS LLC
                                                                                                                              1/2 1 & 10 SQ FT L K
                                                                                                                                                                 75,39
           WEINER BARBARA
0000011275
           WELCH GLADYS DEAN
                                         1/112 50 LITTLE
                                                                            75.39
                                                                                     0000016680 ELLIOTT LAUREN
                                                                                                                              1/16 1 SYCAMORE OGM
                                                                                                                                                                 75,39
0000011345
           WILLIAMSON HELEN
                                         RLTY RICHARDSON UNIT
                                                                            75,39
                                                                                    0000016702 ERLEWINE DONNA JEAN
                                                                                                                             PHILLIPS 1.5 AC
                                                                                                                                                                214.71
0000011398
                                         R'LTY PRICE #781
                                                                                    0000016705 ESTEP LARRY RONNIE TERRY PAT 2 AC SUR STEER CREEK
                                                                                                                                                                224,05
           WITT ESTEL & EVELYN
                                                                            75.39
                                         ARNOLDSBURG LOT & 1/3 AC 95X25
0000011417
          WOOD KENNETH T
                                                                           277.36
                                                                                    0000016818 FRANCIS R C HRS
                                                                                                                             61 BENNETT MILL DOM-670
                                                                                                                                                                 91.00
0000011443 WRIGHT LUCILE
                                                                                    0000016819 FRANCIS ROBERT
                                                                                                                             ROYALTY BARR WOODS (A FRANCIS)
                                         1/15 I DANIELS
                                                                            75.39
                                                                                                                                                                 75.39
0000011444
          WRIGHT LUCILE
                                         1/15 1 DANIELS
                                                                            75.39
                                                                                    0000016820 FRANCIS ROBERT
                                                                                                                              A FRANCIS 2 ROYALTY
                                                                                                                                                                 75.39
                                                                                     0000016862 GAINER ADDIE HRS
0000011445 WRIGHT LUCILLE
                                         1/15 I DANIELS
                                                                            75.39
                                                                                                                             ROYALTY GAINER
                                                                                                                                                                114.72
                                         1/15 1 DANIELS
                                                                                                                             R'LTY GARRETT S-369-1
0000011446
           WRIGHT LUCILLE
                                                                            75.39
                                                                                    0000016934 GARRETT ROBERT LEE
                                                                                                                                                                 75.39
                                                                                                                             INT 2-1/2 AC SUR SYCAMORE.
0000011447
                                         R'LTY MO ELLIOTT
                                                                            75.39
                                                                                    0000016962 GILBERT LYNN C
                                                                                                                                                                 72.71
          WRIGHT LUCILLE
                                                                                                                             1/72 INT 2-1/2 AC SUR SYCAMORE
1/72 INT 2-1/2 AC SUR SYCAMORE
           XTO ENERGY INC.
                                                                                    0000016963 GILBERT LYNN C
0000011453
                                         1/2 263 BARNES
                                                                                                                                                                 75,39
                                                                            75,39
0000011472 YOUNT AARON & TENCECA KENNEDY COAL RUN 58.7 AC SUR
                                                                                                                                                                 75.39
                                                                                    0000016964 GILBERT LYNN C
                                                                           521.37
                                                                                    0000017085 GRIMM KARLETAS
DISTRICT-04-SHERIDAN
                                                                                                                              1/10 205 STEER CREEK PALEO INC
                                                                                                                                                                 79.70
0000011758 ALBERTSON MARGARET K
                                         ROYALTY BUCKEYE MILLER W-100
                                                                            98.19
                                                                                    0000017132 11 & R PIPE INC
                                                                                                                             BULL RIVER 24 AC SUR
                                                                                                                                                                529,99
                                         ROYALTY
0000011968 BLAIR KAREN L
                                                                            75.39
                                                                                    0000017140 HAINES SHARON
                                                                                                                             ROYALTY CHARLIE POLING W-75
                                                                                                                                                                 75.39
                                          LEADING
0000012437 CALLAGHAN HELEN KAY
                                                                                     0000017141 HAINES SHARON P
                                                                                                                              1/2 65 TAV LANDS
                                                                                                                                                                 81.31
                                                                            75,39
0000012438 CALLAGHAN HELEN KAY
                                         3 LEADING & BIG ROOT
                                                                            75.39
                                                                                    0000017154 HALL GEORGE & KATHERINE SMITH 1/36 184 BENNETT MILL
                                                                                                                                                                 75,39
0000012444 CALLAGHAN HELEN KAY
                                                                                                                             1/216 184 BENNETT MILL
                                                                                    0000017155 HALL GEORGE & KATHERINE SMITH
                                                                                                                                                                 75.39
                                         1/6 14 BIG ROOT
                                                                            75.39
                                         1/6 14 BIG ROOT
                                                                            75.39
                                                                                    0000017202 HAMMER JANICE
                                                                                                                             RLTY SCB RICE
                                                                                                                                                                 75.39
0000012445 CALLAGHAN HELEN KAY
0000012446 CALLAGHAN HELEN KAY
                                                                            75,39
                                         1/6 3 BIG ROOT
                                                                                    0000017269 HARTSHORN TERRY D
                                                                                                                              1/9 58 BIG RUN
                                                                                                                                                                 75.39
           CATHOLIC CHARITIES CORP
                                         ROYALTY BESSIE BOWER O & G
                                                                            75.39
                                                                                    0000017270 HARTSHORN TERRY D & ROBERTA'S SYCAMORE SUR 37.57 AC
0000012497
                                                                                                                                                                512.75
                                         44 NORMAN RIDGE
0000012508 CHENOWETH C L
                                                                            85.09
                                                                                    0000017356 HEINEY LARRY & SHEILA
                                                                                                                              16.5 AC O&G LAUREL
                                                                                                                                                                 75.39
           COLLINS CHARLES ROSS
0000012567
                                                                            75.39
                                                                                    0000017357 HEINEY LARRY & SHELIA D
                                                                                                                              PLEASANT HILL 1.23 AC SUR
                                         1/6 43 L K OGM
                                                                                                                                                                436.10
0000012568 COLLINS CHARLES ROSS HRS
                                         1/10 49-79/80 TRIPPETT
                                                                            75,39
                                                                                    0000017358 HEINEY LARRY W &/OR SHEILA D 1.18 AC SUR BENNETT MILL
                                                                                                                                                                 74,33
0000012569 COLLINS CHARLES ROSS 11RS
                                         1/10 49-79/80 TRIPPETT
                                                                            75.39
                                                                                    0000017364 HERRON SUSAN D
                                                                                                                             116 TAV LANDS
                                                                                                                                                                 75.39
                                                                                                                             73 TAV LANDS
0000012599 COLLINS ROSS HRS
                                                                            75.39
                                                                                    0000017365 HERRON SUSAN D
                                                                                                                                                                 75.39
                                         1/6 53 COAL FORK C COLLINS
                                                                                                                             1/2 26 TAV LANDS R M MARSHALL
                                                                                    0000017366 HERRON SUSAN D
                                                                                                                                                                 75.39
0000012600 COLLINS ROSS HRS
                                         1/6 53 COAL FORK C COLLINS
                                                                            75.39
                                                                                                                             1.75 LAUREL SUR
0000012602 COLLINS ROSS HRS
                                         3 LEADING & THREE MILE OGM
                                                                            75.39
                                                                                    0000017457 HINNKEL BRIAN
                                                                                                                                                                 82.90
0000012998 FERRELL SARAH CHRS
                                         51 LEADING
                                                                            87.61
                                                                                    0000017487 HOLMES ELAINE
                                                                                                                             20 BULL RIVER
                                                                                                                                                                 75,39
0000012999
          FERRELL SARAH CHRS
                                         50 FIVE MILE
                                                                            87.24
                                                                                    0000017488 HOLMES ERCEL
                                                                                                                             ROYALTY STUTZ 1A-W804 W-480
                                                                                                                                                                 75.39
                                                                            75.39
0000013021 FOX ELEANOR
                                         1/60 21 TWO MILE
                                                                                     0000017489 HOLMES ROGER & ERCEL
                                                                                                                             1/3 16 1/2 LAUREL.
                                                                                                                                                                 75.39
0000013022
           FOX ELEANOR
                                         3/200 50 TWO MILE
                                                                            75.39
                                                                                    0000017490 HOODAT RENTAL CORPORATION L K 1.1 AC SUR
                                                                                                                                                                239.14
0000013023 FOX ELEANOR
                                         1/20 54 GENT RUN
                                                                            75.39
                                                                                                                                                                547.54
                                                                                    0000017511 HUDNALL MICHAEL F
                                                                                                                             1.51 AC SUR RT 16S
0000013095 GARCHINSKY BONNIE
                                         .68 AC FEE
                                                                           290.38
                                                                                    0000017512 HUDNALL MICHAEL F
                                                                                                                             3..64 AC SUR LOST ROAD
                                                                                                                                                                 92.08
                                                                                                                                                                 75,39
                                         ROYALTY O&G 1/4 INT
                                                                                    0000017532 HURST SUE
0000013142
          GRIGGS KAREN K
                                                                            95.13
                                                                                                                             3/200 63 LAUREL W-110
0000013143 GRIGGS KAREN KAY
                                         ROYALTY HAMILTON #861 & #862
                                                                            75.39
                                                                                    0000017688 JOHNSON VIRGIE
                                                                                                                              1/128 16 AC O & G
                                                                                                                                                                 75,39
                                                                                    0000017733 KASTROW MARY FRANCES STEPHENS 1/24-88-2/3 YELLOW
0000013293
          HAUGHT E.P.
                                         7/14 85 THREE MILE SUR
                                                                           363.03
                                                                                                                                                                 75.39
0000013296 HAUGHT EDWIN FORD & MARGARET R 1/2 O & G
                                                                            75.39
                                                                                    0000017734 KASTROW MARY FRANCES STEPHENS 1/24 80 YELLOW
                                                                                                                                                                 75.39
           HAUGHT EDWIN FORD & MARGARET R. 1/36 34 TEREE MILE.
0000013298
                                                                            75.39
                                                                                    0000017735 KASTROW MARY FRANCES STEPHENS 131 YELLOW 1/24 INT
                                                                                                                                                                 75.39
0000013299 HAUGHT EDWIN FORD & MARGARET R 1/36 63 LEADING
                                                                            75.39
                                                                                    0000017793 KENDALL DALE
                                                                                                                              1/15 5 RUSH RUN OG
                                                                                                                                                                 75.39
                                                                                    0000017794 KENDALL DALE
                                                                                                                             1/30 24 RUSHRUN OG
                                                                                                                                                                 75.39
0000013303 HAUGHT FORD & JEWELL M
                                         ROYALTY MARY MALONEY 1 & 2
                                                                            75.39
0000013381 HERTZ DORIS LEE HRS
                                         179 NORMAN RIDGE
                                                                                    0000017809 KERBY PHYLLIS J
                                                                                                                             ROYALTY CHURCH #1396 #1397
                                                                                                                                                                 75.39
                                                                            86.53
0000013382 HERTZ DORIS LEE HRS
                                         1-1/2 NORMAN RIDGE
                                                                            75.39
                                                                                    0000017829 KIGHT GEORGIE
                                                                                                                             ROYALTY T ROBERTS W-57
                                                                                                                                                                 75.39
0000013554 JONES ARGIL JR & MICHELLE
                                        LEADING SUR 45 AC
                                                                           380.25
                                                                                    0000017938
                                                                                               KNOTTS WALTER
                                                                                                                              .54 AC SUR STEER CREEK
                                                                                                                                                                107.18
0000013555
          JONES ARGIL JR & MICHELLE
                                        LEADING FEE 42 AC
                                                                           374.33
                                                                                    0000017948 KRUGMAN RHONDA
                                                                                                                              SYCAMORE .25 AC SUR
                                                                                                                                                                 72.71
                                                                                                                                                                 75.39
0000013587
           JONES KEVIN
                                         1/82 BIGRUN
                                                                            75.39
                                                                                    0000018172
                                                                                               MANKO AMY
                                                                                                                              ROYALTY T ROBERTS W-100
                                                                            75.39
0000013588 JONES KEVIN
                                         1/2 13-3/10 LK
                                                                                    0000018358 MCKOWN EDWIN
                                                                                                                              1.91 AC SUR BEAR FORK
                                                                                                                                                                258.34
                                                                                    0000018360 MCNEAL DORIS
0000013589
           JONES KEVIN
                                         1/8 196 L.K.
                                                                            75,39
                                                                                                                              1/30 23 SYCAMORE
                                                                                                                                                                 75.39
0000013590 JONES KEVIN
                                                                            75.39
                                                                                                                             LAC SUR LAUREL
                                         1/4 40 LK
                                                                                    0000018368 MCWILLIAMS JASON-DAMON
                                                                                                                                                                280.61
                                                                                    0000018373 METZ JASON P-MICHAEL-MICHELLE 16000 SQ FT LAUREL LOT
0000013591 JONES KEVIN
                                         1/4 100 L K
                                                                            75.39
                                                                                                                                                                598.17
0000013592
          JONES KEVIN
                                         1/4 37 LK
                                                                            75.39
                                                                                    0000018374 METZ JASON P-MICHAEL-MICHELLE ROUTE 16-N 7/8 A SUR 230X57X
                                                                                                                                                                249.14
0000013593 JONES KEVIN
                                         1/4 85 L.K.
                                                                            75.39
                                                                                    0000018413 MILLER RONZEL R & PAMELA S STEER CREEK SUR 55-
                                                                                                                                                                365.18
0000013594
                                         1/8 58 BIG RUN
                                                                            75.39
                                                                                    0000018414 MILLER RONZEL R & PAMELA S 1/2 8.03 AC SUR L.K.
           JONES KEVIN D
                                                                                                                                                                 97,48
0000013649 KEEVER CHARLES W & MABLE Y 1/10 49 79/80 TRIPPETT
                                                                            75.39
                                                                                    0000018445 MONIGER LUCY
                                                                                                                              1/5 77 LAUREL #23750
                                                                                                                                                                 75.39
0000013656 KELLEY CLARA M
0000013657 KELLEY CLARA M
                                         3/32 127 ANNAM J JONES
                                                                                    0000018446 MONIGER SIMON HRS
                                                                                                                                                                 91.37
                                                                            75.39
                                                                                                                             62 LAUREL COLONIAL (NATURAL
                                         1/24 13 KATYS RUN
                                                                            75.39
                                                                                    0000018447 MONTANA SKY LLC
                                                                                                                                                                127.10
                                                                                                                             SYCAMORE 4,75 AC (D) SUR
                                                                                    0000018517 MORRIS JAMES
                                         BIG RUN 55 AC & 92 PLS SUR
0000013726 KRUGMAN RHONDA
                                                                                                                             2/110 63.06 AC PHILLIPS RUN
                                                                           449.20
                                                                                                                                                                 75.39
0000013727 KRUGMAN RHONDA
                                         1/2 89 SUR LK
                                                                           377.02
                                                                                    0000018518 MORRIS JAMES
                                                                                                                             3/88 28 PHILLIPS RUN
                                                                                                                                                                 75.39
0000013728 KRUGMAN RHONDA
                                         1/10 89 LK SUR
                                                                           131.40
                                                                                                                                                  Continued on next page
```

CT-05-SHER R519 MORRIS	RRIS JAMES J RRIS	ious page 10/2904 28 PHILLIPS RUN O&G 1/24 28 PHILLIPS RUN INT 2-1/2 AC SUR SYCAMORE INT 2-1/2 AC SUR SYCAMORE 1/726 82 PHILLIPS RUN O&G 1/33 82 PHILLIPS RUN 1/33 63.06 PHILLIPS RUN 2/88 28 PHILLIPS RUN 2/22 82 PHILLIPS RUN 2/22 82 PHILLIPS RUN 1/28 28 PHILLIPS RUN	75.39 75.39 72.71 72.71 75.39 75.39 75.39 75.39	0000022354 CONLEY ELOISE 0000022409 CONNOR LINDA K 0000022442 COOPER J C 0000022448 COSNER DONALD G 0000022449 COSNER DONALD G &/OR MELINA B	R'LTY KEITH I-575
8519 MORRIS 8520 MORRIS 8521 MORRIS 8522 MORRIS 8523 MORRIS 8524 MORRIS 8525 MORRIS 8526 MORRIS 8527 MORRIS 8528 MORRIS 8530 MORRIS 8531 MORRIS 8533 MORRIS 8534 MORRIS 8535 MORRIS 8536 MORRIS 8537 MORRIS 8538 MORRIS 8539 MORRIS 8530 MORRIS 8531 MORRIS 8532 MORRIS 8533 MORRIS 8534 MORRIS 8535 MORRIS 8536 MORRIS 8537 MORRIS 8538 MORRIS 8540 MORRIS 8571 PARSON 8701 PARSON 8702 <th>RRIS JAMES RRIS JAMES RRIS JAMES J RRIS J RRIS JAMES J RRIS J RR</th> <th>10/2904 28 PHILLIPS RUN O&G 1/24 28 PHILLIPS RUN INT 2-1/2 AC SUR SYCAMORE INT 2-1/2 AC SUR SYCAMORE 1/726 82 PHILLIPS RUN O&G 1/33 82 PHILLIPS RUN 1/33 63.06 PHILLIPS RUN 2/88 28 PHILLIPS RUN 2/22 82 PHILLIPS RUN 2/22 63.06 PHILLIPS RUN</th> <th>75.39 72.71 72.71 75.39 75.39 75.39</th> <th>0000022409 CONNOR LINDA K 0000022442 COOPER J C 0000022448 COSNER DONALD G 0000022449 COSNER DONALD G &/OR MELINA B 0000022495 CRAYTON RICHARD S</th> <th>R'LTY M KEITH CNX 1/6 50 WHITE OAK GRANNYSHE SUR 18 AC GRANNYSHE 83 AC SUR R'LTY KEITH I-575</th>	RRIS JAMES RRIS JAMES RRIS JAMES J RRIS J RRIS JAMES J RRIS J RR	10/2904 28 PHILLIPS RUN O&G 1/24 28 PHILLIPS RUN INT 2-1/2 AC SUR SYCAMORE INT 2-1/2 AC SUR SYCAMORE 1/726 82 PHILLIPS RUN O&G 1/33 82 PHILLIPS RUN 1/33 63.06 PHILLIPS RUN 2/88 28 PHILLIPS RUN 2/22 82 PHILLIPS RUN 2/22 63.06 PHILLIPS RUN	75.39 72.71 72.71 75.39 75.39 75.39	0000022409 CONNOR LINDA K 0000022442 COOPER J C 0000022448 COSNER DONALD G 0000022449 COSNER DONALD G &/OR MELINA B 0000022495 CRAYTON RICHARD S	R'LTY M KEITH CNX 1/6 50 WHITE OAK GRANNYSHE SUR 18 AC GRANNYSHE 83 AC SUR R'LTY KEITH I-575
8522 MORRIS 8523 MORRIS 8524 MORRIS 8525 MORRIS 8526 MORRIS 8527 MORRIS 8528 MORRIS 8529 MORRIS 8530 MORRIS 8531 MORRIS 8533 MORRIS 8534 MORRIS 8535 MORRIS 8536 MORRIS 8537 MORRIS 8538 MORRIS 8539 MORRIS 8530 MORRIS 8531 MORRIS 8532 MORRIS 8533 MORRIS 8534 MORRIS 8535 MORRIS 8540 MORRIS 8570 PARSON 8701 PARSON 8702 PARSON 8703 PATE G 8714 PERSIN 8705 PARSON 8701 PARSON 8702 <th>RRIS JAMES J RRIS JAMES J RRIS</th> <th>INT 2-1/2 AC SUR SYCAMORE INT 2-1/2 AC SUR SYCAMORE 1/726 82 PHILLIPS RUN O&G 1/33 82 PHILLIPS RUN 1/33 63.06 PHILLIPS RUN 2/88 28 PHILLIPS RUN 2/22 82 PHILLIPS RUN 2/22 63.06 PHILLIPS RUN</th> <th>72.71 72.71 75.39 75.39 75.39</th> <th>0000022448 COSNER DONALD G 0000022449 COSNER DONALD G &/OR MELINA B 0000022495 CRAYTON RICHARD S</th> <th>GRANNYSHE SUR 18 AC GRANNYSHE 83 AC SUR R'LTY KEITH I-575</th>	RRIS JAMES J RRIS	INT 2-1/2 AC SUR SYCAMORE INT 2-1/2 AC SUR SYCAMORE 1/726 82 PHILLIPS RUN O&G 1/33 82 PHILLIPS RUN 1/33 63.06 PHILLIPS RUN 2/88 28 PHILLIPS RUN 2/22 82 PHILLIPS RUN 2/22 63.06 PHILLIPS RUN	72.71 72.71 75.39 75.39 75.39	0000022448 COSNER DONALD G 0000022449 COSNER DONALD G &/OR MELINA B 0000022495 CRAYTON RICHARD S	GRANNYSHE SUR 18 AC GRANNYSHE 83 AC SUR R'LTY KEITH I-575
8524 MORRIS 8525 MORRIS 8526 MORRIS 8527 MORRIS 8528 MORRIS 8529 MORRIS 8530 MORRIS 8531 MORRIS 8532 MORRIS 8533 MORRIS 8534 MORRIS 8535 MORRIS 8536 MORRIS 8537 MORRIS 8538 MORRIS 8539 MORRIS 8530 MORRIS 8531 MORRIS 8532 MORRIS 8533 MORRIS 8534 MORRIS 8535 MORRIS 8540 MORRIS 8571 PARSO 8701 PARSO 8702 PARSO 8703 PATE G 8704 POSEY 8707 POSEY 8708 ROSE B 8903 ROSE B 8904	RRIS JAMES J RRIS	1/726 82 PHILLIPS RUN O&G 1/33 82 PHILLIPS RUN 1/33 63.06 PHILLIPS RUN 2/88 28 PHILLIPS RUN 2/22 82 PHILLIPS RUN 2/22 63.06 PHILLIPS RUN	75.39 75.39 75.39	0000022495 CRAYTON RICHARD S	R'LTY KEITH I-575
8526 MORRIS 8527 MORRIS 8528 MORRIS 8529 MORRIS 8529 MORRIS 8521 MORRIS 8530 MORRIS 8531 MORRIS 8533 MORRIS 8534 MORRIS 8535 MORRIS 8536 MORRIS 8537 MORRIS 8538 MORRIS 8539 MORRIS 8530 MORRIS 8531 MORRIS 8532 MORRIS 8533 MORRIS 8534 MORRIS 8535 MORRIS 8536 MORRIS 8537 MORRIS 8538 MORRIS 8540 MORRIS 8571 PARSON 8701 PARSON 8702 PARSON 8703 PARESIN 8704 POSEY 8707 PARSON 8708 <td>RRIS JAMES J RRIS JAMES J RRIS JAMES J RRIS JAMES J RRIS JAMES J RRIS JAMES J & RRIS JAMES J &</td> <td>1/33 63.06 PHILLIPS RUN 2/88 28 PHILLIPS RUN 2/22 82 PHILLIPS RUN 2/22 63.06 PHILLIPS RUN</td> <td>75.39</td> <td>0000022526 CROWLET JOHN J JK</td> <td>1/12 7 WALKER</td>	RRIS JAMES J RRIS JAMES J RRIS JAMES J RRIS JAMES J RRIS JAMES J RRIS JAMES J & RRIS JAMES J &	1/33 63.06 PHILLIPS RUN 2/88 28 PHILLIPS RUN 2/22 82 PHILLIPS RUN 2/22 63.06 PHILLIPS RUN	75.39	0000022526 CROWLET JOHN J JK	1/12 7 WALKER
8528 MORRIS 8529 MORRIS 8530 MORRIS 8531 MORRIS 8533 MORRIS 8534 MORRIS 8535 MORRIS 8536 MORRIS 8537 MORRIS 8538 MORRIS 8539 MORRIS 8539 MORRIS 8531 MORRIS 8532 MORRIS 8533 MORRIS 8534 MORRIS 8535 MORRIS 8540 PARSON 8701 PARSON 8702 PARSON 8703 PARSON 8704 PARSON 8707 PARSON 8708 PARSON 8709 PARSON 8701 PARSON 8702 PARSON 8703 PARSON 8704 PARSON 8707 PARSON 8708 ROSE 8708	RRIS JAMES J RRIS JAMES J RRIS JAMES J RRIS JAMES J & RRIS JAMES J & RIS JAMES J & RIS JAMES J &	2/22 82 PHILLIPS RUN 2/22 63.06 PHILLIPS RUN		0000022529 CROWLEY JOHN J JR	2/3 34 WALKER 1/3 15 WALKER
8531 MORRIS 8533 MORRIS 8534 MORRIS 8535 MORRIS 8536 MORRIS 8537 MORRIS 8538 MORRIS 8539 MORRIS 8539 MORRIS 8539 MORRIS 8539 MORRIS 8539 MORRIS 8540 MORRIS 8570 NELSO 8700 PARSON 8701 PARSON 8702 PARSON 8703 PATE GI 8704 POSEYA 8707 POSTAI 8708 ROSE B 8918 RIDDLE 8925 RIGGS 8943 ROBER 8958 ROBER 8958 ROBER 8958 ROBER 8958 ROBER 8958 ROBER 8960 ROSE B 9902 ROSE B 9903	RRIS JAMES J RRIS JAMES J & RRIS JAMES J & RRIS JAMES J & RRIS JAMES J & RRIS JAMES J & RIS JAMES J &LYNN C GILBERT L K RIS JAMES J &LYNN C GILBERT L K	1/88 28 DIHL LIDE DUN	75.39 75.39	0000022531 CROWLEY JOHN J JR 0000022533 CROWLEY JOHN J JR	1/12 2 WALKER 1/6 H POND RUN
8534 MORRIS 8535 MORRIS 8536 MORRIS 8537 MORRIS 8538 MORRIS 8539 MORRIS 8540 MORRIS 8540 MORRIS 8540 MORRIS 8540 MORRIS 8570 DARSON 8701 PARSON 8703 PATE GI 8714 PERSIN 8767 POSEYA 8773 POSTAL 87874 POSTAL 87875 POSEYA 87876 POSEYA 87877 POSEYA 88784 ROBER 88918 RIDDLE 8925 RIGGS 8894 ROBER 8958 ROBER 8969 ROSE B 89003 ROSE B 8903 ROSE B 8903 ROSE B 8904 ROBINS 8058 ROBER 8940<	RRIS JAMES J & RRIS JAMES J & RRIS JAMES J & RRIS JAMES J & RIS JAMES J &LYNN C GILBERT L K RIS JAMES J &LYNN C GILBERT L K	1/22 82 PHILLIPS RUN	75.39 75.39		2/3 26 W F 1/12 31 W F
8536 MORRIS 8537 MORRIS 8538 MORRIS 8539 MORRIS 8540 MORRIS 8591 NELSON 8591 NEWEL 8669 OHIO V 8701 PARSON 8703 PATE GI 8714 PERSIN 8767 POSEY 8773 POSTAI 8784 POSEY 8787 POSTAI 8787 POSTAI 8787 POSTAI 8787 POSTAI 8787 POSTAI 8787 POSTAI 879 QUEST 8885 ROBER 8928 ROBER 8928 ROBER 8928 ROBER 8928 ROBER 8938 ROBER 8940 ROSE B 9003 ROSE B 9003 ROSE B 9036 RUCKLE 9707	RRIS JAMES J & RRIS JAMES J & RIS JAMES J &LYNN C GILBERT L K RIS JAMES J &LYNN C GILBERT L K	L K 4 & 1966 SQ FT SUR 1/11 63.06 PHILLIPS RUN	169.11 76.47	0000022573 DALTON NELLE	2/3 3 WALKER 1/24 53 BEECH
8538 MORRIS 8539 MORRIS 8539 MORRIS 8540 MORRIS 8591 NELSOI 8591 NEWEL 8690 OHIOW 8700 PARSON 8701 PARSON 8702 PARSON 8703 PARSON 8704 POSTAL 8705 QUEST 8851 RIDDLE 8925 REED K 894 ROBER 895 ROBER 894 ROBER 895 ROBER 894 ROBER	RIS JAMES J &LYNN C GILBERT L K RIS JAMES J &LYNN C GILBERT L K	3/22 63.06 PHILLIPS RUN 2/110 82 AC PHILLIPS RUN	75.39 75.39	0000022574 DALTON NELLE 0000022575 DALTON NELLE	1/12 65 WHITE OAK - ROGERS 1/12 154 BEECH - PRIME
8540 MORRIS 8591 NELSON 8595 NEWEL 8696 OHIO V 8700 PARSON 8701 PARSON 8703 PATE GIN 8704 PERSIN 8707 POSTAI 8708 PATE GIN 8709 QUEST 8855 REED K 8918 RIDDLE 8925 RIGGS 8948 ROBER 8958 ROBER 8960 RUCKLE 939 SIMMO 9399 SIMMO 939 SIM			75.39 258.00	0000022586 DAVIS JAMES	RLTY M BARNES R'LTY KEITH I-575 EAEC
8595 NEWEL 8669 OHIO V 8700 PARSON 8701 POSTAI 8773 POSTAI 8774 POSTAI 8775 POSTAI 8774 POSTAI 8775 POSTAI 8787 POSTAI 8799 QUEST 8858 RIDDLE 8928 ROBER 8958 ROBER 8900 ROSE B 9902 ROSE B 9903 RUCHE 9703 <td< td=""><td>RRIS JAMES& GJLBERT LYNN</td><td>SYCAMORE SUR 38 AC</td><td>75.93 204.66</td><td>0000022752 DOWNS CLYDE & FRANCES J</td><td>1 2/3 W F R'LTY RUSH RUN CHENOWETH</td></td<>	RRIS JAMES& GJLBERT LYNN	SYCAMORE SUR 38 AC	75.93 204.66	0000022752 DOWNS CLYDE & FRANCES J	1 2/3 W F R'LTY RUSH RUN CHENOWETH
8700 BARSON 8701 PARSON 8701 PARSON 8703 PATE GI 8714 PERSIN 8767 POSEYAL 8773 POSTAL 87873 POSTAL 87874 POSTAL 87875 POSTAL 8878 RIDDLE 88918 RIDDLE 8925 RIGGS 8943 ROBER 8958 ROBER 8902 ROSE B 9002 ROSE B 9003 ROSE B 9004 ROSE B 9036 RUCKLE 9399 SIMMO 9410 SLADE 9426 SMITH 9702 STUMP 9703 STUMP 9704 STUMP 9705 STUMP 9705 STUMP 9706 STUMP 9703 STUMP 9704 STUMP 9705	SON KATHRYN M VELL MICHAEL & SUSAN	73 TAV LANDS LAUREL 1 AC & 129 SQ RDS SUR	75.39 80.77	0000022780 DUFFIELD CORA &	1/6 52 SIERS RUN CRIHFIELD 1/8 17-1/2 BEECH
8703 PATE GI 8714 PERSIN 8767 POSEY 8773 POSTAI 8774 POSTAI 8775 POSTAI 8779 QUEST 88799 QUEST 88958 ROBER 8958 ROBER 8960 ROSE B 9002 ROSE B 9003 ROSE B 9004 SIMMO 9399 SIMMO 9410 SLADE 8700 STUMP 9702 STUMP 9703 STUMP 9704 STUMP 9705 STUMP 97073 STUMP	SONS WANDA	1/4 49-1/2 SYCAMORE #2721 PZ MCINTYRE-RAFFERTY W-100	75.39 75.39	0000022805 EAKLE B C II	1/8 52 SEARS RUN R'LTY EAKLE 1-S-132
8767 POSEY 8773 POSTAI 8774 POSTAI 8855 REDK 8985 ROBER 8984 ROBINS 8902 ROSE B 9003 ROSE B 9004 ROSE B 9005 RUCKLE 9398 SIMMO 9426 SMITH 9702 STUMP 9703 STUMP 9704 STUMP 9705 STUMP 9706 STUMP 9707 STUMP 9708 STUMP 9709 STUMP 9703 STUMP 9704 STUMP 9705 STUMP 9706 STUMP 9707 STUM	E GLADYS	1/45 146 L K ROYALTY T ROBERTS W-57	75.39 75.39	0000022842 EDCO MINERALS LLC	1/12 1-1/2 WALKER 1/112 59 THREE LICK
8774 POSTAI 8799 QUEST 8855 RED K 88918 RIDDLE 8928 RIGGS 8943 ROBER 8958 ROBER 8958 ROBER 8958 ROBER 8903 ROSE B 9003 ROSE B 9003 ROSE B 9003 ROSE B 9003 ROSE B 9004 ROSE B 9005 RUCKLE 9399 SIMMO 9410 SLADE 9703 STUMP 9704 STUMP 9705 STUMP 9706 STUMP 9707 STUMP 9708 STUMP 9709 STUMP 9716 STUMP 9703 STUMP 9704 STUMP 9705 STUMP 9706 STUMP 9707 STUMP 9708 SWIGEI<		RT 16 LOT SUR .17 AC ROYALTY FRED STUMP #1 W-370	687.26 198.20 75.39		3/32 160 WOLF RUN JAMES DRILL 1/16 70 STINSON 1/8 97 BLOWN TIMBER
8855 REED K 8918 RIDDLE 8925 RIGGS 8943 ROBER 8954 ROBER 8958 ROBER 8958 ROBER 8984 ROBINS 9902 ROSE B 9003 ROSE B 9004 ROSE B 9005 ROSE B 9006 ROSE B 9007 ROSE B 9008 RUCKLE 9398 SIMMO 9410 SLADE 9426 SMITH 9702 STUMP 9703 STUMP 9704 STUMP 9705 STUMP 9716 STUMP 9723 STUMP 9733 STUMP 9743 STUMP 9773 STUMP 9723 SWIGEI 9824 SWIGEI 9825 SWIGEI 9826 SWIGEI 9825 SWI	TALWAIT JAMES M	ROYALTY MUSE W-1330 R'LTY MCDONALD 344	75.39 75.39	0000023281 GREATHOUSE CAMA & BRENDA 0000023306 GROGG TED	
8925 RIGGS 8943 ROBER 8958 ROBER 8958 ROBER 8958 ROBER 8958 ROBER 8958 ROBER 8960 ROSE B 9003 ROSE B 9003 ROSE B 9003 ROSE B 9004 SIMMO 9399 SIMMO 9410 SLADE 9426 SMITH 9702 STUMP 9703 STUMP 9704 STUMP 9705 STUMP 9773 STUMP 9782 SWIGEI 9825 SWIGEI 9826 SWIGEI 9973 YEAGE 94023 WEAVE 0233 WEAVE <td>D KEVIN W</td> <td>LAUREL 3.25 AC SUR ROYALTY HALL (GREER) W-120</td> <td>81.31 77.19</td> <td>0000023405 HALL O L HRS</td> <td>1/3 125 W F 1/8 32 CADLE RUN</td>	D KEVIN W	LAUREL 3.25 AC SUR ROYALTY HALL (GREER) W-120	81.31 77.19	0000023405 HALL O L HRS	1/3 125 W F 1/8 32 CADLE RUN
8958 ROBER 8984 ROBINS 9002 ROSE B 9003 ROSE B 9036 RUCKLE 9398 SIMMO 9410 STUMP 9703 STUMP 9704 STUMP 9705 STUMP 9706 STUMP 9716 STUMP 9728 SWIGEI 9824 SWIGEI 9825 SWIGEI 9826 SWIGEI 9827 SWIGEI 9828 SWIGEI 9829 WAUGH 0102 WAUGH 0123 WEAVE 0233 WEAVE 0233 WEAVE 0323 WEAVE 0523 YOAK F 10524 YOAK F 10525 <t< td=""><td>GS JENNINGS S BERTS EFFIE HRS</td><td>R'LTY PRUNTY S-476-1 1/10 2 LAUREL</td><td>75.39 75.39</td><td>0000023407 HALL O L HRS</td><td>1/3 41 MEADOW RUN 1/12 15 POND RUN</td></t<>	GS JENNINGS S BERTS EFFIE HRS	R'LTY PRUNTY S-476-1 1/10 2 LAUREL	75.39 75.39	0000023407 HALL O L HRS	1/3 41 MEADOW RUN 1/12 15 POND RUN
9002 ROSE B 9003 ROSE B 9004 ROSE B 9005 SIMMO 9410 SLADE 9426 SHITH 9702 STUMP 9703 STUMP 9705 STUMP 9705 STUMP 9706 STUMP 9707 STUMP 9708 STUMP 9708 STUMP 9708 STUMP 9709 STUMP 9708 STUMP 9709 STUMP 9708 STUMP 9708 STUMP 9709 STUMP 9708 STUMP 9709 STUMP 9708 STUMP 9708 STUMP 9708 STUMP 9708 STUMP 9708 STUMP 9709 STUMP 9708 STU	BERTS LEONARD B AGENT	ROYALTY VASHTI ROBERTS 1/9 58 BIG RUN	75.39 75.39	0000023409 HALL O L HRS	1/6 44-3/4 POND RUN - ROGERS 1/33 11 POND RUN
9036 RUCKLE 9398 SIMMO 9399 SIMMO 9410 SLADE 9426 SMITH 9702 STUMP 9703 STUMP 9703 STUMP 9704 STUMP 9705 STUMP 9705 STUMP 9706 STUMP 9707 STUMP 9708 STUMP 9708 STUMP 9708 STUMP 9709 STUMP 9709 STUMP 9708 STUMP 9708 STUMP 9708 STUMP 9709 STUMP 9708 STUMP	E BILLIE	STEER CREEK 4 AC FEE 1/6 INT 2/27 30 BEAR FORK OGM	75.39 75.39	0000023411 HALL-O'L HRS	1/3 10 STINSON R'LTY R L MAY #2602 PRIME
9399 SIMMO 9410 SLADE 9426 SMITH 9702 STUMP 9703 STUMP 9704 STUMP 9705 STUMP 9705 STUMP 9706 STUMP 9706 STUMP 9716 STUMP 9718 STUMP 9718 STUMP 9718 STUMP 9728 SWIGEI 9825 SWIGEI 9826 SWIGEI 9826 SWIGEI 9826 SWIGEI 0102 VAUGH 0134 WADE 0 0230 WEAVE 0233 WEAVE 0233 YOAK I 0523 YOAK I 0524 SADER 1027 ANDER 1028 ANDER 1029 ANDER 1030 ANDER 1040 BLACK 1461 BLACK 1462 BLACK 1463 BLACK 1464 BLACK 1464 BLACK 1465 BLACK 1466 BLACK 1471 BLACK 1472 BLACK 1473 BLACK 1473 BLACK 1474 BLACK 1474 BLACK 1475 BLACK 1478 BLACK 1478 BLACK 1478 BLACK 1479 BLACK 1479 BLACK 1471 BLACK 1471 BLACK 1472 BLACK 1473 BLACK 1473 BLACK 1474 BLACK 1475 BLACK 1476 BLACK 1477 BLACK 1478 BLACK 1478 BLACK 1479 BLACK 1479 BLACK 1471 BLACK 1471 BLACK 1472 BLACK 1473 BLACK 1473 BLACK 1474 BLACK 1475 BLACK 1476 BLACK 1477 BLACK 1478 BLACK 1479 BLACK 1470 BLACK 1471 BLACK 1471 BLACK 1472 BLACK 1473 BLACK 1473 BLACK 1479 BLACK 1479 BLACK 1470 BLACK 1471 BLACK 1471 BLACK 1472 BLACK 1473 BLACK 1473 BLACK 1475 BLACK 1479 BLACK 1470 BLACK 1471 BLACK 1471 BLACK 1471 BLACK 1472 BLACK 1473 BLACK 1475 BLACK 1470 BLACK 1471 BLACK 1471 BLACK 1471 BLACK 1472 BLACK 1473 BLACK 1474 BLACK 1475 BLACK 1476 BLACK 1477 BLACK 1478 BLACK 1479 BLACK 1470 BLACK 1471 BLACK 1471 BLACK 1472 BLACK 1473 BLACK 1474 BLACK 1475 BLACK 1476 BLACK 1476 BLACK 1477 BLACK 1478 BLACK 1479 BLACK 1470 BLACK 1470 BLACK 1471 BLACK 1471 BLACK 1471 BLACK 1472 BLACK 1473 BLACK 1474 BLACK 1475 BLACK 1476 BLACK 1477 BLACK 1470 BLAC		R'LTY KIMBLE #1 MCINTOSH ROYALTY	75.39 75.39	0000023413 HALL O L HRS 0000023414 HALL O L HRS	R'LTY OTTIS KING 2-3 R'LTY KING #4 (2409)
9426 SMITH 9702 STUMP 9703 STUMP 9704 STUMP 9705 STUMP 9705 STUMP 9706 STUMP 9707 STUMP 9707 STUMP 9708 STUMP	MONS DORIS S	ROYALTY SYLVESTER STUMP 1-97 PRIM #1166 HALL W-4220	75.39 75.39	0000023481 HARDWAY CHANCE 0000023482 HARDWAY CHANCE & KATELYN	.51 AC SUR LEFTHAND LEFTHAND 68.37 AC SUR
9703 STUMP 9704 STUMP 9705 STUMP 9705 STUMP 9706 STUMP 9706 STUMP 9707 STUMP 9708 STUMP 9708 STUMP 9708 STUMP 9708 STUMP 9708 STUMP 9709 STUMP 9708 STUMP	TH JOYCE A MP ARGLE	.011 AC SUR LAUREL OIL 1/28 59	80.77 75.39	0000023507 HARSHMAN V B HRS	3/4 5 & 90 PLS MEADOW RUN RLTY D NICHOLAS LSE & #4
9768 STUMP 9773 STUMP 9773 STUMP 9824 SWIGEI 9825 SWIGEI 9826 SWIGEI 9826 SWIGEI 9826 SWIGEI 9827 VAUGH 00102 VAUGH 00134 WADE C 00230 WEAVE 00397 WOOD 0439 YEAGE 00522 YOAK I 00524 Y 0	MP BERNARD G	1/15 5 RUSH RUN 1/15 78 RUSH RUN	75.39 75.39	0000023798 HILL DARIOUS W	RLTY CARRIE CONLEY LSE 1/2 47 & 64 SQ PLS W F
9768 STUMP 9773 STUMP 9773 STUMP 9824 SWIGEI 9825 SWIGEI 9826 SWIGEI 9826 SWIGEI 9826 SWIGEI 9827 VAUGH 00102 VAUGH 00134 WADE C 00230 WEAVE 00397 WOOD 0439 YEAGE 00522 YOAK I 00524 Y 0	MP BERNARD G MP DARRYEN ETALS	1/15 24 RUSH RUN 129 AC FEE STEER CREEK	75,39 219.38	0000023801 HILL FRANK ETALS 0000023804 HILL FRANK ETALS	8/252 23 SIERS RUN ROYALTY O& 5/36 50 FROZEN CRESTON OIL OGM
9826 SWIGEI 0102 VAUGH 01034 WADE 0 0230 WEAVE 0233 WEAVE 0233 WEAVE 0233 YOAK I 0524 BLACK 0524 BLACK 0525 BLACK 0526	MP PAUL	BIG RUN SUR 1/4 AC 208X175X104 1/10 205 RACCOON S STUMP	132.48 75.39	0000023807 HILL FRANK ETALS	16/720 36 RUSH RUN OGM 60/72 2 SEARS RUN OGM
9826 SWIGEI 0102 VAUGH 01034 WADE 0 0230 WEAVE 0233 WEAVE 0233 WEAVE 0233 YOAK I 0524 BLACK 0524 BLACK 0525 BLACK 0526	GER ANNE GER ANNE	1/160 11 SYCAMORE ANGER W-590 1/160 4 SYCAMORE OGM	75.39 75.39	0000023808 HILL FRANK ETALS 0000023809 HILL FRANK ETALS	7/12 OF 1/54 104 BEAR RUN - AD 124/144 33 BEAR RUN (NESTER) O
0230 WEAVE 0233 WEAVE 0233 WEAVE 0397 WOOD 0439 YEAGE 0522 YOAK F 0523 YOAK F 0523 YOAK F 0524 YOAK F 0525 YOAK F 0526 ANDER 10027 ANDER 10030 ANDER 10030 BAILEY 1115 BAILEY 1115 BAILEY 11417 BENNE 11461 BLACK 11462 BLACK 11463 BLACK 11471 BLACK 11471 BLACK 11471 BLACK 11472 BLACK 11473 BLACK 11473 BLACK 11474 BLACK 11475 BLACK 11475 BLACK 11476 BLACK 11471 BLACK 11471 BLACK 11471 BLACK 11471 BLACK 11472 BLACK 11473 BLACK 11475 BLACK 11471 BLACK 11472 BLACK 11473 BLACK 11475 BLACK 11480 BLACK 11481 BLACK 11491 BLACK	GHAN ALAN S & DOTTIE E		75.39 80.77	0000023810 HILL FRANK ET ALS 0000023811 HILL FRANK ET ALS	122/144 20 BEAR RUN CRIHFIELD 16/720 RUSH RUN #36721 CNG OGM
0397 WOOD. 0439 YEAGE 0522 YOAK I 0523 YOAK I 0524 YOAK I 0524 YOAK I 1027 ANDER 1027 ANDER 1028 ANDER 1029 ANDER 1030 ANDER 1030 ANDER 1030 BAILEY 1115 BAILEY 1115 BAILEY 1146 BLACK 1461 BLACK 1462 BLACK 1463 BLACK 1464 BLACK 1465 BLACK 1467 BLACK 1471 BLACK 1472 BLACK 1473 BLACK 1473 BLACK 1475 BLACK 1478 BLACK 1489 BLACK 1490 BLACK 1491	AVER DONALD F &	1/45 146 LK BURROWS 1A W-90 1/10 MT ZION	75.39 75.39	0000023813 JIILL FRANK ETALS	124/144 12 RUSII RUN ÖGM 26/720 48 RUSII RUN CRIHFIELD O
10522 YOAK 10523 YOAK 10524 ANDER 10524 ANDER 10524 ANDER 10524 ANDER 10524 BALCK 1461 BLACK 1462 BLACK 1463 BLACK 1464 BLACK 1473 BLACK 1475 BLACK 1475 BLACK 1475 BLACK 1475 BLACK 1475 BLACK 1487 BLACK 1488 BLACK 1489 BLACK 1490 BLACK 1490 BLACK 1491 BLACK 1491 BLACK 1492 BLACK 1493 BLACK 1493 BLACK 1494 BLACK 1495 BLACK 1496 BLACK 1497 BLACK 1497 BLACK 1498 BLACK 1499 BLACK 1499 BLACK 1490 BLACK	OD JUSTIN K		75.39 142.17	0000023814 HILL FRANK ETALS 0000023815 HILL FRANK ETALS	17/24 OF 5/18 I W F OGM 85/432 3 W F - MIDGET OIL CO O
1024 YOAK 1027 ANDER 1028 ANDER 1029 ANDER 1030 ANDER 1030 ANDER 1030 ANDER 1041 BALK 1462 BLACK 1463 BLACK 1464 BLACK 1473 BLACK 1474 BLACK 1475 BLACK 1475 BLACK 1478 BLACK 1478 BLACK 1478 BLACK 1489 BLACK 1490 BLACK 1491		7/48 112 BENNETT MILL	246.13 98.72		85/43237 W F MIDGET OIL W-1120 18/72 I W F OGM
1027 ANDER	AK RONDA	57 L K ROYALTY SCB RICE #6 W-100	89.76 75.39	0000023823 HILL FRANK ETALS	19/24 OF 1/27 65 BEECH OGM 17/24 OF 5/126 33 SIERS RUN –
1029 ANDER 1030 ANDER 1030 ANDER 1093 BAILEY 1115 BAILEY 1115 BAILEY 11461 BLACK 1462 BLACK 1463 BLACK 1471 BLACK 1472 BLACK 1473 BLACK 1473 BLACK 1475 BLACK 1475 BLACK 1475 BLACK 1487 BLACK 1488 BLACK 1489 BLACK 1490 BLACK 1491 BLACK 1491 BLACK 1491 BLACK 1492 BLACK 1493 BLACK 1494 BLACK 1495 BLACK 1496 BLACK 1497 BLACK 1498 BLACK 1499 BLACK 1491 BLACK 1491 BLACK 1491 BLACK 1492 BLACK 1493 BLACK 1494 BLACK 1495 BLACK 1496 BLACK 1497 BLACK 1497 BLACK 1498 BLACK 1499 BLACK	DERSON IRENE KNOTTS		75.93	0000023897 INGRAM DEBORAH HAROLD	R'LTY #36721 JAMES DRILLING 1/4 28-1/2 W F - PRIME-EG
1093 BAILEY 1115 BAILEY 1216 BLACK 1461 BLACK 1463 BLACK 1464 BLACK 1471 BLACK 1472 BLACK 1473 BLACK 1475 BLACK 1475 BLACK 1475 BLACK 1476 BLACK 1478 BLACK 1487 BLACK 1489 BLACK 1490 BLACK 1490 BLACK 1490 BLACK 1491 BLACK 1491 BLACK 1492 BLACK 1493 BLACK 1493 BLACK 1494 BLACK 1495 BLACK 1496 BLACK 1497 BLACK 1498 BLACK 1499 BLACK 1499 BLACK 1490 BLACK 1	DERSON IRENE KNOTTS DERSON IRENE KNOTTS DERSON IRENE KNOTTS	1/10 9 WALNUT 1/10 2 WALNUT 1/10 77 WALNUT #35048	75.39 75.39 75.39	0000024018 JARVIS CHARLENE A	1/2 59 WHITE OAK E CONLEY 1/9-82/160 BEECH W F 47 & 64 SO PLS SUR
1417 BENNE 1461 BLACK 1462 BLACK 1463 BLACK 1470 BLACK 1471 BLACK 1473 BLACK 1475 BLACK 1475 BLACK 1476 BLACK 1478 BLACK 1478 BLACK 1489 BLACK 1490 BLACK 1490 BLACK 1490 BLACK 1491 BLACK 1491 BLACK 1492 BLACK 1493 BLACK 1493 BLACK 1494 BLACK 1495 BLACK 1496 BLACK 1497 BLACK 1497 BLACK 1498 BLACK 1499 BLACK 1490 BLACK 1497 BLACK 1490 BLACK 149	DERSON IRENE KNOTTS LEY WANDA MARIE LEY FRED & JANET	1/10 77 WALNUT #35048 1/2 17 MEADOW RUN R'LTY REANNON 851-852-853	75.39 75,39 75.39	0000024202 JOHNSON PHYLLIS JONES	W F 47 & 64 SQ PLS SUR 1/2 9 RUSH RUN JONES LEASE BLTY CARRIE CONFEY LSE
1462 BLACK 1463 BLACK 1464 BLACK 1474 BLACK 1475 BLACK 1475 BLACK 1478 BLACK 1478 BLACK 1487 BLACK 1489 BLACK 1490 BLACK 1491		R'LTY BRANNON 851-852-853 1/2 61-1/4 WALNUT BIRCH GAS 1/2 21 W F	72.64 75.39	0000024248 KEELY KEVIN M	RLTY CARRIE CONLEY LSE R'LTY KEELY #987-988 R'LTY KEELY #987-988
1464 BLACK 1470 BLACK 1471 BLACK 1471 BLACK 1473 BLACK 1473 BLACK 1474 BLACK 1488 BLACK 1489 BLACK 1490 BLACK 1491	CK GOLD GROUP LTD	1/2 31 W F 1/2 7 W F	75.39 75.93 75.39	0000024256 KEEN TRECEA & MICHAEL 0000024374 KLAPKA JOHN T JOSHUA M	BEECH 46AC SUR
1470 BLACK 1471 BLACK 1472 BLACK 1473 BLACK 1475 BLACK 1487 BLACK 1488 BLACK 1489 BLACK 1490 BLACK 1490 BLACK 1491 BLACK 1491 BLACK 1492 BLACK 1493 BLACK 1494 BLACK 1495 BLACK 1496 BLACK 1497 BLACK 1512 BLOSSI 1512 BLOSSI 1512 BLOSSI 1512 BLOSSI 1512 BLACK 1499 BLACK 1499 BUACK 1499 CARTE 1490 CARTE	CK GOLD GROUP LTD	1/4 30 W F	75.39 75.39 75.39	0000024377 KNICELY WILLIAM BJR	2.2 ACRES (SUR)
1472 BLACK 1473 BLACK 1475 BLACK 1478 BLACK 1488 BLACK 1489 BLACK 1490 BLACK 1491 BLACK 1491 BLACK 1491 BLACK 1491 BLACK 1492 BLACK 1493 BLACK 1494 BLACK 1495 BLACK 1497 BLACK 1497 BLACK 1497 BLACK 1511 BLOSSI 1521 BOATR 1539 BOGGS 1563 BRALE 1769 BUTLEI 1790 BUTLEI 1824 BUTLEI 1839 BYRUM 1841 CAMPB 1842 BUTLEI 1840 BYRUM 1841 CAMPB 1841 CAMPB 1841 CAMPB 1841 CAMPB 1841 CAMPB 1891 CANTE 1991 CARTE 1995 CARTE 1995 CARTE 1996 CARTE 1996 CARTE 1997 CARTE 1998 CARTE 1996 CARTE 1996 CARTE 1996 CARTE 1997 CARTE 1996 CARTE 1997 CARTE 1998 CHENO 20097 CHENO 2009		1/8 46 HICKS RUN MACE W-NONE 1/10 10 W F OGM 8/60 45 WF OGM	75.39 75.39 75.39		1.47 AC SUR WF 1/40 44.75 W E 1/12 9 MEADOW RUN
1475 BLACK 1487 BLACK 1488 BLACK 1488 BLACK 1490 BLACK 1490 BLACK 1491 BLACK 1491 BLACK 1491 BLACK 1492 BLACK 1493 BLACK 1494 BLACK 1511 BLOSSI 1512 BLOSSI 1512 BLOSSI 1512 BLOSSI 1521 BOATRI 1539 BOGGS 1632 BRALE 1633 BRALE 1633 BRALE 1633 BRALE 1633 BRALE 1634 BUTLEI 1824	CK GOLD GROUP LTD CK GOLD GROUP LTD CK GOLD GROUP LTD	8/60 10 WF OGM 8/60 20 WF OGM	75.39 75.39 75.39	0000024533 LAKINS DONNAJUNE	1712 9 MEADOW RON R'LTY COEN 1-S-159 A & W 8/9 INT 68 AC O&G
1487 BLACK 1488 BLACK 1489 BLACK 1490 BLACK 1491 BLACK 1493 BLACK 1494 BLACK 1495 BLACK 1511 BLOSSI 1512 BLOSSI 1512 BLOSSI 1521 BOATRI 1539 BOGGS 1633 BRALE 1633 BRALE 1633 BRALE 1633 BRALE 1639 BUTLEI 1824 BUTLEI 1839 BYRUM 1841 CABER 1841 CABER 1841 CAMPB 1915 CANFIE 1991 CARTE 1991 CARTE 1991 CARTE 1995 CARTE 1996 CARTE 1996 CARTE 1997 CARTE 1998 CARTE 1999 CART	CK GOLD GROUP LTD CK GOLD GROUP LTD	5/96 31 BUSH FORD 1/2 6 W F	75.39 75.39 75.39	0000024540	8/9 OF 1/16 41 MEADOW RUN 8/9 OF 1/4 25 W F
1489 BLACK 1490 BLACK 1491 BLACK 1493 BLACK 1494 BLACK 1497 BLACK 1497 BLACK 1511 BLOSSI 1512 BLOSSI 1512 BLOSSI 1515 BOATRI 1515 BOATRI 1516 BOATRI 1516 BOATRI 1516 BOATRI 1517 BO	CK GOLD GROUP LTD	1/8 25 SWIMMINGHOLE 1/9 25 BEE RUN PRIME-EG	75.39 75.39		8/9 OF 1/4 25 W F 8/9 OF 1/4 7 W F 8/9 OF 1/6 25 W F
1491 BLACK 1493 BLACK 1494 BLACK 1497 BLACK 1497 BLACK 1497 BLACK 1511 BLOSSI 1512 BOATRI 1521 BOATRI 1539 BOGGS 1632 BRALE 1769 BURNS 1789 BUTLEI 1790 BUTLEI 1824 BUTLEI 1839 BYRUM 1841 CABE R 1841 CAMPB 1915 CANFIE 1991 CARTE 1991 CARTE 1991 CARTE 1991 CARTE 1992 CARTE 1994 CARTE 1995 CARTE 1994 CARTE 1995 CARTE 1996 CARTE 1996 CARTE 1997 CARTE 1998 CARTE 1999 CARTE 1999 CARTE 1999 CARTE 1990 CARTE 1991 CARTE 1991 CARTE 1992 CARTE 1994 CARTE 1995 CARTE 1996 CARTE 1996 CARTE 1997 CARTE 1997 CARTE 1998 CARTE 1999 CAR	CK GOLD GROUP LTD	1/8 46 HICKS RUN 1/24 OG 88 BEECH PRIME-EG	75.39 75.39	0000024544 LAMB NANNIE 0000024545 LAMB NANNIE	8/9 23 WALKER 8/9 OF 1/4 7 WALKER
1496 BLACK 1497 BLACK 1498 BLACK 1499 BLACK 1511 BLOSSI 1521 BOATRI 1539 BOGGS 1632 BRALE 1769 BURNS 1789 BUTLEI 1790 BUTLEI 1790 BUTLEI 1824 BUTLEI 1839 BYRUM 1841 CABER 1881 CANTE 1991 CARTE 1991 CARTE 1991 CARTE 1994 CARTE 1995 CARTE 1995 CARTE 1996 CARTE 1996 CARTE 1997 CARTE 1998 CARTE 1999 CARTE 1999 CARTE 1999 CARTE 1999 CARTE 1999 CARTE 1990 CARTE 1990 CARTE 1991 CARTE 1991 CARTE 1991 CARTE 1992 CARTE 1994 CARTE 1995 CARTE 1996 CARTE 1996 CARTE 1996 CARTE 1996 CARTE 1997 CARTE 1998 CARTE 1999 CARTE	CK GOLD GROUP LTD CK GOLD GROUP LTD	1/24 OG 88 BEECH PRIME-EG	75.39 75.39	UDDUUD 4346 I AMB NANNII	8/9 OF 1/4 31 WALKER
1499 BLACK 1511 BLOSSE 1521 BOATR 1521 BOATR 1521 BOATR 1539 BOGGS 1563 BRALE 1769 BUTLEI 1789 BUTLEI 1789 BUTLEI 1824 B	CK GOLD GROUP LTD CK GOLD GROUP LTD	1/10 65 W F CNG #9990 1/20 62 W F	75.39 75.39	0000024549 LAMB NANNIE	R'LTY CNG LEASE #35083 R'LTY METZ 1
1521 BOATRI 1539 BOGGS 1563 BOGGS 1663 BRALE 1663 BRALE 16769 BURNS 1840 BUTLEI 1849 BUTLEI 1840 BYRUM 1841 CABE R 1881 CANTE 1914 CAMPB 1915 CANFIE 1993 CARTE 1994 CARTE 1995 CARTE 1996 CARTE 1997 CARTE 1998 CARTE 1999	CK GOLD GROUP LTD		75.39 75.39	0000024636 LESLIE FLORENCE 0000024730 LYONS MILDRED M	R'LTY METZ I ROYALTY (MEADOWS) 1/24 97 BEECH
1824 BUTLEI 1839 BYRUM 1840 BYRUM 1841 CABE R 1881 CAIN T 1914 CAMPB 1915 CANFIE 1990 CARTE 1991 CARTE 1993 CARTE 1994 CARTE 1995 CARTE 1996 CARTE 1996 CARTE 1996 CARTE 1996 CARTE 1997 CARTE 1998 CHENO 2033 CHENO 2034 CHENO 2098 CHENO 2090 CHENO 2092 CHENO 2093 CHENO 2093 CHENO 2094 CHENO 2095 CHENO 2096 CHENO 2097 CHENO	SSER KATE ATRIGHT JASON C &	R'ITY SMITH#H5 .90 AC SUR WF	75.39 281.69	0000024731 LYONS MILDRED M 0000024732 LYONS MILDRED M 0000024754 MANN RICHARD L TRUST	1/24 61 BEECH 1/12 50 BEECH
1824 BUTLEI 1839 BYRUM 1840 BYRUM 1841 CABE R 1881 CAIN T 1914 CAMPB 1915 CANFIE 1990 CARTE 1991 CARTE 1993 CARTE 1994 CARTE 1995 CARTE 1996 CARTE 1996 CARTE 1996 CARTE 1996 CARTE 1997 CARTE 1998 CHENO 2033 CHENO 2034 CHENO 2098 CHENO 2090 CHENO 2092 CHENO 2093 CHENO 2093 CHENO 2094 CHENO 2095 CHENO 2096 CHENO 2097 CHENO	GGS HARRIET A GGS MARTHA A	.90 AC SUR WF 5/96 31 BEECH 20/96 31 BEECH	75.39 75.39	0000024794 MARTOVITZ PAMELA J	R'LTY MICHAEL COEN #1
1824 BUTLEI 1839 BYRUM 1840 BYRUM 1841 CABE R 1881 CAIN T 1914 CAMPB 1915 CANFIE 1990 CARTE 1991 CARTE 1993 CARTE 1994 CARTE 1995 CARTE 1996 CARTE 1996 CARTE 1996 CARTE 1996 CARTE 1997 CARTE 1998 CHENO 2033 CHENO 2034 CHENO 2098 CHENO 2090 CHENO 2092 CHENO 2093 CHENO 2093 CHENO 2094 CHENO 2095 CHENO 2096 CHENO 2097 CHENO	LEY N EUGENE LEY N EUGENE	R'LTY MICHAEL COEN #1 R'LTY R COEN #2 PRIME	75,39 75.39	0000024858 MCCOY TRESSIE-GILFORD LEE- 0000024860 MCCRACKEN BENJAMIN & JENNIFER	BIG RUN SUR 2 AC SUR STINSON 30 AC SUR
1824 BUTLEI 1839 BYRUM 1840 BYRUM 1841 CABE R 1881 CAIN T 1914 CAMPB 1915 CANFIE 1990 CARTE 1991 CARTE 1993 CARTE 1994 CARTE 1995 CARTE 1996 CARTE 1996 CARTE 1996 CARTE 1996 CARTE 1997 CARTE 1998 CHENO 2033 CHENO 2034 CHENO 2098 CHENO 2090 CHENO 2092 CHENO 2093 CHENO 2093 CHENO 2094 CHENO 2095 CHENO 2096 CHENO 2097 CHENO	NSIDE RESSIE LER GENEVIEVE O	R'LTY UPL VA STARCHER 1/10 61 ISAACS RUN	75.39 75.39	0000024861 MCCRACKEN JENNIFER LYNN 0000024881 MCCUMBERS MICHAEL T & LISA A 0000024882 MCCUMBERS OKEY D ET ALS	STINSON SUR 36 AC BIG BEAR SUR 94 AC
1840 BYRUM 1841 CABE R 1914 CAMPB 1915 CANFIE 1990 CARTE 1991 CARTE 1993 CARTE 1994 CARTE 1995 CARTE 1995 CARTE 1996 CARTE 1996 CARTE 1996 CARTE 1996 CARTE 1997 CHENO 2032 CHENO 2033 CHENO 2034 CHENO 2098 CHENO 2090 CHENO 2091 CHENO 2092 CHENO 2093 CHENO 2094 CHENO 2095 CHENO 2096 CHENO 2096 CHENO 2097 CHENO 2097 CHENO	LER RUSSELL D	ISAACS RUN 1138AC SUR	75.39 224.05	0000024884 MCCUMBERS ROBIN	31 AC SUR
1991 CARTE 1993 CARTE 1993 CARTE 1994 CARTE 1995 CARTE 1995 CARTE 1996 CARTE 1996 CARTE 1996 CARTE 1997 CHENO 12033 CHENO 12034 CHENO 12088 CHENO 12089 CHENO 12090 CHENO 12091 CHENO 12091 CHENO 12092 CHENO 12093 CHENO 12094 CHENO 12095 CHENO 12096 CHENO 12097 CHENO 12097 CHENO	LIMA MALIDINANNIC NAMBELLALA	L 1/6 117 MUDFORK WEST L 1/2 25 MUDFORK POVALTY KEITH L 575	75.20	0000024885 MCCUMBERS ROBIN JUNE 0000024973 METHENEY MARCELLA 0000024974 METHENEY MARCELLA	W F 14.75 A SUR
1991 CARTE 1993 CARTE 1993 CARTE 1994 CARTE 1995 CARTE 1995 CARTE 1996 CARTE 1996 CARTE 1996 CARTE 1997 CHENO 12033 CHENO 12034 CHENO 12088 CHENO 12089 CHENO 12090 CHENO 12091 CHENO 12091 CHENO 12092 CHENO 12093 CHENO 12094 CHENO 12095 CHENO 12096 CHENO 12097 CHENO 12097 CHENO	N THOMAS APRELL OLIVE	ROYALTY KEITH I-575 PT W F 266X112X276X55 RLTY D NICHOLAS LSE & #4 R'LTY W K DUFFIELD #1 OMEGA	75.39 246.66 77.01	0000024974 METHENEY MARCELLA 0000024995 METZ DAVID 0000024996 METZ DAVID 0000025107 MOORE CAROLANN HAYS	W F 14.75 A SUR W F 3 A FEE 1/6 50 WOLF RUN - SAMPSON 1/6 4 & 36 PLS WOLF RUN FEE
1991 CARTE 1993 CARTE 1994 CARTE 1995 CARTE 1995 CARTE 1996 CARTE 2014 CARVE 12032 CHENO 2033 CHENO 2034 CHENO 2098 CHENO 2099 CHENO 2099 CHENO 2099 CHENO 2099 CHENO 2099 CHENO 2099 CHENO 2091 CHENO 2095 CHENO 2096 CHENO 2097 CHENO	APBELL OLIVE RIELD MAGGIE RIE JERRY C & THELMA A	R'LTY W K DUFFIELD #1 OMEGA	77.01 75.39 240.75	0000025107 MOORE CAROLANN HAYS	RUSH RUN 10 AC FEE 1/12 10 WHITE OAK
2014 CARVE 2032 CHENO 2033 CHENO 2034 CHENO 2088 CHENO 2089 CHENO 2090 CHENO 2091 CHENO 2093 CHENO 2094 CHENO 2095 CHENO 2096 CHENO 2097 CHENO	TE THELMA	WALKER 10 AC SUR 6.76 AC SUR W.F.	264.98 504.68	0000025108 MOORE CAROLANN HAYS	1/40 INT 69 1/3 OGM
2014 CARVE 2032 CHENO 2033 CHENO 2034 CHENO 2088 CHENO 2089 CHENO 2090 CHENO 2091 CHENO 2093 CHENO 2094 CHENO 2095 CHENO 2096 CHENO 2097 CHENO	TE THELMA	WALKER 10 AC SUR 6.76 AC SUR W F W F SUR 5 AC DEED 1/2 52 W F - LEASE #22585 1/2 33 BEE RUN	88.86 76.30	0000025142 MORGAN CORA 0000025158 MORRIS JAMES 0000025179 MORRIS TONEY 0000025180 MORRIS TONEY 0000025186 MOSS MILDRED	R'LTY GB HOWELL 8575 R'LTY MILLER & MILLER R'LTY CNG LEASE #12825
2033 CHENO 2034 CHENO 2088 CHENO 2089 CHENO 2090 CHENO 2092 CHENO 2093 CHENO 2094 CHENO 2095 CHENO 2096 CHENO 2097 CHENO	TE THELMA EVER LINDA LEF	1/2 52 W F - LEASE #22585 1/2 33 BEE RUN	76.47 75.39	0000025186 MOSS MILDRED 0000025188 MOUNTAIN STATE WELL TENDING	ROYALTY SCHOOLCRAFT LEASE
2034 CHENO 2088 CHENO 2089 CHENO 2090 CHENO 2092 CHENO 2093 CHENO 2094 CHENO 2095 CHENO 2096 CHENO 2097 CHENO	NOWETH CHARLES NOWETH CHARLES	R'LTY D NICHOLAS LEASE R'LTY D NICHOLAS #4	75.39 75.39	0000025210 MURPHY VIOLET	1/12 15 WALKER
2089 CHENO 2090 CHENO 2092 CHENO 2093 CHENO 2094 CHENO 2095 CHENO 2096 CHENO 2097 CHENO	NOWETH CHARLES F &	R'LTY (UPL) AE HAVERTY 1/10 5 BIG RUN	75.39 75.39	0000025212 MURPHY VIOLET	1/12 24 W F 1/12 4 WALKER
2092 CHENO 2093 CHENO 2094 CHENO 2095 CHENO 2096 CHENO 2097 CHENO	NOWETH FRANCIS	1/10 9 BRUSHY	75.39 75.39	0000025215 NAKONECHNY MIKE & NANCY 0000025265 NICHOLAS MELISSA	RUSH RUN 47 AC & 14 PLS SUR BIG BEAR SUR 88 AC
2097 CHENO	NOWETH FRANCIS NOWETH FRANCIS	1/4 41 U NICUT 1/20 19 1. NICUT 1/10 21 BIG RUN 1/2 6 BIG RUN 1/2 4 40-3/4 NICUT	75.39 75.39	0000025288 NICHOLS LOREN M	1/24 OF 1/21 33 SIERS RUN - RO
2097 CHENO	NOWETH FRANCIS NOWETH FRANCIS	1/10 21 BIG RUN 1/2 6 BIG RUN	75.39 75.39	0000025294 NIPPER GWENDOLINE 0000025331 OHIO VALLEY LNIVERSITY LLC	1/192 160 WOLF RUN JAMES DRILL 1/4 81 WALKER COAL ONLY
2099 CHENO 2101 CHENO 2102 CHENO	NOWETH FRANCIS NOWETH FRANCIS	1/24 40-3/4 NICUT 1/24 5-1/4 NICUT	75.39 75.39	AMMANASSA ALBA VALTEVI NIVEDELTVI I C	LOS ACCIDENTIALINE
2102 CHENO	NOWETH FRANCIS NOWETH FRANCIS	1/24 5-1/4 NICUT 1/4 21 RUSH RUN 1/8 21 MOUNT RUN	20.00	0000025338 PARSONS NANNIE 0000025405 PEGGS GAY IIRS 0000025410 PERKINS TERESA LYNN 0000025445 POLING NANCY R TRUST 0000025446 POLING NANCY R TRUST 0000025447 POLING NANCY R TRUST 0000025448 POLING NANCY R TRUST 0000025449 POLING NANCY R TRUST 0000025457 POLING NANCY R TRUST	R'LTY RL MAY #2 R'LTY MOLLIE REITH #1
2103 CHENO	NOWETH FRANCIS NOWETH FRANCIS	1/4 21 RUSH RUN 1/8 21 MOUNT RUN 1/2 10 MOUNT RUN 1/4 7 WHITE OAK 1/4 9 U NICUT R'LTY HELMIC 2-3 R'LTY RUSH RUN PROD CO R'LTY CHENOWETH HOSKINS	75,39 75,39	0000025445 POLING NANCY R TRUST 0000025446 POLING NANCY R TRUST	1/45 35 BEECH OGM 1/45 46 BRUSHY OGM
2104 CHENO 2106 CHENO	NOWETH FRANCIS	1/4 9 U NICUT R'LTY HELMIC 2-3	75.39 75.39	0000025447 POLING NANCY R TRUST 0000025448 POLING NANCY R TRUST	1/15 35 BEECH 1/15 46 BRUSHY
2107 CHENO 2108 CHENO	NOWETH FRANCIS NOWETH FRANCIS E	R'LTY RUSH RUN PROD CO R'LTY CHENOWETH HOSKINS	75.39 75.39	0000025449 POLING NANCY R TRUST 0000025450 POLING NANCY R TRUST	1/15 90 BRUSHY LSE #84022 CNG 1/45 90 BRUSHY- D BRANNON
2190 CHENO 2193 CHENO	NOWETH LULA ANN NOWETH RHEA LEE	R'LTY NICUT GAS CO	75.39	0000025458 POPCORN PROPERTIES	80 PLS MILO 132X165X132X165
2195 CHENO		R'LTY CHENOWETH HOSKINS R'LTY KEE CHENOWETH #1	75.39 84.73	0000025489 PROPST DOROTHY 0000025502 QUEST CHEROKEE LLC	R'LTY GOLDIE MILLER 2-3-4 R'LTY BENNETT 346 QUEST
2197 CHENO	NOWETH RHEA LEE NOWETH RHEA LEE	R'LTY RUSH RUN PROD CO R'LTY ANNA SEARS LSE	75,39 75,39	0000025509 RADABAUGH BOBBY 0000025510 RADABAUGH BOBBY	3071 SQUARE FEET SIERS RUN I AC SUR
2243 CLOUS	NOWETH RHEA LEE NOWETH RHEA LEE NOWETH RHEA LEE NOWETH RHEA LEE	R'LTY KEELY #987-988	75,39 75,39	0000025794 ROSS VIRGINIA 0000025795 ROSS VIRGINIA	R'LTY AE HAVERTY 1-2-3 R'LTY D NICHOLAS LSE
2245 CLOVE	NOWETH RHEA LEE NOWETH RHEA LEE NOWETH RHEA LEE NOWETH RHEA LEE IELLO ROSE MARY USER LOTTIE	ROYALTY METZ #1		0000025796 ROSS VIRGINIA	R'LTY D NICHOLAS #4
2273 COEN E	NOWETH RHEA LEE NOWETH RHEA LEE NOWETH RHEA LEE NOWETH RHEA LEE IELLO ROSE MARY USER LOTTIE IVER THOMAS IVER THOMAS	ROYALTY METZ #1 3.59 AC SUR W F 4.94 AC SUR W F	82.38 87.24	0000025861 RYAN MARILYN	1/36 65 WHITE OAK - ROGERS
2274 COEN E 2275 COEN E 2350 CONLE	NOWETH RHEA LEE NUSER LOTTIE NUSER LOTTIE NUSER THOMAS NUER THOMAS NUER THOMAS L N E V HRS	ROYALTY METZ #1 3.59 AC SUR W F	82.38	0000025861 RYAN MARILYN 0000025862 RYAN MARILYN 0000025865 SAMPLES SANDRA BOGGS AGT 0000026058 SAUER PAUL E	1/36 65 WHITE OAK - ROGERS 1/36 154 BEECH - PRIME

LEGAL NOTICE LEGAL NOTICE LEGAL NOTICE

DISTRICT-06-WASHINGTON continued from previous page 0000026113 SHAFFER CE HRS 1/12 57 WALKER 75.39 0000026114 SHAFFER CE HRS 1 1/2 STINSON 75.39 0000026115 SHAFFER CLARENCE LEFTHAND 1 A SUR 75.39 0000026116 SHAFFER CLARENCE L/2 40 & 104 PLS BEECH 75.39 0000026117 SHAFFER CLARENCE 1/12 57 WALKER 75.39 0000026118 SHAFFER CLARENCE 1 1/2 STINSON 75.39 0000026123 SIERS JOHN MARTIN 31 W F TANNER 18.6 & 22.62 82.04 0000026224 SIERS JOHN MARTIN 1/2 33 W F 76.47 0000026307 SMITH JOHN W HRS R'LTY F YOST 75.39 0000026462 STARCHER DOTTIE D 1/2 21 W F - REGISTRY 75.39 0000026463 STARCHER DOTTIE D 1/2 31 W F 75.93 75.93 0000026463 STARCHER DOTTIE D 1/2 31 W F 75.93 75.93 0000026463 STARCHER DOTTIE D 1/2 31 W F 75.93	
0000026117 SHAFFER CLARENCE 1/12 57 WALKER 75.39 0000026118 SHAFFER CLARENCE 1 1/2 STINSON 75.39 0000026223 SIERS JOHN MARTIN 31 W F TANNER 18 6 & 22.62 82.04	
0000026117 SHAFFER CLARENCE 1/12 57 WALKER 75.39 0000026118 SHAFFER CLARENCE 1 1/2 STINSON 75.39 0000026223 SIERS JOHN MARTIN 31 W F TANNER 18 6 & 22.62 82.04	
0000026117 SHAFFER CLARENCE 1/12 57 WALKER 75.39 0000026118 SHAFFER CLARENCE 1 1/2 STINSON 75.39 0000026223 SIERS JOHN MARTIN 31 W F TANNER 18 6 & 22.62 82.04	
0000026117 SHAFFER CLARENCE 1/12 57 WALKER 75.39 0000026118 SHAFFER CLARENCE 1 1/2 STINSON 75.39 0000026223 SIERS JOHN MARTIN 31 W F TANNER 18 6 & 22.62 82.04	
0000026117 SHAFFER CLARENCE 1/12 57 WALKER 75.39 0000026118 SHAFFER CLARENCE 1 1/2 STINSON 75.39 0000026223 SIERS JOHN MARTIN 31 W F TANNER 18 6 & 22.62 82.04	
0000026223 SIERS JOHN MARTIN 31 W F TANNER 18 6 & 22 62 82 04	
0000026223 SIERS JOHN MARTIN 31 W F TANNER 18.6 & 22.62 82.04 0000026224 SIERS JOHN MARTIN 1/2 33 W F 76.47 0000026307 SMITH JOHN W HRS PUTY F VOST 75.39	
0000026224 SIERS JOHN MARTIN 1/2 33 W F 76.47 0000026307 SMITH JOHN W HRS RUTY E VOST 75.39	
0000026307 SMITH JOHN W HRS RTTV F VOST 75.30	
75.57	
0000026462 STARCHER DOTTIE D 1/2 21 W F - REGISTRY 75.39	
0000026463 STARCHER DOTTIE D 1/2 31 W F 75.93	
0000026464 STARCHER DOTTIE D 1/2 7 W F 75.39	
0000026465 STARCHER DOTTIE D 1/4 30 W F 75.39	
0000026466 STARCHER DOTTIE D 1/8 46 HICKS RUN ROY MACE W-80 75.39	
0000026466 STARCHER DOTTIE D 1/8 46 HICKS RUN ROY MACE W-80 75.39 0000026475 STARCHER GARY G 1/18 65 BEECH 75.39 0000026508 STEPHAN SUZANNE 1/12 154 BEECH CURTIS WALL- 75.93	
0000026508 STEPHAN SUZANNE 1/12 154 BEECH CURTIS WALL- 75.93	
0000026515 STINSON GAS LTD R'LTY COEN 1-S-159 75.39	
0000026518 STONESTREET DARRELL R'LTY REED-JARVIS 97.31	
0000026518 STONESTREET DARRELL R'LTY REED-JARVIS 97.31 0000026523 STRIBLING LYN CHERRY R'LTY D NICHOLAS #4 PM PARSONS 75.39	
0000026524 STRIBLING LYN CHERRY R'LTY AE HAVERTY 1-2-3 75.39 0000026525 STRIBLING LYN CHERRY R'LTY D NICHOLAS LSE 75.39	
0000026525 STRIBLING LYN CHERRY R'LTY D NICHOLAS LSE 75.39	
0000026526 STRIBLING LYN CHERRY R'LTY D NICHOLAS LSE 75.39 0000026577 SUTRO TIMOTHY J & JODI L 57.21 AC SUR BIG RUN 474.29 0000026583 SWETZ MELISSA R'LTY RL MAY #2 75.39 0000026584 SWIGED ANNIE 2000 170 DRD 75.20	
0000026577 SUTRO TIMOTHY J & JODI L 57.21 AC SUR BIG RUN 474.29	
0000026583 SWETZ MELISSA R'LTY RL MAY #2 75.39	
0000026583 SWETZ MELISSA R'LTY RL MAY #2 75.39 0000026584 SWIGER ANNE 2/200 170 BIG RUN 75.39 0000026585 SWIGER ANNE 2/200 87 BIG RUN LSE 7175 #124 75.39 0000026586 SWIGER ANNE 1/200 550 W F ALLEGHENY 75.39	
0000026585 SWIGER ANNE 2/200 87 BIG RUN LSE 7175 #124 75.39	
0000026586 SWIGER ANNE 1/200 550 W F ALLEGHENY 75.39	
0000026583 SWETZ MELISSA R'LTY RL MAY #2 75.39 0000026584 SWIGER ANNE 2/200 170 BIG RUN 75.39 0000026585 SWIGER ANNE 2/200 87 BIG RUN LSE 7175 #124 75.39 0000026586 SWIGER ANNE 1/200 550 W F ALLEGHENY 75.39 0000026587 SWIGER ANNE 2/200 21 L NICUT CRESTON OIL O 75.39	

LEGAL NOTICE --LEGAL NOTICE --**LEGAL NOTICE**

0000026588	SWIGER ANNE	2/200 197 LEFTHAND EC KNOTTS 1	75.39
0000026589	SWIGER ANNE	2/200 73 W F OGM	75.39
0000026591	SYKES SUE	1/99 116 LEFTHAND	75.39
0000026652	THORNE BUDDY EUEL	3/10 47 1/2 MUDFORK	75.39
0000026664	TOTH DOROTHY E	ALLEGHENY KNOTTS 2-7 W-240	75.39
0000026665	TOTH DOROTHY E	UMC KNOTTS A-549 A-570	75.39
0000026803	VALENTINE CYNTHIA	33 1/2 WALKER	83.11
0000026830	VAUGHAN BERNARD	1/6 56 WALNUT	75.39
0000026831	VAUGHN PAMELA S	1/2 50 WALKER	74.75
0000026832	VAUGHN PAUL	R'LTY VAUGHN-EAKLE #1-2	72.64
0000026875	WAMSLEY GARY & BONNIE	LEFTHAND 90 AC SUR	250.99
0000026876	WAMSLEY GARY & BONNIE	SUR 1/4 AC	75.39
0000026877	WAMSLEY GARY & BONNIE	3/32 92 LEFTHAND	75.39
0000026878	WAMSLEY GARY & BONNIE	2/48 92 LEFTHAND W-57	75.39
0000026879	WAMSLEY GARY & BONNIE	5/96 92 LEFTHAND W-80	75.39
0000026957	WEST MELISSA AND	5.78 AC SUR	249.91
0000027021	WILLIAMS LONA MAE SMOOT	R'LTY ROOP-MOLLOHAN GAS	75.39
0000027097	YOUNG IRENE L	R'LTY MICHAEL COEN #1	75.39
0000027100	ZENTZ GERTRUDE	1/99 116 LEFTHAND	75.39

Any of the aforesaid tracts or lots, or part thereof or an undivided interest therein, may be redeemed by the payment to the undersigned Sheriff (or collector) before sale, of the total amount of taxes, interest and charges due thereon up to the date of redemption.

Payment received within the fourteen business days prior to the date of sale must be paid by cashier check, money order, certified check or United States currency.

West Virginia Code 11 A-3-2 (4)

Given under my hand this 14th day of September, 2022. J. Warren Basnett, Sheriff & Treasurer of CALHOUN County

Keep Calhoun United: Let's Build Bridges Across Our Differences

Paid for by the Committee for Common Ground, Lynda Haywood Dill, responsible party



THE *REAL* TRUTH: THE A-TEAM SUPPORTS **LOWERING YOUR TAXES**

VOTE YES ON AMENDMENT 2

Amendment 2 will amend the state Constitution to give authority to the state legislature to eliminate vehicle personal property taxes paid by state residents each year, as well as equipment and inventory taxes paid by businesses and corporations.

WHY VOTE YES?

- 1. Personal property taxes on vehicles will be eliminated, saving an average of \$300 per household.
- 2. Equipment and inventory taxes on business and corporations will be eliminated or reduced allowing them revenue to expand and hire more workers and incentivize new businesses to come to our state. West Virginia is one of only nine states that still tax the full assessed value of business equipment and inventories. WE MUST BECOME A BUSINESS-FRIENDLY STATE!
- 3. The West Virginia state Senate and House of Delegates have already agreed on draft legislation to implement the provisions of Amendment 2. This legislation will replace all tax revenue lost by the counties from the state General Revenue Fund, plus an additional one million dollars to each county.

YES, THERE IS A PLAN!

4. West Virginia has been left behind for far too long. It is time we step up and take the necessary actions to make our economy thrive and our citizens prosperous.

LEGAL NOTICE LEGAL NOTICE LEGAL NOTICE

NOTICE OF ADMINISTRATION

The undersigned Clerk of the County Commission of Calhoun County does hereby give NOTICE that, pursuant to the provisions of West Virginia Code §41-5-13(b), there has been filed and there is pending before me and the said County Commission an Affidavit for ancillary administration of West Virginia real estate without the appointment of any personal representative and does state as follows: Date of Will Decedent's Address Decedent Date of Death

John E. Keith, Sr.	704 Brookfield Rd. Spartanburg, SC 29302	11/16/2019	10/11/2016
Name of Person Filing Affidavit	Address	Relation to Decedent	Date of First Publication
John E. Keith, Jr.	800 Foster Mill Circle Pauline, SC 29374	Son	10/05/2022

Any interested person objecting to the filing of the foreign will or affidavit or objecting to the absence of appointment or administration being made in this State must file a written objection with the County Commission whose address is 363 Main Street; PO Box 230; Grantsville, WV 26147; within sixty (60) days after the date of first publication or thirty (30) days of service of this Notice upon such interested person filing the Notice, whichever is later.

Notice is given that if an objection is not timely filed, the objection is barred and that the Ancillary Administration of the West Virginia real estate of the above decedent shall be deemed final and complete in accordance with the provisions of law, Cean Denners

Enter this 5th day of October, 2022.

Clerk of the County Commission Class II Legal

LEGAL NOTICE LEGAL NOTICE **LEGAL NOTICE**

NOTICE OF ADMINISTRATION

Notice is hereby given that proceedings in the following estates are pending before the County Commission of Calhoun County, West Virginia, at the Courthouse in the City of Grantsville, West Virginia;

Decedent Personal Address Representative Bonnie Wagoner Hatzell Lee Wagoner 3536 Yellow Creek Rd., Big Bend, WV 26136

Notice is hereby given that the preceding estate(s) have been opened for probate in the Calhoun County Clerk's office at 363 Main Street, PO Box 230, GRANTSVILLE, WEST VIRGINIA 26147. Any person seeking to impeach or establish a will must make a complaint in accordance with the provision of West Virginia Code 41-5-11 through 13. Any interested person objecting to the qualifications of the personal representative or the venue of jurisdiction of the commission, shall file notice of an objection with the County Commission within 60 days after the date of the first publication or within 30 days of the service of the notice, whichever is later. If an objection is not filed timely, the objection is forever barred.

Any person interested in filing claims against an estate shown below must file them in accordance with West Virginia Code, 44-2 and 44-3. All persons having claims against one or more of the estate(s) shown above, whether due or not, are notified to exhibit their claims, with the voucher thereof, legally verified, to the Clerk of the Calhoun County Commission at Calhoun County Clerk's Office at 363 Main Street, PO Box 230, GRANTSVILLE, WEST VIRGINIA 26147 on or before December 5, 2022. Otherwise they may by law be excluded from all benefit of said estate(s). All beneficiaries of said estate(s) may appear on or before said day to examine said claims and otherwise protect their interests.

Settlement of the estate(s) of the preceding named decedent(s) will proceed with or without reference to a fiduciary commissioner unless within 60 days from the first publication of this notice a reference is requested by a party of interest or an unpaid creditor files a claim and good cause is shown to support reference to a fiduciary commissioner.

Jenn Simers, Clerk Calhoun County Commission

Class II Legal

LEGAL NOTICE LEGAL NOTICE --**LEGAL NOTICE**

PUBLIC SERVICE COMMISSION OF WEST VIRGINIA CHARLESTON

CASE NO. 22-0709-G-390P MOUNTAINEER GAS COMPANY Surcharge on Infrastructure Improvements.

NOTICE OF FILING AND HEARING

On July 29, 2022, Mountaineer Gas Company (Mountaineer) filed its annual Application for approval of an Infrastructure Replacement and Expansion Program for 2023 (2023 IREP) with revised IREP rates for 2023, pursuant to W. Va. Code § 24-2-lk, which authorizes the Public Service Commission of West Virginia to approve cost recovery of projects to replace, upgrade and expand natural gas utility infrastructure that are deemed to be just and reasonable and in the public interest.

In its Application, Mountaineer forecasts capital investment for calendar year 2023 of \$64.2 million as part of its multi-year plan. The 2023 IREP covers several categories of plant asset replacements and improvements, including mains, service lines, measurement and regulator stations, and house regulators. These plant investments are proposed to be made in Mountaineer service territories throughout the State. These investments are identified in the Application, which is on file and available for public inspection at the Commission's offices at 201 Brooks Street, Charleston, West Virginia, and which may be viewed on the Commission's website, www.psc.state.wv.us

Mountaineer proposes to recover costs associated with these investments through an additional increment within the fixed or volumetric base rate component of its rates, depending on the applicable rate schedule under which service is rendered, to be effective on January 1, 2023. Mountaineer projects that if the program and rate increase are approved as requested, the average monthly bill for its various classes of customers will be changed on January 1, 2023 as follows:

Mountaineer Gas Company - Proposed TYPE OF CUSTOMER \$ INCREASE % INCREASE Residential \$4.44 1.50% Commercial

\$204.93 0.36% Large Commercial * Industrial * \$302.96 Resale \$50.40 1.17% f) - Increases for Large Commercial and Industrial customers assume transport customers purchase their natural gas at the same price as the Company's Purchased Gas Adjustment rate

The increases shown above are compared to the rates currently in place and are based on averages of all customers in the indicated class. Each class may receive an increase greater or less than stated here. Individual customers may receive increases that are greater or less than average. Furthermore, the requested rates and charges are only a proposal and are subject to change (increase or decrease) by the Public Service Commission in its review of this filing. Any increase in rates and charges will not become effective until

authorized and approved by the Public Service Commission. The Commission set a procedural schedule, including a hearing date on the Application, if necessary, that will begin at 9:30 a.m., on November 17, 2022, continuing on November 18, 2022, at 9:30 a.m., if necessary, in the Howard M. Cunningham Hearing Room at the Commission's offices at 201 Brooks Street, Charleston, West Virginia. If no opposition to the Application is received by the Commission within one

week of the hearing date, the hearing may be waived and the Commission may issue a final order within 150 days of the Application filing date. The Commission my cancel the hearing for good cause shown. Any interested persons intending to attend the hearing should monitor the Commission web docket. Anyone desiring to intervene should file a written petition to intervene within 20 days following the date of this publication unless otherwise modified by Commission order. All requests to intervene should

briefly state the reason for the request to intervene and comply with the rules on intervention set forth in the Commission's Rules of Practice and Procedure. The Commission will receive public comments until the beginning of the hearing. All written comments and requests to intervene should state the case name and number and be addressed to the Commission Executive Secretary, P.O. Box 812, Charleston, West Virginia, 25323. Public comments may also be filed online at http://www.psc.state.wv.us/scripts/onlinecomments/ default.cfm by clicking the "Formal Case" link.

MOUNTAINEER GAS COMPANY

Paid for by the Calhoun County Republican Executive Committee, Amanda White, Treasurer.

LEGAL NOTICE -- LEGAL NOTICE

All Perio	dicals Publications Except Re	2 Publication Number 3	Frieg Det
7	The Calhoun Chronicle	83200	09/28/2022
Time Programs;			Annual Subscription Print
	Weekly	12	\$35.00
	ng Address of Known Office of Publication (Not printer) (PO Biox 400	Sheet, sity, younty, sites, and ZIP+4).	Option Person Michael Showell
ddr 11			Displanat
inv. State 23P:	Graenyvile, WV 26147		304-647-5724
Adr 1	ng Address of Hendquartus or General Business Office of PO Bers 429	Publisher (Not Prestr)	
Ale 2			
Full Names and	Lewisburg, WV 34901 Complete Mailing Addresses of Publisher, Editor and Ma	maging Editor (do not have blank)	
ditabit (Name o	and complete statling address) Michael Stowell		
ddr 1	PO Bex CO		
day 2:	2 2 000000		
	Lewisburg, WV 24901 complete mailing address)		
ane:	Newton Nichols		
iddr 1: iddr 2:	PO Hox 830		
Try, State ZIP	Oramoville, WV 26147		
lanaging Editor (lame:	Name and complete stalling address) NA		
	1771		
dir I			
dar 1:			
ddr 1 ddr 2 isy, State ZIP. Owne Go en in sams and addison each individual or old Name.	to State. If the politication is a most for a representation of the vent and or of all enableshes around as intellige. I Symmetric ensure of the sort of the orall of the light features. I Through the particulate of the series on. If the publication is published for commonly experienting, given the	met of stade. If not record by a responsion, give the prevent firm, give it's name and solitons as well as shore of mer and solitons.) [Complete Mailling Address.]	
Addr 1: Addr 2: Try, State 210*. Owner One to to some and address such addituded on all Name forgettern Media	es of all analyticalizes coming or harding 3 Persons or norm of the noted and as of all the sold-valued promps. If the part is a particularly on other assessment. This publication is published by a compactific oppositions, give 4's or a LLCC.	met af alask. If not re-east by a surpression, give the provint firm, give t's come and william as well as done of som and address.)	
Addr 1: Addr 2: Try, State 210: Some Gorne to some pel address such additable or plf Name forgettem Media	es of all analyticalizes coming or harding 3 Persons or norm of the noted and as of all the sold-valued promps. If the part is a particularly on other assessment. This publication is published by a compactific oppositions, give 4's or a LLCC.	ment of deals. If was record by a supportation, given the proved first, post of posted and delitions as well as disast if are self-arbitrar.) [Compilete Natifing Address.] [FO Box 429 Lervishburg, WV 24901	*
Addr 1: Addr 2: Try, State 210: Some Gorne to some pel address such additable or plf Name forgettem Media	es of all analyticalizes coming or harding 3 Persons or norm of the noted and as of all the sold-valued promps. If the part is a particularly on other assessment. This publication is published by a compactific oppositions, give 4's or a LLCC.	ment of deals. If was record by a supportation, given the proved first, post of posted and delitions as well as disast if are self-arbitrar.) [Compilete Natifing Address.] [FO Box 429 Lervishburg, WV 24901	
ddr 1 ddr 2 Try, Stain 210: I Own De m in sma pel aldres such idiolad or ull Name foruntum Media	es of all analyticalizes coming or harding 3 Persons or norm of the noted and as of all the sold-valued promps. If the part is a particularly on other assessment. This publication is published by a compactific oppositions, give 4's or a LLCC.	ment of deals. If was record by a supportation, given the proved first, post of posted and delitions as well as disast if are self-arbitrar.) [Compilete Natifing Address.] [FO Box 429 Lervishburg, WV 24901	*
Addr 1: Addr 2: Try, State 210: Some Gorne to some pel address such additable or plf Name forgettem Media	es of all analyticalizes coming or harding 3 Persons or norm of the noted and as of all the sold-valued promps. If the part is a particularly on other assessment. This publication is published by a compactific oppositions, give 4's or a LLCC.	ment of deals. If was record by a supportation, given the proved first, post of posted and delitions as well as disast if are self-arbitrar.) [Compilete Natifing Address.] [FO Box 429 Lervishburg, WV 24901	*
Addr 1: Addr 2: Try, State 210: Some Gorne to some pel address such additable or plf Name forgettem Media	es of all analyticalizes coming or harding 3 Persons or norm of the noted and as of all the sold-valued promps. If the part is a particularly on other assessment. This publication is published by a compactific oppositions, give 4's or a LLCC.	ment of deals. If was record by a supportation, given the proved first, post of posted and delitions as well as disast if are self-arbitrar.) [Compilete Natifing Address.] [FO Box 429 Lervishburg, WV 24901	*
Addr 1: Addr 2: Try, State 210: Some Gorne to some pel address such additable or plf Name forgettem Media	es of all analyticalizes coming or harding 3 Persons or norm of the noted and as of all the sold-valued promps. If the part is a particularly on other assessment. This publication is published by a compactific oppositions, give 4's or a LLCC.	ment of deals. If was record by a supportation, given the proved first, post of posted and delitions as well as disast if are self-arbitrar.) [Compilete Natifing Address.] [FO Box 429 Lervishburg, WV 24901	*
Addr 1: Addr 2: Try, State 210: Some Gorne to some pel address such additable or plf Name forgettem Media	es of all analyticalizes coming or harding 3 Persons or norm of the noted and as of all the sold-valued promps. If the part is a particularly on other assessment. This publication is published by a compactific oppositions, give 4's or a LLCC.	ment of deals. If was record by a supportation, given the proved first, post of posted and delitions as well as disast if are self-arbitrar.) [Compilete Natifing Address.] [FO Box 429 Lervishburg, WV 24901	*
Addr 1: Addr 2: Try, State 210: Some Gorne to some pel address such additable or plf Name forgettem Media	es of all analyticalizes coming or harding 3 Persons or norm of the noted and as of all the sold-valued promps. If the part is a particularly on other assessment. This publication is published by a compactific oppositions, give 4's or a LLCC.	ment of deals. If was record by a supportation, given the proved first, post of posted and delitions as well as disast if are self-arbitrar.) [Compilete Natifing Address.] [FO Box 429 Lervishburg, WV 24901	
ddr 1 ddr 2 ity, State ZIP Done Done in some pel album ends tell-shall or dl Name injurtam Modia	es of all analyticalizes coming or harding 3 Persons or norm of the noted and as of all the sold-valued promps. If the part is a particularly on other assessment. This publication is published by a compactific oppositions, give 4's or a LLCC.	ment of deals. If was record by a supportation, given the proved first, post of posted and delitions as well as disast if are self-arbitrar.) [Compilete Natifing Address.] [FO Box 429 Lervishburg, WV 24901	*
Addr 1: Addr 2: Try, State 210: Some Gorne to some pel address such additable or plf Name forgettem Media	es of all analyticalizes coming or harding 3 Persons or norm of the noted and as of all the sold-valued promps. If the part is a particularly on other assessment. This publication is published by a compactific oppositions, give 4's or a LLCC.	ment of deals. If was record by a supportation, given the proved first, post of posted and delitions as well as disast if are self-arbitrar.) [Compilete Natifing Address.] [FO Box 429 Lervishburg, WV 24901	
Addr 1: Addr 2: Try, State 210: Some Gorne to some pel address such additable or plf Name forgettem Media	es of all analyticalizes coming or harding 3 Persons or norm of the noted and as of all the sold-valued promps. If the part is a particularly on other assessment. This publication is published by a compactific oppositions, give 4's or a LLCC.	ment of deals. If was record by a supportation, given the proved first, post of posted and delitions as well as disast if are self-arbitrar.) [Compilete Natifing Address.] [FO Box 429 Lervishburg, WV 24901	
ddir 1: Try, Stale 22P: Desse Chi es la Desse Chi es la siena pel abliera mais sel abliera del Manse del Manse del Manse Desse Chi es Desse Chi es De	er of an electrical coming in bridge Present in one of the solid cent in a control of the solid cent in the solid cent	and death. Coal-routing supplies, pells and the coal-routine and a few of the coal-routine and the	*
ddir 1: Try, Stale 22P: Try, Stale 22P	er of a decidency using a broken product of the control of the con	and death. Coal-routing supplies, pells and the coal-routine and a few of the coal-routine and the	
diff 15 ity, State 210? Come Obere a line 210? Come Obere a line and a delivera a line and a delivera and a d	er of a children unique princip i Promot e construction of a children unique princip i Promot e construction of a children unique princip construction of a children unique ch	and death. Coal-routing supplies, pells and the coal-routine and a few of the coal-routine and the	
diff 15 ity, State 210? Come Obere a line 210? Come Obere a line and a delivera a line and a delivera and a d	er of a decidency using a broken product of the control of the con	and death. Coal-roundly appelling just his Coal-roundly appelling and a fair fair Complete Walling Address Complete Walling Address Did (0) 400 Co. Complete Walling Address DO 100 457 Levelburg, WV 24991 DO 100 457 Levelburg, WV 24991	
diff 15 ity, State 210? Come Obere a line 210? Come Obere a line and a delivera a line and a delivera and a d	er of a decidency using a broken product of the control of the con	and death. Coal-roundly appelling just his Coal-roundly appelling and a fair fair Complete Walling Address Complete Walling Address Did (0) 400 Co. Complete Walling Address DO 100 457 Levelburg, WV 24991 DO 100 457 Levelburg, WV 24991	
diff 15 ity, State 210? Come Obere a line 210? Come Obere a line and a delivera a line and a delivera and a d	er of a decidency using a broken product of the control of the con	and death. Coal-roundly appelling just his Coal-roundly appelling and a fair fair Complete Walling Address Complete Walling Address Did (0) 400 Co. Complete Walling Address DO 100 457 Levelburg, WV 24991 DO 100 457 Levelburg, WV 24991	
ddir 1: iny, State 210: iny, s	er of a decidency using a broken product of the control of the con	and death. Coal-roundly appelling just his Coal-roundly appelling and a fair fair Complete Walling Address Complete Walling Address Did (0) 400 Co. Complete Walling Address DO 100 457 Levelburg, WV 24991 DO 100 457 Levelburg, WV 24991	
ddir 1: iny, State 210: iny, s	er of a decidency using a broken product of the control of the con	and death. Coal-roundly appelling just his Coal-roundly appelling and a fair fair Complete Walling Address Complete Walling Address Did (0) 400 Co. Complete Walling Address DO 100 457 Levelburg, WV 24991 DO 100 457 Levelburg, WV 24991	
Addr 12 Jay, State ZIP, Jay, State ZIP, Jay, State ZIP, Gener Christ lies semaped adhers sem per	er of a decidency using a broken product of the control of the con	and death. Coal-roundly appelling just his Coal-roundly appelling and a fair fair Complete Walling Address Complete Walling Address Did (0) 400 Co. Complete Walling Address DO 100 457 Levelburg, WV 24991 DO 100 457 Levelburg, WV 24991	

Publicusor Title he Calhoun Chronide				14. Insue Date for Circulation Data Below 09/15/2022		
Extent and N	sturé	of Circulation	Average No. Copies Each Issue During Preceding 12 Months	No. Copies of Single tsaue Published Nearest to Filing Da		
a. Total Numb	er of	Copies (Net press run)		1750	1750	
(1) Maked Outside-Courty Paid Subscriptions Stated on F distribution above nominal rate, advertiser's proof copi				385	383	
b. Paid Carpleton (By Mail and Curlish (be Mail)	(2)	Maxed In-County Paid Subscriptions Stated on PS Form 2 distribution above nominal rate, advertiser's proof copies,	479	471		
	(3)	Paid Distribution Outside the Mails Including Sales Throug Street Vendors, Counter Sales, and Other Paid Distribution	802	810		
	(4)	Paid Distribution by Other Classes of Mail Through the Life.js., First-Class Martin	0	0		
c. Total Pats I	Dutre	ration (Sum of 18to (1), (2), (3), and (4))	*	1666	1664	
d Free or Nominal	(1)	Free or Nominal Rate Outside-Courty Copies Included o	n PS Form 3541	.7.	7	
Rate Distribution (By Mail	(2)	Free or Naminal Rase in-County Copies Included on PS	2	.2		
And Outside Six Mail	(3)	Free or Nominal Riste Copies Mailed at Other Clauses T (e.g., First-Class Mail)	.0	0		
	(4)	Free or Nominal Rate Distribution Outside the Mail (Can	0	0		
ë, Total Free	or No	minal Rate Distribution (Sum of 15d (1), (2), (3) and (4))		9	9.	
C Total David	hitor	(Size of 15c and 15e)	>	1675	1673	
g. Copies not	Distri	builed (See finity-clients to Publishers 84 (page 83))	*	75	77	
fi, Yolal /Suny	of 15	t and gi		1750	1780	
Percent Puls (Tile divided by 181 imms 100)			F:	99.46	99,46	
you are claims	ng ein	etronic copies, go to line 16 on page 3. If you are not class	ning discrease copies, s	Apts line 17 on page 3.		
Nectronic Copy	Dies	Attion		Average No. Copies Each Issue During	No. Copies of Single Issue Published	

'irtual Job Fairs

WorkForce West Vir- features a job seeker ginia has announced a training video, list of series of Statewide Vir- participating employers, tual Job Fairs on the first and channels for attendees Wednesday of each month, to register and log in. noon to 3 p.m., from Oct. 5 through June.

Adkins, acting com- interview. missioner, "We have seen looking to advance or subsequent job fairs. change careers."

employers and seekers.

The job fair portal wv.gov.

Job seekers are en-


1763

1774 99.49

couraged to dress profes-"Workforce West Vir- sionally and have a calm, ginia has been conducting clutter free background, virtual job fairs since as employers may request August 2021," said Scott to engage in a video Upon registration, em-

continued success with ployers will create a "Virthis platform and are tual Booth" to connect expanding these efforts with jobseekers. After to connect West Virginia completion, the booth employers and residents will be available during

Registration is re- WorkForce and virtual quired for both interested job fairs, visit www.work job forcewv.org or workforce wvvirtualjobfairevent@



LEGAL NOTICE --LEGAL NOTICE LEGAL NOTICE LEGAL NOTICE

Notice is hereby given that the following described tracts or lots of land in the County of Calhoun have been certified by the Auditor of the State of West Virginia to G. Russell Rollyson, Jr., Deputy Commissioner of Delinquent and Nonentered lands of said County, for sale at public auction. The lands will be offered for sale by the undersigned Deputy Commissioner at public auction in the Calhoun County Commission Courtroom at the Calhoun County Courthouse beginning at 3:00 PM in the afternoon, on the 20th day of October.

Each tract or lot as described below, will be sold to the highest bidder. The payment for any tract or lot purchased at a sale shall be made by check or money order payable to the sheriff of the county and delivered before the close of business on the day of the sale. It any of said tracts

	escribed			emaining unsold from a previous auction not required by and lots. All sales are subject to the approval of the Au	
CERT	YEAR		et a construe	Contract of the second	18 0 A T.
NO 071683.		CAMPBELL DORIS (2019)	NAME2 WILSON JOHNSON FAMILY LLC (2020)	1/22 89 YEL LOW MEGAN M A WILSON W-57 (2019) 1/55 89 YELLOW MEGAN M A WILSON	CENTER
071684	2019	CUNNINGHAM		W-57 (2020) 1/270 25 YELLOW OGM	CENTER
071685	2019	DANNY R CUNNINGHAM		1/270 6 YELLOW OGM	CENTER
071686	2019	DANNY R CUNNINGHAM		1/270 21 YELLOW OGM	CENTER
071687	2019	DANNY R CUNNINGHAM		1/270 1 YELLOW OGM	CENTER
071688	2019	DANNY R CUNNINGHAM		3/270 30 YELLOW OGM	CENTER
071689	2019	DANNY R CUNNINGHAM		1/1680 33 YELLOW OGM MEGAN M A	CENTER
071690	2019	DANNY R CUNNINGHAM		WILSON 1/2310 76 YELLOW OGM MEGAN EVERETT	
- 1000	COLVE	DANNY R		WILSON	CENTER
071691	2019	CUNNINGHAM DANNY R	1	1/2310 89 YELLOW OGM	CENTER
071692	2019	CUNNINGHAM DANNY R		1/270 32 YELLOW OGM	CENTER
071693	2019	KT PROPERTIES LLC		HATHAWAY ADDN LOT 20 200X31	GRANTSVILL CORP
071694	2019	NELSON KATHRYN		1/4 MILL OGM .241)	GRANTSVILL.
071695	2019	NELSON KATHRYN		1/4 MILL OGM .241)	GRANTSVILL
071696	2019	NELSON KATHRYN		1/4 NORTH RIVER STREET OGM .2411	GRANTSVILL
071697	2019	NELSON KATHRYN		15 HIGH BURROWS OGM .2411	GRANTSVILL
071698	2019	PARSONS NINA	MONTANA SKY	0.20 AC HAMILTON ADDN	GRANTSVILL
071699	2019	BOWERS	(2020)	1/10 - 1/2 15 9/10 LITTLE C	LEE
071700	1.80	GRAYSON BOWERS		1/10 - 1/12 28 ROWELS RUN	LEE
071701	2019	GRAYSON BOWERS		1/10 - 1/6 3 ROWELS RUN	LEE
		GRAYSON			
071702		HARRIS JESSE OWEN		6/35 66 ROAD RUN OGM 1/2 INT	LEE
071703		MACE ARNOLD C SCOTT JOAN S HRS		1/16.21 1/4 LEATHERBARK 1/6.5 HONEY RUN OGM	LEE
071705	2019	SCOTT JOAN STIRS		1/12 50 GOOSE NEST OGM	LEE
071706		SCOTT JOAN STIRS		1/24 10 W F OGM	LEE
071707	2019	SCOTT JOAN S HRS		1/24 60 BEAR FORK OGM	LEE
071708	2019	SIMMONS CHARLES J		1/8 14 MILLSTONE	TEE
071709	2019	STARCHER GARY G		1/14 5 1/2 SINKING SPRINGS OGM BLAKE GAS	LEE
071710	2019	STARCHER GARY G		1/56 32 HUGHES RUN	LEE
071711	2019	STARCHER GARY G		1/14 9 1/2 SINKING SPRINGS O	LEE
071712	2019	STARCHER GARY G		1/4 28 W F OGM	LEE
071713		STURM TRESSIE M		4/135 2 W F	LEE
071714	2019	AMMAC		2.00 AC SUR BARNES RUN DENNIS FORK	FEE
071715	-2010	HOLDINGS CORP		COAL FORK 1/0 A HOW IN FEE 1/2 INTE	CUEDIDAN
071715 071716	2019	COLLINS ROSS HRS COLLINS ROSS HRS		COAL FORK 1/9 A 110X40 FEE 1/2 INT 2 5/10 LEADING OGM R COLLINS # 1 1/2 INT	SHERIDAN
071717	2019	COLLINS ROSS HRS		1/6 53 COAL FORK C COLLINS 06159	SHERIDAN
				DOM-340 - 1/2 INT	SHERIDAN
071718	2019	COLLINS ROSS HRS		3 LEADING & THREE MILE OGM ROSS COLLINS 1/2 INT	SHERIDAN
071719	2019	COLLINS ROSS HRS		1/30 53 COAL FORK OGM DOM 1/2 INT	SHERIDAN
071720	2019	COLLINS ROSS HRS		8/32 43 FREED RUN OGM HAYS COLLINS 1-23 1/2 INT	SHERIDAN
071721	2019	MCCRAY LULA		1/4 3 LEADING	SHERIDAN
071722 071723	2019	SNYDER JOYCE W DASCOLI		3/12 15 4/5 YELLOW 1/9 INT 1/8 2 & 20 SO RDS LAUREL	SHERIDAN
		ADRIENNE		A CONTRACTOR OF THE PROPERTY O	7.1.1.1.1.1.1.1.1.1.1.1.1.1.1.1.1.1.1.1
071724	2019	ELLIOTT LAUREN		1/16 1 SYCAMORE OGM	SHERMAN
071725	2019	NELSON KATHRYN		116 TAV LANDS PRIME-EG #1012 W-27830 PRIME-EG #1017 W-12780	SHERMAN
071726	2019	WHITE LONA	MONTANA SKY LLC (2021)	SYCAMORE 4.75 AC (D) SUR	SHERMAN
071727	2019	BLACK GOLD	1.0001.1	1/10 10 W F OGM	WASHINGTON

GROUPLTD WASHINGTON 071728 2019 BLACK GOLD 8/60 45 WF OGM

071729 BLACK GOLD 8/60 10 WF OGM WASHINGTON GROUP LTD 071730 2019 BLACK GOLD 8/60/20 WF OGM WASHINGTON GROUP LTD 1/10 5 BIG RUN WASHINGTON 071731 2019 CHENOWETH FRANCIS CHENOWETH 071732 1/10-9 BRUSHY WASHINGTON FRANCIS 071733 CHENOWETH 2019 1/10 26-40/100 BIG RUN RO-JO WASHINGTON RANCIS For information about 071734 2019 CHENOWETH 1/20 19 L NICUT

WASHINGTON FRANCIS CHENOWETH 071735 1/10 21 BIG RUN WASHINGTON FRANCIS 071736 1/2.6 BIG RUN WASHINGTON CHENOWETH FRANCIS WASHINGTON 071737 2019 CHENOWETH 1/24 40-3/4 NICUT FRANCIS 071738 CHENOWETH WASHINGTON 2019 1/24 5-1/4 NICUT FRANCIS CHENOWETH 1/4 21 RUSH RUN 071739 WASHINGTON 2019 FRANCIS 071740 2019 CHENOWETH 1/8 21 MOUNT RUN WASHINGTON FRANCIS 071741 CHENOWETH 1/2 10 MOUNT RUN WASHINGTON 2019 FRANCIS WASHINGTON CHENOWETH 1/4 7 WHITE OAK 071742 2019 FRANCIS 1/4 9 UNICUT WASHINGTON CHENOWETH

071743 FRANCIS 2019 COEN E V HRS 2019 COEN E V HRS 32/60 10 WF OGM WASHINGTON 071744 WASHINGTON 071745 32/60 20 WF OGM 2019 COEN ESTHER HRS 071746 4/10 10 W F OGM WASHINGTON 071747 2019 DRAKE VIRGINIA A 1/6 52 SIERS RUN CRIHFIELD GOLDIE MILLER WASHINGTON 071748 2019 HILL FRANK ET ALS 8/252 23 SIERS RUN ROYALTY O& SCOTT WASHINGTON BAILEY W-590 16/720 36 RUSH RUN OGM 2019 HILL FRANK ET ALS 2019 HILL FRANK ET ALS 60/72 2 SEARS RUN OGM HW-140 2019 HILL FRANK ET ALS 7/12 OF 1/54 104 BEAR RUN - AD COTTRELL 1-2-3-4 HILL FRANK ET ALS 16/720 RUSH RUN #36721 CNG OGM F GREATHOUSE #7452 2019 HILL FRANK ET ALS 26/720 48 RUSH RUN CRIHFIELD O LONA

WASHINGTON 071749 WASHINGTON 071751 WASHINGTON WASHINGTON 071753 WASHINGTON WEARS LSE WASHINGTON 2019 HILL FRANK ET ALS 85/432 3 W F - MIDGET OIL CO O 071754 BENNINGTON LEASE 85/43237 W.F. MIDGET OIL W-1120 2019 HILL FRANK ET ALS WASHINGTON WASHINGTON 2019 HILL FRANK ET ALS WASHINGTON

18/72 1 W F OGM 17/24 OF 5/126 33 SIERS RUN - SCOTT BAILEY 2019 HILL FRANK ETALS GAS OGM 071758 2019 ARVIS CHARLENE 1/9-82/160 BEECH 071759 2019 KNOITS MIRIAM A 1/40 44,75 W F JOHN T JARVIS W-57

2019 KNOTTS MIRIAM A

2019 LYONS MILDRED

2019 LYONS MILDRED

2019 LYONS MILDRED

2019 METZ DAVID

071766 2019 NICHOLS LOREN M

071765 2019 METZ DAVID

071760

071761

071762

071763

(1)

Contact your local DIRECTV dealer! IV Support Holdings

855.656.0296



BAILEY GAS Continued on next page

OIL CO

1/12 9 MEADOW RUN

1/6.4 & 36 PLS WOLF RUN FEE

1/6 50 WOLF RUN - SAMPSON M SAMPSON

1/24 OF 1/21 33 SIERS RUN - RO SCOTT

1/24 97 BEECH

1/24/61 BEECH

1/12 50 BEECH

WASHINGTON

WASHINGTON

WASHINGTON

WASHINGTON

WASHINGTON

WASHINGTON

WASHINGTON

WASHINGTON

WASHINGTON

LEGAL NOTICE

LEGAL NOTICE

LEGAL NOTICE

LEGAL NOTICE

Continued from previous page

Notice is hereby given that the following described tracts or lots of land in the County of Calhoun have been certified by the Auditor of the State of West Virginia to G. Russell Rollyson, Jr., Deputy Commissioner of Delinquent and Nonentered lands of said County, for sale at public auction. The lands will be offered for sale by the undersigned Deputy Commissioner at public auction in the Calhoun County Commission Courtroom at the Calhoun County Courthouse beginning at 3:00 PM in the afternoon, on the 20th day of October.

Each tract or lot as described below, will be sold to the highest bidder. The payment for any tract or lot purchased at a sale shall be made by check or money order payable to the sheriff of the county and delivered before the close of business on the day of the sale. If any of said tracts or lots remain unsold following the auction, they will be subject to sale by the Deputy Commissioner without additional advertising or public auction. The deputy commissioner sale may include tracts or lots remaining unsold from a previous auction not required by law to be readvertised and described for this subsequent auction of those same tracts and lots. All sales are subject to the approval of the Auditor of the State of

YEAR CERT NO SOLD NAME1 NAME2 DESCRIPTION DISTRICT 1/192 160 WOLF RUN JAMES DRILL WASHINGTON NIPPER 071767 2019 GWENDOLINE HAYS-HINZMAN-MEADOWS STARCHER GARY G 1/18 65 BEECH WASHINGTON 071769 2019 176 BEECH OGM 2/3 OF 1/76 WITT CARL WASHINGTON 071770 2019 1/2 17 BEECH OGM 2/6 OF 17 WASHINGTON

Any of the aforesaid tracts or lots may be redeemed by any person entitled to pay the taxes thereon at any time prior to the sale by payment to the Deputy Commissioner of the total amount of taxes, interest, and charges thereon up to the date of redemption. Lands listed above as escheated or waste and unappropriated lands may not be redeemed.

Given under my hands this 16th day of September 2022.

G. Russell Rollyson, Jr.

G. Russell Rollyson, Jr.

Deputy Commissioner of Delinquent and Nonentered

Lands for Calhoun County

GUARANTEED Life Insurance up to \$15,000.00

Cash to help pay your funeral, medical bills or other final expenses.

Modified Whole Life Insurance from Physicians Life Insurance Company

- Guaranteed acceptance ages 45 to 85*
- . No medical exam, no health questions
- Lock in your rate for life

Call for your FREE Information Kit

1-888-217-5559

or go to life55plus.info/wv

▶ Plus - you'll also get a FREE Final Wishes Planner!

"Ages may vary by state. Guaranteed for one of these life insurance policies 6236 Benefits reduced first two years. Insurance Policy L770 (ID: L770ID; OK: L770OK; TN: L770Til).



Read your newspaper online



Visit

calhounchronicle.com

and receive much more!

State & National News

14 additional newspapers in WV & VA



Over 40 editors, reporters & writers

Customer Service 1&2

Interview skills & Job Readiness

Résumé writing

Job searching

Career Exploration



the rear of the town office building. Photo by Denise Pollock.

Halloween

Creston Building will host a Halloween family event began for the 2022 Fall for all ages on Saturday, Semester, Marietta College Oct. 29, at 5 p.m.

a hay ride).

Those attending are a major. invited to bring finger foods to community building will

provide drinks. start promptly at 5 p.m.

are newborn to 3, 4 to 6, 7 Little Kanawha Valley to 9, 10 to 12, 13 to adult. Christian School. There will be costume prizes given for prettiest, funniest, scariest, best homemade, cutest, silliest/ craziest, most colorful, and most unique/original.

Donations for candy Oct. 9, from 10 a.m. or items for the kids' treat throughout the afternoon. bags will be appreciated.

275-3202 borrow.

College News

Community Marietta

When in-person classes welcomed approximately It will include costume 345 new students, who contests, pumpkin decor- are studying in one of the ating, and games (possibly more than 50 majors or have chosen not to declare

Included are Bryn share. The Carter of Grantsville, who is majoring in music therapy, and Lindsey Costume judging will Posey of Mt. Zion, who is majoring in health science. Costume age groups Both are graduates of

Strait Creek

Strait Creek Baptist Church will have its Homecoming on Sunday,

The church will proor vide the meat, rolls and 354-7506 if you have a drinks. Bring a side dish hay wagon that we can and join us for the cele-



Training for a Career, Educating for a Future

Calhoun-Gilmer Career Center Adult Education offers:

- High School Equivalency (HSE) Preparation
- Test preparation for numerous exams

the Calhoun-Gilmer Career Center. Call for an appointment.

- FAFSA® Assistance
- College/Technical Education Prep
- Basic Computer Skills
- Computer Literacy The hours are Monday and Thursday evenings from 4 p.m. to 8 p.m. Also, on the 1st Saturday of the month, we will be partnering with West Virginia WorkForce having a résumé writing class from 8 a.m. to 4 p.m. at

We specialize in preparing our clients for West Virginia's New High School Equivalency exam, the HiSET. Call today and you might have the opportunity to study at home!


Ken Cedar Instructor 5260 East Little Kanawha Hwy Grantsville, WV 26417

Work 304-354-6151 Ex: 106 Cell 304-532-0912 Email kcedar@k12.wv.us









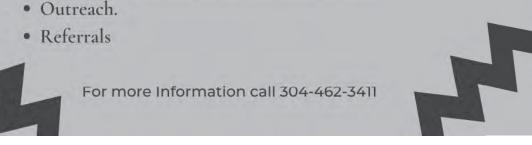




BEHAVIORAL HEALTH OUTPATIENT SERVICES

Outpatient services are provided at our Glenville and Grantsville clinics as well as in Gilmer and Calhoun schools. Services address emotional and behavioral concerns. Treatment areas can include depression, anxiety, grief, and school, home or work difficulties. Patient care is individualized and uses evidence-based treatment to help develop skills necessary to manage symptoms and promote personal growth. Our team welcomes everyone and strives to ensure that patients are understood and their voices are heard.

- Individual, group, family and couples therapy.
- Adults and children.
- Case Management and service coordination.





Statistics:

In West Virginia (condensed dashboard)

Each Monday since Mar. 16, 2020 (last complete daily list on July 30, 2020, issue). Last Monday in month, plus last daily DHHR reports (last complete weekly list, July 8, 2021, issue).

list, July 8	3, 2021, iss	sue).			
	Positive			Perc	entage
	Cases	Cases	Deaths		sitive
2020			A	ccum	ı. Dail
Mar. 30	145	3,682	1	4.4	6.0
Apr. 27	1,063	41,976*		2.5	3.4
May 25	1,774	84,551#		2.1	1.2
June 29	2,849	165,233	93	1.7	1.4
July 27	5,999	257,670	106	2.3	2.6
				2.4	6.8
Aug. 31	10,250	425,613	214		
Sept. 28	15,512	537,332	337	2.8	4.2
Oct. 26	22,223	712,744	424	3.0	3.7
Nov. 30	47,842	1,083,114	735+	4.2	6.5
Dec. 28	81,436	1,375,189	1,263	5.6	11.3
2021					
Jan. 25	115,839	1,726,886	1,899	6.3	7.3
Feb. 22	129,854	1,989,304	2,263	6.1	3.9
Mar. 29	140,991	2,288,383	2,638~	^ 5.8	3.9
Apr. 26	151,671	2,526,409>		5.7	3.7
		dating on w		and h	oliday
May 24	160,354	2,724,689	2,775	5.6	5.7
June 30	164,041	2,844,286	2,891	5.5	1.5
July 30	167,016	2,953,133	2,946	5.4	6.4
Aug. 31	189,690	3,203,536	3,084	5.6	9.5
_		3,623,522		6.2	10.6
Sept. 30	240,459		3,670		
Oct. 29	270,984	3,957,070	4,426	6.4	10.8
Nov. 30	294,794	4,235,663	4,868^	6.5	9.1
Dec. 30	328,162	4,537,412	5,336	6.7	19.3
2022					
Jan. 31	446,771	4,959,152	5,763	8.3	21.6
Feb. 28	490,111	5,221,878	6,317	8.6	8.3
Mar. 31	497,769	5,422,855	6,831	8.4	1.2
Apr. 29	501,204	5,545,521	6,856	8.3	5.0
May 31	515,925	5,695,003	6,948	8.3	11.7
June 30	532,503	5,857,108	7,064	8.3	6.6
July 29	555,107	5,999,712	7,156	8.5	9.0
Aug. 31	582,666	6,168,504	7,286	8.6	9.3
Sept. 1	583,775	6,177,415	7,291	8.6	8.2
Sept. 2	584,771	6,184,543	7,294	8.6	8.9
Sept. 6	587,334	6,200,547	7,301	8.7	14.2
Sept. 7	588,317	6,204,723	7,301	8.7	14.0
	589,342	6,210,565	7,301	8.7	10.0
Sept. 8					
Sept. 9	590,441	6,220,227	7,322	8.7	7.8
Sept. 12		6,231,936	7,334	8.7	11.7
Sept. 13	593,041	6,237,108	7,344	8.7	13.7
Sept. 14		6,242,963	7,351	8.7	7.7
Sept. 15		6,247,704	7,357	8.7	7.8
Sept. 16		6,251,345	7,364	8.7	10.7
Sept. 19	596,267	6,260,549	7,367	8.7	11.8
Sept. 20	596,709	6,263,119	7,370	8.7	11.1
Sept. 21		6,267,837	7,379	8.7	7.6
Sept. 22		6,272,124	7,382	8.7	7.1
Sept. 23		6,275,600	7,382	8.7	8.6
Sept. 26		6,283,257	7,396	8.7	10.2
Sept. 20 Sept. 27		6,285,302	7,402	8.7	9.0
				8.7	5.1
Sept. 28		6,289,637	7,406		
Sept. 29		6,293,927	7,406	8.7	6.2
Sept. 30		6,297,974	7,416	8.7	5.3
Oct. 3	601,246	6,304,092	7,426	8.7	9.1
11-4 1	601 FOO	6 2M6 2M0	11176	07	$\alpha \alpha$

In alignment with updated definitions, statistics include probable cases that are individuals who have symptoms and either serologic (antibody) or epidemiologic (a link to a con-

Oct. 4 601,520 6,306,308 7,436 8.7

*Laboratory duplicate results removed.

firmed case) evidence of disease, but no confirmatory test. +Office of Epidemiology and Prevention Services added 27 deaths from Vital Registration Office.

-Includes 168 COVID-19 related deaths that were not properly reported to DHHR.

^Includes extra COVID-19 deaths reported through death certificates, or decreases determinted via certificate error.

162 deaths removed, as the death certificates did not officially list COVID-19 as the cause of death.

>29,531 non-COVID-related lab results were removed. As of Sept. 20, 2021, total cases by county are not

listed by DHHR. Each county must be totaled separately; therefore, the following numbers are as of Monday, instead of the usual Tuesday total:

Cases by county (case confirmed by lab test/probable case): Barbour (5,704), Berkeley (41,991), Boone (8,136), Braxton (4,754), Brooke (5,884), Cabell (32,408), Calhoun (2,191), Clay (2,626), Doddridge (2,400), Fayette (15,749), Gilmer (2,445), Grant (4,455), Greenbrier (11,938), Hampshire (6,860), Hancock (7,911), Hardy (5,326), Harrison (24,406), Jackson (8,244), Jefferson (17,035), Kanawha (55,880), Lewis (6,645), Lincoln (6,738), Logan (12,081), Marion (18,655), Marshall (10,724), Mason (8,291), McDowell (7,004), Mercer (21,758), Mineral (9,515), Mingo (9,255), Monongalia (29,675), Monroe (5,296), Morgan (4,813), Nicholas (8,950), Ohio (13,184), Pendleton (2,223), Pleasants (2,359), Pocahontas (2,378), Preston (10,484), Putnam (19,822), Raleigh (28,290), Randolph

Learn how we can GROW a talented workforce in West Virginia starting with our youth

2022 WV EDUCATION SUMMIT PATHWAYS TO THE FUTURE

Strategies to Grow Your Own

Tuesday, October 18

9AM-2PM





Education Alliance

REGISTER TODAY! EDUCATIONALLIANCE.ORG/SUMMIT



by Alvin Engelke Phone 275-3578

filled his regular appoint- the proposed Saturday ment at Burning Springs M.E. Church.

the Pioneer Day celebra- in Creston, lost her home tion in Elizabeth and the and all contents in Florida FFA Beef Barbecue on as a result of the storm. there. Hurricane Ian's cold she was not hurt.

Rev. Kevin Gillespie rain put a real damper on events.

Nancy Wright, whose Some local folks took in sister and sister-in-law live

(11,305), Ritchie (2,851), Roane (4,121), Summers (3,478), Taylor (5,486), Tucker (2,288), Tyler (2,565), Upshur (8,515), Wayne (11,213), Webster (2,688), Wetzel (5,189), Wirt (1,695), Wood (26,479), Wyoming (8,890).

Calhoun was 53rd of 55 counties to record a case; Calhoun and Webster, last counties to hit 100 positive cases, Dec. 10, 2020; Calhoun last county to 200 cases, Jan. 23, 2021; last to 300, May 6; last to 400, July 22; last to 500, Sept. 1; last to 600, Sept. 6; last to 700, Sept. 13; last to 800, Sept. 27; last to 900, Oct. 21; 54th to 1,000, Nov. 13; 1,100, Dec. 7; 1,200, Dec. 23; 1,300, Jan. 11, 2022; 1,400, Jan. 19; 1,500, Jan. 25; 1,600, Feb. 2; 1,700, Feb. 10; 1,800, Mar. 3; 1,900, May 26; 2,000, July 13; 2,100, Aug. 25. Calhoun's first COVID-19 death reported on May 26, 2021, as a 74-yearold woman; second, Sept. 15, 2021, woman, 73; third, Sept. 29, man, 79; fourth, Sept. 30, man, 73; fifth, Nov. 1, woman, 73; sixth, Nov. 23, woman, 86; seventh, Dec. 1, female, 56; eighth, Dec. 6, female, 92; ninth Dec. 7, male, 93; 10th, Jan. 21, 2022, female, 80; 11th, Feb. 9, female, 50; 12th, Feb. 24, female, 71; 13th, Mar. 2, male, 40; 14th, Apr. 21, female, 82; 15th, May 3, female, 86.

In World: In United States:

Each Monday since Mar. 16, 2020, plus last nine days since July 28, 2020. Last Monday of each month since Mar. 30, 2020, plus daily totals in last month. Last daily list in July 28, 2020, issue. Last weekly list in July 8, 2021, issue.

2020	Positive	Deaths	Positive	Deaths
Mar. 30	164,610	3,170	800,049	38,714
Apr. 27	987,916	55,425	3,014,808	207,904
May 25	1,688,739	99,356	5,482,990	347,162
June 29	2,637,909	128,452	10,234,889	505,144
July 27	4,373,561	149,856	16,429,464	653,266
Aug. 31	6,175,600	187,232	25,417,858	852,100
Sept.28	7,321,465	209,454	33,332,536	1,003,542
Oct. 26	8,890,481	230,512	43,383,433	1,160,977
Nov.30	13,755,039	273,130	63,236,339	1,468,737
Dec.28	19,579,987	341,187	81,293,122	1,775,977
2021				
Jan. 25	25,705,299	429,511	99,917,297	2,142,799
Feb.22	28,767,835	511,302	112,093,051	2,481,796
Mar.29	30,966,974	562,551	127,963,064	2,799,992
Apr.26	32,824,618	586,152	148,006,342	3,127,343
May31	34,043,110	609,544	171,180,032	3,563,041
June28	34,494,690	619,424	182,010,787	3,945,739
July 31	35,688,506	629,064	198,207,725	4,232,644

Aug.31 39,946,708 656,393 218,104,333 4,531,744 Sept.30 44,200,421 713,953 234,173,044 4,795,746 Oct.31 46,799,970 766,117 247,382,939 5,018,389 Nov.30 49,301,070 801,326 262,581,538 5,233,860 Dec.31 55,252,823 845,745 287,003,899 5,454,054 Jan.31 75,578,076 907,190 375,571,291 5,687,759 Feb.28 80,567,757 973,119 436,088,544 5,974,311 Mar.31 81,740,722 1,006,445 486,702,223 6,167,304 Apr.30 83.037.059 1.020.660 512.204.412 6.263.058 May31 85,730,697 1,031,286 529,951,029 6,318,405 June30 89,236,449 1,042,291 551,566,924 6,362,509

July 31 93,069,863 1,055,051 581,762,769 6,425,341 Aug.31 96,149,016 1,069,748 607,186,847 6,499,097 Sept. 1 96,347,971 1,071,420 607,888,053 6,503,081 Sept. 2 96,465,126 1,072,125 608,481,600 6,504,920 Sept. 3 96,581,002 1,072,673 609,340,962 6,507,852 Sept. 4 96,616,505 1,072,930 609,674,283 6,509,243 Sept. 5 96,626,337 1,072,946 609,980,874 6,510,121 Sept. 6 96,636,479 1,072,972 610,042,028 6,510,441 Sept. 7 96,716,573 1,073,295 610,880,803 6,512,826 Sept. 8 96,870,378 1,074,171 611,515,113 6,515,146 Sept. 9 96,959,165 1,074,787 612,165,725 6,516,410 Sept.12 97,095,092 1,075,668 613,972,905 6,516,982 Sept.13 97,164,732 1,076,053 614,445,375 6,518,457 Sept.14 97,200,706 1,076,343 614,683,738 6,527,271 Sept.15 97,340,016 1,077,477 615,043,827 6,528,894 Sept.16 97,430,411 1,078,018 615,854,603 6,532,257 Sept.17 97,481,146 1,078,457 616,316,623 6,534,460 Sept.18 97,495,561 1,078,656 616,635,018 6,535,324 Sept.19 97,509,436 1,078,663 616,843,936 6,535,787 Sept.20 97,554,555 1,078,938 617,081,987 6,536,827 Sept.21 97,594,686 1,079,206 617,800,388 6,538,555 Sept.22 97,721,719 1,080,356 618,382,667 6,539,981 Sept.23 97,795,728 1,080,836 618,909,166 6,542,081 Sept.24 97,880,451 1,081,566 619,401,167 6,544,228 Sept.25 97,895,860 1,081,708 619,738,748 6,545,014

Sept.26 97,905,915 1,081,715 619,947,598 6,545,547 Sept.27 97,959,573 1,082,030 620,130,955 6,546,410 Sept.28 97,991,494 1,082,286 620,712,229 6,547,797 Sept.29 98,104,113 1,083,798 621,276,807 6,550,293 Sept.30 98,165,904 1,084,282 622,061,434 6,552,509 Oct. 1 98,232,353 1,084,803 622,560,434 6,554,342 Oct. 2 98,248,623 1,084,891 622,832,802 6,555,106 Oct. 3 98,254,659 1,084,893 622,839,567 6,555,344

Oct. 4 98,285,738 1,085,060 623,319,497 6,556,845 Cases by states and territories: California 11,266,623, Texas 7,996,427, Florida 7,150,188, New York 6,126,647, Illinois 3,762,220, Pennsylvania 3,254,503, North Carolina 3,198,866, Ohio 3,143,746, Georgia 2,905,400, Michigan 2,836,167, New Jersey 2,745,092, Tennessee 2,338,638, Arizona 2,271,560, Virginia 2,091,185, Massachusetts

2,050,942, Indiana 1,921,993, Wisconsin 1,866,634, Washington 1,816,183, South Carolina 1,708,074, Minnesota 1,664,797, Missouri 1,658,801, Colorado 1,654,798, Kentucky 1,582,021, Alabama 1,522,135, Louisiana 1,455,290, Maryland 1,250,032, Oklahoma 1,197,762, Utah 1,038,416, Puerto Rico 958,772, Arkansas 952,004, Mississippi 927,465, Connecticut 898,073, Oregon 894,776, Kansas 879,001, Iowa 856,096, Nevada 847,332, New Mexico 618,683, West Virginia 600,558, Nebraska 537,466, Idaho

The underground gasoline storage tanks at the zone, there is big talk former Stutler store at Annamoriah were recently removed. They both looked to be in good

The famous Creston hydrogen. Sunday at the high school She was with friends, so Halloween party is back dress up and "be someshould contact Linda, Heather or Donna.

Goblins, witches, warlocks, politicians, necromancers, soothsayers, beawill gather at Creston on Oct. 29. One year, the Kardashians showed and famous folks.

went well.

attended the South East Ohio Oil and Gas Association meeting at Marietta.

Senate, took offense that cook during blackouts. the governor would dare come out and oppose his and constitutional amendment #2 that exempts business "machinery and equipment" from county ad of spare gas cans for an valorem taxes.

of \$billions in taxes for the of electricity when the out-of-state boys that fund some elected officials. Of course, the "selling point" is "Oh, you won't have to power, but the home was pay tax on your car!"

The con men do not say that, but we will have to raise the assessments make up the difference. In lives in St. Petersburg. Pleasants County, the big is all equipment.

out a slick booklet that, stop the construction of it would seem, is full of new petro chemical plants errors. For example, in in what is known as the Marshall County, there Shale Crescent, which are at least four fractionation plants, and one, Huntington. Blue Racer, based on \$6 billion.

The booklet says that the total machinery and equipment value for the county is just over \$25 million. Calhoun County is said to have only \$67,532 in business equipment, which means that the new compressor station was not counted.

Wirt County was said to have \$62,925 in business equipment and inventory, while Wirt County has 10 miles of the new pipeline that cost \$10 million/ mile.

Baldy's booklet said that Wood County had \$7.7 million in machinery and equipment, but duPont's personal property tax bill is \$5 million. These records are all

public, and one can look folks need to vote.

have been screaming like banshees about natural gas leaks and cow burps, and how the environment plants in China seem to be iust fine.

with the green new deal blew up some major natural gas pipelines in the Baltic Sea that sent huge amounts of methane 495,873, Rhode Island 425,461, Hawaii 355,959, New into the atmosphere. Does Hampshire 350,358, Montana 310,731, Delaware 308,713, not Putin's natural gas Alaska 298,178, Maine 290,053, North Dakota 269,306, have the same molecular South Dakota 261,371, Wyoming 176,728, D.C., 168,514, Vermont 142,443. West Virginia was last state to record a Creston?

Now, out in the esoteric about hydrogen replacing natural gas as a fuel. It only costs twice as much so, great, and one has to use methane to make the

The green new deal this year. This is the event legislation was to make where just anyone can four hydrogen hubs with \$2 billion in tax dollars body." Those who wish for each. Now, Mrs. to donate candy and help Grandholm has said that there might be more, and it would be just a paltry \$1 billion for each.

Royal Dutch Shell is pushing for the hub to be utiful young princesses, in Pennsylvania, while insects, and celebrities EQT and the Rockefellerbased firms are pushing for West Virginia.

One keen observer up (and were they ever noted that natural gas is trashy), as have presidents not a "bridge fuel," it is the destination. Of course, Bill Duskey reported out in the land of fruits that his first treatment and nuts, there are plans to ban gas furnaces, cook A number of Creston stoves, etc. How does and Brooksville residents one cook when there are rolling blackouts?

Of course, if cash is banned, the benevolent Baldy Blair, who is government may not give president of the W. Va. State you \$\$ to buy anything to

The storm in Florida South Carolina showed the absurd idea of going to all electric cars. One can have a couple emergency, but how does This would be a saving one carry around a bucket power grid is down?

Harrison Schenerlein had not damaged. They had propane, so food could be cooked, and there was some gasoline for a generfor tax purposes from the ator. Locals have not heard present 60% to 100% to from Joan Buskirk, who

Michael Bloomberg, power plant could end up who once tried to run with a tax bill of \$0, as it for president, now has a personal goal. He is Baldy had the state put spending \$85 million to runs from Pittsburgh to

Even the Pittsburgh published figures, is worth newspaper, not known as a "right wing rag," told him to "butt out." Wealth is generated when things are made from raw materials.

We are in the center of the largest oil and gas field on the planet, and the raw materials should be made into finished products here, not in the orient or other far away places. Of course, there are those, including some nitwits in the legislature, who think that West Virginia should be an energy colony and give our resources to the highest bidders. From 2007-21 natural

gas production in the U.S. has grown by 80%, with a resultant decrease in imported liquefied natural gas. To stress the importance of the local world class oil and gas them all up, many of them field right here, 31% of online. Bottom line is that the natural gas produced in America is from The green weenies the Utica and Marcellus shales.

In Wirt and Calhoun, the Utica is 1,100 feet thick. LNG imports continue to is being ruined, although Boston, as Fauxcohantas new coal-fired power does not want American natural gas heating her wigwam. That gas comes Folks likely associated from Russia and Trinidad & Tobago. Price of local Pennsyl-

vania grade crude oil dipped to \$78.49/bbl., with condensate, \$64.49, Marcellus and Utica light, \$69.49, and medium, \$78.49. Natural nature as gas produced in (Henry Hub) was \$6.77/ mmbtu.

Calhoun Banks Joins Anti-Phishing Campaign

sumers during National security numbers. Cybersecurity Awareness Month

threat of phishing scams.

The FTC estimates cybersecurity, at ABA. that consumers lost \$5.8 billion to phishing and ness are key to helping phishing schemes. other fraud in 2021, an consumers spot a scam, increase of more than 70% and with help from pare education and compared to 2020.

other engaging content ahead of the scammers." to empower consumers

America's banks are to identify bogus bank with more than 1,000 or briefs? Do you believe you please verify your to BanksNeverAskThat. joining forces in co-communications that ask banks from across the U.S. in aliens?!," one of the username and password?" ordinated, industry-wide for sensitive information, and ABA, kicked off this campaign's campaign to protect con- like passwords and social year's updated campaign

Calhoun Banks has scammers are targeting Month. joined American Bankers consumers from every sumers about the persistent Benda, senior vice president, operational risk and

"Education and aware- to To combat phishing, Calhoun Banks, we're able dull and forgettable to the #BanksNeverAskThat to reach bank customers many consumers, the campaign uses attention- across the country, so that campaign is designed to grabbing humor and they can stay one step be bright and bold with a

Calhoun Banks, along

on Oct. 3 to mark the "Phishing attempts are beginning of National at an all-time high, and Cybersecurity Awareness

Throughout the month, Association to promote a direction--by text, phone Calhoun Banks will share campaign educating con- and email," said Paul eye-catching and engaging short videos and consumer tips on social media and in bank branches designed highlight common

> Because cybersecurity ticipating banks like awareness can often be bit of comedy.

"Do you prefer boxers

West Virginia Emer-

gency Management Divi-

animated ask you these questions.

never ask: "We've spotted some unusual activity on your account; can

GIFs asks social media videos offer similarly users. Banks would never ridiculous scenarios, like tips, and FAQs. wallpapering a room with garbage day.

Consumers are directed com.

com, where they will The campaign's short find an interactive game, videos, phishing red flags,

For information about Here's another question cash, roasting marsh- phishing scams and how that a real bank would mallows over a cash fire, to stop fraudsters in and recycling cash on their tracks, visit www. BanksNeverAskThat.

Haunted West Virginia Set At Library, Oct. 27

and ghosthunter, Sherri 7:30 p.m. Brake, as she takes you across the Mountain such as West Virginia Peni-Greenbrier Shawnee Monster, and more.

The event will be held

Tire Collection

held on the third Friday

of each month, 10 a.m.

on Rt. 5.

accepted.

license).

Tire collection will be

The public is invited County Library on Thursto join paranormal author day, Oct. 27, from 6 to on various television See haunted locations,

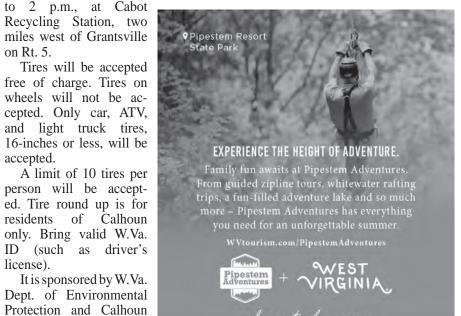
State, viewing photos and tentiary, Trans Allegheny hearing the stories behind Lunatic Asylum, and Lake Amusement Ghost, Flatwoods Green Park, all from the safety of your library seat.

Brake is the author of during "Haunted West "The Haunted History of Virginia" at Calhoun Trans Allegheny Lunatic Asylum," "Ghosthunters Guide to the West Virginia Penitentiary," and the four-part series, "Fire-Virginia."

She has been featured shows and on radio. Her website is www.Haunted History.net.

Music

Bluegrass, gospel and country music will be played at the Lions Club Building (behind Senior Citizens Center, Grantsville) on Saturday, Oct. 8, at 6 p.m. Sign-up at the door. Concessions and 50/50 drawing will be side Folklore of West available. For information, call 354-6085.



Cybersecurity Awareness Month

Gov. Jim Justice has (CISA) and National Cyproclaimed October as bersecurity Cybersecurity Awareness Month in West Virginia.

Cybersecurity and Infrastructure Security Agency

Vaccine

Mid-Ohio Valley Health Dept. has announced that its offices have received doses of the Moderna for COVID-19 for those 18 and older.

cine booster shots are counties. important for maintaining illness, hospitalization, or death from the virus.

All individuals should receive their initial primary series before receiving the bivalent booster. If they have recently had another COVID booster, they

receiving that dose. Everyone may visit the

for the bivalent booster.

Pfizer bivalent. ment to get the bivalent children 12 and under. booster at a Mid-Ohio tion, call 485-7374."

(NCA) in sion is committed to being Alliance promoting Cybersecurity a leader for cyber security With this announce- Awareness Month, which awareness and increasing ment, West Virginia joins promotes public awareness aimed at increasing the understanding of cyber threats and empowering West Virginians to be safer and more secure online.

Angel Tree

Angel Tree is a Christbivalent booster vaccine mas assistance program that provides gifts of toys and clothing for children According to the news in need from Calhoun, release, "COVID-19 vac- Wood, Wirt and Pleasants

Applications are by protection against severe appointment only at Calhoun Family Resource Network, 258 Court St., Grantsville. Call 354-9265 or 354-7177 to schedule an appointment from Monday-Friday, Oct. 10-14.

Eligible in Calhoun are should be two months past ages 18 and under or still

in high school. COVID-19 Vaccine Due State issued photo ID or CCCOA Fitness Center, Date Calculator, located driver's license (must be Grantsville, on Friday, on DHHR's COVID web-valid) for all adults; utility Oct. 21, from 8:30 a.m. site and at movhd.com, to bill (current month and to noon, For information, see when they are eligible current address; official call 354-7017. proof of all income; offivaccines.gov/ cial birth certificates for search to find out about all children; guardianship locations for Moderna or or custody papers, if applicable; and clothing pantry, To make an appoint- sizes and hobbies for

Valley Health Dept. loca- up with one agency for Christmas assistance.

resiliency in the event of a cyber incident. "The internet touches both our personal and

professional lives more now than ever before," said WVEMD director G.E. McCabe. "Cybersecurity is a shared responsibility.

"When everyone takes steps to be safer online, it makes the internet more secure for West Virginia and the nation."

Throughout October, WVEMD and its partners will highlight key action steps that everyone should take:

Enable multi-factor authentication, use strong passwords, recognize and report phishing, and update software.

CCCOA Sales

Hotdog Sale and Yard Items to bring include: Sale will be held in the

Food Pantry

CRI operates a food Monday-Friday, 7 a.m.-4 p.m., with free USDA commodities to You may only sign those who qualify (food pantry only) on Court St., Grantsville.



My name is Jacob McCumbers and as you may know, I am running as a candidate for Calhoun County Commission. I have lived in Calhoun my entire life and graduated from Calhoun High School. I attended and graduated from Glenville State College with a degree in education.

I am employed for Calhoun County Schools, where I teach First Grade at Arnoldsburg Elementary School. I reside at Arnoldsburg with my three sons. I grew up being involved in 4-H for over 10 years. Doing 2004-2005 I established the Pleasant Hill 4-H Corn Poppers. For over 10 years I was a 911 Dispatcher and worked as an EMT. Doing my period as a dispatcher I was an assistant OES, which entailed tracking the weather, helping with the response of the duration, and major flood cleanup. I have been a volunteer fire fighter for the Grantsville and Arnoldsburg Fire Departments.

Doing my time as an educator in Calhoun County Schools I have been a member of the Local School Improvement Council for nine years and the Professional Development Council. I also have been Faculty Senate Secretary and Leadership Team. For the past nine years I have been President of the Calhoun Education Association for WVEA.

Doing my spare time, I have helped cleanup along the highways and creeks. I am also a local beekeeper in Calhoun County.

When elected I will be one third of a voice for the County taxpayers. I will continue working to get a Pharmacy in the Arnoldsburg area with a delivery service, work with the PSD and Legislature to provide water in areas that have inadequate drinking water. At the first meeting I will vote to have the meeting time changed to best suit the working taxpayers.

For the past two and a half years I have run the Concern Citizens Facebook Group, created the calendar of events and business log. When elected, I will ask to join the emergency service board as a representative to work with others to provide faster and liable service for your care.

As a voter, on November 8, I ask that you support me if you are wanting an individual who has reliable work ethics, will stick to what they start and get the work done.

Please vote McCumbers for County Commission Your No. 1 Choice "I'll Bee The Difference"



Paid for by Candidate, Jacob McCumbers



Landon Bennett

Bennett In State Golf Tournament

The CCHS golf team placed fifth of six scoring teams at the Regional Golf ing chair and a friend to 354-7507. Tournament at Riverside Golf Course on Monday, Sept. 26.

Landon Bennett, a junior, placed third individually with an 86 for the 18-hole round, and qualified for the state tournament, which was scheduled for Tuesday and Wednesday, Oct. 4-5, at Oglebay Resort.

Monday, Sept. 26, **Regional Golf Tournament** at Riverside Golf Club

Team scores: Wahama 253, Gilmer 275, Buffalo 308, St. Joseph 355, Calhoun 356, Wirt 431, Sherman non-scoring, Ravenswood non-scoring, Man non-scoring.

Calhoun individual scoring: Landon Bennett 86, Gunnar Lane 126, Trista Arnold 144, Kason Hupp

'A Night In the Village' Planned Saturday, Oct. 15

will be held on Saturday, Oct. 15, from 6 to 8 p.m.

the soft glow of Edison see it this way.

Self-guided ing will be available not want to miss." throughout the evening.

Bring your own camp-

"A Night In the Village" share the evening.

According to Calhoun Historical Society, "Heri-Take a step back in tage Village is a picturtime and enjoy Heritage esque setting no matter Village at Calhoun County the time of day, but there Park lit with lanterns and are few opportunities to

"Do not forget your tours, sweater and the little ones campfire circle, music, too. This is a special event kettle corn, and storytell- that the whole family will

Admission is \$5.

For information, call



Logan Tingler (87) squeezes between Wildcat defenders to make a tackle behind the line of scrimmage during Calhoun's win on Friday.



Calhoun's Adam Hughes (0) and Dakota Quick (65) tackle a Paden City running back. Owen Taylor, Zander Quick and Hunter Thacker had interceptions in the Red Devils' 36-0 victory.

2022 Homecoming Scenes







Owen Grose (3) gains yards for Calhoun during Friday's win.





Food Giveaway

Food giveaway will not be held at Brohard Community Building on Friday. For information, call Shelly Murphy, 354-6739.

Courthouse

Calhoun County Courthouse will be closed on Monday, Oct. 10, in honor of Columbus Day.



Ian Persinger (7) runs away from Wildcat defenders. He totaled 194 yards.



redcross.org 304-340-3650

Your donation could save a life!

