



Cooks in the kitchen.

H.E. White holds Farewell **Forever event**

By Gary Lee Stuber

By Gary Lee Stuber On Sunday morning, April 28, from 11 a.m. to 3 p.m., hundreds of former and present teachers, principals, staff, students and parents gathered at H.E. White Elementary School in Bomont, WV in Clay County to celebrate the camaraderie of at least four decades of service to eastern Clay County families. Tables of photos of photo-graphs representing almost every class from the early eighties from 1980 to the present greeted the public as they came through the door. The "Farewell Forever Dinner and Fundraiser" to raise money for this

Fundraiser" to raise money for this year's end-of-year activities did very well, considering the parking outside that filled up even the ball field, and the number of people inside. Candi-



Former H.E. White teachers, principals, and staff members.

dates running for Clay political offices took advantage of the invite, as well. The meal was ham, fried potatoes, green beans, rolls, brown beans, and combread with bottled water or soda. There were a variety of home-baked deserts. Take out dinners were available, but most chose to eat at the tables with former friends or staff they worked with. PTO members were the event sponsors, with President Jeannie Evans and Vice President Lynn Taylor working registration or meeting needs

as they came up. Memories and hugs were shared generously with everyone.



Former principal taking tickets for meals.

H.E. WHITE cont. on page 2

Former Mayor Josh Shamblin passes away

Spotlight on Don Jarvis



Don and Keyota Jarvis

By Gary Lee Stuber

Don Jarvis is an American Hero. The 96-year-old former Navy Aviator and Clay County advocate had a stroke about five years back and suffers presently with memory issues, but looked bright eyed and bushy tailed with his third wife Keyota Jarvis acting as his advocate, and at times, his voice.

Don was born to Greely and Glad-ys Engle Jarvis. She was a school teacher and Greely operated a store in Amma in Roane County before the interstate would one day divide their property. He had one brother, John and a sister Betty They are John, and a sister, Betty. They are both deceased. Don graduated out of Spencer High School in 1941 and went to Potomac State University for a couple of years and joined the Navy. He was appointed to the Naval Academy at Annapolis Maryland. He graduated from the Naval Academy in 1951. He started flight training upon graduation. He would become a flight instructor and maintenance officer before he went to flight photo school where he became an aviator. Unlike the digital, computer-assisted photography of today, this was old school. Taking photos of sensitive areas in the world on film cameras, at various heights and weather con-ditions. He worked flying reconnais-cance taking sensitive sometimes sance taking sensitive, sometimes classified, photographs of some chal-lenging places in the world as part of the Photographic Squadron in 1962. Cuba. Central America, Europe,

North Africa and Bucharest. He took a photo of an atomic bomb test once

over water (location not elucidated). On February 12, 1967 he was shot down over water in Vietnam. He was rescued by an Air Force pilot who previously had been rescued by a Na-val pilot, technically 'returning the favor.' For years on the anniversary they sent each other small gifts. He they sent each other small gifts. He was in the water a little while because when they came to rescue him they took small arm fire from the bank. They rescued the navigator first, and then came back for Don, who had broken a shoulder by gun fire, by bringing reinforcements.

He retired after 35 years from the Navy in 1981 as a Captain and moved into Maysel, marrying his second wife, Jean Jarvis, who was principal at Clay Elementary for years. Af-ter her passing, Don would marry a third time to Keyota. She has three sons who survive, and Don has two children who survive as well, son Donald Jeffrey Jarvis who lives in Florida, and a daughter Alice Jar-vis who worked at Dupont in South Charleston for years and now teaches at a University in Delaware. Don and Keyota both had four children and have outlived their other children. Don worked for many years for conservation. He would work for Parks and Recreation, but was involved in many volunteer organiza-tions as well. He was a Mason. He was president of the Lions Club, worked every season for years on the

Josh Shamblin, former mayor of Clay, passed away unexpectedly last week. He was twice elected to the mayoral position for the town, once in 2019 and again in 2023, before stepping down earlier from the role earlier

this year due to personal reasons. "The Town of Clay is deeply saddened by the passing of former Mayor Josh Shamblin," the town announced on social media last week. "Josh served the Town of Clay as both a councilmember and mayor. Our

thoughts and prayers are with his family and friends during this time." A candlelight vigil was held at Tiskelwah Park on May 2 in his memory, with numerous speakers addressing the large crowd of attendees.

Bill McCourt Candidacy Announcement



My name is William "Bill" Mc-Court, Jr. and I am a candidate for Circuit Judge, Division 1, in Braxton, Clay, Gilmer and Webster Counties. I have over 27 years of legal experi-ence, which makes me the most expe-rienced candidate for Circuit Judge. My wife Kathy and I have been mar-ried for 25 years. We are the proud parents of two daughters, Amber and Bryce, and one son, Will. I was born and raised in Webster County. My grandparents and parents taught me to work hard. My first job was at a gym in Webster Springs while I was still in high school. I started college at WVU in 1985 and worked every summer and school break at Elk Riv-er Sewell Coal Company. In 1986 I began working during school breaks for Lady H Coal Com-pany in the prep plant and coal lab. In 1988 I switched to the engineer-ing department for Lady H Coal. I graduated from WVU in 1989 with

a degree in mining engineering and continued to work for Lady H Coal as a mining engineer in underground and surface mines and the coal prep plant until I started law school in the fall of 1991.

I spent my law school summers working in the law offices of Jack Al-sop. I also worked for Bill McCourt Trucking from 1994 until 1996. In Trucking from 1994 until 1996. In 1996 I began working at Jack Mor-ton's Law Office until I went to work as an attorney at the law office of Larry Losch in Summerville in late 1996. In October of 2004 I became a named partner of Losch and Mc-Court, PLLC and maintained that of-fice until it closed in July of 2023. I also served as Braxton County Assistant prosecutor from June of 2016 through April 2018. In April of 2018 I took a job as Webster County assistant prosecutor so that I could be closer to home to assist my parents.

closer to home to assist my parents. In June of 2023 I accepted my current position as assistant prosecutor and returned to Braxton County. I have handled countless civil and ariminal assas and have extensive

criminal cases and have extensive experience with real estate, worker's comp, social security, personal injury and property matters. As a partner at Losch & McCourt, I have prepared and handled hundreds of deeds, con-tracts, wills and estates. I have han-dled many child abuse and neglect alied many child abuse and neglect cases, both as a civil attorney and as an assistant prosecutor. In my time as assistant prosecutor I have also handled many juvenile, misdemeanor and felony cases. I also have over 10 years of experience as a city judge for municipal court.

As my father would say, I have kept busy at "good, honest work", all while being the first in my family to graduate college. I will work hard for you if you elect me as your next Circuit Judge. Thank you for your consideration.



The site before it was Maysel Park.

SPOTLIGHT cont. on page 3

Lady Mustangs take 2nd in **ČWVAC** Tournament



See story on Page 20

BOOKEI



NICHOLAS COUNTY



Adam Dale Foster Booked 5-3-24 Conspiracy to Possess w/ intent to deliver, Posses-sion with Intent to Deliver a Controlled Substance



Michael Dale Proctor Booked 4-30-24 Home Confinement Violation

Kendal Nichole Riffle Booked 5-3-24 Poss W/Intent, Conspiracy to commit drug related charge



Bruce Aric Vanpelt Booked 5-4-24 Expired MVI, DOR/DUI 2nd, POSS C/S



Emily Louise Cooley Booked 5-5-24 **Domestic Battery**



CLAY COUNTY-

Dale Franklin Frame Booked 5-1-24 Domestic Battery, Violation of Bond, Battery on Officer

BRAXTON COUNTY



Alan Keith Hoover

Michael Shane Wood Booked 5-1-24 Fleeing in vehicle with reckless indifference to the safety of others

Booked 5-5-24 Domestic Assault, Domestic Battery

Puzzle Answers

Weekly SUDOKU ____

Answer

3	4	2	8	9	6	1	7	5
5	7	9	1	3	2	4	8	6
6	8	1	4	5	7	3	2	9
2	1	3	9	7	4	5	6	8
7	9	6	5	1	8	2	4	3
4	5	8	2	6	3	9	1	7
9	6	5	7	4	1	8	3	2
8	3	4	6	2	5	7	9	1
1	2	7	3	8	9	6	5	4

Super Crossword –

								A	n	SW	er	S								
В	Α	S	Т	Е		F	В	Ι		С	L	0	G	S		А	Т	S	E	Α
0	С	Н	Е	R		А	R	Μ	S	D	Е	Ρ	0	Γ		Ρ	0	Е	М	S
W	Η	Е	Ν	А	Ρ	R	0	D	U	С	Т	Ι	S	А		Ţ	0	Ν	Е	S
L	Y	Е	S		А	R	0	0	М				0	F	Т		В	А	R	Е
		Ρ	Е	А	R		Κ	Ν	0	С	Κ	0	F	F	Т	Н	A	Т	Ι	S
E	Ν	D		Ρ	R	0	L	Е		А	L	Ι	Т		Y	0	D	E	L	S
L	0	0	Κ	Н	E	R	Ε		J	U	U	L		S	L	Y				
S	0	G	0	0	D	1	Т	S	А	L	М	0	S	Т		А	S	S	Α	Y
E	Ν	S	0	R			S	L	R			F	0	0	L		Е	Н	L	E
				1	A	N		А	F	T	А		S	Ρ	Y	G	L	А	S	S
Ι	Ν	D	1	S	Т	[Ν	G	U	[S	Н	А	В	L	Е	F	R	0	М
Ρ	Α	L	0	М		Ν	0		L	Е	1	А		Y	Е	Т				
А	М	1	Ν		Т	E	А	М			Т	Ι	Ν			S	0	R	Т	S
D	E	[S	Т		Т	Н	Е	0	R	Ι	G	Ι	Ν	А	L	W	Н	Α	Т
				R	E	Y		D	0	Е	S		G	А	S	0	L	1	N	Е
S	Т	Е	Ρ	0	Ν		S	1	Ν	Е		С	Н	Е	W	S		Ν	S	W
М	Ι	G	Η	Т	Y	0	U	С	А	L	L	1	Т		Ι	Т	В	E		
A	R	G	0		А	Ρ	R				U	Ν	G	А	R		Е	L	М	0
С	А	Ν	Е	S		А	F	0	R	М	Ι	D	А	В	L	Е	F	А	U	Х
K	Ν	0	В	S		R	Е	L	Е	А	S	Е	М	Е		М	0	Ν	Т	Е
S	A	G	Е	Т		Т	R	Е	A	D		R	Е	D		0	G	D	E	Ν





The Birch River PSD will hold its regular monthly meeting on Tuesday, May 14, at 9:00 a.m., at the PSD office in Birch River.

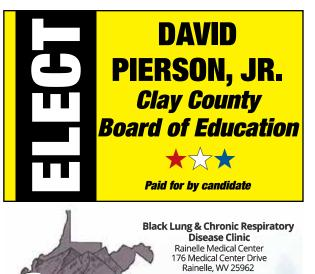
Clay Roane Public Service District: Per motion passed on Feb. 15, 2024, the Board Meeting dates and times have changed to the following: Regular Board meetings shall be held each third Monday of every month at 6 p.m. via the online Zoom website. Except for the months of June, September, and December which will be held in person at the office of Clay Roane PSD, same date and time.

The Clay County Middle School afterschool program is still seeking donated sewing machines. If you have a working portable sewing machine that you no longer need and would like to donate to a beginning sewist, please drop it off at the Clay County Library earmarked for the CCMS sewing class. The manual would be great to have with the machine. Please, include your contact informa-tion. In the case that the class is too small for the number of machines that may be donated, leave a note saying what you want done with it. Thank you in advance for your support!

The Clay County WIC office located at 452 Main Street in Clay is open to serve the public every Monday and Wednesday from 8 a.m. to 4 p.m.

Students Enjoy 4th Annual Brave Warrior Challenge





ainelle VIERNO

Are you a coal miner, construction worker, rock quarry worker, sawmill worker, other occupation with dust or chemical exposure? Have you developed an occupational lung disease? You may be entitled to receive compensation benefits. We will provide you with the necessary screening, diagnosis, treatment, and assistance in filing of claims.

Big Otter Elementary School held its 4th Annual Brave Warrior Challenge. Students raced through an amazing obstacle course, danced on the field, and enjoyed popsicles. With the help of friends, family members, and businesses students also raised money for our school. A huge thank you to all of the volunteers and PTO for helping make the Brave Warrior Challenge a great success for our students!

H.E. WHITE



Last of its kind, gone for good.



One of the tables filled with old photographs for the attendees to peruse.



Volunteers in meal line.

Continued from Page 1

Clay County Free Press

claycountyfreepress.com

Email:

news@claycountyfreepress.com

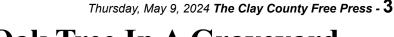
advertising@claycountyfreepress.com

subscriptions@claycountyfreepress.com

Michael Showell, Publisher

The Clay County Free Press (USPS 116-660) is published weekly at 291 Main Street, Clay, West Virginia. Subscription Rate: In County, \$31.00, Out of County, \$36.00, Out of State, \$41.00. Periodical postage paid at Clay, West Virginia. Address all mail (subscription, change of address) to: PO Box 429, Lewisburg WV 24901 or call (304) 647-5724 or Fax (304) 647-5767 POSTMASTER Please give old address and your new address.

SPOTLIGHT



An Oak Tree In A Graveyard

By Joseph J. Mazzella

It was many years ago. I was still a young man with nothing better to do than drive around with his friends on a Saturday exploring old back roads here in the mountains of my home. We found an old, winding gravel one that curved up the side of a mountain. When we reached the top, however, there

was nothing there but an old, abandoned graveyard. We got out to look at it. The last person buried there dated from the 1940's. But there were some graves from the 1800's. A few gravestones had fallen over from neglect and a few of them were so eroded from the years that you could no longer read the names on them. It saddened me seeing this. I wondered if someday I too would end up buried in a forgotten grave with no one alive remembering who I was.

As I stood up and got ready to go, though, I saw something that lifted my depressed spirit and

Continued from Page 1



This Maysel Park opening day dedication photo was taken in 1999. Governor Under-wood (far left) stands with Don Jarvis (holding plaque) and Clay County icon R.T. Sizemore (far right)

Clay County Apple Festival, and was instrumental in getting the Clay County Pool. He would scrub the pool out and start filling it with water at night in the spring. It took a long time to fill the pool that way. In the mornings he would have to race back to shut the water off so the town of Clay could have water. He was the only one certified at the time to apply the chemicals to the pool. He called Bingo every week for years, was the driving force behind the town Christmas Parade and children's party. And on top of all this, Fran King brags that Don was the single driving force behind the location, the classifier and final construction of the Clay County

was the single driving force befind the location, the clearing and final construction of the Clay County Park at Maysel. A panoramic photo shows Don pointing out at an empty land that would one day in 1999 be dedicated as Maysel Park. While land was donated by a number of Clay County landown-ers, including Jim Haynie, it was Don and the vol-unteers he pressed into service that did the heavy lifting. Don would go out to the park most nights lifting. Don would go out to the park most nights, just a short drive up the road from his house, to do landscaping or mowing. Originally the plan included much more than is presently there. The money never arrived to do the ambitious project that the blueprints drew up. They did what they could. Don went out to Amish country to get good playeround equipment built for the park. The day playground equipment built for the park. The day it all arrived, they returned his check for the job. When they saw what he was doing, they donated



Jarvis saluting.

the beautiful playground equipment.

Don was like that, he could inspire others to give of themselves to the cause. Many of these insti-tutions and volunteer organizations still thrive in Clay County because Don brought many of the present volunteers and office holders up under his ving. His own wife was pressed into his old no wing. His own wife was pressed into his old po-sition on the Conservation Board, because of her willingness to continue the good work her husband can no longer do. She says, "He knew me, but not well, and shortly after the death of his second wife, he saw me at GoMart and said, 'Hey, why don't you come up to the park and help us this weekend.' And I did. I spent a lot of time up there working at the park and eventually he asked me to marry him.

That was fifteen years ago." Don's influence is felt even at home. Keyota says that her two boys who were still in high school when she married Don, joined the Navy after grad-uation because of Don's influence. Hero. Patriot. Philanthropist. Volunteer. Dedicated conservationist. Father.

Keyota says, "They don't make men like that anymore.

This county owes Don Jarvis a lot of gratitude. He doesn't get many visitors these days. And He doesn't get many visitors these days. And sometimes he won't remember those who do. But the more years that pass, the fewer the people who remember the man they owe so much too.





brought joy to my sad heart. There at the very top of the mountain just outside the graveyard stood a massive, towering oak tree. Its branches seemed to stretch towards the heavens and around it a dozen smaller oaks were growing, most likely from the acorns that had fallen from this one. I looked at it for a moment and smiled. I thought about how that oak tree had started as a single acorn but then had grown into something so beautiful and had given so much back to the Earth. I thought too that maybe I could be an oak tree in my own life, do a lot of good and plant a lot of acorns before I left this world.

In this life every kind thing we do, every good word we speak, and every bit of love we share is an acorn we plant. And in the end these acorns will grow into something more beautiful than we can ever imagine. Take your place then in God's garden of Love. Plant well and watch your trees grow. They will last far beyond your life here into eternity.

Dancing in My Pajamas

Dr. James L. Snyder

After 2 1/2 weeks of being sick with many days in bed, I have come to appreciate what some people go through when they have a severe sickness. My sickness wasn't that devastating. It just sucked the energy out of me and caused me a lot of coughing and sneez-

I barely had enough energy to get out of bed, walk to the living room, and sit in my easy chair for my morning cup of coffee. I paused for a few moments to catch my breath after that strenuous trip.

Because of my sickness, I had to go to the bathroom at least five times during the day. I had to run to the bathroom and slowly walk back to my easy chair, which took a lot of energy.

I do remember my grandmother's home in the mountains of Pennsylvania. They didn't have indoor plumbing and used an outhouse in their backyard. Who knows what an outhouse is today?

If you had to go to the bathroom at night, she put something out in the hallway, which she called a "potty pot." I was thinking about that the other day and almost asked The Gracious Mistress of the Parsonage if that would be a good idea during my sickness.

After considering that idea, I had enough energy to erase it from my mind and just race back and forth during those potty trips.

During this time, I never left the house, I didn't have enough energy to change out of my pajamas and get into my pants. I've never been in my pajamas for so long, but of course, I didn't realize what I was doing at the time.

Once, when I had to get up from the easy chair and run back to the bathroom, The Gracious Mistress of the Parsonage looked at me and said, "Is that your pajama dance?" I had no time to stop and respond, or serious consequences would occur.

When I got back from the bathroom and passed the kitchen area, I could see The Gracious Mistress of the Parsonage smiling. I wanted to respond to her, but at the time, I didn't have the energy. I could either respond to her or make it to my easy chair. I took the latter.

Those bathroom trips aren't fun by any stretch of the imagination, and believe me; my imagination was stretched to its limit.

I'm not sure how many pajama dances I did during my sickness, and I'm not sure if I have perfected them yet. I did what was necessary to get through the situation. I perfected a "Woozy Waltz" but didn't have the energy to explain it to The Gracious Mistress of the Parsonage. Maybe one day I could enter the "Dancing with the Star-Blazers." One thing I remember during that time is that I could not remember what day of the week it was. I didn't know when I got up in the morning if it was morning, afternoon, or evening. I had to rely upon The Gracious Mistress of the Parsonage to tell me what time it was and where in the world I was. The Gracious Mistress of the Parsonage brought me breakfast, and by the time I ate the last crumb, I didn't remember if it was breakfast, lunch, or dinner. I couldn't remember anything, so I thought of something. It's a wonder I had the energy to think of anything then, but I did. With my trouble remembering, how did I know what I was eating? Could it be, and I thought about this, that without my knowing it, The Gracious Mistress of the Parsonage snuck a piece of broccoli onto my plate? The more I thought about it, the more confused I got. Certainly, she could not sneak a slice of broccoli when I was in good health, but maybe this was an opportunity she'd been looking for. I thought about this, and my wife asked, "What are you thinking about?" I knew I could not tell her exactly what I was thinking, so I said, "I'm just thinking about what I had for lunch this afternoon." What worried me was that she giggled one of those mysterious giggles when I said that. I did not know what to think about that. If I ask her about that, she could say, "Ha ha, I got you with that one." That was the last thing I want to hear before bed that night. Not long after that, my memory improved and returned to normal. I was happy about that. I noticed every time The Gracious Mistress of the Parsonage brought me a plate of food, she was giggling. I was tempted to ask her what she was giggling about, but I just wasn't going to give her the opportunity to tell me. In my devotions this morning I read, "Fear thou not; for I am with thee: be not dismayed; for I am thy God: I will strengthen thee; yea, I will help thee; yea, I will uphold thee with the right hand of my righteousness" (Isaiah 41:10). Thinking about this verse I was reminded how sickness brings a state of fear in my life. That fear tricks me into thinking I all alone in this situation. This verse reminds me that God is with me. When I trust my problem to the Lord He is faithful and gets me through it victoriously. Dr. James L. Snyder lives in Ocala, FL with the Gracious Mistress of the Parsonage. Telephone 1-352-216-3025, e-mail jamessnyder51@gmail.com, website www.jamessnyderministries.com.

Jarvis' retirement photo.

Consumer Cellular

FEES.

Plans start at just \$20/month.

AWARD-WINNING CUSTOMER SUPPORT 15 TIMES IN A ROW.

We've been ranked "+1 in: Customer Service among Wireless Value MVNOs, 15 Times in a Bow?

100% U.S. BASED CUSTOMER SUPPORT.

All of our support teams are just at call or click away.

855-615-6411

5.883 Gasaro - Gel da Lo. Tarre e I Gual re soriçatio dar yaña [B.F. en S23 Window Enderner Care Vice. Mobile Victual Setser [Office rise Miniferential information statistics of the states in a state of the states of the s



Jarvis' military decorations.

Your Ad Could Be Here!

Call us at 304-647-5724



THIS WEEK IN West Virginia History

The following events happened on these dates in West Virginia history. To read more, go to *e-WV*: The West Virginia Encyclopedia at www. wvencyclopedia.org.

May 8, 1864: Clarence Wayland Watson was born in Fairmont. Watson was a prominent coal baron and served in the U.S. Senate from 1911 to 1913. May 8, 1998: For-



mer U.S. Senator Jennings Randolph died at the age of 96. He was first elected to the House of Representatives in 1932 and served a total of 40 years in Congress.

May 9, 1800: Abolitionist John Brown was born in Tor-Connectirington, cut. His 1859 raid on Harpers Ferry galvanized the nation, further alienating North and South in the leadup to the Civil War.



May 9, 1843: Confederate spy "Belle" Boyd was born in Martinsburg. On July 4, 1861, Boyd shot a Yankee soldier and started her spy career. May 9, 1863: Confederate raiders arrived at Burning Springs, Wirt County. There they set fire to 150,000 barrels of oil, oil tanks, engines for pumping, engine houses, wagons, and oil-laden boats.

May 10, **1863**: Just before dying of

wounds suffered at the Battle of Chancellorsville, Stonewall Jackson uttered the words, "Let us cross over the river and rest under the shade of the trees." He is buried in the Stonewall Jackson Cemetery in Lexington, Virginia.



May 10, 1908: The first official observance of Mother's Day was held at Andrews Methodist Episcopal Church in Grafton and simultaneously in Philadelphia. The holiday resulted from a vigorous campaign by Anna Jarvis, who wanted to commemorate the spirit of her mother's work as a social activist.

May 10, 1960: John F. Kennedy defeated Hubert Humphrey in the West Virginia primary. It dispelled the widely held belief that being a Roman Catholic was an insurmountable obstacle to becoming president.

May 11, **1909**:

HUMPHREY - KENNEDY



Filmmaker Ellis Dungan was born. After years of working in the feature film industry in India, he settled in Wheeling, where



he shot documentaries and produced films for the state and the region.



May 11, 1930: Physician John C. Norman, Jr., was born in Charleston. A noted thoracic and cardiovascular surgeon and researcher, he was best known for his work toward creating an artificial heart.

May 12–14, 1921: Bullets peppered down on about a dozen mining towns in the Matewan-Williamson area, and nonunion miners fired back, in what became known as the Battle of the Tug. Three people were shot and killed. May 13, 1962: Editorial cartoonist Henry Payne was born in Charleston. In 1989, Payne was the first editorial cartoonist in the country to make his work available via computer.

May 14, **1878**: Photographer Rufus "Red" Ribble was born in Blacksburg, Virginia. For nearly 40 years he traveled the coalfields making panoramic photographs of miners, towns, family reunions, church congregations and school groups.

May 14, 1906: Social reformer Mary Behner was born in Xenia, Ohio. From 1928 until 1937. Behner worked in the coal camps along Scotts Run near Morgantown, fighting poverty and creating social and educational outlets for families.

May 14, 1943: Alan Mollohan was born in Fairmont. Mollohan served in the U.S. Congress from 1983 to 2011.

HOCUS-Find at least six dit

1					K.					e	.imeri .g.		6	1 Flei who	ming o create		ו 18 דע פי	op ha o-witl			12 Sta 13 Ro		melt		— -P Addit	ei ionally	/	Ag	xile" N je sing	ger
1				<u> </u>	K	T	T			r	Start o iddle Color	fa	6	Bor 4 Sha bra	aving b	alm		nswe			par 14 Lia 15 "It's					e rural nt to a		00 All	oisy kis baniar pital	
Ð	>	۲ ۲	わ		i –	Ø	*5	≥ .			lualitie	es	6		ndheld		1 26 C	aptiv	'e's			ame"	_						ile drir	
ind at	aast	oiv dif		in in	datai	la hat					Drain- Iearin	a	6		scope dle, pa	rt4 1			shout rlo	1	of (per H Cong			Doing A ripe			02 Si 03 Or	nger S	Snow
	easi	SIX UII				IS Det	ween	pane	яs. ~		hemi	0		5 Gol					louse	» -		0	y chef		age				nging	ten
	7		6	20	00						orste		_		ted ho			ctor E				gasse)			s drav		04 En		
40		27	5	\mathcal{F}^{L}		1	\sim				— Wi ∕iew"	th a	7		ar Wars Icess		129 W		over on, e.		18 Siz		sport		The v	vay s stan		-	e-teas	-
ľ	•	ጎቢ	2	γ		(()	A.		©2		reque	entlv.	7	•	this poi		130 C			0	24 Go		spon		Scrar			ра 08 Sa	inting: In —	5
_ `Y		·A	\mathcal{A}	J	× ح		に		124 Ki		o a ba				anda's				r Nas			ceptal	bly			t sinc		Ob	oispo,	
		0		70		5 2	<u> </u>		ng Fe		Inado				e in sp						29 "By				2010				liforni	
		\Box	3	\searrow_{i}	/		ń		atures		-	/ fruit , part 2		1 Pev 3 Kin	vter me	etal L			l hold		32 Pitl 34 Me				Appo Livy's		1	10 Er ha	velop	IN
		7	入	\mathcal{N}_{r}		\mathfrak{M}		4	Syndi	38 -		, part 2		8 Cer				n nee				closin			Bits ir		1		the sa	ack
		[Y				cate, I		Everyo			beli	ever in				sage,		fetu	JS	0		physi	cs		16 Pu	ıt in si	
1					12				nc, All		vorkei		. ~	Goo				naybe		3	35 Su		odel		Ark c		~		ode	
//	<u></u> _				ΨC		ルレ		rights		Disem Bings	barkec			dle, pa rina de			lorde: ollies			He 36 —		(face		Alexa	inder agan':			ıks, e. rmer l	0
L	-				百	TL	\mathcal{J}		reser			-style	3		Califor			nee					rand,		Cabir				ways	
J	\sim	Ľ.	5		U	K°,	25	2	ved.	44 "	Lister	up!"		7 Buc	ks' ma		а	mas	sage,		for	merly)	80	Milita	ry doc		21 Co	orrida	-
											/aping			8 Car				haybe			37 Bo					n unde			out	of
রা সাল	F HBUC) .č .ins				els 916 10 216					ievice Crafty	brand			lk over j ratio			listory M*A*S	y unit S*H"		ae 38 Ad	la — dition			the st mayb		1		ephen oadkil	
		f'nsi bu										, part 3	3 10	4 Use	es teeth				Jamie		39 12:					ng bin	d 1		cense	
-						-					-	e, as	10		stralian			mall			11 "Eit	ther y	/ou	85	Bonn	's			igsty r	ock
										a	in allo				e: Abb			tream	าร	-		it — '			regior			-	nre	
										1	2	3 '	4	5	6	5 7	7 8	8		9	10	11	12	13		14	15	16	17	18
										19					2	20			21							22				
		YAK	11.7/-				· •				1	1 1																		I I
	ve	σn]				-			0.4											05				
V	Ve		чy	3	JU					23					24											25				
V	ve							J		23 26					24 27								28		29	25	30			
V	ve		Lin					J				21		20			20			24	25	20	28		29		30			
			Lin			tle						31		32		3	33			34	35	36	28		29	25 37	30			
3											39	31		32 40	27	41	33			34 42	35	36	28		29 43		30			
		by	Lin		Γhis	tle				26 38	39				27		33		46		35	36	28	47			30			
	ve 7		Lin			tle		6		26	39		45		27		33		46		35	36	28	47			30			
		by	Lin		Γhis	tle	2			26 38	39				27			49	46		35	36	28	47			30	53	54	55
3	7	by	Lin	da ⁻	This 2	tle 1				26 38 44 48	39				27	41		49	46		35			47	43	37	52	53	54	55
	7	by	Lin	da ⁻	Γhis	tle				26 38 44	39				27	41		49	46		35	36		47		37		53	54	55
3	7 8	by	Lin 8	da ⁻	This 2	tle 1		6		26 38 44 48	39			40	27	41	57	49	46	42	35			47	43	37	52	53	54	55
3	7	by	Lin	da ⁻	This 2	tle 1				26 38 44 48 56			45	40	27	41 53	57		46	42		58	50	47	43	37 51	52	53	54	55
3	7 8	by	Lin 8	da ⁻	This 2	tle 1		6		26 38 44 48	39			40	27	41 53	57		46	42			50	47	43	37 51	52	53	54	55
3	7 8 9	by 9	Lin 8	da ⊺ 5 6	۲his 2 4	tle 1	2	6 3 7		26 38 44 48 56			45	40	27	41 53	57		46	42		58	50	47	43	37 51	52	53	54	55
3	7 8	by 9	Lin 8	da ⁻ 5	This 2	tle 1	2	6		26 38 44 48 56 69 75			45	40	27 27 62 6	41 53	57 6 73	64		42	66	58	50		43	37 51 68	52			
3	7 8 9	by 9	Lin 8 5	da ⊺ 5 6	۲his 2 4	tle 1 5	2	6 3 7		26 38 44 48 56			45	40	27	41 53	57 6 73			42		58	50		43	37 51	52	53		55
3	7 8 9	by 9	Lin 8	da ⊺ 5 6	۲his 2 4	tle 1	2	6 3 7		26 38 44 48 56 69 75			45 72	40	27 62 79	41 53	57 6 73	64 80	76	42	66	58	50	77	43	37 51 68	52			
3	7 8 9	by 9	Lin 8 5	da ⊺ 5 6	۲his 2 4	tle 1 5	2	6 3 7		26 38 44 48 56 69 75 78			45 72	40 61 89	27 62 79	41 53 7	57	64 80	76	65	66	58	50 67 82	77	43	37 51 68	52			
2	7 8 9	by 9	Lin 8 5	da ⊺ 5 6	2 4 1	tle 1 5	2	6 3 7		26 38 44 48 56 69 75 78			45 72	61	27 62 79	41 53 7	57	64 80	76	65	66	58	50	77	43	37 51 68	52			
3 2 1 Place	7 8 9 6	by 9 8 8 4 umber	Line 8 5 6	da 5 6 4	2 4 9 y box	tle 1 5 7 ces in	2 1 5 such	6 3 7 2 a waa		26 38 44 48 56 69 75 78	70		45	40 61 89	27 62 79	41 53 7 90	57	64 80	76	65	66	58	50 67 82 98	77	43	37 51 68	52			
3 2 1 Place	7 8 9 6	by 9 8 8 4 umber ow ac	Line 8 5 6	da 5 6 4	2 4 1 9 y box	stle 1 5 7 res in n dow	2 1 5 such m and	6 3 7 2 a waa		26 38 44 48 56 75 78 88 88	70	71	45	40 61 89	27 62 79 96	41 53 7 90	73 {	64 80	76	65	81	58	50 67 82 98	77	43 59 94	37 51 68	52 60 84	85		
3 2 1 Place	7 8 9 6	by 9 9 8 8 4 umber ow action 11 9-bc	5 6	da 5 6 4 empteach care co	2 4 1 9 y box colum	stle 1 5 7 res in n dow s all c	2 1 5 such m and	6 3 7 2 a waa		26 38 44 48 56 69 75 78 88	70	71	45	40 61 89	27 62 79 96	41 53 7 90	73 {	64 80	76	65	66	58	50 67 82 98	77	43	37 51 68	52	85		
3 2 1 Place	7 8 9 6	by 9 9 8 8 4 umber ow action 11 9-bc	Line 8 5 6	da 5 6 4 empteach care co	2 4 1 9 y box colum	stle 1 5 7 res in n dow s all c	2 1 5 such m and	6 3 7 2 a waa		26 38 44 48 56 75 78 88 88	70	71	45	40 61 89	27 62 79 96	41 53 7 90	73 {	64 80	76	65	81	58	50 67 82 98	77	43 59 94	37 51 68	52 60 84	85		87
3 2 1 Place that e	7 8 9 6	by 9 9 8 8 4 4 umber ow acial 9-bc num	5 6 bers f	6 4 empte each c are co rom o	2 4 9 y box colum ontain ne to	stle 1 5 7 res in n dow s all c nine.	2 1 5 such m and of the	6 3 7 2 a waa		26 38 44 48 56 75 78 88 99 106 111	70	71	45	40 61 89 95	27 27 62 62 79 96 112	41 63 90 107	73 { { { { { { { { { { { { { { { { { { {	64 80 97	76	42 65 92	66 81 108	58	50 67 82 98	93	43 59 94	37 51 68 83 83	52 60 84 110	85	86	87
3 2 1 Place that e	7 8 9 6	by 9 9 8 8 4 umber ow action 11 9-bc	5 6 bers f	6 4 empte each c are co rom o	2 4 9 y box colum ontain ne to	stle 1 5 7 res in n dow s all c nine.	2 1 5 such m and of the	6 3 7 2 a waa		26 38 44 48 56 69 75 78 88 88 99 106	70	71	45	40 61 89	27 27 62 62 79 96 112	41 53 7 90	73 { { { { { { { { { { { { { { { { { { {	64 80 97	76	42 65 92	66 81 108	58	50 67 82 98	93	43 59 94	37 51 68	52 60 84 110	85	86	87
3 2 1 Place that e	7 8 9 6 6 DIFF	by 9 9 8 8 4 4 umber ow ac ill 9-bc num FICU	Line 8 5 6 in the bers fi	da 5 6 4 empteach o are co rom o	This 2 4 1 9 y box colum ontain ne to	tes in n downs all c nine.	2 1 5 such <i>r</i> n ann of the	6 3 7 2 a wa		26 38 44 48 56 75 78 88 99 106 111	70	71	45	40 61 89 95	27 27 62 79 96 112	41 63 90 107	73 { { { { { { { { { { { { { { { { { { {	64 80 97	76	42 65 92	66 81 108	58	50 67 82 98	93	43 59 94	37 51 68 83 83	52 60 84 110	85	86	87
3 2 1 Place that e	7 8 9 6 6 DIFF	by 9 9 8 8 4 4 umber ow act num 9-bc num =ICU	Line 8 5 6 in the bers fi	da 5 6 4 empt each c are cc rom o	This 2 4 1 9 y box colum ne to IS W → Ch	tle 1 5 7 7 7 8 8 8 8 1 7 7 1 7 7 7 1 7 1 7 1 7	2 1 5 such <i>r</i> n ann of the	6 3 7 2 a wa		26 38 44 48 56 75 78 88 88 99 106 111 118	70	71	45	40 61 89 95	27 27 62 62 96 112 	41 53 7 90 107 120	73 { { { { { { { { { { { { { { { { { { {	64 80 97	76	42 65 92	66 81 108	58	50 67 82 98	93	43 59 94	37 51 68 83 83	52 60 84 110	85	86	87

1 Pour drippings on 6 J. Edgar Hoover's org.painter Jamesriddle Jamesfor me" 9 Federal health agcy.9 Blocks up 14 Sailing9 Blocks up 19 Earthy hue58 Bamboozle111 Best Picture of 201210 With9 Blocks up 19 Earthy hue60 "Pride and Prejudice"mo.Beatles song or album11 Bearthy hue 20 Arsenal for weapons61 Fleming triddle118 Top hats' answer12 Start to melt pointer22 Limericks, e.g.61 Fleming triddle120 Riddle's answer13 Poder to champion Stu pointer11 Brand of nail polish22 Limericks, e.g.61 Fleming triddle120 Riddle's answer13 Rod's partner23 Start of a riddle60 Riddle, part 4 telescope120 Riddle's angry shout16 Upper House of Congress26 Drain- clearing wiew"69 Riddle, part 4 telescope127 — Carlo actor Bob17 Celebrity chef Lagasse27 Forster's wiew"76 "Star Wars" princess18 Size up telescope18 Size up telescope21 Rikishi's sport	 45 "Rock and Roll, Hood —" (1974) 46 Amount or jelly or olin 47 Visit casus 49 Smeltery sistication 50 Sammy we 609 home 52 Part of SA 53 — -Pei 54 Additional 55 Polite rura assent to lady 59 Singer Lor 62 Doing the 63 A ripe old 	chie 8 hit) 8 f 9 ves ally 9 stuff ors ASE 9 al 9 al 9 a 10	99 Nois	mbo, e se gait alast M aplin d's ther , to tts irling ile" Ne singe	.g. t ⁄Irs.
1 Pour drippings on BoLTWOF BoLTWOF BoLTWOF1 Pour drippings on G J. Edgar Hoover's org.painter Jamesriddle Jamesfor me" 109 See 10-Down of 20129 Federal health agcy.1 Pour drippings on G J. Edgar Hoover's org.57 Pro photog's S Bamboozle111 Best Picture of 201210 With 109-Across, mo.9 Blocks up 14 Sailing 19 Earthy hue9 Blocks up 19 Earthy hue58 Bamboozle Prejudice"112 Arbor Day no.109-Across, Beatles song or album10 Arsenal for weapons20 Arsenal for ueapons21 Eimericks, e.g.61 Fleming brand118 Top hats' answer12 Start to melt answer22 Limericks, qualities61 Fleming tifferences in details between panels.120 Riddle's angry shout13 Rod's partner10 Group chemicals27 Forster's who created qualities64 Shaving balm brand126 Captive's angry shout16 Upper House of Congress26 Drain- clearing whith a View"69 Riddle, part 4 75 Golden- coated horse127 — Carlo actor Bob actor Bob Lagasse17 Celebrity chef Lagasse21 Rikishi's sport	 —" (1974 46 Amount or jelly or oliv 47 Visit casual 49 Smeltery signal 50 Sammy we 609 home 52 Part of SA 53 — -Pei 54 Additional 55 Polite rural assent to lady 59 Singer Lor 62 Doing the 63 A ripe old 	hit) 8 f 9 ves ally 9 stuff 9 ers 9 ASE 9 ly 9 al 9 a 10	 Hors Hors The Cha Rod part Not, Scol Not, Scol White Cha Generation of the second se	se gait a last M aplin d's tner , to ots irling ile" Ne a singe	t Ars.
Hoover's org. 9 Blocks up 14 Sailing 19 Earthy hue 20 Arsenal for weapons 21 Limericks, 61 Fleming 112 Arbor Day 112 Arbor Day 112 Arbor Day 113 Poker 113 Poker 114 Sailing 115 "Ticklish" doll 12 Start to melt 12 Start to melt 13 Rod's 13 Rod's 13 Rod's 14 Liable 15 "It's a 16 Upper House 16 Upper House 17 Celebrity chef 17 Celebrity chef 18 Size up 18 Size up 18 Size up 18 Size up 18 Size up 18 Size up 18 Size up 13 Rod's 14 Liable 15 "It's a 16 Upper House 17 Celebrity chef 18 Size up 18 Size up 21 Rikishi's sport	 46 Amount or jelly or oliv 47 Visit casual 49 Smeltery signature 50 Sammy we 609 home 52 Part of SA 53 — -Pei 54 Additional 55 Polite rura assent to lady 59 Singer Lor 62 Doing the 63 A ripe old 	f 9 ves ally 9 stuff ors ASE 9 ASE 9 ly 9 ly 9 al 9 al 10	91 The Cha 92 Rod parts 93 Not, Scot 94 Whi 96 "Exil Age 99 Nois	e last M aplin d's tner , to ots irling ile" Ne e singe	Ars.
Hoover's org. 9 Blocks up 14 Sailing 19 Earthy hue 20 Arsenal for weapons 21 Limericks, 61 Fleming 112 Arbor Day 112 Arbor Day 112 Arbor Day 113 Poker 113 Poker 114 Sailing 115 "Ticklish" doll 12 Start to melt 12 Start to melt 13 Rod's 13 Rod's 13 Rod's 14 Liable 15 "It's a 16 Upper House 16 Upper House 17 Celebrity chef 17 Celebrity chef 18 Size up 18 Size up 18 Size up 18 Size up 18 Size up 18 Size up 18 Size up 13 Rod's 14 Liable 15 "It's a 16 Upper House 17 Celebrity chef 18 Size up 18 Size up 21 Rikishi's sport	jelly or olin 47 Visit casua 49 Smeltery 5 50 Sammy w 609 home 52 Part of SA 53 — -Pei 54 Additional 55 Polite rura assent to lady 59 Singer Lo 62 Doing the 63 A ripe old	ves ally 9 stuff ith 9 ers 9 ASE 9 ly 9 al 9 a 10	Cha parti 93 Not, Scot 94 Whi 96 "Exil Age 99 Nois	aplin d's tner , to ots irling ile" Ne e singe	
 9 Blocks up 14 Sailing 19 Earthy hue 20 Arsenal for weapons 22 Limericks, e.g. 33 Start of a riddle 42 Start of a riddle 54 Bamboozle 0 "Pride and yenifer 55 Bamboozle 0 "Pride and yenifer 112 Arbor Day mo. 113 Poker or album 11 Brand of nail polish 12 Start to melt 12 Start to melt 13 Rod's partner 14 Liable 15 Color qualities 26 Drain- clearing chemicals 27 Forster's "- With a View" 9 Blocks up 14 Sailing 9 Blocks up 14 Sailing 9 Blocks up 14 Sailing 58 Bamboozle 0 "Pride and yenifer 112 Arbor Day mo. 113 Poker or album 11 Brand of nail polish 12 Start to melt 13 Rod's partner 14 Liable 15 "It's a angry shout telescope coated horse 76 "Star Wars" princess 120 Walk over 130 Crimson, e.g. 13 Rod's partner 14 Liable 15 "It's a shame" 16 Upper House of Congress 17 Celebrity chef Lagasse 18 Size up 18 Size up 11 Brand of nail polish 12 Start to melt 13 Rod's 14 Liable 15 "It's a 16 Upper House 17 Celebrity chef 18 Size up 18 Size up 18 Size up 11 Brand of nail polish 12 Start to melt 13 Rod's 14 Liable 15 "It's a 16 Upper House 17 Celebrity chef 18 Size up 18 Size up 11 Brand of nail 14 Liable 15 "It's a 16 Upper House 17 Celebrity chef 18 Size up 18 Size up 11 Brand of nail 12 Start to melt 13 Rod's 14 Liable 15 "It's a 16 Upper House 17 Celebrity chef 18 Size up 18 Size up 19 Rikishi's sport 	 47 Visit casual 49 Smeltery s 50 Sammy w 609 home 52 Part of SA 53 — -Pei 54 Additional 55 Polite rura assent to lady 59 Singer Lor 62 Doing the 63 A ripe old 	ally 9 stuff rith 9 ers ASE 9 NSE 9 ly al 9 al 10	92 Rod parts 93 Not, Scot 94 Whi 96 "Exil Age 99 Nois	d's tner , to ots irling ile" Ne e singe	w.
14 Sailing 19 Earthy hue60 "Pride and Prejudice"mo.Beatles song or album14 Sailing 19 Earthy hue19 Earthy hue113 Poker actress113 Poker champion Stu Jennifer113 Poker actressor album11 Brand of nail polish22 Limericks, e.g.61 Fleming who created Bond118 Top hats' go-withs12 Start to melt23 Start of a riddle64 Shaving balm brandanswer telescope14 Liable25 Color qualities67 Handheld telescope125 Old TV parts angry shout16 Upper House of Congress16 Upper House of Congress75 Golden- telescope128 "Full House" actor Bob17 Celebrity chef Lagasse17 Celebrity chef Lagasse76 "Star Wars" princess129 Walk over 130 Crimson, e.g.18 Size up 21 Rikishi's sport	 49 Smeltery s 50 Sammy w 609 home 52 Part of SA 53 — -Pei 54 Additional 55 Polite rura assent to lady 59 Singer Lor 62 Doing the 63 A ripe old 	stuff rith 9 ASE 9 NSE 9 Ily al 9 al 9 a 10	parti 93 Not, Scot 94 Whi 96 "Exil Age 99 Nois	tner , to ots irling ile" Ne e singe	w.
20 Arsenal for weaponsactress umber of timericks, e.g.champion Stu umber of point11 Brand of nail polish22 Limericks, e.g.21 Limericks, e.g.11 Fleming who created Bond115 "Ticklish" doll 118 Top hats' answer11 Brand of nail polish23 Start of a riddle23 Start of a riddle120 Riddle's Bond120 Riddle's answer14 Liable25 Color qualities64 Shaving balm brandanswer telescope14 Liable26 Drain- chemicals67 Handheld telescope126 Captive's angry shout16 Upper House of Congress16 Upper House of Congress75 Golden- telescope128 "Full House" actor Bob17 Celebrity chef Lagasse17 Celebrity chef Lagasse18 Size up telescope18 Size up18 Size up18 Size upView"princess130 Crimson, e.g.18 Size up	609 home 52 Part of SA 53 — -Pei 54 Additional 55 Polite rura assent to lady 59 Singer Lo 62 Doing the 63 A ripe old	ers ASE 9 9 1y al 9 a 10	Scot 94 Whi 96 "Exil Age 99 Nois	ots irling ile" Ne singe	M
weaponsJennifer115 "Ticklish" dollpolish22 Limericks, e.g.e.g.118 Top hats' go-withs12 Start to melt23 Start of a riddlee.g.Bond120 Riddle's answerpartner25 Color qualities64 Shaving balm brandanswer14 Liable25 Color qualities67 Handheld126 Captive's angry shout16 Upper House of Congress26 Drain- clearing wownclearing chemicals69 Riddle, part 4 answer127 — Carlo actor Bob16 Upper House of Congress27 Forster's wwwn"- With a View"76 "Star Wars" princess129 Walk over actor Bob18 Size up 21 Rikishi's sport	 52 Part of SA 53 — -Pei 54 Additional 55 Polite rura assent to lady 59 Singer Loi 62 Doing the 63 A ripe old 	ASE 9 9 1y al 9 a 10	94 Whi 96 "Exil Age 99 Nois	irling ile" Ne e singe	M
22 Limericks, e.g.61 Fleming who created118 Top hats' go-withs12 Start to melt33 Start of a riddlee.g.33 Start of a riddleBond120 Riddle's answer14 Liable35 Color qualities61 Fleming who createdmaswer14 Liable35 Color qualities61 Fleming riddle120 Riddle's brandmaswer14 Liable35 Color qualities61 Fleming who createdmaswer14 Liable35 Color qualities61 Fleming riddle120 Riddle's answermaswer14 Liable35 Color qualities61 Fleming brand120 Riddle's answermaswer14 Liable36 Drain- clearing chemicals62 Drain- clearing chemicals69 Riddle, part 4127 — Carlo actor Bob16 Upper House of Congress37 Forster's "— With a View"75 Golden- princess128 "Full House" actor Bob17 Celebrity chef Lagasse30 Crimson, e.g.21 Rikishi's sport	 53 — -Pei 54 Additional 55 Polite rura assent to lady 59 Singer Lor 62 Doing the 63 A ripe old 	9 al 9 a 10	96 "Exil Age 99 Nois	ile" Ne singe	w
e.g. who created go-withs 13 Rod's partner 14 Liable 15 Color qualities 15 Color qualities 16 Upper House of Congress 17 Celebrity chef Lagasse 18 Size up 18 Size up 19 Walk over 10 Crimson, e.g. 20 View" princess 13 Rod's partner 14 Liable 15 'It's a shame" 16 Upper House of Congress 17 Celebrity chef Lagasse 18 Size up 18 Size up 19 Riddle, part 4 10 Crimson, e.g. 21 Rikishi's sport	 54 Additional 55 Polite rura assent to lady 59 Singer Lot 62 Doing the 63 A ripe old 	ly al 9 a 10	Age 99 Nois	e singe	w
23 Start of a riddleBond120 Riddle's answerpartner25 Color qualities5-425 Color qualities64 Shaving balm brandanswer14 Liable25 Color qualities67 Handheld126 Captive's angry shout15 "It's a shame"shame"26 Drain- clearing chemicals69 Riddle, part 4127 — Carlo coated horse16 Upper House of Congress17 Celebrity chef Lagasse27 Forster's View"76 "Star Wars" princess129 Walk over 130 Crimson, e.g.18 Size up 21 Rikishi's sport	 55 Polite rura assent to lady 59 Singer Lot 62 Doing the 63 A ripe old 	al 9 a 10	99 Nois	0	
riddle64 Shaving balm brandanswer14 Liable25 Color qualities545454125 Old TV parts15 "It's a shame"16 Upper House clearing chemicals67 Handheld telescope126 Captive's angry shout16 Upper House of Congress17 Celebrity chef Lagasse18 Size up View"76 "Star Wars" princess129 Walk over 130 Crimson, e.g.18 Size up 21 Rikishi's sport	assent to lady 59 Singer Lo 62 Doing the 63 A ripe old	a 10		SV KISS	
25 Color qualitiesbrand125 Old TV parts15 "It's a shame"1ifferences in details between panels.26 Drain- clearing chemicals27 Forster's "— With a View"67 Handheld telescope126 Captive's angry shout15 "It's a shame"27 Forster's View"75 Golden- princess128 "Full House" tagasse17 Celebrity chef Lagasse28 Full House view"129 Walk over princess18 Size up tagasse	59 Singer Lo 62 Doing the 63 A ripe old		JU AIDe	anian	
26 Drain- clearing chemicals26 Drain- clearing chemicalstelescopeangry shout16 Upper House of Congress1000000000000000000000000000000000000	62 Doing the 63 A ripe old	مد در م	capi		
Ifferences in details between panels.clearing chemicals69 Riddle, part 4127 — Carloof Congress100 Congress128 "Full House"17 Celebrity chef Lagasse110 Congress129 Walk over18 Size up120 Crimson, e.g.120 Crimson, e.g.12 Rikishi's sport	63 A ripe old				
chemicals chemicals control for the second s	•				ow
27 Forster's coated horse actor Bob Lagasse "— With a 76 "Star Wars" 129 Walk over 18 Size up View" princess 130 Crimson, e.g. 21 Rikishi's sport			03 One	e Iging te	20
"— With a 76 "Star Wars" 129 Walk over 18 Size up View" princess 130 Crimson, e.g. 21 Rikishi's sport	age 65 Sports dra	w 10	04 Emb	• •	311
View" princess 130 Crimson, e.g. 21 Rikishi's sport	66 The way		07 Eye		ng
	things star	nd	pair	ntings	0
	68 Scrams		08 San		
	69 Tablet sind	се	Obis		
30 Unadorned 79 Side in sports 29 "Bye 4 now" 31 Brandy fruit 81 Pewter metal DOWN 32 Pithy saying	2010 70 Appoint	44	Cali 10 Env	ifornia velop ir	
	70 Appoint 71 Livy's 552		haze		
	72 Bits in		14 In th		k
40 Everyday believer in a massage, fetus	physics		16 Put		
	73 Ark crafter		moc		
	74 Alexander		17 Yak	. 0	
43 Sings 95 Marina del collies, e.g. 36 — Olay (face	of Reagar Cabinet	r's 11	19 Forr		
Alpine-style —, California 4 In need of cream brand, 44 "Listen up!" 97 Bucks' mates a massage, formerly)	80 Military do	nc 12	21 Cori	vays je rida	<i>н</i>
	82 Match und		shou		
history unit de la — ابتهابود و Pousitie brand 99 Walk over 5 History unit de la —	the stars,		22 Step		of
uəəəəə səqəsə a baba səqual solutionally (103 Trig ratio 104 A*S*H" 38 Additionally	maybe			adkill"	
48 Riddle, part 3 104 Uses teeth actor Jamie 39 12:00 p.m.	84 Hooting bi		23 Ince		
	85 Bonn's	12	24 Ang		зк
	region	· · · ·	gen		
1 2 3 4 5 6 7 8 9 10 11 12 13	3 14	15	16 1	17 1	8
	22	+ +	┝──┼	—	
	~~		1		
xly SUDOKU 19 20 21 1 23 24 24 21 21 21	25				
y Linda Thistle	29	30	1		
		┩──┤	í I		_
	137		┝──┼		
31 32 33 34 35 36	37			-+	
8 1 38 39 40 41 41 42 4	43				
8 1 38 39 40 41 42	43				
	43				
8 1 38 39 40 41 42 44 44 45 46 46 44	43		50		
8 1 38 39 40 41 42	43	52	53 5	54 5	55
8 1 38 39 40 41 42 42 2 6 44 45 44 45 46 46 44 5 2 6 48 5 5 49 50 50	43	52	53 5	54 5	5
8 1 38 39 40 41 42 42 44 5 2 6 44 45 1 46 1 46 44 45 6 44 45 1 49 1 50 50 50 6 56 1 1 1 57 1 58 58 1	43 7 59 59		53 5	54 5	5
8 1 38 39 40 41 42 6 44 45 6 44 45 6 46 6 6 5 2 6 44 45 6 49 6 50 50 56 6 56 6 6 6 6 6 6 6 6 6 56 6	43 7 51		53 5	54 5	5
8 1 38 39 40 41 41 42 42 44 45 1 5 2 6 44 45 1 1 46 1 1 42 1 44 45 1	43 7 59 59		53 5	54 5	-5
8 1 38 39 40 41 42 42 44 45 5 2 6 44 45 1 44 45 1 46 1 47 44 45 1 1 46 1 50 50 5 4 5 1 1 58 50 58 50 56 56 1 1 1 1 1 58 58 56 61 62 63 64 65 66 67 67	43 7 59 59		53 5	54 5	5
8 1	43 7 59 68		53 5	54 5	.5
8 1 1 38 39 40 41 41 42 42 44 44 45 41 41 44 42 44 44 45 44 41 41 44 44 45 44 45 44 45 44 45 44 45 44 45 44 45 44 45 44 45 44 45 46	43 7 59 68		53 5	54 5	5
8 1 1 38 39 40 41 41 42 42 44 44 45 41 41 46 1 1 44 44 45 1 1 46 1 1 44 44 1 45 1 1 46 1 1 50 44 1 45 1 1 49 1 1 50 50 50 50 56 1 1 56 1 1 1 56 1 1 1 56 1 1 1 56 1 1 1 56 1 1 1 56 1 1 1 56 1 1 1 56 1 1 1 1 56 1 <td>43 7 59 68</td> <td>60</td> <td></td> <td>54 5</td> <td></td>	43 7 59 68	60		54 5	
8 1 1 38 39 40 41 41 42 42 44 44 45 40 41 41 42 42 44 44 45 44 46 45 50 46 46 45 50 46 45 56 66 67 46 45 66 67 46 46 56 66 67 46	43 7 59 59 68 7 83	60			
8 1 1 38 39 40 41 1 42 1 44 45 5 2 6 44 45 1 1 46 1 1 44 48 1 1 1 48 1 1 1 46 1 1 50 5 4 5 1 1 1 1 1 1 58 1 56 1 3 3 1 7 1 57 1 1 1 58 1 1 1 58 1 <t< td=""><td>43 7 59 59 68 7 83</td><td>60</td><td></td><td></td><td></td></t<>	43 7 59 59 68 7 83	60			
8 1 1 38 39 40 41 50 42 5 5 5 2 6 44 45 5 49 5 56 56 56 56 56 57 57 58 58 56 56 56 56 56 56 56 56 56 56 66 67 58 66 67 58 61 62 63 64 65 66 67 67 69 70 71 72 57 57 56 58 67 61 62 63 64 65 66 67 67 69 70 71 72 57 57 56 56 67 67 69 70 71 72 57 57 56 66 67 7 74 56 66 67 7 74 67 7 74 74 74 7 74 74 74 74 74 74 74 74 74 74 74	43 7 59 59 68 7 83	60			
8 1 38 39 40 41 44 42 5 44 45 5 46 5 5 46 5 6 6 6 6 6 6 6 6 6 6 7 5 5 5 5 6 6 6 7 7 5 5 5 6 6 7 7 7 7 7 7 7 7 7 <td< td=""><td>43 7 59 59 68 7 83</td><td>60</td><td></td><td></td><td></td></td<>	43 7 59 59 68 7 83	60			
8 1 1 38 39 40 41 6 42 6 44 5 2 6 44 45 1 1 46 1 1 44 5 4 5 56 1 2 56 1 56 1 56 1 56 1 58 1 58 1 58 1 58 1 56 1 1 77 58 1 58 1 56 1 71 72 1 73 1 1 74 1 77 6 7 78 1 79 80 91 92 1 98 98 99 90 91 92 1 98 98 99 90 91 92 1 98 98 99 100 101 102 103 104 104 104 104 104 104 104 104 104 104 104 104 104 104 104 104 104 <	43 7 59 59 68 7 83	60			
8 1 1 2 6 5 2 6 5 33 39 45 1 49 1 50 50 5 2 6 56 2 6 56 1 7 61 62 63 64 65 66 67 67 6 1 7 7 61 62 63 64 65 66 67 7 6 7 7 88 9 9 71 72 9 73 9 81 82 7 4 1 2 9 5 9 101 102 9	43 7 51 59 68 7 68 7 83 3 94 94 94	60 84	85 8		
8 1 1 2 6 5 2 6 5 2 6 5 2 6 6 1 7 6 7 7 7 9 5 9 9 9 10 10 9 9 9 9 10 10 102 103 91 92 98	43 7 59 59 68 7 83	60	85 8		
8 1 38 39 40 41 a 42 a a 42 5 2 6 2 6 56 a	43 7 51 59 68 7 68 7 83 3 94 109 109	60 84 110	85 8	86 8	
8 1	43 7 51 59 68 7 68 7 83 3 94 94 94	60 84	85 8		
8 1	43 7 51 59 68 7 68 7 83 3 94 109 109	60 84 110 115	85 8	86 8	
8 1 1 2 6 1 1 5 2 6 5 3 3 3 3 1 1 1 1 1 1 1 6 4 5 2 6 2 6 5 5 5 5 5 5 5 5 5 5 5 5 5 5 6 1 7 61 62 63 64 65 66 67 6 6 7 7 6 7 7 8 7 7 8 7	43 7 51 59 68 7 68 7 83 3 94 109 124	60 84 110 115	85 8	86 8	
8 1 1 2 6 5 2 4 5 5 33 6 1 7 6 7 9 5 9 5 99 100 101 102 99 100 101 102 106 107 108 104 111 111 112 103 104 111 111 112 112 113 1	43 7 51 59 51 59 68 7 68 7 83 3 94 109 1 14 109	60 84 110 115	85 8	86 8	37
8 1 1 2 6 5 2 6 5 3 3 6 1 7 6 7 6 7 6 7 7 9 5 9 9 5 9 9 9 9 9 101 102 103 9 9 9 9 104 104 104 103 9 104 104 104 104 104 104 104 104 104 104 104 104 105 104	43 7 51 59 51 59 68 7 68 7 83 3 94 109 114 124 124	60 84 110 115	85 8	86 8	
8 1 1 38 39 40 41 2 42 1 1 1 2 6 44 45 1 <td< td=""><td>43 7 51 59 68 7 68 7 83 3 94 109 124</td><td>60 84 110 115</td><td>85 8</td><td>86 8</td><td></td></td<>	43 7 51 59 68 7 68 7 83 3 94 109 124	60 84 110 115	85 8	86 8	

_	L
106	End of the
	riddle
109	See 10-Down
111	Best Picture
	of 2012
112	Arbor Day
	mo.
113	Poker
	champion Stu
115	"Ticklish" doll
118	Top hats'
	go-withs
120	Riddle's
	answer
125	Old TV parts
126	Captive's
	angry shout
	— Carlo
128	"Full House"
	actor Bob
100	Malle accase

'No more	45
or me"	
Federal	
nealth agcy.	46
Nith	
109-Across,	47
Beatles song	49
or album	50
Brand of nail	
oolish	52
Start to melt	53
Rod's	54
oartner	55
_iable	
ʻlt's a	
shame"	59
Jpper House	62
of Congress	63 /
Celebrity chef	
adassé	65 3

Roll, Hoochie
—" (1974 hit)
46 Amount of
jelly or olives
47 Visit casually
49 Smeltery stuff
50 Sammy with
609 homers
52 Part of SASE
53 — -Pei
54 Additionally
55 Polite rural
assent to a
lady
59 Singer Lovett
62 Doing the job
63 A ripe old
age
65 Sports draw
66 The way

QUALITY CIIMON Croceriord COUNTEREITING

Puzzle Answers Page 2



"DUNDON" **RED ASH COAL**

December 1957

Elk River Coal and Lumber Company's **Annual Contribution To Community**

The people who think alike



View the 53 ft. "native soil" Christmas Tree brought to life with 725 lights. Crowned with the "Star of Bethlehem" and erected in the park immediately in front of the new Community Building recently opened to the public. This is but one of the many contributions made to the community by the Company through its Vice President In-Charge of Operations, H. L. Beattie. It will spread its Cheer until the day after New Years. The photo is by courtesy of The Clay Messenger.

WIDEN WOMAN'S CLUB TESTED RECIPE FROZEN SALAD

Snazzy Saw Sharpener Puts Wicked Teeth On Band Saws

Where all think alike, no one

thinks very much.



One of the skilled workmanship jobs at the Swandale Mill of the Elk River Coal and Lumber Company is this swiftly whirling whetstone designed to do with a delicate touch the job of keeping the big, eight foot band saws in razor-sharp condition.

Assistant superintendent Noble Conner said that this same type filing machine, a Covell-Hänchett product, has been in use at the mill since it opened in April 1920, with Clarence Baker as the saw filer. C. F. Hildebrand is the present filer and has been on this job since June 7, 1949.

Other filers who worked at the same job include, Wakeman Rader, Charlie Centers and T. I. Beam.

Fire "Squirtnik" Clever Piece Of Equipment

One of the resourcoful gestures made by members of the Widen Volunteer Fire Department is the above photo of the 1950 Jeep donated by the Elk River Coal and Lumber Company to the department which promptly converted it. into the useful and swift moving vehicle that it is.

It is equipped with



a Worthington 200 gallon per minute pump, 200 ft of 11/2 inch hose, 4 hand extinguishers, a pick-axe-shovel-bar combination, a 16 ft ladder, 20 ft of 3 inch suction hose, and a first aid chest.

Members of the department and their respective duties, according to Chief Jerle Hamrick, include: Robert Manning, assistant chief; Larry Kitzmiller and Eugene Frame, pumper truck drivers; Paul Johnson, ambulance driver; Bert Hickman, fireman.

A threesome which has rendered yeoman service at fires and many ublic affairs, is the Fire Police unit consisting o

-3oz. Pkgs Cream Cheese

1 cup Mayonnaise

1 cup Heavy Cream Whipped

1/2 Cup red Maraschino Cherries guartered

16 Cup green Maraschino Cherries quartered

1 No. 2 (2½ cups) crushed Pincapple drained

2½ Cups dried marshmellows (about 24)

Combine Choese & Mayonnaise, blend until smooth Fold in whipped cream, fruit and Marshmallows. Pour into 1 gt. refrigerator tray, Freeze firm, Serves 8 to 10,

-Submitted by Hazel Baughman, President, Widen Woman's Club.



John G. Hubbard, DDS, PLL

John G. Hubbard, DDS • R. Brooks Legg, Jr., DDS Honor graduates of West Virginia University School of Dentistry Over 60 Years Combined Clinical Experience

SERVICES:

 Cosmetic Dentistry
 Pediatric Dentistry
 Extractions • Oral Cancer Examinations • Porcelain Veneers/Crowns/Bridges • Root Canal Therapy • Implants/Implant retained Dentures & Crowns Nitrous Oxide Sedation
 Bleaching

DISCOUNTS: Veterans 10% • Senior Citizens 10% • Private Pay Patients With No Dental Insurance 10%

ч.,i

Preferred providers for Mountain State Blue Cross/Blue Shield, Delta Dental, MetLife, United Concordia, 4 Most, CHIPS, WV Pre-employment Program, Adults & Child Medicaid.

Ve love kids

We have over 100,000

pediatric visits (children 12 and under)

HOURS: Monday thru Friday 8 am - 4 pm 63 Carr Street • Clay, WV 25043 304-587-4232 • johnghubbarddds@gmail.com "We Treat Others As We Like To Be Treated Ourselves." - Matthew 7:12

Houghton, Robert Thompson and Chilton Wilson.

The board of directors includes: H L. Benttie, president; E. R. Ketchka, secretary; John L. Henley, treasurer; Scott Williams, Robert Manning and Jerle Hamrick, committee. Plans are now under way to complete the interior of the 11/2 story building housing the fire equipment, and hold regular weekly meetings of the membership there for skull practice, drills, and open discussion of methods and manner of fire fighting.



SERIOUS ONLY REPLY. Call (704) 602-3035 ask for Accounting Dept.

AMERICAN

LOB HOMES & CABINS

Windows, Doors, and Realing not included

(the notice addition from and optime Costers).

NO THE UNIT TOR ALTYLKY

NOTICE OF ELECTION FOR SCHOOL BOARD EXCESS LEVY ISSUE TO BE HELD ON MAY 14, 2024

TO THE VOTERS OF CLAY COUNTY

PLEASE TAKE NOTICE: That at a duly held meeting, The Board of Education of the County of Clay adopted and entered of record the following Excess Levy Order:

ORDER

After full consideration thereof, The Board of Education of the County of Clay [West Virginia] (the "Board"), being of the opinion that the levies for current expenses authorized by Article 8, Chapter 11 of the Code of West Virginia, 1931, as amended (the "Code"), will not provide sufficient funds for the payment of general current expenses of schools in Clay County, West Virginia, including expenditures for the purposes hereinafter stated, during the fiscal years beginning July 1, 2024, July 1, 2025, July 1, 2026, July 1, 2027, and July 1, 2028, and having ascertained that the approximate average amounts hereinafter shown in excess of the amounts raised by regular levies will be needed by the Board, subject to variations from year to year, during each of said five (5) fiscal years, and that the question of increase of such levies should be submitted to the voters of Clay County at a primary election to be held on May 14, 2024, in accordance with applicable law, it is hereby ORDERED and DECLARED that:

1. The purposes for which additional funds are needed dining the term of this five year levy, and the approximate average annual amount for such purposes after due allowances for discounts, delinquencies, exonerations, uncollected taxes and shrinkage, subject to variation from year to year as set forth herein, are as follows:

as follows:		exonerations,
PURPOSES FOR WHICH ADDITIONAL FUNDS ARE NEEDED	AVERAGE ANNUAL AMOUNT <u>FOR EACH PURPOSE</u>	are as follows
School Health, Safety, and Security, including but not limited	\$387,791	
 to the following: Employment of two school security officers (one to service Clay High School and Clay Middle School and one to service Clay Elementary and Big Otter Elementary); Installation of safe school entrances for Big Otter Elementary School, Clay Elementary School, and Clay Middle School; Intruder locksets for all classroom doors; and panic alert systems; Surveillance and communication upgrades, including security cameras and telephone and intercom systems; and/or Accident and liability insurance. 		School Hea to the follow • Employ Clay H service • Installa Elemen Middle • Intrude system • Surveil security
 Extra-Curricular and Co-Curricular Programs and Transportation, including but not limited to the following: Maintain activity buses for August for fall sports and extracurricular activities, along main routes, to transport students for practices, competitions, and educational field trips. Pay for buses to transport students to afterschool football, baseball, track and cross-country practice to Maysel Park and to Dundon; Alleviate expenses incurred for national competitions by qualifying teams; Pay for travel for Clay Middle School and Clay High School bands, chorus, choir and the arts to competitions; and/or Offer free admittance for students, employees of Clay County Board of Education, and residents of Clay County with a school issued pass to attend regular home sporting events. 	\$88,640	 Accident Extra-Curr Transporta Maintate extracue student Pay for basebal to Dunc Allevia qualify: Pay for bands, or Offer fr Board of a school
 Maintenance, Repair, and Improvement of School Buildings, Playgrounds, and Athletic Facilities, including but not limited to the following: Playground equipment at Clay Elementary School; Outdoor basketball court at Big Otter Elementary; Cost to improve and maintain athletic facilities including but not limited to: Funding source to turf Bradley Field; and/or Improvements required by local, state, and federal agencies to ensure the safe and efficient operation of facilities; Pay for repair and replacement of instruments for Clay Middle School and Clay High School bands; and/or Custodial and maintenance supplies and equipment. 	\$177,279	Maintenan Playground the followin • Playgrou • Outdoo • Cost to not limi • Fundi • Impro to ensu • Pay for Middle
 Support Student-Related Community Organizations and Agencies, including the following: Maintain and keep the Clay Pool open, purchase of pool supplies, chemicals, water, sewage, maintenance and utilities; Pay for water and electricity for Maysel Park usage for Clay High School baseball, Clay Middle School baseball, Clay County Youth baseball and Clay County Youth Football; Clay County Health Department; Clay County WVU Extension Office (4-H); and Clay County Public Library. 	\$66,480	Custodi Support St Agencies, in Maintai supplie Pay for High So County Clay Co Clay Co
 Free Textbooks and Workbooks (including digital and electronic equivalents) for all students in preschool through twelfth grade, including but not limited to the following: Required textbooks and tuition for Advanced Placement and dual credit courses at Clay High School; Required textbooks for grades PreK-12; Software to facilitate virtual school instruction and/or Software and licenses for supplemental programs. 	\$110,799	Clay Co Free Textbo equivalents including bo Require dual cre Require Software Softwa
 Instructional Supplies, Materials and Equipment for the classroom teachers and students, including but not limited to the following: Copiers, toner, paper, and contacts to service copy machines; Replacement of iPads, laptops, mobile computer labs, and printers; and/or Other electronic equipment for all students as needed. 	\$110,799	Softwar Instruction teachers and Copiers Replace

11. That notice calling such election shall be given by the publication of this Order for said election in the *Clay County Free Press*, a newspaper of general circulation in the Clay County School District, as qualified by the West Virginia Secretary of State. All the provisions of the laws concerning primary elections shall apply as far as they are practicable.

12. The official ballot to be used in the election herein provided shall be in form as follows:

FORM OF BALLOT

OFFICIAL BALLOT

Special Levy Election to Authorize Additional Levies According to the Order of The Board of Education of the County of Clay Adopted and Entered on January 23, 2024

Special election to authorize additional levies (the "Excess Levy") for the fiscal years beginning July 1, 2024, July 1, 2025, July 1, 2026, July 1, 2027, and July 1, 2028, in the approximate average amount of \$1,107,988, annually, for the purpose of the payment of the general current expenses of The Board of Education of the County of Clay (the "Board"), including for the purposes hereinafter set forth; all according to the Order of the Board entered on the 23rd day of January 2024, and as more particularly described below.

The purposes for which additional funds are needed dining the term of this five year levy, and the approximate average annual amount for such purposes after due allowances for discounts, delinquencies, exonerations, uncollected taxes and shrinkage, subject to variation from year to year as set forth herein, are as follows:

PURPOSES FOR WHICH <u>ADDITIONAL FUNDS ARE NEEDED</u>	AVERAGE ANNUAL AMOUNT <u>FOR EACH PURPOSE</u>
School Health, Safety, and Security, including but not limited	\$387,791
to the following:	
 Employment of two school security officers (one to service 	
Clay High School and Clay Middle School and one to	
service Clay Elementary and Big Otter Elementary);	
 Installation of safe school entrances for Big Otter 	
Elementary School, Clay Elementary School, and Clay	
Middle School;	
Intruder locksets for all classroom doors; and panic alert	
systems;	
Surveillance and communication upgrades, including	
security cameras and telephone and intercom systems; and/or	
Accident and liability insurance.	
Extra-Curricular and Co-Curricular Programs and	\$88,640
Transportation, including but not limited to the following:	
 Maintain activity buses for August for fall sports and 	
extracurricular activities, along main routes, to transport	
students for practices, competitions, and educational field trips.	
• Pay for buses to transport students to afterschool football,	
baseball, track and cross-country practice to Maysel Park and	
to Dundon;	
Alleviate expenses incurred for national competitions by	
qualifying teams;Pay for travel for Clay Middle School and Clay High School	
• Pay for travel for Clay Middle School and Clay High School bands, chorus, choir and the arts to competitions; and/or	
 Offer free admittance for students, employees of Clay County 	
Board of Education, and residents of Clay County with	
a school issued pass to attend regular home sporting events.	
Maintenance, Repair, and Improvement of School Buildings, Playmounds, and Athlatia Facilities including but not limited to	\$177.270
Playgrounds, and Athletic Facilities , including but not limited to the following:	\$177,279
 Playground equipment at Clay Elementary School; 	
 Outdoor basketball court at Big Otter Elementary; 	
 Cost to improve and maintain athletic facilities including but 	
not limited to:	
- Funding source to turf Bradley Field; and/or	
- Improvements required by local, state, and federal agencies	
to ensure the safe and efficient operation of facilities;	
• Pay for repair and replacement of instruments for Clay	
Middle School and Clay High School bands; and/or	
 Custodial and maintenance supplies and equipment. 	
Support Student-Related Community Organizations and	\$66,480
Agencies, including the following:	\$00,700
 Maintain and keep the Clay Pool open, purchase of pool 	
supplies, chemicals, water, sewage, maintenance and utilities;	
 Pay for water and electricity for Maysel Park usage for Clay 	
High School baseball, Clay Middle School baseball, Clay	
County Youth baseball and Clay County Youth Football;	
Clay County Health Department;	
Clay County WVU Extension Office (4-H); and	
Clay County Public Library.	
Free Textbooks and Workbooks (including digital and electronic	\$110,799
equivalents) for all students in preschool through twelfth grade,	<i>Q110,777</i>
including but not limited to the following:	
 Required textbooks and tuition for Advanced Placement and 	
dual credit courses at Clay High School;	
 Required textbooks for grades PreK-12; 	
 Software to facilitate virtual school instruction and/or 	
 Software and licenses for supplemental programs. 	
	\$110.700
Instructional Supplies, Materials and Equipment for the classroom teachers and students, including but not limited to the following:	\$110,799
teachers and students, including but not limited to the following:	
 Copiers, toner, paper, and contacts to service copy machines; Replacement of iPads, laptons, mobile computer labs, and 	
• Replacement of iPads, laptops, mobile computer labs, and	

billowing: • Constructing new facilities; • Constructing and major improvements to existing facilities; and/or • A contingency fund for inflation and other unforeseen costs. Contracted Services , including but not limited to the following: • Speech, occupational, and physical therapy services for special and qualifying students; • Required inspections; • Maintenance and Pest control; • Random drug testing and background checks; and/or • Legal services.	.107.988
 billowing: Constructing new facilities; Remodeling and major improvements to existing facilities; and/or A contingency fund for inflation and other unforeseen costs. 	300,0 1 0
ollowing:	\$88,640
stablishment of a Daymonent Improvement Fund to allow for the	\$77,560

As noted above, the amounts set forth above are the anticipated average annual amounts for each purpose. If any item in the above-stated purposes is declared unconstitutional or invalid due to judicial or legislative action, then any affected funds will be distributed among the remaining constitutional and valid itemized purposes.

2. The total amount necessary to carry out the above purposes over five fiscal years, after making reasonable allowances for discounts, delinquencies, exonerations, uncollected taxes and shrinkage, is \$5,539,940 or the average sum of \$1,107,988 annually. The actual amounts budgeted, as well as the amounts spent, for each purpose and in aggregate, likely will vary from one fiscal year to the next depending on the realized tax and the needs of the Clay County School District, as determined by the Board with respect to each fiscal year. If the amounts budgeted by the Board for a specific purpose or purposes for a fiscal year are not able to be spent entirely in such fiscal year, then the unspent amounts shall be carried over and spent on such specific purpose or purposes in subsequent fiscal years.

3. If additional State, Federal, private or other special funds are made available to the Board for any of the above-stated purposes, the amounts herein set forth may be used, solely or on a matching basis, to secure said additional funds or provide additional services. Additional funds received by grant, or otherwise from the state or federal government, or from any agency of either, or from any other public or private source, for the above-stated purposes, may be used either in substitution for or in addition to the funds obtained from this Excess Levy.

4. The Board reserves unto itself as the levying body, in its discretion, the right and authority to reduce the rates of this Excess Levy if increased property assessments result in funds in excess of the projected needs in any year specified in this Order in accordance with West Virginia Code §11-8-6g.

5. The Board is hereby authorized and empowered to expend, during the term of this Excess Levy and one additional year, the surplus, if any, accruing in excess of the above amounts needed for any of the above-stated purposes, plus excess collections due to increased assessed valuations for the enrichment, supplementation, operation, and improvement of educational services and/or facilities in the public schools of Clay County, as Board may determine from time to time, in its discretion.

6. In the event that the actual amount collected is less than the amounts noted for the above-stated purposes for any one or more fiscal years, the Board is hereby authorized and empowered to determine, in its discretion, which one or more of the above-stated purposes shall be reduced for each such fiscal year, and the amount of each such reduction for such fiscal year; <u>provided</u>, that the total of all such reductions shall not exceed the amount of such collection shortfall each year.

7. The separate and aggregate assessed valuation of each class of taxable property within Clay County for the assessment year ending June 30, 2024, is as follows:

Class I Property	\$0
Class II Property	\$126,973.769
Class III Property	\$158,115,872
Class IV Property	\$12,339,574
TOTAL	\$297,429,215

8. That the proposed additional rate of levy, in cents per \$100 of assessed value on each class of property for the fiscal years beginning July 1, 1024, July 1, 2025, July 1 2026, July 1 2027, and July 1, 2028, is as follows:

Class I Property	13.00 cents
Class II Property	26.00 cents
Class III Property	52.00 cents
Class IV Property	52.00 cents

9. That the proposed years to which the excess levy shall apply are the fiscal years beginning July 1, 1024, July 1, 2025, July 1 2026, July 1 2027, and July 1, 2028.

10. That the question of such additional levies shall be submitted to a vote at a primary election to be held in Clay County, West Virginia, on the 14th day of May, 2024.

Total:	\$1,107,988
 Contracted Services, including but not limited to the following: Speech, occupational, and physical therapy services for special and qualifying students; Required inspections; Maintenance and Pest control; Random drug testing and background checks; and/or Legal services. 	\$88,640
 Establishment of a Permanent Improvement Fund to allow for the following: Constructing new facilities; Remodeling and major improvements to existing facilities; and/or A contingency fund for inflation and other unforeseen costs. 	\$77,560
Other electronic equipment for all students as needed.	

As noted above, the amounts set forth above are the anticipated average annual amounts for each purpose. If any item in the above-stated purposes is declared unconstitutional or invalid due to judicial or legislative action, then any affected funds will be distributed among the remaining constitutional and valid itemized purposes.

The total amount necessary to carry out the above purposes over five fiscal years, after making reasonable allowances for discounts, delinquencies, exonerations, uncollected taxes and shrinkage, is \$5,539,940 or the average sum of \$1,107,988 annually. The actual amounts budgeted, as well as the amounts spent, for each purpose and in aggregate, likely will vary from one fiscal year to the next depending on the realized tax and the needs of the Clay County School District, as determined by the Board with respect to each fiscal year. If the amounts budgeted by the Board for a specific purpose or purposes for a fiscal year are not able to be spent entirely in such fiscal year, then the unspent amounts shall be carried over and spent on such specific purpose or purposes in subsequent fiscal years.

If additional State, Federal, private or other special funds are made available to the Board for any of the above-stated purposes, the amounts herein set forth may be used, solely or on a matching basis, to secure said additional funds or provide additional services. Additional funds received by grant, or otherwise from the state or federal government, or from any agency of either, or from any other public or private source, for the above-stated purposes, may be used either in substitution for or in addition to the funds obtained from this Excess Levy.

The Board reserves unto itself as the levying body, in its discretion, the right and authority to reduce the rates of this Excess Levy if increased property assessments result in funds in excess of the projected needs in any year specified in this Order in accordance with West Virginia Code §11-8-6g.

The Board is hereby authorized and empowered to expend, during the term of this Excess Levy and one additional year, the surplus, if any, accruing in excess of the above amounts needed for any of the above-stated purposes, plus excess collections due to increased assessed valuations for the enrichment, supplementation, operation, and improvement of educational services and/or facilities in the public schools of Clay County, as Board may determine from time to time, in its discretion.

In the event that the actual amount collected is less than the amounts noted for the above-stated purposes for any one or more fiscal years, the Board is hereby authorized and empowered to determine, in its discretion, which one or more of the above-stated purposes shall be reduced for each such fiscal year, and the amount of each such reduction for such fiscal year; <u>provided</u>, that the total of all such reductions shall not exceed the amount of such collection shortfall each year.

If a majority of the voters approve the proposed additional levies, the Board will not issue bonds in connection with the approval of such additional levies.

The additional levy, in cents per \$100 of assessed value on each class of property, shall be on Class I property **13.00 cents**; on Class II property **26.00 cents**; on Class III property **52.00 cents**; on Class IV property **52.00 cents**.

That the proposed years to which the additional rate of levies shall apply are the fiscal years beginning July 1, 2024, July 1, 2025, July 1, 2026, July 1, 2027, and July 1, 2028.

INSTRUCTION TO VOTER

Those favoring the additional levies, mark in the square "FOR THE LEVIES"; and those against such additional levies, mark in the square "AGAINST THE LEVIES".

FOR THE LEVIES

AGAINST THE LEVIES

END OF FORM OF BALLOT

				Thursday, May 9, 2024 The Clay Count	y Free Press - 7
		LEG			24.20
The following	PERSONAL PROPERTY DELINQUENT LIST FOR O is a list of Personal Property in the County of Clay delin 2023. The total due amount listed is the amount due if pai	nquent for the non-payment of	300381 300382 300383	R&R OIL & GAS LLC R&R OIL & GAS LLC R&R OIL & GAS LLC	24.36 24.36 24.36
2023 DELINQU	ENT PERSONAL PROPERTY	AMOUNT	300384	R&R OIL & GAS LLC	24.36
TICKET #	NAME		300385	R&R OIL & GAS LLC	24.36
BUFFALO DIST 300017 300023	ADKINS MICHAEL W ASBURY JOHN W	123.81 252.17	300386 300387 300388	R&R OIL & GAS LLC R&R OIL & GAS LLC R&R OIL & GAS LLC	24.36 24.36 24.36
300040 300047	BP MINERAL HOLDINGS BUTCHER BRANDON & DIANNA	24.58 463.72	300389 300390 200201	R&R OIL & GAS LLC R&R OIL & GAS LLC P&R OIL & CAS LLC	24.36 24.36 24.26
300070	CARUTHERS TYLER & SIDNEE	280.64	300391	R&R OIL & GAS LLC	24.36
300078	COOK CLEVA N	120.99	300392	R&R OIL & GAS LLC	24.36
300087	DANCY FRANKLIN W & JOAN Y	162.80	300393	R&R OIL & GAS LLC	24.36
300090 300104 200111	DEBOARD LEO DODRILL WAYNETTE	39.77 121.87 190.50	300394 300395 300396	R&R OIL & GAS LLC R&R OIL & GAS LLC R&R OIL & GAS LLC	24.36 24.36 24.36
300111 300121 300122	DUFFIELD ANTHONY & JENNIFER DUNN JENNIFER ELK RIVER GAS LLC	219.50 219.42 24.36	300397 300398	R&R OIL & GAS LLC R&R OIL & GAS LLC R&R OIL & GAS LLC	24.36 24.36
300123	ELK RIVER GAS LLC	183.69	300399	R&R OIL & GAS LLC	24.36
300124	ELK RIVER GAS LLC	24.36	300400	R&R OIL & GAS LLC	24.36
300125	ELTON ENERGY	1119.15	300401	R&R OIL & GAS LLC	24.36
300126	ELTON ENERGY	12110.77	300402	R&R OIL & GAS LLC	24.36
300127	ENERVEST OPERATING LLC	24.36	300403	R&R OIL & GAS LLC	24.36
300137	FRAME TONY L	391.62	300404	R&R OIL & GAS LLC	24.36
300148	GREENLEE JULIE & BRIAN	266.73	300405	R&R OIL & GAS LLC	24.36
300153	HALL NANCY ELIZA	119.65	300406	R&R OIL & GAS LLC	24.36
300156	HAMRICK CHARLES	404.60	300407	R&R OIL & GAS LLC	24.36
300160	HAMRICK MARK W & DEBRA K	183.05	300408	R&R OIL & GAS LLC	24.36
300164	HAYS & CO	24.36	300409	R&R OIL & GAS LLC	24.36
300165	HAYS & CO	24.36	300410	R&R OIL & GAS LLC	24.36
300166	HAYS & CO	24.36	300411	R&R OIL & GAS LLC	24.36
300167	HAYS & CO	24.36	300420	RHODES GALENTINE J	66.92
300171	HIVELY HARLEY M	243.94	300423	ROGERS JOHN PAUL & CAROLYN	216.36
300174	HOUGLAND FONDA	45.63	300430	RUSSELL JAY DEE	28.69
300177 300178	J C R PETROLEUM J C R PETROLEUM	404.56 404.56	300455 300463 300531	SMITH ANGELA D SPINKS STEPHANIE & DANIEL LANE STRICKLAND IRA KEITH	236.11 150.31 24.36
300179 300180 300181	J C R PETROLEUM J C R PETROLEUM J C R PETROLEUM	8010.99 983.88 404.56	300541 300546	TINNEY JUSTIN UNION GAS CORP	193.53 24.36
300182	J C R PETROLEUM	24.36	300549	WALKER JACY	113.18
300183	J C R PETROLEUM	24.36	300551	WARD STEVEN	24.36
300184	J C R PETROLEUM	24.36	300567	YOUNG ROBERT	76.48
300185	J C R PETROLEUM	983.88	010000040-S	ADKINS JEFFREY & SAMANTHA	588.83
300186	J C R PETROLEUM	983.88	010000002-S	BRADY JAMES B	89.60
300187	J C R PETROLEUM	983.88	010000006-S	DUFFIELD PEGGY & ERNEST	208.37
300188	J C R PETROLEUM	983.88	0100000059-S	FACEMYRE JAMES B	91.93
300189	J C R PETROLEUM	983.88	0100000073-S	HAMRICK D DWAYNE & LESLEY	50.77
300191	J C R PETROLEUM	404.56	0100000111-S	HAMRICK D DWAYNE & LESLEY	60.98
300192	J C R PETROLEUM	4015.51	0100000027-S	HAMRICK NICOLAS	24.59
300193	J C R PETROLEUM INC	24.36	0100000084-S	HARDWAY DAWNA	312.68
300194	JACKSON JAMES & AMANDA	355.32	010000007-S	HARDWAY FREDDIE	32.67
300218	LEGG ERIC	252.83	010000009-S	HILL JERRY	266.73
300220	LEGG PATRICIA ESTATE	63.85	0100000018-S	LAFEVER ROBERT	24.59
300221	LEGG RICHARD T	29.96	0100000051-S	LANE JODIE	123.84
300224	LESSEN DYLAN	24.36	0100000056-S	MCGLOTHLIN ROBYNN	38.13
300243	MCKINNEY JASON & JESSICA	225.19	0100000044-S	ROSE RICHARD	403.52
300261	MURPHY AMBER & SHAWN	586.00	0100000092-S	ROSE RICHARD	129.02
300262	MURPHY RUSSELL JR & LISA	24.36	0100000047-S	ROSE WADIE JR & DONNA	199.19
300262 300266 300279	NEAL BRAD SR PRICE JENNIFER	50.19 522.15	0100000049-S 0100000050-S	RUSSELL JAY DEE RUSSELL JAY DEE	52.61 294.30
300280	R&R OIL & GAS LLC	24.36	010000080-S	SPRADLING JAMES T	92.81
300281	R&R OIL & GAS LLC	24.36	0100000057-S	WOODS MATTHEW	317.02
300282	R&R OIL & GAS LLC	24.36	0100000045-S	YOUNG ROBERT & VICTORIA	57.91
300283 300284	R&R OIL & GAS LLC R&R OIL & GAS LLC	24.36 24.36	CLAY MUNICIP. 300584 300588	ALITY ADKINS LISA F BESS JUDY	77.39 207.56
300285 300286 300287	R&R OIL & GAS LLC R&R OIL & GAS LLC R&R OIL & GAS LLC	24.36 24.36 24.36	300589 300590	BLAKE MARY BLAKE RANDALL	134.19 71.11
300288	R&R OIL & GAS LLC	24.36	300598	DENNIS RONDA	270.43
300289	R&R OIL & GAS LLC	24.36	300603	FUGATE BRANDEN	142.47
300290	R&R OIL & GAS LLC	24.36	300612	HOLCOMB ELIZABETH D	67.10
300291	R&R OIL & GAS LLC	24.36	300618	KNOPP MICHAEL & SANDRA	141.33
300292	R&R OIL & GAS LLC	24.36	300620	LAMB KAYLIE	82.23
300293	R&R OIL & GAS LLC	24.36	300628	METHENEY SHANNON	284.35
300294	R&R OIL & GAS LLC	24.36	300634	MOORE SETH	70.56
300295	R&R OIL & GAS LLC	24.36	300637	NEFF FELICIA	51.69
300296	R&R OIL & GAS LLC	24.36	300639	NICHOLAS DONNA & JOSEPH	223.82
300297	R&R OIL & GAS LLC	24.36	300643	PRITT BRIAN	36.95
300298	R&R OIL & GAS LLC	24.36	300644	PRITT DAVID W	98.23
300299	R&R OIL & GAS LLC	24.36	300656	SHAMBLIN JOSHUA	180.18
300300	R&R OIL & GAS LLC	24.36	300657	SHANAFELTER HAROLD & ANGELA	42.26
300301	R&R OIL & GAS LLC	24.36	300664	STOVER JERRY	80.01
300302	R&R OIL & GAS LLC	24.36	300665	TANNER BILLIE	280.06
300303	R&R OIL & GAS LLC	24.36	300668	TRUMAN ASHLEY	211.86
300304	R&R OIL & GAS LLC	24.36	300681	ASHLEY RAPP	26.39
300305	R&R OIL & GAS LLC	24.36	300692	CLAY LUMBER CO	1171.50
300306	R&R OIL & GAS LLC	24.36	300697	DELTA COMMUNICATIONS	26.29
300307	R&R OIL & GAS LLC	24.36	300712	HUBBARD JOHN G DDS PLLC	933.27
300308	R&R OIL & GAS LLC	24.36	300741	UPTOWN ROOTS	30.38
300309	R&R OIL & GAS LLC	24.36	0200000019-S	ADKINS JASON	134.40
300310	R&R OIL & GAS LLC	24.36	0200000005-S	NICHOLS JOAN	85.21
300311	R&R OIL & GAS LLC	24.36	0200000021-S	NICHOLS RENEE	98.26
300312 300313 300314	R&R OIL & GAS LLC R&R OIL & GAS LLC R&R OIL & GAS LLC	24.36 24.36 24.36	0200000015-S HENRY DISTRIC 300755	OWENS JASON BRADLEY CT ADKINS LARRY & AMANDA	362.44 75.38
300315 300316	R&R OIL & GAS LLC R&R OIL & GAS LLC	24.36 24.36	300758 300760	ADKINS WILLIAM LEE SR ALLEN TERRY SHAWN ASBURY MICHAEL & CARRIE	41.73 54.55 415.52
300317 300318 300319	R&R OIL & GAS LLC R&R OIL & GAS LLC R&R OIL & GAS LLC	24.36 24.36 24.36	300764 300794 300800	BLANKENSHIP ROGER JUSTIN BOGGS ASHLEY	252.17 193.76
300320	R&R OIL & GAS LLC	24.36	300803	BOGGS MISTY	529.53
300321	R&R OIL & GAS LLC	24.36	300807	BRAGG ANDREW & JENNIFER	625.76
300322	R&R OIL & GAS LLC	24.36	300810	BRAGG MEGAN E	101.91
300323	R&R OIL & GAS LLC	24.36	300812	BRALEY JAMES (JEFF)	784.76
300324	R&R OIL & GAS LLC	24.36	300817	BREWER NATURAL GAS LLC	24.36
300325	R&R OIL & GAS LLC	24.36	300818	BREWER NATURAL GAS LLC	24.36
300326	R&R OIL & GAS LLC	24.36	300819	BREWER NATURAL GAS LLC	24.36
300327	R&R OIL & GAS LLC	24.36	300824	BROGAN JAMES	538.24
300328	R&R OIL & GAS LLC	24.36	300837	BULLARD GARRY HUSTON	66.79
300329	R&R OIL & GAS LLC	24.36	300844	BURDETTE ERIC A	277.59
300330	R&R OIL & GAS LLC	24.36	300863	CAYTON ADAM & CHRISTY	241.83
300331	R&R OIL & GAS LLC	24.36	300870	CHRISTIAN KIMBERLY	278.03
300332	R&R OIL & GAS LLC	24.36	300871	CHRISTIAN KIMBERLY	523.46
300333	R&R OIL & GAS LLC	24.36	300874	CLARK SHANNON & MICHELLE	545.17
300334	R&R OIL & GAS LLC	24.36	300893	CRESTON OIL CORPORATION	24.36
300335	R&R OIL & GAS LLC	24.36	300894	CRESTON OIL CORPORATION	48.13
300336	R&R OIL & GAS LLC	24.36	300905	CRISCO JANET	27.87
300337	R&R OIL & GAS LLC	24.36	300909	DALLAS HOWARD P	31.33
300338	R&R OIL & GAS LLC	24.36	300922	DAWSON DONALD	56.27
300339	R&R OIL & GAS LLC	24.36	300923	DAWSON ERNIE P SR	263.77
300340	R&R OIL & GAS LLC	24.36	300925	DEAN TERRY & GINNY	357.95
300341	R&R OIL & GAS LLC	24.36	301004	DRAKE ROBERT N	123.40
300342	R&R OIL & GAS LLC	24.36	301017	ENERVEST OPERATING LLC	85.52
300343	R&R OIL & GAS LLC	24.36	301019	ENGLISH KRISTIE	97.34
300344	R&R OIL & GAS LLC	24.36	301026	FERREBEE RICHARD A & DEBORAH	148.45
300345	R&R OIL & GAS LLC	24.36	301054	GILL MICHAEL A & CASSIE	185.73
300346	R&R OIL & GAS LLC	24.36	301056	GILL TERESA & JEFFREY	112.96
300347 300348	R&R OIL & GAS LLC R&R OIL & GAS LLC R&R OIL & GAS LLC	24.36 24.36	301058 301063	GOAD OMER H JR GOWER KENNETH L	309.03 31.72
300349	R&R OIL & GAS LLC	24.36	301064	GRAD JOHN JR	45.42
300350	R&R OIL & GAS LLC	24.36	301066	GRANDON ERIC & MARY E	814.23
300351	R&R OIL & GAS LLC	24.36	301072	GREATHOUSE ANNIS	41.02
300352 300353	R&R OIL & GAS LLC R&R OIL & GAS LLC	24.36 24.36	301079 301082 201460	GROSE BILLY B & PEGGY GROSE LEAH & ALEXANDER	54.55 89.67 22.68
300354	R&R OIL & GAS LLC	24.36	301460	HALL O L HEIRS	33.68
300355	R&R OIL & GAS LLC	24.36	301470	HAMRICK TOMMY & CHERYL	152.92
300356	R&R OIL & GAS LLC	24.36	301472	HANLEY CLIFFORD H	196.79
300357	R&R OIL & GAS LLC	24.36	301476	HANSHAW GEARY BOB	84.24
300358	R&R OIL & GAS LLC	24.36	301488	HARRISON JENNIFER	152.49
300359	R&R OIL & GAS LLC	24.36	301496	HEATON LORIETTA J	26.58
300360	R&R OIL & GAS LLC	24.36	301497	HEDGES PATRICIA	28.26
300361	R&R OIL & GAS LLC	24.36	301514	HOLLEY WHITNEY	186.37
300362	R&R OIL & GAS LLC	24.36	301533	JARVIS NORMA	210.05
300363	R&R OIL & GAS LLC	24.36	301536	JCR PETROLEUM	2474.14
300364	R&R OIL & GAS LLC	24.36	301539	JOHNSON HALLIE	46.50
300365 300366 300367	R&R OIL & GAS LLC R&R OIL & GAS LLC	24.36 24.36 24.36 24.36	301540 301542 301543	JONES DAVID & JENNIFER JP MORGAN CHASE BANK NA TRUST KEEN GARY ALLEN	411.78 40.26 165.87
300368 300369	R&R OIL & GAS LLC R&R OIL & GAS LLC R&R OIL & GAS LLC	24.36 24.36	301571 301576	LAUGHLIN JAMIE LEGG BRIAN S	221.77 166.40
300370	R&R OIL & GAS LLC	24.36	301598	MAYS SUE	43.37
300371	R&R OIL & GAS LLC	24.36	301608	MCKINNEY BROOKLIN	86.69
300372	R&R OIL & GAS LLC	24.36	301613	MCKINNEY ROGER S	268.90
300373 300374	R&R OIL & GAS LLC R&R OIL & GAS LLC	24.36 24.36	301622 301625	MILLER MICHAEL D & CATHY ROSE MOHLER DANIEL	67.23 77.02 702.20
300375 300376 300377	R&R OIL & GAS LLC R&R OIL & GAS LLC R&R OIL & GAS LLC	24.36 24.36 24.36	301633 301637 301638	MORRIS MICHAEL PATRICK MORTON BRANDON & SABRINA MORTON EMILY	818.13 58.88
300378 300379 300380	R&R OIL & GAS LLC R&R OIL & GAS LLC R&R OIL & GAS LLC	24.36 24.36 24.36	301642 301657 (1)	MULLINS DALE & KIMBERLY NEAL MICHAEL	279.98 52.60 Continued on next page
		27.30	× 7		in next page

			EGAL		
	SONAL PROPERTY LIST		302289	HAYS & CO	24.36
301658	continued from previous page NEAL TASHA	41.73	302290 302291	HAYS & CO HAYS & CO	24.36 24.36
301659	NEAL TASHA	104.06	302296	HIVELY JANICE & DARRELL	104.18
301669	NOTTINGHAM RONNIE & SHELIA KIN	45.42	302298	HOLCOMB NANCY A	264.06
301678	PALECEK EUGENE LAWRENCE	621.73	302307	JACKSON ELIZABETH	255.96
301679	PARKER GAS CO	24.36	302324	LATONA VANESSA	27.81
301749	POTASNIK GREGORY & REGINA	81.46	302345	MCKINNEY ERIC	256.30
301756	R & R OIL & GAS LLC	24.36	302354	METHENEY LUCAS	135.56
301757	R & R OIL & GAS LLC	29.77	302399	MOORE MICHAEL	134.02
301758	R & R OIL & GAS LLC	29.77	302420	NICHOLS DAVID A & LINDA	282.20
301759	R & R OIL & GAS LLC	24.36	302426	NICHOLS NATHAN	116.88
301760	R & R OIL & GAS LLC	24.36	302429	NOTTINGHAM RONEE	174.21
301761	R & R OIL & GAS LLC	24.36	302430	NUTTER AMANDA	31.08
301762	R & R OIL & GAS LLC	29.77	302431	NUTTER RODNEY	337.54
301763	R & R OIL & GAS LLC	29.77	302501	RAMSEY ERIC	38.78
301764	R & R OIL & GAS LLC	29.77	302505	RITENOUR DANIEL & BROOKE BARNE	614.88
301765	R & R OIL & GAS LLC	107.96	302521	SCARBRO PHILIP & MELISSA	429.32
301766 301767	R & R OIL & GAS LLC R & R OIL & GAS LLC R & R OIL & GAS LLC	29.77 29.77	302522 302522	SCHULTZ DAWN SEABOLT DONALD	279.98 28.69
301768	R & R OIL & GAS LLC	29.77	302525	SEABOLT JONATHAN	32.70
301769	R & R OIL & GAS LLC	24.36	302543	SMITH ETHAN	38.24
301770	R&R OIL & GAS LLC	24.36	302573	STARCHER CAROL ESTATE	64.63
301771	R&R OIL & GAS LLC	24.36	302579	STONESTREET LANDS CO	24.36
301772	R&R OIL & GAS LLC	24.36	302580	STRICKER MARY	195.07
301773	R&R OIL & GAS LLC	24.36	302614	TRUMAN JARRELL II	28.69
301774	R&R OIL & GAS LLC	24.36	302655	COZY CORNER	43.20
301775	R&R OIL & GAS LLC	24.36	302658	D & L QUALITY HOMES LLC	2776.39
301776	R&R OIL & GAS LLC	24.36	302662	DREE'S QUICK MART	86.46
301777	R&R OIL & GAS LLC	24.36	302663	DUBS PUBS	23.07
301778	R&R OIL & GAS LLC	24.36	302674	STEVE MARKS CONSTRUCTION LLC	1259.58
301779	R&R OIL & GAS LLC	24.36	040000001-S	ADKINS SHAWN & BRITTANY	133.70
301780	R&R OIL & GAS LLC	24.36	040000002-S	ARNOLD MARK	394.94
301781	R&R OIL & GAS LLC	24.36	040000005-S	BLAKE JESSE RAY & KIMBERLY	396.50
301782	R&R OIL & GAS LLC	24.36	0400000046-S	BLAKE JONATHAN M	342.89
301783	R&R OIL & GAS LLC	24.36	040000008-S	CHRISTY ELIZABETH	214.81
301784	R&R OIL & GAS LLC	24.36	040000009-S	CLAYPOOL RESSA & MICHAEL W	528.46
301785	R&R OIL & GAS LLC	24.36	040000064-S	D & L QUALITY HOMES LLC	181.26
301786	R&R OIL & GAS LLC	24.36	040000073-S	D & L QUALITY HOMES LLC	148.43
301787	R&R OIL & GAS LLC	24.36	040000063-S	DRAKE RICHARD & TERESA	150.49
301788	R&R OIL & GAS LLC	24.36	040000014-S	GROSE HUBERT	47.54
301789	R&R OIL & GAS LLC	24.36	040000091-S	HAROLD MEGAN B	236.18
301790	R&R OIL & GAS LLC	24.36	0400000016-S	JACKSON DOUGLAS R & LAURA ANN	313.09
301791	R&R OIL & GAS LLC	24.36	040000017-S	LAMBEY MAKAYLIA	52.83
301792	R&R OIL & GAS LLC	24.36	040000043-S	LANE JOHN ANDREW	244.68
301793	R&R OIL & GAS LLC	24.36	040000076-S	MOLLOHAN SHAWN	62.49
301794	R&R OIL & GAS LLC	24.36	040000062-S	MURPHY BRITTANY	132.09
301795	R&R OIL & GAS LLC	24.36	0400000135-S	MURPHY BRITTANY	136.87
301796	R&R OIL & GAS LLC	24.36	0400000179-S	MURPHY BRITTANY	189.09
301805	RAPP JAMES L & ASHLEY	861.83	0400000023-S	PRINGLE CHERYL	132.09
301815	REEDY TYLER & ASHLEIGH	763.73	040000024-S	PRINKEY SHELVA	24.59
301820	RHODES JUDITH	52.14	0400000102-S	RAPP DEBRA R	34.92
301821	RHODES LUCY N	88.20	0400000041-S	TRUMAN JARRELL II	272.92
301835	ROSE GEORGE	177.47	0400000029-S	WILMOTH JEREMIAH	75.55
301836	ROSE GLENNA VANCE	246.53	PLEASANT D	ISTRICT	
301845	RYAN JESSICA C HRS	34.90	302685	ADKINS WILLIAM L JR	258.69
301853	SAMPLES DAVID	33.90	302691	ARNOLD ANDY	104.49
301861	SAMPLES SOPHIE	126.43	302693 302695	ATHA JARED	24.36
301862	SAMS JUANITA	58.45	302696	AUXIER ELIZABETH	153.15
301868	SCHAFSTALL STEVEN	52.58		AUXIER MICHAEL E & TARA	140.54
301889	SHAMBLIN WILLIAM L	97.77	302697	AUXIER NOAH	31.31
301891	SHORT KIMBERLY	209.26	302708	BHAMCO LTD	281.66
301899	SIZEMORE WILLIAM E	178.34	302709	BIRD DANNY	125.07
301923	STARCHER RONALD	302.78	302722	BOGGS PAMELA L	140.76
301925	STEPHENSON NATHAN & BRITTNEY	46.06	302733	BROWN DARIN	75.38
301926	STEPHENSON PEGGY	38.68	302736	BROWN ELIZABETH	74.51
301928	STEWART BRIAN & MALINDA	289.32	302752	BROWN PAUL	37.39
301929	STEWART BRIAN DYLAN	224.16	302756	BROWN SCOTT	437.01
301931	STEWART JARED	236.76	302768	CALDWELL PAULINE	24.36
301936 301937	STUMP DUSTIN	522.15	302787 302788	COLEMAN DANIEL	271.51 51.27
301949	STUTLER DALLAS BILL TAPO ENERGY	182.04 24.36	302794	COLEMAN FRANK COLEMAN LLOYD W	284.15
301972	THOMPSON ADAM & TABITHA	51.27	302799	COTTRELL HAROLD JR	428.17
301975	TOWNSEND THOMAS E	183.12	302803	COTTRILL KEVIN	393.79
301988	TRUMAN JENNIFER	341.67	302824	DEBOARD GLENN & GENEVIE	47.80
302018	WELCH JOAN	148.79	302825	DEBOARD LEVI G	367.87
302040	WILLIAMS MONA	42.37	302827	DEBOARD STEPHEN OR TERRICA	67.14
302045	WITT BRAD	377.50	302981	DUFFIELD PATRICK	455.26
302048	WOOD ROY A & MARY M	195.07	302982	EAKLE JUDITH	50.34
302050	WOODS CYNTHIA	848.61	302988	ENERVEST OPERATING LLC	57.89
302063	YOUNG CIERA	154.44	302989	ERWIN MARIE	20.60
302064 302076	YOUNG JOSEPH T & MELISSA D DAVID W PIERSON JR	335.92 986.89	302993	FITZWATER JASON E	415.08
302082	FARMBOYS AUTO DIESEL REPAIR	259.27	302995 303002	FITZWATER KARL K FOSTER JESSE	207.67 74.09
302096	KING WAYNE	25.09	303019	GRAY MICHAEL & ANGELA	177.41
030000002-S	ADKINS JOSHUA	642.84	303020	GRAY MICHAEL S OR MOLLY BRAGG	550.16
0300000068-S	ASBURY MICHAEL & CARRIE	24.59	303062	GROSE KENNETH R OR VICTORIA C	110.94
0300000013-S	ATANOA FAOATO & LEAH COTTRELL	54.68	303068	HANSHAW BOBBY RAY SR	47.17
0300000212-S	BARTSCH PHILLIP	34.57	303076	HARVEY WILLIAM SR	95.60
030000006-S	BELT SAM & CHRISTAL	135.48	303082	HITCHCOCK DONALD	312.79
030000125-S	BERRY DANNY B	325.33	303097	HOLCOMB JEREMY & JENNY	100.36
030000007-S	BOGGESS KENNETH	190.45	303104	HOLCOMB JUSTIN B & RENEE	476.31
030000085-S	BOGGESS KENNETH	152.77	303119	HUBBARD TERRY & TAMMY	452.43
0300000140-S	BOLLINGER HIRSAL	34.68 30.08	303121	HUGHES KORIE BETH	28.53
0300000171-S	BRAGG ANDREW & JENNIFER		303126	JARRETT JACOB	98.64
0300000114-S	BROWN TAMMY L	68.18	303142	JONES CECIL & GLORIA	35.81
030000064-S	BURDEYNYY CYNDI	57.44	303146	JONES JONNICA	157.05
030000027-S	CHILDERS HOPE	198.27	303176	LEGG LOREN MONTANA	188.55
0300000210-S	CHILDERS MICHAEL	194.82	303196	MCCUNE DANNY & NANCY	66.48
0300000010-S	CLARK MASON & MICHELLE	373.50	303201	MCGLOTHLIN KRISTOPHER	109.93
0300000011-S	CLARK SYDNEY & MICHELLE CLARK	305.35	303262	MILLER SANDRA	241.98
0300000012-S	COLLINS MELISSA	220.09	303269	MOORE GREG & MELISSA	656.59
0300000131-S	DAVIS MARK	256.18	303275	MOORE MARY	193.97
0300000187-S	DAWSON STEVEN & HEATHER	491.87	303287	MORTON AARON & JESSICA	338.51
0300000216-S	DRENNEN TILLSON E JR	257.08	303289	MORTON ANDREW C & SHEENA	688.83
0300000204-S	DUFFIELD HARMONY	100.40	303292	MORTON KATIE & RANDOLPH	115.57
0300000138-S	FERREBEE EDDIE & PAMELA	53.07	303319	NEAL CONNIE S	305.60
030000019-S	FRAME CONNIE M	244.46	303332	NEAL RICHIE OR SARAH	226.99
0300000180-S	FRAME JASON D	316.59	303333	NEAL ROBIN	148.59
030000001-S	GIBSON CYNTHIA	128.42	303334	NEAL RODNEY	291.87
030000020-S	GILL JOSEPH	53.52	303336	NEAL SONDRA & JUSTIN	22.18
030000021-S	GOULD BROOKLYN	300.69	303348	NICHOLS JAMES E	216.77
0300000155-S	HOLCOMB ROGER D	59.05	303354	NINE JOSHUA & HOLLY	433.09
0300000065-S	HURST BRITTANY	48.46	303355	NORTON JASMINE	127.94
0300000142-S	JONES DAVID & JENNIFER	50.09	303357	NOTTINGHAM BRADFORD WAYNE	203.74
0300000168-S	KENNEDY CHRISTOPHER & KERRI	121.29	303364	NOTTINGHAM SAVANNAH	125.78
0300000217-S	MCKINNEY ROGER S	269.73	303386	PARSONS IRIS	126.22
0300000117-S	METHENEY CARL	48.01	303387	PATRIOT ENERGY INC	75636.47
0300000071-S	MILLER WILLIAM G	196.43	303393	PECK BRANDON	229.16
0300000032-S	MORTON TRENTON & EMILY	239.05	303416	PRITT SHIRLEY A	108.62
0300000034-S	NUTTER DEREK	236.41	303417	PRITT TAMARI	176.37
0300000035-S	NUTTER JEFFERY & LOLITA J	90.52	303419	QUINN AUSTIN	145.10
0300000200-S	PORTER SHIRLEY F	77.04	303420	RADER CARL	
0300000164-S	RAMSEY SAMMY G	154.61	303424	RAMSEY CODY ALLEN	240.68 274.99
0300000211-S	SALISBURY ROMA M	51.60	303426	RAMSEY HANNAH	143.58
0300000081-S	STEWART BRIAN & MALINDA	29.17	303436	REED TINA LYNN	108.83
0300000206-S	STONE ROGER D	248.87	303443	ROBINSON MICHELLE L & JOHN	498.48
0300000329-S	STONE ROGER D	289.72	303446	ROSE TIMOTHY	51.93
0300000192-S	STUTLER DON & CATHY	45.48	303453	SAMPLES ARTHUR II	39.55
030000055-S	SUMMERS JASON	24.59	303456	SANDERS DONALD	24.36
030000056-S	TAYLOR LEILANI	201.93	303459	SANDERS PAUL ANTHONY & MELISSA	286.05
0300000087-S	TAYLOR TOBY ANDREW	277.53	303469	SIZEMORE CHARLES	36.15
0300000059-S	TVEY SHANNA M	89.38	303471	SIZEMORE ROBERT O	57.37
0300000061-S	WELCH JOHN W	88.21	303474	SMITH ROGER BRANDON	115.57
0300000060-S	WHALING PHILIP	47.91	303480	STONE BRANDON	193.76
0300000158-S	WILKINSON GEORGE	342.00	303488	TANNER BILLY	31.57
030000062-S OTTER DISTRICT	YOUNG JOHN & SADIE	247.20	303491 303498	TAYLOR CARL A & DEBRAH S TAYLOR JOSHUA	155.58 82.52
302114	ADKINS RICHARD J & MELISSA	119.70	303499	TAYLOR JOSHUA D & LESLIE	143.38
302120	ARNOLD DANNY & CAROL	379.89	303509	TAYLOR VALERIE	183.55
302136	BLAKE JONATHAN TYLER	109.93	303511	THOMAS CHARLES	31.72
302154	BRAGG GARY L	54.32	303513	THORNE DESTINEY	31.31
302179	CLINE DAVID & JESSICA	173.12	303514	TRUMAN ARTHUR W & TERESA	139.02
302193	COTTRELL DWAYNE & MELISSA	133.17	303520	TRUMAN RUTH A	36.52
302198	CRADDOCK LISA	75.81	303565	WITT DANIALLE	128.17
302199	CRESTON OIL CORPORATION	24.36	303569	WOODS RANDALL	260.86
302200	CRESTON OIL CORPORATION	24.36	303572	WRISTON ALLISON	255.22
302200 302201 302202	CRESTON OIL CORPORATION	24.36	303574 303591	WYANT KEVIN L RIGHT PATH TRANSPORTATION LLC	39.55
302204	CRESTON OIL CORPORATION CUMMINGS RONALD D & LOIS F	24.36 30.94	303592	SOUTHEASTERN LAND LLC	24.36 581.06
302212	CUNNINGHAM WILLIAM &	388.35	303594	TOTAL COMFORT HEATING & COOLING	475.86
302216	CUTLIP WOODROW SR	55.84	050000008-S	BODKINS JASON M	402.90
302225	DENNIS ROBERT	65.40	0500000151-S	BROWN KALEIGH	218.50
302244	DUFFIELD OPAL	71.05	0500000192-S	BUTLER SUE	56.52
302261	FOX ALFRED OWEN	82.56	050000328-S	BUTLER SUE	49.94
302264	FUGATE GALLARD & ANGELIA	427.97	0500000150-S	DEBOARD BRENT	64.10
302270	GROSE DERRICK & JANAE	378.15	0500000011-S	DORSEY NATASHA	171.62
302278	HAMRICK MELISSA	75.81	0500000202-S	ELKINS VIRGINIA	42.58
302279	HANNAH CAROL J	41.08	0500000014-S	ELLIOTT LARRY E	171.85
302285	HARTLEY SCOTT A	145.06	0500000016-S	EVANS MATTHEW	57.66
302288	HAYS & CO	24.36	(2)		Continued on next page
		21.50	× /		F., B.

		LEG				
	SONAL PROPERTY LIST			DELINQUENT REAL ESTATE		
PLEASANT DISTRI 0500000220-S	CT continued from previous page EVANS MATTHEW	55.80		KET # NAME FALO DISTRICT	DESCRIPTION AMOU	JNT
0500000110-S 0500000142-S	FOSTER JESSE FOSTER JESSE W	62.51 47.09	114	APPLEATCHA LAND LLC	FEE (LESS O&G) TR A4 172.60 AC WTS BUFFALO & ELK	739.48
0500000144-S	FOSTER JESSE W	24.59	115	APPLEATCHA LAND LLC	SUR .47 AC LOT WTS BUFFALO	26.08
0500000293-S 0500000106-S	FOSTER JESSE W FOSTER WILMA	24.87 251.79	116	APPLEATCHA LAND LLC	(O&G OUT) LESS EAGLE SEAM 107 AC ROBINSON FORK MIN	25.35
0500000017-S 0500000099-S	GOODINE CYNTHIA LYNN GRAY MICHAEL & ANGELA	24.59 126.78	117	APPLEATCHA LAND LLC	(LESS O&G) LESS EAGLE SEAM 46 AC BUFFALO MIN	24.36
0500000197-S	HANSHAW DAVID M	174.62	118	APPLEATCHA LAND LLC	(LESS O&G) LESS EAGLE SEAM 20 AC	
0500000201-S 0500000018-S	HARRIS TAMMY S HILL MELISSA	342.83 50.09	119	APPLEATCHA LAND LLC	WTS GROVES MIN (LESS O&G) LESS EAGLE SEAM 80 AC	24.36
0500000085-S 0500000153-S	HOLCOMB JOYCE HOLCOMB NOAH	29.17 167.72	120	APPLEATCHA LAND LLC	DOG RUN MIN (LESS O&G) LESS EAGLE SEAM 36.5 AC	24.64
0500000149-S 0500000118-S	JONES BRITTANY JONES CECIL & GLORIA	73.05 122.68	121	APPLEATCHA LAND LLC	DOG RUN MIN 2/6 OF 1/4 INT LESS EAGLE SEAM 1.25 A(24.36
0500000158-S	JONES MICHAEL & CATHY	251.42			STRANGE CREEK COAL	24.36
0500000137-S 050000003-S	JORDAN BETSY KOCH DONNA	79.94 261.69	122	APPLEATCHA LAND LLC	COAL 1/4 INT LESS EAGLE SEAM 1 1/4 A STRANGE CREEK	C 24.36
0500000022-S 0500000023-S	KUHN BETH RAINBOW ROSS LANE DEKOTA	34.00 95.21	123	APPLEATCHA LAND LLC	1/2 INT LESS EAGLE SEAM 119.5 AC IVYDALE COAL	24.36
050000093-S 050000098-S	LANE DONALD E M&M TRUCKING	108.43 119.23	124	APPLEATCHA LAND LLC	1/2 INT LESS EAGLE SEAM 71 7/8 AC IVYDALE COAL	24.36
050000088-S	MCCUNE MICHAEL & CHRISTINE	230.88	125	APPLEATCHA LAND LLC	1/2 INT LESS EAGLE SEAM 5.25 AC	
0500000029-S 0500000102-S	MOORE AMANDA MOORE CHRISTOPHER	176.67 54.68	126	APPLEATCHA LAND LLC	IVYDALE COAL 1/2 INT LESS EAGLE SEAM 21 AC	24.36
050000031-S 050000032-S	MOORE JOSEPH A MOORE MICHAEL WAYNE & EDNA	85.45 186.55	127	APPLEATCHA LAND LLC	IVYDALE COAL 1/2 INT LESS EAGLE SEAM 56 AC	24.36
050000033-S	MORRIS JAMIE A	38.82			STRANGE CREEK COAL	24.36
050000082-S 050000036-S	MORTON STEPHEN & ELIZABETH NEAL CHRISSY & MICHAEL CHENNAU	424.33 82.56	128 129	APPLEATCHA LAND LLC APPLEATCHA LAND LLC	COAL 1/4 INT 56 AC S S ELK IVYDALE 1/4 INT LESS EAGLE SEAM 2/3 AC	24.36
0500000220-S 0500000138-S	NEAL ROBIN NEAL SONDRA	114.88 294.06	130	APPLEATCHA LAND LLC	STRANGE CREEK COAL 1/4 INT LESS EAGLE SEAM 6 AC	24.36
050000095-S 0500000211-S	NEFF JAMIE NORRIS PAUL	100.16 54.30	131	APPLEATCHA LAND LLC	STRANGE CREEK COAL 1/2 OF 1/4 INT LESS EAGLE SEAM 20 AC	24.36
0500000163-S	NORTON JAMES JR	171.16			STRANGE CREEK COAL	24.36
0500000080-S 0500000083-S	NOTTINGHAM BRADFORD WAYNE NOTTINGHAM BRANDON & SAVANNAH	419.71 292.67	132	APPLEATCHA LAND LLC	1/4 INT LESS EAGLE SEAM 5.64 AC STRANGE CREEK COAL	24.36
0500000213-S 0500000069-S	NOTTINGHAM HARLEY E NOTTINGHAM RANDALL G &	130.54 245.38	133	APPLEATCHA LAND LLC	1/4 OF 1/2 INT LESS EAGLE SEAM 11 AC STRANGE CREEK COAL	24.36
050000038-S	NOTTINGHAM STACEY & MARY NEAL	73.94	134	APPLEATCHA LAND LLC	COAL 1/2 OF 1/4 OF 1/2 INT 101 AC	
0500000042-S 0500000141-S	PARSONS CHRISTOPHER PRITT SHELBY L	37.21 44.35	135	APPLEATCHA LAND LLC	STRANGE CREEK 1/4 INT LESS EAGLE SEAM 1 1/4 AC	24.36
0500000100-S 0500000169-S	SAMPLES AMY JO & ARTHUR G II SAMPLES ARTHUR II	158.31 127.50	136	APPLEATCHA LAND LLC	STRANGE CREEK COAL 1/2 OF 1/4 INT LESS EAGLE SEAM 15 AC	24.36
0500000051-S 0500000052-S	SAUNDERS MIKE & CAROL SCHINTZ ASHLEY & MICHAEL N	717.25 200.33	137	APPLEATCHA LAND LLC	STRANGE CREEK COAL 1/4 INT LESS EAGLE SEAM 2/3 AC	24.36
0500000172-S	STONE FREDRICK B	217.34			STRANGE CREEK COAL	24.36
0500000209-S 0500000152-S	STONE TERRY JO & CLARENCE JR STUART ASHLEY	119.45 31.47	138	APPLEATCHA LAND LLC	COAL 1/4 OF 1/2 INT 101 AC STRANGE CREEK	24.36
0500000054-S 0500000162-S	TANNER TISHA TAYLOR RETHA M	69.61 146.73	139	APPLEATCHA LAND LLC	COAL 1/4 OF 1/2 INT 101 AC STRANGE CREEK	24.36
050000061-S	THOMAS ROBERT & CHERYL THOMPSON ADAM & TABITHA	201.23	140	APPLEATCHA LAND LLC	1/4 INT LESS EAGLE SEAM 1 1/4 AC	
0500000062-S 0500000178-S	WYANT LESLIE	141.75 139.40	141	APPLEATCHA LAND LLC	STRANGE CREEK COAL COAL 1/2 INT 1 AC BUFFALO	24.36 24.36
0500000180-S UNION DISTRICT	WYANT NADINA F	115.10	142	APPLEATCHA LAND LLC	1/4 INT LESS EAGLE SEAM 2/3 AC STRANGE CREEK COAL	32.02
303597 303607	ADKINS JUSTIN ARTHUR TERESA M	90.16 29.20	143	APPLEATCHA LAND LLC	1/4 OF 1/2 INT LESS EAGLE SEAM 11 AC STRANGE CREEK COAL	24.36
303612	BARKER MARTY & EVA	41.73	144	APPLEATCHA LAND LLC	COAL 1/4 OF 1/2 INT 101 STRANGE	
303615 303645	BEAN JOHN & BRENDA BP MINERAL HOLDINGS	237.42 31.68	145	APPLEATCHA LAND LLC	CREEK COAL 1/4 OF 1/2 INT 101 AC STRANGE	24.36
303648 303651	BROWN JAMES E & LORETTA BROWN TRISTAN	87.25 468.51	146	APPLEATCHA LAND LLC	CREEK 1/4 INT LESS EAGLE SEAM 1 1/4 AC	24.36
303656 303665	BURDETTE JANETTE	105.80			STRANGE CREEK COAL	24.36
303681	C PROP LLC CHAPMAN LARRY	121.91 65.61	147 148	APPLEATCHA LAND LLC APPLEATCHA LAND LLC	COAL 1/3 INT 102.5 AC STRANGE CREEK COAL 1/2 INT 35 WILSON RIDGE	24.36
303683 303684	CLEAVENGER SAMUEL & BEVERLY COBB THOMAS	365.72 394.66	149 150	APPLEATCHA LAND LLC APPLEATCHA LAND LLC	COAL 1/2 INT 1 AC STRANGE CREEK COAL 14 AC & 27 RDS WTS GROVES	24.36 24.36
303688 303697	COLLINS BONNIE CUMMINGS BELINDA	126.65 51.85	151 152	APPLEATCHA LAND LLC APPLEATCHA LAND LLC	COAL 1/3 OF 1/3 INT 42.5 AC WTS GROVES COAL 1/3 INT 50 AC WTS GROVES	24.36 24.36
303701	CUMMINGS ROBERT D & SHIRLEY	556.43	153	APPLEATCHA LAND LLC	COAL 1/3 INT 50 AC WTS GROVES	24.36
303725 303729	DAVIS DAVID R DAVIS KENNETH & LORETTA	800.01 630.73	154 155	APPLEATCHA LAND LLC APPLEATCHA LAND LLC	COAL 1/2 OF 1/2 INT 157 AC SAND FORK COAL 1/3 INT 50 AC WTS GROVES	24.36 24.36
303739 303787	DEEMS DEBRA DRAKE BESSIE	81.46 24.36	156	APPLEATCHA LAND LLC	(LESS O&G) LESS EAGLE SEAM 9553.25 AC WTS BUFFALO MIN	567.33
303788 303825	DRAKE DARRELL R ELTON ENERGY	169.85 11279.22	157	APPLEATCHA LAND LLC	(LESS O&G) LESS EAGLE SEAM 34.5 AC	24.36
303838	FRYE DANYAEL	29.77	158	APPLEATCHA LAND LLC	WTS BUFFALO & ELK MIN (LESS O&G) LESS EAGLE SEAM 2.06 AC	
303839 303854	FRYE OWEN GROSE ALEXANDER	57.80 289.75	159	APPLEATCHA LAND LLC	BUFFALO MIN (LESS O&G) LESS EAGLE SEAM .96 AC	24.36
303878 303897	HAYS & CO INC HUTCHINSON PATTI T AGENT	24.36 27.87	160	APPLEATCHA LAND LLC	SAND FORK MIN COAL LESS EAGLE SEAM 52 AC SAND	24.36
303907	JCR PETROLEUM INC	28.57			FORK	24.36
303910 303916	JESPERSON ROBERT JONES JOYCE A	223.14 214.39	161	APPLEATCHA LAND LLC	COAL LESS EAGLE SEAM 50 AC ROCK CAMP	35.94
303919 303921	JP MORGAN CHASE BANK NA TRUST KEATON DEBBIE	27.32 59.09	162	APPLEATCHA LAND LLC	COAL LESS EAGLE SEAM 62 AC DILLE RUN	24.36
303932 303937	KNOTTS TERRY LEFTWICH BILLY & TABITHA	320.38 153.57	163 164	APPLEATCHA LAND LLC APPLEATCHA LAND LLC	COAL 35 AC WILSON RIDGE COAL 120 AC DILLE RUN	24.36 60.11
303957	MCQUILLEN EMILY	490.44	165	APPLEATCHA LAND LLC	COAL LESS EAGLE SEAM 67 AC ROCK	
303983 304007	MILLER ROCKMAN MYLES RICKY OR ELIZABETH	230.24 66.27	166	APPLEATCHA LAND LLC	CAMP COAL LESS EAGLE SEAM 100 AC ROCK	24.36
304009 304026	NEELY NAOMI LOUISE PAULEY LISA	27.40 219.16	167	APPLEATCHA LAND LLC	CAMP COAL 39 AC STRANGE CREEK	24.36 24.36
304069	PYATT JORDAN M	285.76	168	APPLEATCHA LAND LLC	COAL 95 AC ST CRK & GROVES	24.36
304072 304095	RAZON LIZA REVELS CHARLES	33.47 419.34	169 170	APPLEATCHA LAND LLC APPLEATCHA LAND LLC	COAL 30.5 AC STRANGE CREEK & GROVES COAL 82 AC STRANGE CRK & GROVES	
304104 304106	ROBINSON GREGORY ROGERS JOHN	37.97 25.00	171 172	APPLEATCHA LAND LLC APPLEATCHA LAND LLC	COAL 145 AC STRANGE CRK & GROVES GROVES COAL 105 AC STRANGE CREEK &	
304111 304228	ROSSMAN REGINA ROUZER OIL COMPANY	68.77 47.29	173 174	APPLEATCHA LAND LLC APPLEATCHA LAND LLC	COAL 51 AC STRANGE CRK & GROVES COAL LESS EAGLE SEAM 108.74 AC WTS	
304274	SMITH BASIL W JR & TERRI	859.67			DOG RUN	25.79
304294 304300	STRICKLAND JACOB TAYLOR DONALD	24.36 43.47	175 176	APPLEATCHA LAND LLC APPLEATCHA LAND LLC	COAL 55 AC GROVES & STRANGE CREEK COAL 9 AC GROVES & STRANGE CREEK	
304312 304315	TOWNSEND MATTHEW TOWNSEND STEVEN O	341.00 26.52	177	APPLEATCHA LAND LLC	COAL LESS EAGLE SEAM 28 AC WTS BUFFALO	24.94
304316 304318	TRIPLETT LILLIE TRIPLETT RICHARD	251.76 580.77	178	APPLEATCHA LAND LLC	COAL LESS EAGLE SEAM 58 AC WTS BUFFALO	35.21
304321	UNDERWOOD BOBBY J & AMANDA L	281.08	179	APPLEATCHA LAND LLC	O&G 1/2 INT LESS EAGLE SEAM 50 AC	
304326 304337	WALKER EDWARD WILLIAMS HOMER	76.26 28.69	180	APPLEATCHA LAND LLC	FAWN RUN MIN LESS COAL LESS EAGLE SEAM 30 AC COW RUN	
304342 304348	WOODS RICKIE G YOUNG SAMANTHA	145.47 75.89	181 182	APPLEATCHA LAND LLC APPLEATCHA LAND LLC	COAL 1/6 INT 19 AC S S ELK (LESS O&G) LESS EAGLE SEAM 50 AC	24.36
304363 0600000098-S	TOWNSENDS APPLIANCE HEATING BISHOP JOHN A	$\begin{array}{c} 184.61\\ 86.40\end{array}$			WTS BUFFALO MIN	24.50
060000087-S	BROWN PAUL & CAROLYN	635.70	183 184	APPLEATCHA LAND LLC APPLEATCHA LAND LLC	COAL 1/8 OF 1/2 INT 7 AC STRANGE CREEK (LESS O&G) LESS EAGLE SEAM 8.334 AC	2
0600000129-S 0600000125-S	BROWN STEVEN A BRYANT MICHAEL OR STEPHANY	165.86 467.36	185	APPLEATCHA LAND LLC	ROCK CAMP MIN (LESS O&G) LESS EAGLE SEAM 1.1 AC	24.36
060000082-S 0600000010-S	BURFORD BROOKLYN CALDWELL JASON ALAN & TAMARA	296.15 539.36	186	APPLEATCHA LAND LLC	WTS DOG ŔUN MIN MIN LESS O&G LESS EAGLE SEAM 40 A0	24.36
060000012-S	CLARK PATRICIA ANN	138.98			GROVES & STRANGE CREEK	24.36
0600000092-S 0600000005-S	CUMMINGS ALEXIS CYERRA ALLEN	100.40 173.23	187	APPLEATCHA LAND LLC	(LESS O&G) LESS EAGLE SEAM 25 AC ROCK CAMP MIN	24.36
0600000070-S 0600000015-S	DARNELL PATRICIA & DAVIS ALEXANDER & KACEY	161.05 64.33	188	APPLEATCHA LAND LLC	MIN LESS O&G 84 AC STRANGE CREEK & GROVES	24.36
0600000075-S 0600000108-S	DOTSON SIDNEY FAHNESTOCK STEPHANIE J OR	119.73 168.24	189	APPLEATCHA LAND LLC	MIN LESS O&G LESS EAGLE SEAM 60 AG GROVES & STRANGE CREEK	
060000067-S	GODBEY DANA & KATRINA	113.22	190	APPLEATCHA LAND LLC	(LESS O&G) LESS EAGLE SEAM 4176.75 AC	2
060000059-S 060000074-S	GREEN SAMUEL HAYNES HENRY	24.59 90.28	191	APPLEATCHA LAND LLC	DOH MIN LESS O&G 74.76 AC BUFFALO	328.41
0600000133-S 060000003-S	HOLCOMB JOSHUA R & NICOLE KEATON DEBBIE	218.71 144.53	192	APPLEATCHA LAND LLC	LESS ROWS TO O&G 1/2 INT LESS EAGLE SEAM 186 AC	24.36
060000026-S	LANE ANGELA	235.25			ROBINSON FORK MIN LESS	24.36 24.36
060000071-S 060000028-S	MILLER DARELL & ANGELA MORRIS JAMES R	202.19 444.31	193 194	APPLEATCHA LAND LLC APPLEATCHA LAND LLC	MIN LESS O&G LOT WTS BUFFALO DOH MIN LESS O&G 50 AC WTS	24.36
060000030-S 0600000133-S	NEWHOUSE WILLIAM P IV NEWHOUSE WILLIAM P IV	37.45 54.34	195	APPLEATCHA LAND LLC	BUFFALO LESS ROWS TO MIN LESS O&G LOT WTS BUFFALO	24.36 24.36
0600000118-S 0600000206-S	PAULEY ANTHONY & ASHLEY MIDKIF PAULEY ANTHONY & ASHLEY MIDKIF	97.63 101.76	195	APPLEATCHA LAND LLC	(LESS O&G) LESS EAGLE SEAM 79 AC	40.13
060000216-S	PAULEY ANTHONY & ASHLEY MIDKIF	157.21	197	APPLEATCHA LAND LLC	ROCK CAMP MIN LESS 2 ROWS MIN LESS O&G 9582.54 AC	5
0600000224-S 0600000137-S	PAULEY ANTHONY & ASHLEY MIDKIF PRITT TIMOTHY & TRACY LYNN	140.78 203.21	198	APPLEATCHA LAND LLC	WTS BUFFALO & ELK COAL 98 AC WTS BUFFALO	24.36 24.50
0600000104-S 0600000043-S	SALYERS JOSHUA & LISA SAMS REBECCA	120.39 519.21	206 207	ASBURY JOHN W ASBURY LOIS G	SUR 4.3 AC GROVES CREEK	225.03 113.69
060000090-S	TAYLOR MADE FARMS	168.86	214	BAILES ALBERT	MIN 3/24 INT 63.75 AC WTS DOG RUN	24.36
0600000190-S 0600000222-S	TAYLOR MADE FARMS TAYLOR MADE FARMS	195.44 273.78	217 234	BAILEY LOUISE BEASLEY DONNA HAMRICK	1/8 OF 1/2 INT 7 AC STRANGE CREEK MIN (2 H) SUR 2.68 AC WTS SAND FORK	113.42
060000061-S 0600000053-S	WALKER ANGELA WITHROW HELEN	403.19 49.85	254 268	BIRD ANNA JEAN BOARD JANNETTE	MIN 1/2 OF 1/3 INT 10 AC WTS BUFFALO MIN 1/4 OF 1/6 INT 39 AC SAND FORK	24.36 24.36
	ling a West Virginia business registration certificate unde		283 344	BOZZI CONNIE CEASE BUTCHER DAVID K	SUR LOT STRANGE CREEK	145.54 300.19
twelve, chapter eleven	of this code who does not pay all delinquent personal pr	operty taxes shall have his	381	CANFIELD JAMES F II	SUR 1.83 AC WTS BUFFALO	106.69
	o do business in this state suspended until the delinquency		427 428	CARTER MATTHEW R ETUX CARTER MATTHEW RUSSELL ETAL	SUR 2 AC & ROW S S ELK LIFE EST CONNIE S CARTER & 19.46 AC	467.41
	or deputy sheriff or collector) of the County of Clay, do so		516		S S ELK SUR LESS ROW	85.44 27.53

I, Allen King, sheriff (or deputy sheriff or collector) of the County of Clay, do swear that the foregoing list is, to the best of my knowledge and belief, complete and accurate, and that I have received none of the taxes listed therein. May 1, 2024.

Continued on next page

85.44 27.53 24.36

96.46

S S ELK SUR LESS ROW 1/6 INT MIN 200 AC DOG RUN 1/6 INT MIN 58.5 AC DOG RUN

SUR .47 AC STRANGE CK & GROVES

637 (3)

516 517

COG 2 LLC COG 2 LLC

DANCY ROGER ETAL

				UAL	
	QUENT REAL ESTATE LIST LO DISTRICT continued from previou			1764	SCI
643 644	DAVIS DAVID ETAL DAVIS DAVID ETAL	SUR 12.20 AC WTS GROVES SUR 6 AC S S ELK	66.92 44.34	1765	SCI
645 667	DAVIS DAVID ETAL DEEMS CHARLES FORD	SUR 1.92 AC WTS GROVES SUR 1.88 AC ROCK CAMP	36.52 79.08	1766	SCI
716	DOWNS MARY W	MIN 1/3 OF 1/3 OF 3/4 INT 20 AC STANDING ROCK	24.36	1767	SCI
717	DOWNS MARY W	MIN 1/3 OF 1/3 OF 1/6 INT 66 2/3 AC WTS BUFFALO	24.36	1768	SCI
718	DOWNS MARY W	MIN 1/3 OF 1/3 OF 1/6 INT 200 AC WTS BUFFALO	24.36	1769	SCI
719	DOWNS MARY W	MIN 1/3 OF 1/3 OF 2/6 INT 58.5 AC WTS BUFFALO	24.36	1770	SC
788 791	ERSKINE JOSIE L FACEMIRE JAMES A ETAL	1/2 OF 1/2 INT O&G LOTS 3-14 IVYDALE 1/4 OF 1/2 INT COAL 101 AC STRANGE	28.11	1771	SCI
792 827	FACEMIRE JAMES A ETAL FRAME TONY L	CREEK 1/2 OF 1/3 INT O&G 39 AC WTS GROVES SUR 3.10 AC STRANGE CREEK	24.36 24.36 473.93	1772 1773 1774	SCI SCI SCI
827 844	GIBSON BERTHA	MIN COAL OUT 312 AC STRANGE CREEK 1/4 INT	33.61	1774 1775 1776	SCI SCI
862	GIBSON TERRY A	LIFE EST CHRISTINA S GIBSON 2.487 AC	159.18	1777	SCI
891 924	GRAHAM W H HALL O L	O&G 1/5 INT 2300 AC SAND FORK 2/3 OF 1/8 & 1/2 OF 1/8 INT LT IVYDALE	99.93	1778 1779	SCI SCI
925	HALL O L	MIN 2/3 OF 1/2 & 1/2 OF 1/3 OF 1/2 1400.75 AC	24.36	1780	SC
926	HALL O L	S S ELK O&G & 1/3 OF 1/2 OF 3/32 66 LAFRIN LAND	24.94	1781 1782	SCI SCI
927	HALL O L	O&G 2/3 OF 3/32 1/32 & 1/3 OF 1/2 OF 2/32 INT 56 AC GRACE	24.36	1783	SCI
928	HALL O L	ROSS LD O&G 2/3 OF 2/3 & 1/2 OF 1/3 INT 5 ADJ IVYDALE O&G		1784	SCI
970 971 072	HAMRICK WILLIS ETAL HAMRICK WILLIS ETUX	SUR 4.25 AC WTS GROVES SUR 5 AC GROVES	91.61 76.10	1785	SCI
	HANSHAW TRACY A HICKMAN JACK M	MIN COAL OUT 98.75 AC S S ELK SUR 1/4 INT 2.75 AC STRANGE CREEK	38.11 64.82	1786	SCI
1075 1076 1087	JACKSON ROBERT L JACKSON ROBERT L JARVIS JOHN K	SUR 5 AC FLAT FORK SUR .50 AC FLAT FORK 1/2 OF 1/3 OF 1/8 INT MIN LOT IVYDALE	40.85 35.64 24.36	1787	SCI
1087	JARVIS JOHN K	1/2 OF 1/3 OF 1/2 INT O&G 1400.75 AC S S ELK	40.28	1788	SCI
1089	JARVIS JOHN K	& 1/3 OF 1/2 OF 3/32 INT 66 LAFRIN LAND O&G 2/3 OF 3/32		1789	SCI
1090	JARVIS JOHN K	& 1/3 OF 1/2 OF 2/32 INT O&G 56AC GRACE ROSS LD 2/3 OF 1/32	24.36	1790	SCI
1091 1099	JARVIS JOHN K JEFFREY DAVID BRYANT	2/3 & 1/2 OF 1/3 INT 5 ADJ IVYDALE O&G FEE 1/4 INT LT 38 IVYDALE	24.36 24.50	1791	SCI
1101 1128	JEFFREY ROGER LEE KESSLER RUSSELL G	FEE 1/4 INT LT 38 IVYDALE SUR 16.57 AC WTS GROVES	24.50 152.92	1792	SCI
1145	KING MITCHEL H	MIN 1/2 OF 1/2 INT LESS COAL 167 AC WTS BUFFALO & DOG RUN	24.36	1793	SCI
1146	KING MITCHEL H	MIN 1/2 OF 1/2 INT LESS COAL 50 AC WTS BUFFALO & DOG RUN	24.36	1794	SCI
1147	KING MITCHEL H	(LESS COAL) 1/2 OF 1/2 INT 50 AC DOG RUN MIN	24.36	1801 1819	SH. SIN
1148	KING MITCHEL H	MIN 1/2 OF 1/2 INT LESS COAL 70 AC DOG RUN	24.36	1824 1855	SIZ SP/
1149 1157	KING MITCHELL H KNIGHT WILLIAM F	O&G 18.75 AC S S ELK SUR 196/768 INT 14 AC IVYDALE	24.36 30.73	1856 1857	SPA SPA
1198	LEGG MONICA	SUR LESS ROW (T) .25 AC S S ELK & S OF RR	49.54	1909	STU
1226 1227	MAGOUN BESSIE MAE MAGOUN BESSIE MAE	1/6 INT MIN 68 AC FRAMES RUN 1/6 INT O&G 120.5 AC FRAMES RUN SUB 24 80 AC EL AT FORK	24.36 24.36 101.17	1910	STU
1254 1357 1396	MCCUNE CHARLES L MOHLER WILLIAM E II MULLINS CHRISTOPHER T ETAL	(BYRNE) MIN 100 AC S S ELK & BIG RUN	39.26 230.24	1911 1912	STU STU
1390 1449 1451	MURPHY LOGAN R MURPHY NINA F	SUR 2 AC SAND FORK SUR (T) .46 AC SAND FORK 2/6 INT O&G 55 AC WTS DOG RUN	53.01 24.36	1912	TH
1451 1452 1453	MURPHY RUSSELL II MURPHY SHAWN E ETAL	SUR (T) 3.53 AC WTS BUFFALO	90.80 140.33	1907	TH
1454 1455	MURPHY SHAWN E ETAL MURPHY SHAWN E ETAL	SUR 2 AC SAND FORK	23.92 260.23	1985 2033	TIN TU
1456 1457	MURPHY SHAWN E ETAL MURPHY SHAWN E ETAL	SUR 23 AC SAND FORK SUR 2 AC SAND FORK	65.61 23.92	2039 2040	VA VA
1462 1463	MYERS ROBERT JAN ETUX MYERS ROBERT JAN ETUX	SUR 2 AC GROVES	46.06 926.99	CLAY 2444	
1521	OHIO VALLEY UNIVERSITY INC	COAL 1/4 OF 1/2 INT 11 AC STRANGE CREEK	24.36	2466 2512	BA DA
1522	OHIO VALLEY UNIVERSITY INC	1/4 INT (LESS CB METHANE) 5.64 AC STRANGE CREEK COAL	24.36	2513 2514	DA DA
1523	OHIO VALLEY UNIVERSITY INC	COAL (LESS C B METHANE) 1 AC STRANGE CREEK	24.36	2515 2516	DA DA
1533 1534	PARRISH GARY DALE ETUX PATTERSON DAVID ETAL	FEE 1 AC WTS GROVES	152.05 27.24	2517 2520	DA DE
1535 1536 1603	PAXTON J R HRS PAXTON RICHARD T REED JOE W	2/6 INT SUR 35 AC WTS BUFFALO 4/6 INT SUR 35 AC WTS BUFFALO 1/4 INT MIN 56 AC S S ELK	66.04 112.09 24.36	2521 2549 2550	DE DU DU
1603	REED JOE W REED JOE W	1/4 INT O&G 56 AC WTS DOG RUN & BUFFALO	24.30	2553 2553 2554	DU DU DU
1605 1606	REED JOE W REED JOE W	1/8 INT MIN 82 AC FLAT FORK 1/4 INT MIN 50 AC BUFFALO	24.36 24.36	2555	DU ERS
1607 1608	REED JOE W REED JOE W	1/4 INT O&G 66 AC S S ELK 1/4 INT MIN 70 AC WTS DOG RUN &	24.36	2567	ER
1609	REED JOE W	BUFFALO 1/4 INT MIN 167 AC WTS DOG RUN &	26.66	2569 2577	FAI FIT
1610	REED JOE W	BUFFALO 1/4 INT MIN 50 AC WTS GROVES &	36.23	2580 2584	FU GA
1611	REED JOE W	BUFFALO 1/4 INT O&G 60 AC WTS GROVES &	24.36	2592	GII
1612 24.36	REED JOE W	BUFFALO 1/4 INT MIN 36 ACS WTS DOG RUN & BUI	24.36 FFALO	2605 2606	HA
1638 1639	ROBINSON ROBIN J ROGERS BOBBY L	SUR 6 AC WTS GROVES SUR 2/4 INT 5 AC & 90 SQ RDS ENOCH	47.20 99.93		HA HA
1669	ROSE RICHARD ALLEN ETUX	SUR (LIFE EST PATRICIA LEGG) 23.75 AC	358.68	2614	НО
1684 1696	SALISBURY MILDRED SALVATION ARMY CHARLESTON	O&G 50 AC WTS BUFFALO COAL 1/2 INT 167 AC WTS BUFFALO &	28.69	2626 2627	HU HU
1697	AREA SALVATION ARMY CHARLESTON	DOG RUN COAL 1/2 INT 50 AC WTS BUFFALO &	30.73	2638	JAF
1698	AREA SALVATION ARMY CHARLESTON	DOG RUN COAL 1/2 INT 50 AC DOG RUN	24.36 24.36		JAF
1699	AREA SALVATION ARMY CHARLESTON	COAL 1/2 INT 50 AC DOG RUN	24.94	2670 2677	MA MC
1700	AREA SALVATION ARMY CHARLESTON	COAL 1/2 INT 70 AC DOG RUN	24.36	2682 2767	MIC
1743	SCREAMING EAGLE COAL LLC	AREA TR A4 (EAGLE COAL SEAM) 172.60 AC		2795 2797	PRI RA
1744	SCREAMING EAGLE COAL LLC	WTS BUFFALO & ELK (O&G OUT) EAGLE COAL SEAM 107 AC PORINSON FORK MIN	24.36	2859 2865 2894	STO STO
1745	SCREAMING EAGLE COAL LLC	ROBINSON FORK MIN (LESS O&G) EAGLE SEAM 46 AC BUFFALO MIN	28.98 24.36	2894 HENR 2998	WI R Y D I AD
1746	SCREAMING EAGLE COAL LLC	(LESS O&G) EAGLE COAL SEAM 20 AC WTS GROVES MIN	24.30	2998 2999 3009	AD AD AD
1747	SCREAMING EAGLE COAL LLC	(LESS O&G) EAGLE COAL SEAM 80 AC DOG RUN MIN	24.36	3010 3011	AD AD AD
1748	SCREAMING EAGLE COAL LLC	(LESS O&G) EAGLE COAL SEAM 36.5 AC DOG RUN MIN	24.79	3020	AD AP
1749	SCREAMING EAGLE COAL LLC	2/6 OF 1/4 INT EAGLE SEAM 1.25 AC STRANGE CREEK COAL	24.36	3105 3106	AP AP
1750	SCREAMING EAGLE COAL LLC	COAL 1/4 INT EAGLE SEAM 1 1/4 AC STRANGE CREEK	24.36	3107	AP
1751	SCREAMING EAGLE COAL LLC	1/2 INT EAGLE SEAM 119.5 AC IVYDALE COAL	24.36	3108	AP
1752	SCREAMING EAGLE COAL LLC	1/2 INT EAGLE SEAM 71 7/8 AC IVYDALE COAL	24.36	3109	AP
1753 1754	SCREAMING EAGLE COAL LLC	1/2 INT EAGLE SEAM 5 1/4 AC IVYDALE COAL 1/2 INT EAGLE SEAM 21 AC	24.36	3110 3111	AP AP
1755	SCREAMING EAGLE COAL LLC	IVYDALE COAL 1/2 INT EAGLE SEAM 56 AC STRANGE	24.36		AP
1755	SCREAMING EAGLE COAL LLC	CREEK COAL 1/4 INT EAGLE SEAM 2/3 AC STRANGE	24.36	3113	AP
1757	SCREAMING EAGLE COAL LLC	CREEK COAL 1/4 INT EAGLE SEAM 6 AC STRANGE	24.36	3114	AP
1758	SCREAMING EAGLE COAL LLC	CREEK COAL 1/2 OF 1/4 INT EAGLE SEAM 20 AC	24.36	3115	AP
1759	SCREAMING EAGLE COAL LLC	STRANGE CREEK COAL 1/4 INT EAGLE SEAM 5.64 AC STRANGE	24.36	3116 3117 3118	AP AP
1760	SCREAMING EAGLE COAL LLC	CREEK COAL 1/4 OF 1/2 INT EAGLE SEAM 11 AC STRANGE CREEK COAL	24.36 24.36	3118 3119 3120	AP AP AP
1761	SCREAMING EAGLE COAL LLC	1/4 INT EAGLE SEAM 1 1/4 AC STRANGE CREEK COAL	24.36 24.36	3120 3121 3122	AP AP AP
1762	SCREAMING EAGLE COAL LLC	1/2 OF 1/4 INT EAGLE SEAM 15 AC STRANGE CREEK COAL	24.36	3123 3124	AP AP
1763	SCREAMING EAGLE COAL LLC	1/4 INT EAGLE SEAM 2/3 AC STRANGE CREEK COAL	24.36	3125 (4)	AP

764 765		
	SCREAMING EAGLE COAL LLC	1/4 INT EAGLE SEAM 1 1/4 AC STRANGE
65		CREEK COAL 24.36
	SCREAMING EAGLE COAL LLC	1/4 INT EAGLE SEAM 2/3 AC STRANGE
66	SCREAMING EAGLE COAL LLC	CREEK COAL 24.36 1/4 OF 1/2 INT EAGLE SEAM 11 AC
00	SCREAMING EAGLE COAL LEC	STRANGE CREEK COAL 24.36
67	SCREAMING EAGLE COAL LLC	1/4 INT EAGLE SEAM 1 1/4 AC STRANGE
160	SCREAMING EACLE COAL LLC	CREEK COAL 24.36
68	SCREAMING EAGLE COAL LLC	(LESS O&G) EAGLE SEAM 9553.25 AC WTS BUFFALO MIN 294.39
69	SCREAMING EAGLE COAL LLC	(LESS O&G) EAGLE SEAM 34.5 AC WTS
		BUFFALO & ELK MIN 24.36
70	SCREAMING EAGLE COAL LLC	(LESS O&G) EAGLE SEAM 2.06 AC BUEFALO MIN 24 36
71	SCREAMING EAGLE COAL LLC	BUFFALO MIN 24.36 (LESS O&G) EAGLE SEAM .96 AC SAND
/1	SCREAMING EAGLE COAL LEC	FORK MIN 24.36
72	SCREAMING EAGLE COAL LLC	COAL EAGLE SEAM 52 AC SAND FORK 24.36
73	SCREAMING EAGLE COAL LLC	COAL EAGLE SEAM 50 AC ROCK CAMP 24.36
74	SCREAMING EAGLE COAL LLC	COAL EAGLE SEAM 62 AC DILLE RUN 24.36
75 76	SCREAMING EAGLE COAL LLC SCREAMING EAGLE COAL LLC	COAL EAGLE SEAM 67 AC ROCK CAMP 24.36 COAL EAGLE SEAM 100 AC ROCK CAMP 24.36
77	SCREAMING EAGLE COAL LLC	COAL EAGLE SEAM 100 AC ROCK CAMI 24.50 COAL EAGLE SEAM 108.74 AC WTS
		DOG RUN 25.79
78	SCREAMING EAGLE COAL LLC	COAL EAGLE SEAM 28 AC WTS BUFFALO 24.36
79 80	SCREAMING EAGLE COAL LLC SCREAMING EAGLE COAL LLC	COAL EAGLE SEAM 58 AC WTS BUFFALO 24.36 LESS O&G 1/2 INT EAGLE SEAM 50 AC
80	SCREAMING EAGLE COAL LEC	FAWN RUN MIN 24.36
81	SCREAMING EAGLE COAL LLC	COAL EAGLE SEAM 30 AC COW RUN 24.36
/82	SCREAMING EAGLE COAL LLC	(LESS O&G) EAGLE SEAM 50 AC WTS
107	SCREAMING FACIE COAL LLC	BUFFALO MIN 24.36
'83	SCREAMING EAGLE COAL LLC	1/8 OF 1/2 INT EAGLE SEAM 7 ACSTRANGE CREEK COAL24.36
'84	SCREAMING EAGLE COAL LLC	(LESS O&G) EAGLE SEAM 8.334 AC
		ROCK CAMP MIN 24.36
85	SCREAMING EAGLE COAL LLC	(LESS O&G) EAGLE SEAM 1.1 AC WTS DOG RUN MIN 24.36
86	SCREAMING EAGLE COAL LLC	MIN LESS O&G EAGLE SEAM 40 AC
		GROVES & STRANGE CREEK 24.36
87	SCREAMING EAGLE COAL LLC	(LESS O&G) EAGLE SEAM 25 AC ROCK
88	SCREAMING EAGLE COAL LLC	CAMP MIN 24.36 MIN (LESS O&G) EAGLE SEAM 60 AC
50	2 STALINING LAULE COAL LLC	GROVES & STRANGE CREEK 24.36
89	SCREAMING EAGLE COAL LLC	(LESS O&G) EAGLE SEAM 4176.75 AC
100	SODE AMING EAGLE CONTACT	WTS BUFFÁLO MIN 636.98
'90	SCREAMING EAGLE COAL LLC	DOH MIN LESS O&G EAGLE SEAM 74.76 AC BUFFALO LESS ROWS TO 24.36
91	SCREAMING EAGLE COAL LLC	LESS O&G 1/2 INT EAGLE SEAM 186 AC
		ROBINSON FORK MIN 24.36
92	SCREAMING EAGLE COAL LLC	DOH MIN LESS O&G EAGLE SEAM 50 AC
93	SCREAMING EAGLE COAL LLC	WTS BUFFALO LESS ROWS TO 24.36 (LESS O&G) EAGLE SEAM 79 AC ROCK
	- Star him to PROPE COAL FEC	CAMP MIN 24.36
'94	SCREAMING EAGLE COAL LLC	LESS 2 ROWS MIN LESS O&G 9582.54 AC
201	SHAFEED SHAWN ETAL	WTS BUFFALO & ELK 24.36 SUB 1 20 AC WTS DULLE PUN 365.78
801 819	SHAFFER SHAWN ETAL SIMONS DAKOTA T ETAL	SUR 1.20 AC WTS DILLE RUN365.78SUR .50 AC WTS BUFFALO21.07
319 324	SIMONS DAKOTA TETAL SIZEMORE EDWARD J	SUR LOT 41 WTS BUFFALO 25.21
355	SPANGLER MAHLON	SUR 3.94 AC WTS DOG RUN 267.18
856	SPANGLER MAHLON ETUX	SUR 42.46 AC WTS BUFFALO 101.67 MIN 3/24 INT 63 75 AC WTS DOG PLIN 24 36
357 909	SPANGLER MAHLON ETUX STUCK NEVA W	MIN 3/24 INT 63.75 AC WTS DOG RUN 24.36 MIN 1/3 OF 1/3 OF 3/4 INT 20 AC 24.36
51		STANDING ROCK 24.36
010	STUCK NEVA W	MIN 1/3 OF 1/3 OF 1/6 INT 66 2/3 AC
911	STUCK NEVA W	WTS BUFFALO 24.36 MIN 1/3 OF 1/3 OF 1/6 INT 200 AC WTS
11	SIUCK NEVA W	BUFFALO 24.36
12	STUCK NEVA W	MIN 1/3 OF 1/3 OF 2/6 INT 58.5 AC WTS
-		BUFFALO 24.36
967	THOMAS BETTY	MIN LESS COAL 1/2 OF 1/3 INT 98 AC WTS BUFFALO 24.36
970	THOMAS DAYTON ETUX	SUR & ROW 67 AC WTS GROVES 259.26
85	TINNELL BEATRICE HRS	FEE (COAL OUT) 35 AC WTS GROVES 164.50
)33)39	TURNER L D HRS VAUGHAN IRMA JEAN GOAD	FEE (1/2 O&G OUT) 45 AC WTS GROVES 205.48 1/6 INT MIN 68 AC FRAMES RUN 24.36
)39)40	VAUGHAN IRMA JEAN GOAD VAUGHAN IRMA JEAN GOAD	1/6 INT MIN 68 AC FRAMES RUN 24.36 1/6 INT O&G 120.5 AC FRAMES RUN 24.36
LAY	MUNICIPALITY DISTRICT	
44	ADKINS MICHAEL ETAL BAUMAN IO FLAINE	SUR LOTS 51-53 INC CARR ADDN 163.55 SUR 1/2 INT 48X40 COR LOC & CHEST ST 190.15
66 512	BAUMAN JO ELAINE DACAL GREG ETAL	SUR 1/2 INT 48X40 COR LOC & CHEST ST 190.15 SUR .50 AC S S ELK 90.80
512	DACAL GREG ETAL DACAL GREG ETAL	SUR .20 AC REED ADDN 43.98
514	DACAL GREG ETAL	SUR 21600 SQ FT REED ADDN 112.50
515	DAVIS DAVID ETAL	SUR LT 31 CARR ADD 65.69
516 517	DAVIS DAVID ETAL DAVIS DAVID ETAL	SUR LT 32-33 CARR ADD 75.96 FEE 9/64 INT 3 AC EAGLE BEND 33.90
517 520	DAVIS DAVID ETAL DENNIS KEVIN ETAL	SUR PT LOT 36-39 INC CH STREET 576.12
521	DENNIS KEVIN ETAL	SUR PT LT 39 CH ST 741.69
549	DUFFY KEVIN C	SUR LT 71 MAIN STREET 316.92
50	DUFFY KEVIN C	
50 53	DUNN SHILI ZECEED	SUR 1/2 INT LT 1 BC STAR HARD ADDN 155.60
53	DUNN S JILL ZEGEER DUNN S JILL ZEGEER	1/3 OF 1/2 INT LOT 97 CARR ADDN SUR 29.53
	DUNN S JILL ZEGEER DUNN S JILL ZEGEER	1/3 OF 1/2 INT LOT 97 CARR ADDN SUR 29.53 SUR 1/3 OF 1/2 INT LT 53 REED ADDN 33.72 SUR 1/3 OF 1/2 INT LOT 54 REED ADDN 34.09
53 54	DUNN S JILL ZEGEER DUNN S JILL ZEGEER ERSKINE JOSIE L	1/3 OF 1/2 INT LOT 97 CARR ADDN SUR 29.53 SUR 1/3 OF 1/2 INT LT 53 REED ADDN 33.72 SUR 1/3 OF 1/2 INT LOT 54 REED ADDN 34.09 SUR 1/2 OF 1/2 INT LOT EAGLE BEND 34.09
53 54 555 666	DUNN S JILL ZEGEER DUNN S JILL ZEGEER ERSKINE JOSIE L	1/3 OF 1/2 INT LOT 97 CARR ADDN SUR 29.53 SUR 1/3 OF 1/2 INT LT 53 REED ADDN 33.72 SUR 1/3 OF 1/2 INT LOT 54 REED ADDN 34.09 SUR 1/2 OF 1/2 INT LOT EAGLE BEND 34.09
53 54 555 666	DUNN S JILL ZEGEER DUNN S JILL ZEGEER ERSKINE JOSIE L	1/3 OF 1/2 INT LOT 97 CARR ADDN SUR 29.53 SUR 1/3 OF 1/2 INT LT 53 REED ADDN 33.72 SUR 1/3 OF 1/2 INT LOT 54 REED ADDN 34.09 SUR 1/2 OF 1/2 INT LOT EAGLE BEND 34.09
53 54 555 666	DUNN S JILL ZEGEER DUNN S JILL ZEGEER ERSKINE JOSIE L	1/3 OF 1/2 INT LOT 97 CARR ADDN SUR 29.53 SUR 1/3 OF 1/2 INT LT 53 REED ADDN 33.72 SUR 1/3 OF 1/2 INT LOT 54 REED ADDN 34.09 SUR 1/2 OF 1/2 INT LOT EAGLE BEND 34.09
553 554 555 566 567 569 577 580	DUNN S JILL ZEGEER DUNN S JILL ZEGEER ERSKINE JOSIE L ERSKINE JOSIE L FARRAR ROBERT FITZWATER CHARLES E FUGATE AOUAYLA	1/3 OF 1/2 INT LOT 97 CARR ADDN SUR 29.53 SUR 1/3 OF 1/2 INT LT 53 REED ADDN 33.72 SUR 1/3 OF 1/2 INT LOT 54 REED ADDN 34.09 SUR 1/2 OF 1/2 INT LOT 54 REED ADDN 34.09 (150X167) 32.94 MIN 1/2 OF 2/3 INT 3 AC SALISBURY TR 25.71 SUR LOT 4 EAGLE BEND 308.34 SUR LOT 4 EAGLE BEND 25.71 SUR LT 86-88 CARR ADD 144.48
553 554 555 566 567 569 577 580 584	DUNN S JILL ZEGEER DUNN S JILL ZEGEER ERSKINE JOSIE L ERSKINE JOSIE L FARRAR ROBERT FITZWATER CHARLES E FUGATE AQUAYLA GARRON MCKINNEY LLC	1/3 OF 1/2 INT LOT 97 CARR ADDN SUR 29.53 SUR 1/3 OF 1/2 INT LT 53 REED ADDN 33.72 SUR 1/3 OF 1/2 INT LOT 54 REED ADDN 34.09 SUR 1/2 OF 1/2 INT LOT 54 REED ADDN 34.09 SUR 1/2 OF 1/2 INT LOT EAGLE BEND (150X167) MIN 1/2 OF 2/3 INT 3 AC SALISBURY TR 25.71 SUR LOTS 16-17-18 BF STEP ADDN 308.34 SUR LOT 4 EAGLE BEND 25.71 SUR LT 86-88 CARR ADD 144.48 SUR LOTS 1-6 INC PT 7 STEP AD 1084.26
553 554 555 566 567 569 577 580 584 591	DUNN S JILL ZEGEER DUNN S JILL ZEGEER ERSKINE JOSIE L ERSKINE JOSIE L FARRAR ROBERT FITZWATER CHARLES E FUGATE AQUAYLA GARRON MCKINNEY LLC GILL BILL ETUX	1/3 OF 1/2 INT LOT 97 CARR ADDN SUR 29.53 SUR 1/3 OF 1/2 INT LOT 53 REED ADDN 33.72 SUR 1/3 OF 1/2 INT LOT 54 REED ADDN 34.09 SUR 1/2 OF 1/2 INT LOT 54 REED ADDN 34.09 SUR 1/2 OF 1/2 INT LOT EAGLE BEND (150X167) MIN 1/2 OF 2/3 INT 3 AC SALISBURY TR 25.71 SUR LOTS 16-17-18 BF STEP ADDN 308.34 SUR LOT 4 EAGLE BEND 25.71 SUR LOT 4 EAGLE BEND 25.71 SUR LOT 4 EAGLE BEND 25.71 SUR LOT 51-6 INC PT 7 STEP AD 1084.26 SUR LT 10 BLK B STEPHENSON ADD 145.62
553 554 555 566 567 569 577 580 584	DUNN S JILL ZEGEER DUNN S JILL ZEGEER ERSKINE JOSIE L ERSKINE JOSIE L FARRAR ROBERT FITZWATER CHARLES E FUGATE AQUAYLA GARRON MCKINNEY LLC	1/3 OF 1/2 INT LOT 97 CARR ADDN SUR 29.53 SUR 1/3 OF 1/2 INT LOT 53 REED ADDN 33.72 SUR 1/3 OF 1/2 INT LOT 54 REED ADDN 34.09 SUR 1/2 OF 1/2 INT LOT 54 REED ADDN 34.09 SUR 1/2 OF 1/2 INT LOT EAGLE BEND 25.71 SUR LOTS 16-17-18 BF STEP ADDN 308.34 SUR LOT 4 EAGLE BEND 25.71 SUR LT 86-88 CARR ADD 144.48 SUR LOTS 1-6 INC PT 7 STEP AD 1084.26
553 554 555 566 567 569 577 580 584 591 592 505	DUNN S JILL ZEGEER DUNN S JILL ZEGEER ERSKINE JOSIE L FARRAR ROBERT FITZWATER CHARLES E FUGATE AQUAYLA GARRON MCKINNEY LLC GILL BILL ETUX GILMARTIN CARLA LOUISE HALL O L HRS	1/3 OF 1/2 INT LOT 97 CARR ADDN SUR 29.53 SUR 1/3 OF 1/2 INT LOT 53 REED ADDN 33.72 SUR 1/3 OF 1/2 INT LOT 54 REED ADDN 34.09 SUR 1/2 OF 1/2 INT LOT 54 REED ADDN 34.09 SUR 1/2 OF 1/2 INT LOT EAGLE BEND (150X167) SUR LOT 2/3 INT 3 AC SALISBURY TR 25.71 SUR LOTS 16-17-18 BF STEP ADDN 308.34 SUR LOT 4 EAGLE BEND 25.71 SUR LT 86-88 CARR ADD 144.48 SUR LOTS 1-6 INC PT 7 STEP AD 1084.26 SUR 1/2 INT 48X40 COR LOC & CHEST ST 190.15 2/3 OF 1/4 & 1/2 OF 1/3 OF 1/4 3 AC 26.71 EAGLE BEND FEE 40.75
553 554 555 566 567 569 577 580 584 591 592	DUNN S JILL ZEGEER DUNN S JILL ZEGEER ERSKINE JOSIE L FARRAR ROBERT FITZWATER CHARLES E FUGATE AQUAYLA GARRON MCKINNEY LLC GILL BILL ETUX GILMARTIN CARLA LOUISE	1/3 OF 1/2 INT LOT 97 CARR ADDN SUR 29.53 SUR 1/3 OF 1/2 INT LOT 53 REED ADDN 33.72 SUR 1/3 OF 1/2 INT LOT 54 REED ADDN 34.09 SUR 1/2 OF 1/2 INT LOT 54 REED ADDN 34.09 SUR 1/2 OF 1/2 INT LOT EAGLE BEND (150X167) 1/5 OF 2/3 INT 3 AC SALISBURY TR 25.71 SUR LOTS 16-17-18 BF STEP ADDN 308.34 SUR LOT 4 EAGLE BEND 25.71 SUR LOT 5 1-6 INC PT 7 STEP AD 1084.26 SUR L T 10 BLK B STEPHENSON ADD 145.62 SUR L/2 OF 1/2 OF 1/3 OF 1/4 3 AC 26 T/4 & 1/2 OF 1/3 OF 1/4 4 1/8 AC
553 554 555 566 567 569 577 580 584 591 592 505 506	DUNN S JILL ZEGEER DUNN S JILL ZEGEER ERSKINE JOSIE L FARRAR ROBERT FITZWATER CHARLES E FUGATE AQUAYLA GARRON MCKINNEY LLC GILL BILL ETUX GILMARTIN CARLA LOUISE HALL O L HRS	1/3 OF 1/2 INT LOT 97 CARR ADDN SUR 29.53 SUR 1/3 OF 1/2 INT LOT 53 REED ADDN 33.72 SUR 1/3 OF 1/2 INT LOT 54 REED ADDN 34.09 SUR 1/2 OF 1/2 INT LOT 54 REED ADDN 34.09 SUR 1/2 OF 1/2 INT LOT EAGLE BEND (150X167) SUR LOT 2/3 INT 3 AC SALISBURY TR 25.71 SUR LOTS 16-17-18 BF STEP ADDN 308.34 SUR LOT 4 EAGLE BEND 25.71 SUR LT 86-88 CARR ADD 144.48 SUR LOTS 1-6 INC PT 7 STEP AD 1084.26 SUR 1/2 INT 48X40 COR LOC & CHEST ST 190.15 2/3 OF 1/4 & 1/2 OF 1/3 OF 1/4 3 AC 26.71 EAGLE BEND FEE 40.75
553 554 555 566 567 569 577 580 584 591 592 505 506	DUNN S JILL ZEGEER DUNN S JILL ZEGEER ERSKINE JOSIE L ERSKINE JOSIE L FARRAR ROBERT FITZWATER CHARLES E FUGATE AQUAYLA GARRON MCKINNEY LLC GILL BILL ETUX GILL BILL ETUX GILMARTIN CARLA LOUISE HALL O L HRS HALL O L HRS	1/3 OF 1/2 INT LOT 97 CARR ADDN SUR 29.53 SUR 1/3 OF 1/2 INT LOT 53 REED ADDN 33.72 SUR 1/3 OF 1/2 INT LOT 54 REED ADDN 34.09 SUR 1/2 OF 1/2 INT LOT 54 REED ADDN 34.09 SUR 1/2 OF 1/2 INT LOT EAGLE BEND (150X167) MIN 1/2 OF 2/3 INT 3 AC SALISBURY TR 25.71 SUR LOTS 16-17-18 BF STEP ADDN 308.34 SUR LOT 4 EAGLE BEND 25.71 SUR LOT 5 1-6 INC PT 7 STEP AD 1084.26 SUR LT 10 BLK B STEPHENSON ADD 145.62 SUR L12 INT 48X40 COR LOC & CHEST ST 190.15 2/3 OF 1/4 & 1/2 OF 1/3 OF 1/4 3 AC 2/3 OF 1/4 & 1/2 OF 1/3 OF 1/4 4 1/8 AC CHAPMAN TR SUR 33.72
553 554 555 566 566 566 566 566 567 566 569 577 580 584 591 592 505 506 508	DUNN S JILL ZEGEER DUNN S JILL ZEGEER ERSKINE JOSIE L ERSKINE JOSIE L FARRAR ROBERT FITZWATER CHARLES E FUGATE AQUAYLA GARRON MCKINNEY LLC GILL BILL ETUX GILMARTIN CARLA LOUISE HALL O L HRS HALL O L HRS HANSHAW EVA FAYE WHITE HRS HOLCOMB JESSIE C EST	1/3 OF 1/2 INT LOT 97 CARR ADDN SUR 29.53 SUR 1/3 OF 1/2 INT LOT 53 REED ADDN 33.72 SUR 1/3 OF 1/2 INT LOT 54 REED ADDN 34.09 SUR 1/2 OF 1/2 INT LOT 54 REED ADDN 34.09 SUR 1/2 OF 1/2 INT LOT EAGLE BEND (150X167) SUR LOTS 16-17-18 BF STEP ADDN 308.34 SUR LOT 4 EAGLE BEND 25.71 SUR LOT 4 EAGLE BEND 25.71 SUR LOT 4 EAGLE BEND 25.71 SUR LOT 5 1-6 INC PT 7 STEP AD 1084.26 SUR LT 10 BLK B STEPHENSON ADD 145.62 SUR LT 10 BLK B STEPHENSON ADD 145.62 SUR 1/2 INT 48X40 COR LOC & CHEST ST 190.15 2/3 OF 1/4 & 1/2 OF 1/3 OF 1/4 3 AC 2 EAGLE BEND FEE 40.75 2/3 OF 1/4 & 1/2 OF 1/3 OF 1/4 4 1/8 AC 2 CHAPMAN TR SUR 33.72 SUR 1/2 OF 1/7 OF 1/2 INT LOT 2 CHESTNUT STREET 25.71 SUR PT LOT 44 LOCUST STREET 469.92
553 554 555 666 67 669 777 880 884 691 592 605 606 608 614 626	DUNN S JILL ZEGEER DUNN S JILL ZEGEER ERSKINE JOSIE L ERSKINE JOSIE L FARRAR ROBERT FITZWATER CHARLES E FUGATE AQUAYLA GARRON MCKINNEY LLC GILL BILL ETUX GILMARTIN CARLA LOUISE HALL O L HRS HALL O L HRS HANSHAW EVA FAYE WHITE HRS HOLCOMB JESSIE C EST HUBBARD PROPERTIES LLC	1/3 OF 1/2 INT LOT 97 CARR ADDN SUR 29.53 SUR 1/3 OF 1/2 INT LOT 53 REED ADDN 33.72 SUR 1/3 OF 1/2 INT LOT 54 REED ADDN 34.09 SUR 1/2 OF 1/2 INT LOT 54 REED ADDN 34.09 SUR 1/2 OF 1/2 INT LOT EAGLE BEND (150X167) SUR LOT 2/3 INT 3 AC SALISBURY TR 25.71 SUR LOTS 16-17-18 BF STEP ADDN 308.34 SUR LOT 4 EAGLE BEND 25.71 SUR LOT 51-6 INC PT 7 STEP AD 1084.26 SUR LT 10 BLK B STEPHENSON ADD 145.62 SUR LT 10 BLK B STEPHENSON ADD 145.62 SUR L/2 INT 48X40 COR LOC & CHEST ST 190.15 2/3 OF 1/4 & 1/2 OF 1/3 OF 1/4 3 AC 40.75 EAGLE BEND FEE 40.75 2/3 OF 1/4 & 1/2 OF 1/3 OF 1/4 4 1/8 AC CHAPMAN TR SUR CHAPMAN TR SUR 33.72 SUR 1/2 OF 1/7 OF 1/2 INT LOT CHESTNUT STREET CHAPMAN TR SUR 25.71 SUR PT LOT 44 LOCUST STREET 469.92 SUR LT 42-43 CARR ADD 264.38
553 554 555 666 67 669 677 880 884 691 992 605 606 608 614 526 527	DUNN S JILL ZEGEER DUNN S JILL ZEGEER ERSKINE JOSIE L ERSKINE JOSIE L FARRAR ROBERT FITZWATER CHARLES E FUGATE AQUAYLA GARRON MCKINNEY LLC GILL BILL ETUX GILMARTIN CARLA LOUISE HALL O L HRS HALL O L HRS HANSHAW EVA FAYE WHITE HRS HOLCOMB JESSIE C EST	1/3 OF 1/2 INT LOT 97 CARR ADDN SUR 29.53 SUR 1/3 OF 1/2 INT LOT 53 REED ADDN 33.72 SUR 1/3 OF 1/2 INT LOT 54 REED ADDN 34.09 SUR 1/2 OF 1/2 INT LOT 54 REED ADDN 34.09 SUR 1/2 OF 1/2 INT LOT EAGLE BEND (150X167) SUR LOTS 16-17-18 BF STEP ADDN 308.34 SUR LOT 4 EAGLE BEND 25.71 SUR LOT 4 EAGLE BEND 25.71 SUR LOT 4 EAGLE BEND 25.71 SUR LOT 5 1-6 INC PT 7 STEP AD 1084.26 SUR LT 10 BLK B STEPHENSON ADD 145.62 SUR LT 10 BLK B STEPHENSON ADD 145.62 SUR 1/2 INT 48X40 COR LOC & CHEST ST 190.15 2/3 OF 1/4 & 1/2 OF 1/3 OF 1/4 3 AC 2 EAGLE BEND FEE 40.75 2/3 OF 1/4 & 1/2 OF 1/3 OF 1/4 4 1/8 AC 2 CHAPMAN TR SUR 33.72 SUR 1/2 OF 1/7 OF 1/2 INT LOT 2 CHESTNUT STREET 25.71 SUR PT LOT 44 LOCUST STREET 469.92
553 554 555 566 667 669 777 580 584 591 592 505 506 508 514 526 527 538	DUNN S JILL ZEGEER DUNN S JILL ZEGEER ERSKINE JOSIE L ERSKINE JOSIE L FARRAR ROBERT FITZWATER CHARLES E FUGATE AQUAYLA GARRON MCKINNEY LLC GILL BILL ETUX GILL BILL ETUX GILMARTIN CARLA LOUISE HALL O L HRS HALL O L HRS HALL O L HRS HANSHAW EVA FAYE WHITE HRS HOLCOMB JESSIE C EST HUBBARD PROPERTIES LLC HUBBARD PROPERTIES LLC JARVIS JOHN K	$\begin{array}{llllllllllllllllllllllllllllllllllll$
553 554 555 566 667 669 777 580 584 591 592 505 506 508 514 526 527 538	DUNN S JILL ZEGEER DUNN S JILL ZEGEER ERSKINE JOSIE L FARRAR ROBERT FITZWATER CHARLES E FUGATE AQUAYLA GARRON MCKINNEY LLC GILL BILL ETUX GILMARTIN CARLA LOUISE HALL O L HRS HALL O L HRS HANSHAW EVA FAYE WHITE HRS HOLCOMB JESSIE C EST HUBBARD PROPERTIES LLC HUBBARD PROPERTIES LLC	$\begin{array}{llllllllllllllllllllllllllllllllllll$
553 554 555 566 567 569 577 580 588 591 592 505 508 514 526 527 538 539	DUNN S JILL ZEGEER DUNN S JILL ZEGEER ERSKINE JOSIE L ERSKINE JOSIE L FARRAR ROBERT FITZWATER CHARLES E FUGATE AQUAYLA GARRON MCKINNEY LLC GILL BILL ETUX GILMARTIN CARLA LOUISE HALL O L HRS HALL O L HRS HALL O L HRS HANSHAW EVA FAYE WHITE HRS HOLCOMB JESSIE C EST HUBBARD PROPERTIES LLC HUBBARD PROPERTIES LLC JARVIS JOHN K	1/3 OF 1/2 INT LOT 97 CARR ADDN SUR 29.53 SUR 1/3 OF 1/2 INT LOT 53 REED ADDN 33.72 SUR 1/3 OF 1/2 INT LOT 54 REED ADDN 34.09 SUR 1/2 OF 1/2 INT LOT EAGLE BEND (150X167) 32.94 MIN 1/2 OF 2/3 INT 3 AC SALISBURY TR 25.71 SUR LOTS 16-17-18 BF STEP ADDN 308.34 SUR LOT 4 EAGLE BEND 25.71 SUR LOT 4 EAGLE BEND 1084.26 SUR LT 10 BLK B STEPHENSON ADD 145.62 SUR 1/2 INT 48X40 COR LOC & CHEST ST 190.15 2/3 OF 1/4 & 1/2 OF 1/3 OF 1/4 A AC 213 OF 1/4 & 1/2 OF 1/3 OF 1/4 A AC CHAPMAN TR SUR 33.72 SUR 1/2 OF 1/7 OF 1/2 INT LOT 25.71 SUR PT LOT 44 LOCUST STREET 469.92 SUR LT 42-43 CARR ADD 264.38 SUR LOTS 44-45 CARR ADDN 2545.92 1/2 OF 1/3 OF 1/4 INT 3 AC EAGLE BEND 7545.92 1/2 OF 1/3 OF 1/4 INT 3 AC EAGLE BEND 7545.92 1/2 OF 1/3 OF 1/4 INT 4 1
553 554 555 566 567 566 567 560 577 580 584 591 592 505 506 508 514 526 508 514 527 538 539 570	DUNN S JILL ZEGEER DUNN S JILL ZEGEER ERSKINE JOSIE L ERSKINE JOSIE L FARRAR ROBERT FITZWATER CHARLES E FUGATE AQUAYLA GARRON MCKINNEY LLC GILL BILL ETUX GILL BILL ETUX GILMARTIN CARLA LOUISE HALL O L HRS HALL O L HRS HALL O L HRS HANSHAW EVA FAYE WHITE HRS HOLCOMB JESSIE C EST HUBBARD PROPERTIES LLC HUBBARD PROPERTIES LLC JARVIS JOHN K	$\begin{array}{llllllllllllllllllllllllllllllllllll$
553 554 555 566 567 569 577 580 584 591 592 505 506 508 514 526 527 538 539 570 577 582	DUNN S JILL ZEGEER DUNN S JILL ZEGEER ERSKINE JOSIE L ERSKINE JOSIE L FARRAR ROBERT FITZWATER CHARLES E FUGATE AQUAYLA GARRON MCKINNEY LLC GILL BILL ETUX GILMARTIN CARLA LOUISE HALL O L HRS HALL O L HRS HALL O L HRS HANSHAW EVA FAYE WHITE HRS HOLCOMB JESSIE C EST HUBBARD PROPERTIES LLC HUBBARD PROPERTIES LLC HUBBARD PROPERTIES LLC JARVIS JOHN K JARVIS JOHN L EST MCKINNEY ROGER DEREK ETAL MICHAU MARGARET W	$\begin{array}{llllllllllllllllllllllllllllllllllll$
53 554 555 566 667 569 577 580 584 592 500 5606 508 514 526 527 538 539 570 577 582 577	DUNN S JILL ZEGEER DUNN S JILL ZEGEER ERSKINE JOSIE L ERSKINE JOSIE L FARRAR ROBERT FITZWATER CHARLES E FUGATE AQUAYLA GARRON MCKINNEY LLC GILL BILL ETUX GILL BILL ETUX GILL AUL O L HRS HALL O L HRS HAUSHAW EVA FAYE WHITE HRS HOLCOMB JESSIE C EST HUBBARD PROPERTIES LLC HUBBARD PROPERTIES LLC JARVIS JOHN K MARLING JOHN L EST MCKINNEY ROGER DEREK ETAL MICHAU MARGARET W NEFF TREVOR MICHAEL ETAL	$\begin{array}{llllllllllllllllllllllllllllllllllll$
53 553 554 555 666 667 669 777 880 884 991 505 606 608 614 526 527 338 539 570 670 777 882 667 795 505	DUNN S JILL ZEGEER DUNN S JILL ZEGEER ERSKINE JOSIE L ERSKINE JOSIE L FARRAR ROBERT FITZWATER CHARLES E FUGATE AQUAYLA GARRON MCKINNEY LLC GILL BILL ETUX GILMARTIN CARLA LOUISE HALL O L HRS HALL O L HRS HALL O L HRS HANSHAW EVA FAYE WHITE HRS HOLCOMB JESSIE C EST HUBBARD PROPERTIES LLC HUBBARD PROPERTIES LLC JARVIS JOHN K JARVIS JOHN K MARLING JOHN L EST MCKINNEY ROGER DEREK ETAL MICHAU MARGARET W NEFF TREVOR MICHAEL ETAL PRITT DARRELL V II ETAL	$\begin{array}{llllllllllllllllllllllllllllllllllll$
53 553 554 555 566 667 669 777 580 884 991 592 5005 5006 504 5005 505 5006 514 526 507 338 539 570 777 582 7667 795 797 797	DUNN S JILL ZEGEER DUNN S JILL ZEGEER ERSKINE JOSIE L ERSKINE JOSIE L FARRAR ROBERT FITZWATER CHARLES E FUGATE AQUAYLA GARRON MCKINNEY LLC GILL BILL ETUX GILMARTIN CARLA LOUISE HALL O L HRS HALL O L HRS HALL O L HRS HALL O L HRS HALL O L HRS HAUL O L HRS HALL O L H	$\begin{array}{llllllllllllllllllllllllllllllllllll$
53 553 554 555 666 677 680 884 991 992 606 608 514 626 608 514 626 638 639 670 777 582 667 995 997 359 665	DUNN S JILL ZEGEER DUNN S JILL ZEGEER ERSKINE JOSIE L ERSKINE JOSIE L FARRAR ROBERT FITZWATER CHARLES E FUGATE AQUAYLA GARRON MCKINNEY LLC GILL BILL ETUX GILMARTIN CARLA LOUISE HALL O L HRS HALL O L HRS HALL O L HRS HALL O L HRS HOLCOMB JESSIE C EST HUBBARD PROPERTIES LLC HUBBARD PROPERTIES LLC JARVIS JOHN K JARVIS JOHN K MARLING JOHN L EST MCKINNEY ROGER DEREK ETAL MICHAU MARGARET W NEFF TREVOR MICHAEL ETAL PRITT DARRELL V II ETAL RAMSEY DAVID SHAWN STONE DIANNE JOHNSON STOVER JERRY D	$\begin{array}{llllllllllllllllllllllllllllllllllll$
53 553 554 555 666 667 689 677 880 884 991 992 905 606 608 614 626 627 638 639 670 677 82 667 997 559 665 394	DUNN S JILL ZEGEER DUNN S JILL ZEGEER ERSKINE JOSIE L ERSKINE JOSIE L FARRAR ROBERT FITZWATER CHARLES E FUGATE AQUAYLA GARRON MCKINNEY LLC GILL BILL ETUX GILMARTIN CARLA LOUISE HALL O L HRS HALL O L HRS HALL O L HRS HALL O L HRS HALL O L HRS HAUL O L HRS HALL O L H	$\begin{array}{llllllllllllllllllllllllllllllllllll$
53 54 55 66 67 77 80 84 99 992 005 60 88 99 992 005 60 88 14 226 227 38 60 83 99 777 82 67 95 997 75 997 75 997 899 894 82 665 83 82 83 83 83 83 84 84 84 84 84 84 84 84 84 84 84 84 84	DUNN S JILL ZEGEER DUNN S JILL ZEGEER ERSKINE JOSIE L ERSKINE JOSIE L FARRAR ROBERT FITZWATER CHARLES E FUGATE AQUAYLA GARRON MCKINNEY LLC GILL BILL ETUX GILL BILL ETUX GILL ARS HALL O L HRS HALL O L HRS HALL O L HRS HALL O L HRS HALL O L HRS HOLCOMB JESSIE C EST HUBBARD PROPERTIES LLC HUBBARD PROPERTIES LLC JARVIS JOHN K MARLING JOHN L EST MCKINNEY ROGER DEREK ETAL MICHAU MARGARET W NEFF TREVOR MICHAEL ETAL PRITT DARRELL V II ETAL RAMSEY DAVID SHAWN STONE DIANNE JOHNSON STOVER JERRY D WILLIAMS M VIRGINIA Y DISTRICT	$\begin{array}{llllllllllllllllllllllllllllllllllll$
53 554 555 666 67 669 777 880 884 991 592 606 608 614 526 527 638 639 670 777 882 677 795 997 599 795 994 898 999	DUNN S JILL ZEGEER DUNN S JILL ZEGEER ERSKINE JOSIE L ERSKINE JOSIE L FARRAR ROBERT FITZWATER CHARLES E FUGATE AQUAYLA GARRON MCKINNEY LLC GILL BILL ETUX GILMARTIN CARLA LOUISE HALL O L HRS HALL O L HRS HALL O L HRS HALL O L HRS HOLCOMB JESSIE C EST HUBBARD PROPERTIES LLC HUBBARD PROPERTIES LLC JARVIS JOHN K JARVIS JOHN K MARLING JOHN L EST MCKINNEY ROGER DEREK ETAL MICHAU MARGARET W NEFF TREVOR MICHAEL ETAL PRITT DARRELL V II ETAL RAMSEY DAVID SHAWN STONE DIANNE JOHNSON STOVER JERRY D WILLIAMS M VIRGINIA Y DISTRICT ADKINS ANDY SR ETUX ADKINS ANDY SR ETUX	$\begin{array}{llllllllllllllllllllllllllllllllllll$
53 54 55 66 67 69 77 80 84 91 99 20 5 60 6 88 4 91 99 20 5 60 6 88 4 99 20 5 60 6 88 4 91 22 6 7 7 7 80 88 4 91 20 5 60 88 4 91 20 5 60 80 88 4 91 20 5 60 80 88 4 91 20 5 60 80 88 4 91 20 5 60 80 88 4 91 20 5 60 80 88 4 91 20 5 60 80 88 4 91 20 5 60 80 88 4 91 20 5 60 80 88 4 91 20 5 60 80 88 4 91 20 5 60 80 88 4 91 20 5 60 80 88 4 91 20 5 60 80 88 4 91 20 5 60 80 88 80 88 91 20 5 60 80 88 91 20 5 60 80 88 80 88 91 20 5 60 80 80 80 80 80 80 80 80 80 80 80 80 80	DUNN S JILL ZEGEER DUNN S JILL ZEGEER ERSKINE JOSIE L ERSKINE JOSIE L FARRAR ROBERT FITZWATER CHARLES E FUGATE AQUAYLA GARRON MCKINNEY LLC GILL BILL ETUX GILMARTIN CARLA LOUISE HALL O L HRS HALL O L HRS HALL O L HRS HANSHAW EVA FAYE WHITE HRS HOLCOMB JESSIE C EST HUBBARD PROPERTIES LLC HUBBARD PROPERTIES LLC JARVIS JOHN K JARVIS JOHN K MARLING JOHN L EST MCKINNEY ROGER DEREK ETAL MICHAU MARGARET W NEFF TREVOR MICHAEL ETAL PRITT DARRELL V II ETAL RAMSEY DAVID SHAWN STONE DIANNE JOHNSON STOVER JERRY D WILLIAMS W VIRGINIA Y DISTRICT ADKINS ANDY SR ETUX ADKINS JAMES ETAL	1/3 OF 1/2 INT LOT 97 CARR ADDN SUR29.53SUR 1/3 OF 1/2 INT LOT 53 REED ADDN33.72SUR 1/3 OF 1/2 INT LOT 54 REED ADDN34.09SUR 1/2 OF 1/2 INT LOT EAGLE BEND(150X167)32.94MIN 1/2 OF 2/3 INT 3 AC SALISBURY TRSUR LOTS 16-17-18 BF STEP ADDN308.34SUR LOTS 16-17-18 BF STEP ADDN308.34SUR LOT 4 EAGLE BEND25.71SUR LOTS 1-6 INC PT 7 STEP AD1084.26SUR LT 10 BLK B STEPHENSON ADD144.48SUR LOTS 1-6 INC PT 7 STEP AD1084.26SUR LT 10 BLK B STEPHENSON ADD145.62SUR LT 10 BLK B STEPHENSON ADD145.62SUR 1/2 INT 48X40 COR LOC & CHEST ST190.152/3 OF 1/4 & 1/2 OF 1/3 OF 1/4 3 AC240.75EAGLE BEND FEE40.752/3 OF 1/4 & 1/2 OF 1/3 OF 1/4 1/8 ACCHAPMAN TR SURCHAPMAN TR SUR33.72SUR 1/2 OF 1/7 OF 1/2 INT LOTCHESTNUT STREETCHESTNUT STREET25.71SUR PT LOT 44 LOCUST STREET469.92SUR LOTS 44-45 CARR ADDN2545.921/2 OF 1/3 OF 1/4 INT 3 AC EAGLE BENDFEE25.71SUR 1/2 OF 1/3 OF 1/4 INT 4 1/8 ACCHAPMAN TR25.71SUR PT OF LOTS 7-8-9 STEP ADDN594.38SUR LOT 34-ASI INC 93-96 CARR ADDN143.34SUR LOT 34-38 INC 93-96 CARR ADDN143.34SUR LOT 34-38 INC 93-96 CARR ADDN143.34SUR LOT CHESTNUT STREET174.17EAGLE BEND SUR LT 90-140 INC & 1-6 INC686.88.157 AC WTS LAUREL SUR26.08LOTS WTS BIG LAUREL SUR
53 554 555 666 677 669 677 880 884 991 992 505 506 506 506 506 506 508 514 526 527 538 539 570 577 782 667 795 797 599 565 567 667 995 797 599 567 667 995 994 804 804 804 805 804 805 805 806 805 806 807 805 806 807 805 806 807 807 807 807 807 807 807 807 807 807	DUNN S JILL ZEGEER DUNN S JILL ZEGEER ERSKINE JOSIE L ERSKINE JOSIE L FARRAR ROBERT FITZWATER CHARLES E FUGATE AQUAYLA GARRON MCKINNEY LLC GILL BILL ETUX GILMARTIN CARLA LOUISE HALL O L HRS HALL O L HRS HALL O L HRS HALL O L HRS HOLCOMB JESSIE C EST HUBBARD PROPERTIES LLC HUBBARD PROPERTIES LLC JARVIS JOHN K JARVIS JOHN K MARLING JOHN L EST MCKINNEY ROGER DEREK ETAL MICHAU MARGARET W NEFF TREVOR MICHAEL ETAL PRITT DARRELL V II ETAL RAMSEY DAVID SHAWN STONE DIANNE JOHNSON STOVER JERRY D WILLIAMS M VIRGINIA Y DISTRICT ADKINS ANDY SR ETUX ADKINS ANDY SR ETUX	$\begin{array}{llllllllllllllllllllllllllllllllllll$
53 54 55 66 67 77 80 84 99 99 90 50 60 88 4 99 99 90 50 60 80 81 4 226 27 38 39 77 82 67 99 7 59 59 59 59 59 59 59 59 59 59 59 59 59	DUNN S JILL ZEGEER DUNN S JILL ZEGEER ERSKINE JOSIE L ERSKINE JOSIE L FARRAR ROBERT FITZWATER CHARLES E FUGATE AQUAYLA GARRON MCKINNEY LLC GILL BILL ETUX GILMARTIN CARLA LOUISE HALL O L HRS HALL O L H	1/3 OF 1/2 INT LOT 97 CARR ADDN SUR29.53SUR 1/3 OF 1/2 INT LOT 53 REED ADDN33.72SUR 1/3 OF 1/2 INT LOT 54 REED ADDN34.09SUR 1/2 OF 1/2 INT LOT 54 REED ADDN34.09SUR 1/2 OF 1/2 INT LOT EAGLE BEND(150X167)150X167)32.94MIN 1/2 OF 2/3 INT 3 AC SALISBURY TR25.71SUR LOTS 16-17-18 BF STEP ADDN308.34SUR LOT 4 EAGLE BEND25.71SUR LOT 516-17-18 BF STEP ADDN308.34SUR LOT 4 EAGLE BEND25.71SUR LT 86-88 CARR ADD144.48SUR LOT 1-6 INC PT 7 STEP AD1084.26SUR LT 10 BLK B STEPHENSON ADD145.62SUR LT 10 BLK B STEPHENSON ADD145.62SUR L/2 INT 48X40 COR LOC & CHEST ST190.152/3 OF 1/4 & 1/2 OF 1/3 OF 1/4 A AC24.38CHAPMAN TR SUR33.72SUR 1/2 OF 1/7 OF 1/2 INT LOT255.71CHESTNUT STREET25.71SUR LT 42-43 CARR ADD264.38SUR LOTS 44-45 CARR ADD264.38SUR LOTS 44-45 CARR ADD255.921/2 OF 1/3 OF 1/4 INT 3 AC EAGLE BENDFEE25.71SUR 1/2 OF 1/3 OF 1/4 INT 4 1/8 ACCHAPMAN TR25.71SUR LOT 46 TOWN OF CLAY1127.661/3 OF 1/2 INT LOT 97 CARR ADDN SUR29.53SUR LOT 34-38 INC 93-96 CARR ADDN143.34SUR 1/2 INT LT 1 BC STAR HARD ADDN155.60SUR LOT 34-38 INC 93-96 CARR ADDN143.34SUR 1/2 INT LT 1 BC STAR HARD ADDN155.60SUR LOT CHESTNUT STREET174.17EAGLE BEND SUR LT 90-140
53 554 555 666 67 689 692 605 606 608 614 626 627 638 606 608 614 626 627 638 639 777 682 767 795 795 795 795 795 894 ENR 999 909 9010 011 020 04	DUNN S JILL ZEGEER DUNN S JILL ZEGEER ERSKINE JOSIE L ERSKINE JOSIE L FARRAR ROBERT FITZWATER CHARLES E FUGATE AQUAYLA GARRON MCKINNEY LLC GILL BILL ETUX GILL BILL ETUX GILMARTIN CARLA LOUISE HALL O L HRS HALL O L HRS HALL O L HRS HALL O L HRS HALL O L HRS HAUL O L HRS HAUNS JOHN K JARVIS JOHN K MARLING JOHN L EST MCKINNEY ROGER DEREK ETAL MICHAU MARGARET W NEFF TREVOR MICHAEL ETAL PRITT DARRELL V II ETAL RAMSEY DAVID SHAWN STONE DIANNE JOHNSON STOVER JERRY D WILLIAMS M VIRGINIA Y DISTRICT ADKINS ANDY SR ETUX ADKINS JAMES ETUX	1/3 OF 1/2 INT LOT 97 CARR ADDN SUR29.53SUR 1/3 OF 1/2 INT LOT 53 REED ADDN33.72SUR 1/3 OF 1/2 INT LOT 54 REED ADDN34.09SUR 1/2 OF 1/2 INT LOT EAGLE BEND(150X167)150X167)32.94MIN 1/2 OF 2/3 INT 3 AC SALISBURY TR25.71SUR LOTS 16-17-18 BF STEP ADDN308.34SUR LOT 4 EAGLE BEND25.71SUR LOT 5 1-6 INC PT 7 STEP AD1084.26SUR LT 10 BLK B STEPHENSON ADD145.62SUR LT 10 BLK B STEPHENSON ADD145.62SUR LT 10 BLK B STEPHENSON ADD145.62SUR L/2 OF 1/3 OF 1/4 3 ACEAGLE BEND FEEEAGLE BEND FEE40.752/3 OF 1/4 & 1/2 OF 1/3 OF 1/4 1/8 ACCHAPMAN TR SURCHAPMAN TR SUR33.72SUR 1/2 OF 1/7 OF 1/2 INT LOTCHESTNUT STREETCHESTNUT STREET25.71SUR LOTS 44-45 CARR ADD264.38SUR LOTS 44-45 CARR ADD2545.921/2 OF 1/3 OF 1/4 INT 3 AC EAGLE BENDFEE25.71SUR 1/2 OF 1/3 OF 1/4 INT 4 1/8 ACCHAPMAN TR25.71SUR 1/2 OF 1/3 OF 1/4 INT 4 1/8 ACCHAPMAN TR25.71SUR LOT 46 TOWN OF CLAY1127.661/3 OF 1/2 INT LOT 97 CARR ADDN SUR29.53SUR LOT 34-38 INC 93-96 CARR ADDN 143.34SUR LOT 34-38 INC 93-96 CARR ADDN 143.34SUR 1/2 INT LT 1 BC STAR HARD ADDN 155.60SUR LOT CHESTNUT STREET174.17EAGLE BEND SUR LT 90-140 INC & 1-6 INC 686.88.157 AC WTS LAUREL SUR26.08LOTS WTS BIG LAUREL SUR24.361 AC BIG L
53 554 555 566 667 580 584 592 505 506 508 514 526 508 514 526 508 514 526 539 505 566 508 514 526 539 570 577 582 579 579 565 594 577 582 577 577 582 577 577 577 577 577 577 577 577 577 57	DUNN S JILL ZEGEER DUNN S JILL ZEGEER ERSKINE JOSIE L ERSKINE JOSIE L FARRAR ROBERT FITZWATER CHARLES E FUGATE AQUAYLA GARRON MCKINNEY LLC GILL BILL ETUX GILL BILL ETUX GILL ARS HALL O L HRS HALL O L HRS HALL O L HRS HALL O L HRS HALL O L HRS HAUL O L	1/3 OF 1/2 INT LOT 97 CARR ADDN SUR29.53SUR 1/3 OF 1/2 INT LOT 53 REED ADDN33.72SUR 1/3 OF 1/2 INT LOT 54 REED ADDN34.09SUR 1/2 OF 1/2 INT LOT EAGLE BEND(150X167)32.94MIN 1/2 OF 2/3 INT 3 AC SALISBURY TRSUR LOTS 16-17-18 BF STEP ADDN308.34SUR LOTS 16-17-18 BF STEP ADDN308.34SUR LOT 4 EAGLE BEND25.71SUR LOTS 1-6 INC PT 7 STEP AD1084.26SUR LT 10 BLK B STEPHENSON ADD145.62SUR LT 10 BLK B STEPHENSON ADD145.62SUR L1/2 OF 1/3 OF 1/4 3 ACEAGLE BEND FEEEAGLE BEND FEE40.752/3 OF 1/4 & 1/2 OF 1/3 OF 1/4 1/8 ACCHAPMAN TR SURCHAPMAN TR SUR33.72SUR 1/2 OF 1/7 OF 1/2 INT LOTCHESTNUT STREETCHESTNUT STREET25.71SUR LT 42-43 CARR ADD264.38SUR LOTS 44-45 CARR ADD2545.921/2 OF 1/3 OF 1/4 INT 3 AC EAGLE BENDFEE25.71SUR 1/2 OF 1/3 OF 1/4 INT 4 1/8 ACCHAPMAN TR25.71SUR LOT 46 TOWN OF CLAY1/2 OF 1/3 OF 1/4 INT 4 1/8 ACCHAPMAN TRCHAPMAN TR25.71SUR LOT 134 MAIN STREET30.29SUR LOT 34-38 INC 93-96 CARR ADDNSUR 1/2 INT LOT 97 CARR ADDNSUR 1/2 INT LT 1 BC STAR HARD AD
53 554 555 666 67 689 692 605 606 608 614 626 627 638 606 608 614 626 627 638 639 777 682 767 795 795 795 795 795 894 ENR 999 909 9010 911 920 04	DUNN S JILL ZEGEER DUNN S JILL ZEGEER ERSKINE JOSIE L ERSKINE JOSIE L FARRAR ROBERT FITZWATER CHARLES E FUGATE AQUAYLA GARRON MCKINNEY LLC GILL BILL ETUX GILL BILL ETUX GILMARTIN CARLA LOUISE HALL O L HRS HALL O L HRS HALL O L HRS HALL O L HRS HALL O L HRS HAUL O L HRS HAUNS JOHN K JARVIS JOHN K MARLING JOHN L EST MCKINNEY ROGER DEREK ETAL MICHAU MARGARET W NEFF TREVOR MICHAEL ETAL PRITT DARRELL V II ETAL RAMSEY DAVID SHAWN STONE DIANNE JOHNSON STOVER JERRY D WILLIAMS M VIRGINIA Y DISTRICT ADKINS ANDY SR ETUX ADKINS JAMES ETUX	1/3 OF 1/2 INT LOT 97 CARR ADDN SUR29.53SUR 1/3 OF 1/2 INT LOT 53 REED ADDN33.72SUR 1/3 OF 1/2 INT LOT 54 REED ADDN34.09SUR 1/2 OF 1/2 INT LOT EAGLE BEND(150X167)32.94MIN 1/2 OF 2/3 INT 3 AC SALISBURY TR25.71SUR LOTS 16-17-18 BF STEP ADDNSUR LOT 4 EAGLE BEND25.71SUR LOT 5 16-17-18 BF STEP ADDN308.34SUR LOT 5 1-6 INC PT 7 STEP AD1084.26SUR LT 10 BLK B STEPHENSON ADD144.48SUR LOTS 1-6 INC PT 7 STEP AD1084.26SUR LT 10 BLK B STEPHENSON ADD145.62SUR 1/2 INT 48X40 COR LOC & CHEST ST190.152/3 OF 1/4 & 1/2 OF 1/3 OF 1/4 3 ACEAGLE BEND FE2/3 OF 1/4 & 1/2 OF 1/3 OF 1/4 1/8 ACCHAPMAN TR SUR2/3 OF 1/4 & 1/2 OF 1/3 OF 1/4 1/8 ACCHAPMAN TR SURSUR 1/2 OF 1/7 OF 1/2 INT LOTCHESTNUT STREETCHESTNUT STREET25.71SUR PT LOT 44 LOCUST STREET469.92SUR LT 42-43 CARR ADDN2545.921/2 OF 1/3 OF 1/4 INT 3 AC EAGLE BENDFEE25.71SUR 1/2 OF 1/3 OF 1/4 INT 4 1/8 ACCHAPMAN TR25.71SUR PT OF LOTS 7-8-9 STEP ADDN594.38SUR LOT 134 MAIN STREET30.29SUR LOT 34-38 INC 93-96 CARR ADDN143.34SUR 1/2 INT LT 1 BC STAR HARD ADDN155.60SUR LOT CHESTNUT STREET174.17EAGLE BEND SUR LT 90-140 INC & 1-6 INC 686.88.157 AC WTS LAUREL SUR26.08LOTS WTS BIG LAUREL SUR24.361 AC BIG LAUREL SUR24.361 AC BIG LAU
53 554 555 666 677 669 677 680 684 991 992 505 506 506 506 506 506 506 506 506 507 738 267 538 539 570 777 682 667 677 995 797 599 565 667 669 999 999 909 909 909 909 909 909 909	DUNN S JILL ZEGEER DUNN S JILL ZEGEER ERSKINE JOSIE L ERSKINE JOSIE L FARRAR ROBERT FITZWATER CHARLES E FUGATE AQUAYLA GARRON MCKINNEY LLC GILL BILL ETUX GILMARTIN CARLA LOUISE HALL O L HRS HALL O L HRS HALL O L HRS HANSHAW EVA FAYE WHITE HRS HOLCOMB JESSIE C EST HUBBARD PROPERTIES LLC HUBBARD PROPERTIES LLC HUBBARD PROPERTIES LLC JARVIS JOHN K MARLING JOHN L EST MCKINNEY ROGER DEREK ETAL MICHAU MARGARET W NEFF TREVOR MICHAEL ETAL PRITT DARRELL V II ETAL RAMSEY DAVID SHAWN STONE DIANNE JOHNSON STOVER JERRY D WILLIAMS M VIRGINIA Y DISTRICT ADKINS ANDY SR ETUX ADKINS JAMES ETUX ADKINS LARRY K APPLEATCHA LAND LLC APPLEATCHA LAND LLC APPLEATCHA LAND LLC	1/3 OF 1/2 INT LOT 97 CARR ADDN SUR29.53SUR 1/3 OF 1/2 INT LOT 53 REED ADDN33.72SUR 1/3 OF 1/2 INT LOT 54 REED ADDN34.09SUR 1/2 OF 1/2 INT LOT EAGLE BEND(150X167)1/5 OF 1/2 INT LOT EAGLE BEND25.71SUR LOTS 16-17-18 BF STEP ADDN308.34SUR LOT 4 EAGLE BEND25.71SUR LOT 5 1-6 INC PT 7 STEP AD1084.26SUR LT 10 BLK B STEPHENSON ADD145.62SUR LT 10 BLK B STEPHENSON ADD145.62SUR L/2 INT 48X40 COR LOC & CHEST ST190.152/3 OF 1/4 & 1/2 OF 1/3 OF 1/4 A ACEAGLE BEND FEEEAGLE BEND FEE40.752/3 OF 1/4 & 1/2 OF 1/3 OF 1/4 4 1/8 ACCHAPMAN TR SURCHAPMAN TR SUR33.72SUR 1/2 OF 1/7 OF 1/2 INT LOTCHESTNUT STREETCHSTNUT STREET25.71SUR LT 42-43 CARR ADD264.38SUR LOTS 44-45 CARR ADDN2545.921/2 OF 1/3 OF 1/4 INT 3 AC EAGLE BENDFEE25.71SUR 1/2 OF 1/3 OF 1/4 INT 4 1/8 ACCHAPMAN TR25.71SUR LOT 46 TOWN OF CLAY1127.661/3 OF 1/2 INT LOT 97 CARR ADDN SUR29.53SUR LOT 34-38 INC 93-96 CARR ADDN143.34SUR LOT 34-38 INC 93-96 CARR ADDN143.34SUR LOT S LAUREL SUR24.361A C BIG LAUREL SUR24.36LAT 200 SQ FT MAIN STREET30.99SUR LOT S 44-38 INC 93-96 CARR ADDN143.34SUR LOT CHESTNUT STREET174.17EAGLE BEND SUR LT 90-140 INC & 1-6 INC 686.88.157 AC WTS LAUREL SUR24.36LAC BI
53 554 555 666 677 680 884 991 592 606 608 614 526 527 638 606 608 614 526 527 638 639 777 782 795 797 599 795 797 599 795 797 599 865 994 999 909 909 901 11 120 04 05 06	DUNN S JILL ZEGEER DUNN S JILL ZEGEER ERSKINE JOSIE L ERSKINE JOSIE L FARRAR ROBERT FITZWATER CHARLES E FUGATE AQUAYLA GARRON MCKINNEY LLC GILL BILL ETUX GILMARTIN CARLA LOUISE HALL O L HRS HALL O L HRS HALL O L HRS HALL O L HRS HANSHAW EVA FAYE WHITE HRS HOLCOMB JESSIE C EST HUBBARD PROPERTIES LLC HUBBARD PROPERTIES LLC HUBBARD PROPERTIES LLC JARVIS JOHN K JARVIS JOHN K MARLING JOHN L EST MCKINNEY ROGER DEREK ETAL MICHAU MARGARET W NEFF TREVOR MICHAEL ETAL PRITT DARRELL V II ETAL RAMSEY DAVID SHAWN STONE DIANNE JOHNSON STOVER JERRY D WILLIAMS M VIRGINIA Y DISTRICT ADKINS ANDY SR ETUX ADKINS JAMES ALAND LLC APPLEATCHA LAND LLC	1/3 OF 1/2 INT LOT 97 CARR ADDN SUR 29.53 SUR 1/3 OF 1/2 INT LT 53 REED ADDN 33.72 SUR 1/3 OF 1/2 INT LOT 54 REED ADDN 34.09 SUR 1/2 OF 1/2 INT LOT 54 REED ADDN 34.09 SUR 1/2 OF 1/2 INT LOT EAGLE BEND (150X167) SUR 1/2 OF 2/3 INT 3 AC SALISBURY TR 25.71 SUR LOTS 16-17-18 BF STEP ADDN 308.34 SUR LOT 4 EAGLE BEND 25.71 SUR LOTS 1-6 INC PT 7 STEP AD 1084.26 SUR LT 10 BLK B STEPHENSON ADD 145.62 SUR LT 20 F 1/3 OF 1/4 3 AC EAGLE BEND FEE 40.75 2/3 OF 1/4 & 1/2 OF 1/3 OF 1/4 1/8 AC CHAPMAN TR SUR 33.72 SUR L7 20 F 1/7 OF 1/2 INT LOT CHESTNUT STREET 25.71 SUR L 12 4.4 CARR ADD 264.38 3 3 SUR L OTS 44-45 CARR ADD 254.92 1/2 OF 1/3 OF 1/4 INT 3 AC EAGLE BEND FEE 25.71 3 SUR 1/2 OF 1/3 OF 1/4 INT 4 1/8 AC CHAPMAN TR 25.71 SUR 1/2 OF 1/3 OF 1/4 INT 4 1/8 AC 1/2 OF 1/3 OF 1/4 INT 4 1/8 AC
53 554 555 666 677 669 677 680 684 991 992 505 506 506 506 506 506 506 506 506 507 738 267 538 539 570 777 682 667 677 995 797 599 565 667 669 999 999 909 909 909 909 909 909 909	DUNN S JILL ZEGEER DUNN S JILL ZEGEER ERSKINE JOSIE L ERSKINE JOSIE L FARRAR ROBERT FITZWATER CHARLES E FUGATE AQUAYLA GARRON MCKINNEY LLC GILL BILL ETUX GILMARTIN CARLA LOUISE HALL O L HRS HALL O L HRS HALL O L HRS HANSHAW EVA FAYE WHITE HRS HOLCOMB JESSIE C EST HUBBARD PROPERTIES LLC HUBBARD PROPERTIES LLC HUBBARD PROPERTIES LLC JARVIS JOHN K MARLING JOHN L EST MCKINNEY ROGER DEREK ETAL MICHAU MARGARET W NEFF TREVOR MICHAEL ETAL PRITT DARRELL V II ETAL RAMSEY DAVID SHAWN STONE DIANNE JOHNSON STOVER JERRY D WILLIAMS M VIRGINIA Y DISTRICT ADKINS ANDY SR ETUX ADKINS JAMES ETUX ADKINS LARRY K APPLEATCHA LAND LLC APPLEATCHA LAND LLC APPLEATCHA LAND LLC	1/3 OF 1/2 INT LOT 97 CARR ADDN SUR29.53SUR 1/3 OF 1/2 INT LOT 53 REED ADDN33.72SUR 1/3 OF 1/2 INT LOT 54 REED ADDN34.09SUR 1/2 OF 1/2 INT LOT EAGLE BEND(150X167)1/5 OF 1/2 INT LOT EAGLE BEND25.71SUR LOTS 16-17-18 BF STEP ADDN308.34SUR LOT 4 EAGLE BEND25.71SUR LOT 5 1-6 INC PT 7 STEP AD1084.26SUR LT 10 BLK B STEPHENSON ADD145.62SUR LT 10 BLK B STEPHENSON ADD145.62SUR L/2 INT 48X40 COR LOC & CHEST ST190.152/3 OF 1/4 & 1/2 OF 1/3 OF 1/4 A ACEAGLE BEND FEEEAGLE BEND FEE40.752/3 OF 1/4 & 1/2 OF 1/3 OF 1/4 4 1/8 ACCHAPMAN TR SURCHAPMAN TR SUR33.72SUR 1/2 OF 1/7 OF 1/2 INT LOTCHESTNUT STREETCHSTNUT STREET25.71SUR LT 42-43 CARR ADD264.38SUR LOTS 44-45 CARR ADDN2545.921/2 OF 1/3 OF 1/4 INT 3 AC EAGLE BENDFEE25.71SUR 1/2 OF 1/3 OF 1/4 INT 4 1/8 ACCHAPMAN TR25.71SUR LOT 46 TOWN OF CLAY1127.661/3 OF 1/2 INT LOT 97 CARR ADDN SUR29.53SUR LOT 34-38 INC 93-96 CARR ADDN143.34SUR LOT 34-38 INC 93-96 CARR ADDN143.34SUR LOT S LAUREL SUR24.361 AC HIZ INT LT 1 BC STAR HARD ADDN155.60SUR LOT CHESTNUT STREET174.17EAGLE BEND SUR LT 90-140 INC & 1-6 INC 686.88.157 AC WTS LAUREL SUR24.267SUR 2.5 AC LESS ROW BIG LAUREL23.49SUR 68.2 AC GRANNIES CREEK298.88
53 554 555 566 67 580 584 592 505 506 508 514 526 508 514 526 508 514 526 539 570 577 582 777 582 579 579 579 579 579 579 579 579 579 579	DUNN S JILL ZEGEER DUNN S JILL ZEGEER ERSKINE JOSIE L ERSKINE JOSIE L ERSKINE JOSIE L FARRAR ROBERT FITZWATER CHARLES E FUGATE AQUAYLA GARRON MCKINNEY LLC GILL BILL ETUX GILMARTIN CARLA LOUISE HALL O L HRS HALL O L HRS HALL O L HRS HALL O L HRS HANSHAW EVA FAYE WHITE HRS HOLCOMB JESSIE C EST HUBBARD PROPERTIES LLC HUBBARD PROPERTIES LLC JARVIS JOHN K MARLING JOHN L EST MCKINNEY ROGER DEREK ETAL MICHAU MARGARET W NEFF TREVOR MICHAEL ETAL PRITT DARRELL V II ETAL RAMSEY DAVID SHAWN STONE DIANNE JOHNSON STOVER JERRY D WILLIAMS M VIRGINIA Y DISTRICT ADKINS JAMES ETUX ADKINS LARRY K APPLEATCHA LAND LLC APPLEATCHA LAND LLC	1/3 OF 1/2 INT LOT 97 CARR ADDN SUR 29.53 SUR 1/3 OF 1/2 INT LOT 53 REED ADDN 33.72 SUR 1/3 OF 1/2 INT LOT 54 REED ADDN 34.09 SUR 1/2 OF 1/2 INT LOT EAGLE BEND 1 (150X167) 32.94 MIN 1/2 OF 2/3 INT 3 AC SALISBURY TR 25.71 SUR LOTS 16-17-18 BF STEP ADDN 308.34 SUR LOT 4 EAGLE BEND 25.71 SUR LOT 516-17-18 BF STEP ADDN 1084.26 SUR LOT 10 BLK B STEPHENSON ADD 145.62 SUR 1/2 INT 48X40 COR LOC & CHEST ST 190.15 2/ 2/3 OF 1/4 & 1/2 OF 1/3 OF 1/4 3 AC EAGLE BEND FEE 40.75 2/3 OF 1/4 & 1/2 OF 1/3 OF 1/4 1/8 AC CHAPMAN TR SUR 33.72 SUR 1/2 OF 1/7 OF 1/2 INT LOT CHESTNUT STREET 25.71 SUR LT 05 4/4 2 CARR ADD 264.38 SUR LOT 54.43 CARR ADD 264.38 SUR LOT 54 4/5 CARR ADDN 254.92 1/2 OF 1/3 OF 1/4 INT 3 AC EAGLE BEND 75.71 SUR 1/2 OF 1/3 OF 1/4 INT 4 1/8 AC CHAPMAN TR 25.71 SUR 1/2 OF 1/3 OF 1/4 INT 4 1/8 AC 71.1 CHAPMAN TR 25.71 SUR 1/2 OF 1/3 OF 1/4 INT 4 1/8 AC 71.1 71.2 SUR 1/2 OF 1/3 OF 1/4 INT 3 AC EAGLE BEND 75.6
53 554 555 566 667 580 884 591 592 505 506 508 514 526 508 508 514 526 508 508 508 508 508 508 508 508 508 509 509 509 509 509 509 509 509 509 509	DUNN S JILL ZEGEER DUNN S JILL ZEGEER ERSKINE JOSIE L ERSKINE JOSIE L FARRAR ROBERT FITZWATER CHARLES E FUGATE AQUAYLA GARRON MCKINNEY LLC GILL BILL ETUX GILMARTIN CARLA LOUISE HALL O L HRS HALL O L HRS HALL O L HRS HALL O L HRS HANSHAW EVA FAYE WHITE HRS HOLCOMB JESSIE C EST HUBBARD PROPERTIES LLC HUBBARD PROPERTIES LLC JARVIS JOHN K MARLING JOHN L EST MCKINNEY ROGER DEREK ETAL MICHAU MARGARET W NEFF TREVOR MICHAEL ETAL PRITT DARRELL V II ETAL RAMSEY DAVID SHAWN STONE DIANNE JOHNSON STOVER JERRY D WILLIAMS M VIRGINIA Y DISTRICT ADKINS JAMES ETUX ADKINS LARRY K APPLEATCHA LAND LLC APPLEATCHA LAND LLC	1/3 OF 1/2 INT LOT 97 CARR ADDN SUR 29.53 SUR 1/3 OF 1/2 INT LOT 53 REED ADDN 33.72 SUR 1/3 OF 1/2 INT LOT 54 REED ADDN 34.09 SUR 1/2 OF 1/2 INT LOT EAGLE BEND (150X167) 1150X167) 32.94 MIN 1/2 OF 2/3 INT 3 AC SALISBURY TR 25.71 SUR LOTS 16-17-18 BF STEP ADDN 308.34 SUR LOT 4 EAGLE BEND 25.71 SUR LOT 51-61NC PT 7 STEP AD 1084.26 SUR LT 10 BLK B STEPHENSON ADD 145.62 SUR LT 10 BLK B STEPHENSON ADD 145.62 SUR LT 10 BLK B STEPHENSON ADD 145.62 SUR L/2 INT 48X40 COR LOC & CHEST ST 190.15 2/3 OF 1/4 & 1/2 OF 1/3 OF 1/4 3 AC 26AGLE BEND FEE 40.75 2/3 OF 1/4 & 1/2 OF 1/3 OF 1/4 1/8 AC CHAPMAN TR SUR 33.72 SUR L/2 OF 1/7 OF 1/2 INT LOT CHESTNUT STREET 25.71 SUR LOT 44 LOCUST STREET 469.92 500 LIT 42-43 CARR ADD 264.38 SUR LOT 54/4-55 CARR ADD 25.71 500 LIT 42-43 CARR ADD 25.71 SUR 1/2 OF 1/3 OF 1/4 INT 3 AC EAGLE BEND FEE 25.71 SUR LOT 51/3 OF 1/4 INT 4 1/8 AC CHAPMAN TR 25.71 SUR PT OF LOTS 7-8
53 554 555 566 667 569 577 580 584 992 505 506 506 506 506 506 506 506 506 506	DUNN S JILL ZEGEER DUNN S JILL ZEGEER ERSKINE JOSIE L ERSKINE JOSIE L ERSKINE JOSIE L FARRAR ROBERT FITZWATER CHARLES E FUGATE AQUAYLA GARRON MCKINNEY LLC GILL BILL ETUX GILMARTIN CARLA LOUISE HALL O L HRS HALL O L HRS HALL O L HRS HANSHAW EVA FAYE WHITE HRS HOLCOMB JESSIE C EST HUBBARD PROPERTIES LLC HUBBARD PROPERTIES LLC JARVIS JOHN K JARVIS JOHN K MARLING JOHN L EST MCKINNEY ROGER DEREK ETAL MICHAU MARGARET W NEFF TREVOR MICHAEL ETAL PRITT DARRELL V II ETAL RAMSEY DAVID SHAWN STONE DIANNE JOHNSON STOVER JERRY D WILLIAMS M VIRGINIA Y DISTRICT ADKINS ANDY SR ETUX ADKINS JAMES LARY K APPLEATCHA LAND LLC APPLEATCHA LAND LLC APPLEATCHA LAND LLC	1/3 OF 1/2 INT LOT 97 CARR ADDN SUR 29.53 SUR 1/3 OF 1/2 INT LOT 53 REED ADDN 33.72 SUR 1/3 OF 1/2 INT LOT 54 REED ADDN 34.09 SUR 1/2 OF 1/2 INT LOT EAGLE BEND (150X167) 1150X167) 32.94 MIN 1/2 OF 2/3 INT 3 AC SALISBURY TR 25.71 SUR LOTS 16-17-18 BF STEP ADDN 308.34 SUR LOT 4 EAGLE BEND 25.71 SUR LOT 51-61NC PT 7 STEP AD 1084.26 SUR LT 10 BLK B STEPHENSON ADD 144.48 SUR LOTS 1-61NC PT 7 STEP AD 1084.26 SUR LT 10 BLK B STEPHENSON ADD 145.62 SUR LT 10 BLK B STEPHENSON ADD 145.62 SUR 1/2 INT 48X40 COR LOC & CHEST ST 190.15 2/3 OF 1/4 & 1/2 OF 1/3 OF 1/4 3 AC EAGLE BEND FE 40.75 2/3 OF 1/4 & 1/2 OF 1/3 OF 1/4 1/8 AC CHAPMAN TR SUR 33.72 SUR 1/2 OF 1/3 OF 1/4 INT 4 1/8 AC CHAPMAN TR 25.71 SUR LOTS 44-45 CARR ADD 264.38 SUR LOT 46 TOWN OF CLAY 1127.66 1/3 OF 1/2 INT LOT 97 CARR ADDN SUR 29.53 SUR LOT 1/3 OF 1/4 INT 4 1/8 AC CHAPMAN TR 25.71 SUR LOT 146 TOWN OF CLAY 1127.66 1/3 OF 1/2 INT LOT 97 CARR ADDN SUR 29.
53 554 555 566 67 580 584 592 505 506 508 514 526 508 514 526 508 514 526 539 570 577 582 777 582 579 579 579 579 579 579 579 579 579 579	DUNN S JILL ZEGEER DUNN S JILL ZEGEER ERSKINE JOSIE L ERSKINE JOSIE L ERSKINE JOSIE L FARRAR ROBERT FITZWATER CHARLES E FUGATE AQUAYLA GARRON MCKINNEY LLC GILL BILL ETUX GILMARTIN CARLA LOUISE HALL O L HRS HALL O L HRS HALL O L HRS HALL O L HRS HANSHAW EVA FAYE WHITE HRS HOLCOMB JESSIE C EST HUBBARD PROPERTIES LLC HUBBARD PROPERTIES LLC JARVIS JOHN K MARLING JOHN L EST MCKINNEY ROGER DEREK ETAL MICHAU MARGARET W NEFF TREVOR MICHAEL ETAL PRITT DARRELL V II ETAL RAMSEY DAVID SHAWN STONE DIANNE JOHNSON STOVER JERRY D WILLIAMS M VIRGINIA Y DISTRICT ADKINS JAMES ETUX ADKINS LARRY K APPLEATCHA LAND LLC APPLEATCHA LAND LLC	1/3 OF 1/2 INT LOT 97 CARR ADDN SUR 29.53 SUR 1/3 OF 1/2 INT LOT 53 REED ADDN 33.72 SUR 1/3 OF 1/2 INT LOT 54 REED ADDN 34.09 SUR 1/2 OF 1/2 INT LOT EAGLE BEND (150X167) 1150X167) 32.94 MIN 1/2 OF 2/3 INT 3 AC SALISBURY TR 25.71 SUR LOTS 16-17-18 BF STEP ADDN 308.34 SUR LOT 4 EAGLE BEND 25.71 SUR LOT 51-61NC PT 7 STEP AD 1084.26 SUR LT 10 BLK B STEPHENSON ADD 145.62 SUR LT 10 BLK B STEPHENSON ADD 145.62 SUR LT 10 BLK B STEPHENSON ADD 145.62 SUR L/2 INT 48X40 COR LOC & CHEST ST 190.15 2/3 OF 1/4 & 1/2 OF 1/3 OF 1/4 3 AC 26AGLE BEND FEE 40.75 2/3 OF 1/4 & 1/2 OF 1/3 OF 1/4 1/8 AC CHAPMAN TR SUR 33.72 SUR L/2 OF 1/7 OF 1/2 INT LOT CHESTNUT STREET 25.71 SUR LOT 44 LOCUST STREET 469.92 500 LIT 42-43 CARR ADD 264.38 SUR LOT 54/4-55 CARR ADD 25.71 500 LIT 42-43 CARR ADD 25.71 SUR 1/2 OF 1/3 OF 1/4 INT 3 AC EAGLE BEND FEE 25.71 SUR LOT 51/3 OF 1/4 INT 4 1/8 AC CHAPMAN TR 25.71 SUR PT OF LOTS 7-8
53 54 55 66 67 69 77 80 84 99 20 5 60 6 88 4 99 20 5 60 6 88 4 99 20 5 60 6 77 80 88 4 99 20 5 60 6 77 80 88 4 99 20 5 60 6 8 84 99 20 5 60 6 8 8 4 99 20 5 60 6 8 8 4 99 20 5 60 6 8 8 4 99 20 5 60 6 8 8 4 99 20 5 60 6 8 8 4 99 20 5 60 6 8 8 4 99 20 5 60 6 8 8 4 99 20 5 60 6 8 8 4 99 20 5 60 6 8 8 4 99 20 5 60 6 8 8 4 99 20 5 60 6 77 7 80 8 8 4 99 20 5 60 6 77 7 80 8 8 4 99 20 5 60 8 8 4 99 20 5 60 8 8 4 99 20 5 60 8 8 8 8 9 9 9 9 5 9 9 7 7 7 7 82 6 67 7 7 7 82 8 9 9 9 9 9 9 9 9 9 9 9 9 9 9 9 9 9	DUNN S JILL ZEGEER DUNN S JILL ZEGEER ERSKINE JOSIE L ERSKINE JOSIE L FARRAR ROBERT FITZWATER CHARLES E FUGATE AQUAYLA GARRON MCKINNEY LLC GILL BILL ETUX GILMARTIN CARLA LOUISE HALL O L HRS HALL O L HRS HALL O L HRS HALL O L HRS HANSHAW EVA FAYE WHITE HRS HOLCOMB JESSIE C EST HUBBARD PROPERTIES LLC HUBBARD PROPERTIES LLC JARVIS JOHN K MARLING JOHN L EST MCKINNEY ROGER DEREK ETAL MICHAU MARGARET W NEFF TREVOR MICHAEL ETAL PRITT DARRELL V II ETAL RAMSEY DAVID SHAWN STONE DIANNE JOHNSON STOVER JERRY D WILLIAMS M VIRGINIA Y DISTRICT ADKINS ANDY SR ETUX ADKINS JAMES ETUX ADKINS LARRY K APPLEATCHA LAND LLC APPLEATCHA LAND LLC APPLEATCHA LAND LLC APPLEATCHA LAND LLC	1/3 OF 1/2 INT LOT 97 CARR ADDN SUR29.53SUR 1/3 OF 1/2 INT LOT 53 REED ADDN33.72SUR 1/3 OF 1/2 INT LOT 54 REED ADDN34.09SUR 1/2 OF 1/2 INT LOT EAGLE BEND(150X167)1150X167)32.94MIN 1/2 OF 2/3 INT 3 AC SALISBURY TR25.71SUR LOTS 16-17-18 BF STEP ADDN308.34SUR LOT 4 EAGLE BEND25.71SUR LOTS 1-6 INC PT 7 STEP AD1084.26SUR LT 10 BLK B STEPHENSON ADD145.62SUR LT 10 BLK B STEPHENSON ADD145.62SUR 1/2 INT 48X40 COR LOC & CHEST ST190.152/3 OF 1/4 & 1/2 OF 1/3 OF 1/4 3 AC264.38CHAPMAN TR SUR33.72SUR 1/2 OF 1/7 OF 1/2 INT LOT217 OF 1/2 INT LOTCHESTNUT STREET25.71SUR 1/2 OF 1/3 OF 1/4 H 1/8 AC264.38SUR LOTS 44.45 CARR ADD264.38SUR LOTS 44.45 CARR ADD254.5921/2 OF 1/3 OF 1/4 INT 4 1/8 AC25.71CHAPMAN TR25.71SUR PT OF LOTS 7-8-9 STEP ADDN594.38SUR LOT 46 TOWN OF CLAY1127.66SUR LOT 134 MAIN STREET30.29SUR LOT 134 MAIN STREET30.29SUR LOT 34-38 INC 93-96 CARR ADDN143.34SUR 1/2 INT LT T BC STAR HARD ADDN143.34SUR 1/2 INT LT T BC STAR HARD ADDN155.60SUR LOT SA+38 INC 93-96 CARR ADDN143.34SUR 1/2 INT LT 1 BC STAR HARD ADDN155.60SUR LOT SA+38 INC 93-96 CARR ADDN143.34SUR 1/2 INT LT 1 BC STAR HARD ADDN155.60SUR LOT SUTS BUFFALO29.48SUR 2.5 AC LES
53 554 555 566 667 569 577 580 584 591 592 505 506 506 506 506 506 508 514 526 527 538 539 505 506 506 507 777 539 505 506 506 507 777 538 507 777 538 507 777 538 507 777 538 507 777 538 507 777 508 507 777 509 507 777 509 507 777 509 507 707 509 507 707 509 507 707 509 507 707 509 507 707 509 507 707 509 507 707 509 507 707 509 507 707 509 507 707 509 507 707 509 507 707 509 507 707 509 507 707 509 507 707 509 509 507 707 509 509 509 509 509 509 509 509 509 509	DUNN S JILL ZEGEER DUNN S JILL ZEGEER ERSKINE JOSIE L ERSKINE JOSIE L FARRAR ROBERT FITZWATER CHARLES E FUGATE AQUAYLA GARRON MCKINNEY LLC GILL BILL ETUX GILMARTIN CARLA LOUISE HALL O L HRS HALL O L HRS HALL O L HRS HALL O L HRS HANSHAW EVA FAYE WHITE HRS HOLCOMB JESSIE C EST HUBBARD PROPERTIES LLC HUBBARD PROPERTIES LLC JARVIS JOHN K MARLING JOHN L EST MCKINNEY ROGER DEREK ETAL MICHAU MARGARET W NEFF TREVOR MICHAEL ETAL PRITT DARRELL V II ETAL RAMSEY DAVID SHAWN STONE DIANNE JOHNSON STOVER JERRY D WILLIAMS M VIRGINIA Y DISTRICT ADKINS ANDY SR ETUX ADKINS JAMES ETUX ADKINS LARRY K APPLEATCHA LAND LLC APPLEATCHA LAND LLC APPLEATCHA LAND LLC APPLEATCHA LAND LLC	1/3 OF 1/2 INT LOT 97 CARR ADDN SUR 29.53 SUR 1/3 OF 1/2 INT LOT 53 REED ADDN 33.72 SUR 1/3 OF 1/2 INT LOT 54 REED ADDN 34.09 SUR 1/2 OF 1/2 INT LOT EAGLE BEND (150X167) 32.94 MIN 1/2 OF 2/3 INT 3 AC SALISBURY TR 25.71 SUR LOTS 16-17-18 BF STEP ADDN 308.34 SUR LOT 4 EAGLE BEND 25.71 SUR LOT 4 EAGLE BEND 25.71 SUR LT 04 EAGLE BEND 144.48 SUR LOTS 1-6 INC PT 7 STEP AD 1084.26 SUR LT 10 BLK B STEPHENSON ADD 145.62 SUR L7 10 TH 48340 COR LOC & CHEST ST 190.15 2/3 OF 1/4 & 1/2 OF 1/3 OF 1/4 A 1/8 AC CHAPMAN TR SUR 33.72 SUR 1/2 OF 1/7 OF 1/2 INT LOT CHESTNUT STREET CHAPMAN TR SUR 25.71 SUR DY LOT 44 LOCUST STREET 469.92 SUR LT 42-43 CARR ADD 254.38 SUR LOT 54 CARA ADD 254.38 SUR LOT 1/3 OF 1/4 INT 3 AC EAGLE BEND FEE 25.71 SUR 1/2 OF 1/3 OF 1/4 INT 4 1/8 AC CHAPMAN TR 25.71 SUR LOT 60 FOT S 7-8-9 STEP ADDN 594.38 SUR LOT 61 AGN MAIN STREET 20.29 SUR LOT 34-38 INC 93
53 554 555 566 67 569 577 580 584 599 505 506 508 514 592 505 506 508 514 592 505 506 508 514 526 527 538 505 507 508 507 509 507 509 509 509 509 509 509 509 509 509 509	DUNN S JILL ZEGEER DUNN S JILL ZEGEER ERSKINE JOSIE L ERSKINE JOSIE L FARRAR ROBERT FITZWATER CHARLES E FUGATE AQUAYLA GARRON MCKINNEY LLC GILL BILL ETUX GILMARTIN CARLA LOUISE HALL O L HRS HALL O L HRS HALL O L HRS HALL O L HRS HANSHAW EVA FAYE WHITE HRS HOLCOMB JESSIE C EST HUBBARD PROPERTIES LLC HUBBARD PROPERTIES LLC JARVIS JOHN K MARLING JOHN L EST MCKINNEY ROGER DEREK ETAL MICHAU MARGARET W NEFF TREVOR MICHAEL ETAL PRITT DARRELL V II ETAL RAMSEY DAVID SHAWN STONE DIANNE JOHNSON STOVER JERRY D WILLIAMS M VIRGINIA Y DISTRICT ADKINS JAMES ETUX ADKINS LARRY K APPLEATCHA LAND LLC APPLEATCHA LAND LLC APPLEATCHA LAND LLC APPLEATCHA LAND LLC APPLEATCHA LAND LLC APPLEATCHA LAND LLC	1/3 OF 1/2 INT LOT 97 CARR ADDN SUR 29.53 SUR 1/3 OF 1/2 INT LOT 53 REED ADDN 33.72 SUR 1/3 OF 1/2 INT LOT 54 REED ADDN 34.09 SUR 1/2 OF 1/2 INT LOT EAGLE BEND (150X167) 32.94 MIN 1/2 OF 2/3 INT 3 AC SALISBURY TR 25.71 SUR LOTS 16-17-18 BF STEP ADDN 308.34 SUR LOT 4 EAGLE BEND 25.71 SUR LOT 4 EAGLE BEND 25.71 SUR LT 10 BLK B STEPHENSON ADD 144.48 SUR LT 10 BLK B STEPHENSON ADD 145.62 SUR LT 10 BLK B STEPHENSON ADD 145.62 SUR 1/2 INT 48X40 COR LOC & CHEST ST 190.15 2/3 OF 1/4 & 1/2 OF 1/3 OF 1/4 A 1/8 AC CHAPMAN TR SUR 33.72 SUR LT 20 F 1/7 OF 1/2 INT LOT CHESTNUT STREET CHESTNUT STREET 25.71 SUR LT 42-43 CARR ADD 264.38 SUR LOT 54 44-50 CARR ADDN 2545.92 1/2 OF 1/3 OF 1/4 INT 3 AC EAGLE BEND FEE SUR 1/2 OF 1/3 OF 1/4 INT 4 1/8 AC CHAPMAN TR CHAPMAN TR 25.71 SUR LOT 64 TOWN OF CLAY 1127.66 1/3 OF 1/2 INT LOT 97 CARR ADDN SUR 29.53 SUR LOT 134 MAIN STREET 30.29 S
53 54 55 56 66 67 66 97 78 80 84 99 20 5 60 6 84 99 20 5 60 6 84 99 20 5 60 6 84 99 20 5 60 6 84 99 20 5 60 6 8 8 4 99 20 5 60 6 8 8 4 99 20 5 6 6 6 9 77 8 80 84 99 20 5 6 6 6 9 77 80 84 99 20 5 6 60 8 77 80 80 84 99 20 5 6 6 6 8 8 77 80 80 80 80 80 80 80 80 80 80 80 80 80	DUNN S JILL ZEGEER DUNN S JILL ZEGEER ERSKINE JOSIE L ERSKINE JOSIE L FARRAR ROBERT FITZWATER CHARLES E FUGATE AQUAYLA GARRON MCKINNEY LLC GILL BILL ETUX GILMARTIN CARLA LOUISE HALL O L HRS HALL O L HRS HALL O L HRS HANSHAW EVA FAYE WHITE HRS HOLCOMB JESSIE C EST HUBBARD PROPERTIES LLC HUBBARD PROPERTIES LLC HUBARD PROPERTIES LLC HUBBARD PROPERTIES HUBARD HUB	$\begin{array}{llllllllllllllllllllllllllllllllllll$
53 54 55 66 67 69 77 80 84 99 20 5 60 88 4 99 20 5 60 88 4 99 20 5 60 88 4 99 20 5 60 88 4 99 20 5 60 88 4 99 20 5 60 88 4 99 20 5 60 88 4 99 20 5 60 88 4 99 20 5 60 88 4 99 20 5 60 80 84 99 20 5 60 80 84 99 20 5 60 80 84 99 20 5 60 80 84 99 20 5 60 80 84 99 20 5 60 80 80 80 80 80 80 80 80 80 80 80 80 80	DUNN S JILL ZEGEER DUNN S JILL ZEGEER ERSKINE JOSIE L ERSKINE JOSIE L FARRAR ROBERT FITZWATER CHARLES E FUGATE AQUAYLA GARRON MCKINNEY LLC GILL BILL ETUX GILMARTIN CARLA LOUISE HALL O L HRS HALL O L HRS HALL O L HRS HANSHAW EVA FAYE WHITE HRS HOLCOMB JESSIE C EST HUBBARD PROPERTIES LLC JARVIS JOHN K JARVIS JOHN K MARLING JOHN L EST MCKINNEY ROGER DEREK ETAL MICHAU MARGARET W NEFF TREVOR MICHAEL ETAL PRITT DARRELL V II ETAL RAMSEY DAVID SHAWN STONE DIANNE JOHNSON STOVER JERRY D WILLIAMS M VIRGINIA Y DISTRICT ADKINS JAMES ETUX ADKINS LARRY K APPLEATCHA LAND LLC APPLEATCHA LAND LLC	1/3 OF 1/2 INT LOT 97 CARR ADDN SUR 29.53 SUR 1/3 OF 1/2 INT LOT 53 REED ADDN 33.72 SUR 1/3 OF 1/2 INT LOT 54 REED ADDN 34.09 SUR 1/2 OF 1/2 INT LOT EAGLE BEND (150X167) SUR 1/2 OF 1/2 INT A AC SALISBURY TR 25.71 SUR LOTS 16-17-18 BF STEP ADDN 308.34 SUR LOTS 1-6 INC PT 7 STEP ADD 1084.26 SUR LT 10 BLK B STEPHENSON ADD 144.48 SUR LOTS 1-6 INC PT 7 STEP AD 1084.26 SUR LT 10 BLK B STEPHENSON ADD 145.62 SUR 1/2 INT 48X40 COR LOC & CHEST ST 190.15 2/3 OF 1/4 & 1/2 OF 1/3 OF 1/4 3 AC EAGLE BEND FEE 40.75 2/3 OF 1/4 & 1/2 OF 1/3 OF 1/4 1/8 AC CHAPMAN TR SUR 33.72 SUR 1/2 OF 1/7 OF 1/2 INT LOT CHESTNUT STREET 25.71 SUR PT LOT 44 LOCUST STREET 40.92 24.38 SUR LOT 44-45 CARR ADD 264.38 25.71 SUR IT 42-43 CARA ADD 264.38 25.71 SUR PT OF LOTS 7-8-9 STEP ADDN 594.38 25.71 SUR PT OF LOTS 7-8-9 STEP ADDN 954.38 32.91 SUR LOT 34 MAIN STREET 20.29 20.20 25.33 SUR LOT 34-81 NR 93-96 CAR AD
53 54 55 66 67 77 80 84 99 99 20 56 60 84 99 99 20 50 60 84 14 22 67 78 80 89 19 90 50 60 81 42 67 77 80 80 14 22 67 77 80 80 14 22 67 77 80 80 19 92 00 5 60 80 14 22 67 77 80 80 19 92 00 5 60 80 14 22 67 77 80 80 19 92 00 5 60 80 14 22 67 77 80 80 19 20 5 99 77 80 80 19 20 5 99 77 80 80 19 20 5 99 7 70 80 80 10 90 10 5 99 7 70 80 80 10 90 10 5 99 7 70 80 80 10 90 10 90 10 10 10 10 10 10 10 10 10 10 10 10 10	DUNN S JILL ZEGEER DUNN S JILL ZEGEER ERSKINE JOSIE L ERSKINE JOSIE L FARRAR ROBERT FITZWATER CHARLES E FUGATE AQUAYLA GARRON MCKINNEY LLC GILL BILL ETUX GILMARTIN CARLA LOUISE HALL O L HRS HALL O L HRS HALL O L HRS HALL O L HRS HARD PROPERTIES LLC HUBBARD HUBARD HUBARD HUBARD HUBARD HUBARD HUBARD HUBARD HUBARD HUBARD HUBARD HUBARD HUBARD HUB	1/3 OF 1/2 INT LOT 97 CARR ADDN SUR 29.53 SUR 1/3 OF 1/2 INT LOT 54 REED ADDN 33.72 SUR 1/3 OF 1/2 INT LOT 54 REED ADDN 34.09 SUR 1/2 OF 1/2 INT LOT EAGLE BEND 25.71 SUR LOT 516-17-18 BF STEP ADDN 308.34 SUR LOT 4 EAGLE BEND 25.71 SUR LOT 4 EAGLE BEND 25.71 SUR LOT 10 BLK B STEPHENSON ADD 144.48 SUR LOT 10 BLK B STEPHENSON ADD 145.62 SUR 1/2 INT 48X40 COR LOC & CHEST ST 190.15 2/3 OF 1/4 & 1/2 OF 1/3 OF 1/4 3 AC EAGLE BEND FEE 40.75 2/3 OF 1/4 & 1/2 OF 1/3 OF 1/4 1/8 AC CHAPMAN TR SUR 33.72 SUR 1/2 OF 1/7 OF 1/2 INT LOT CHESTNUT STREET 25.71 SUR LOT 44 LOCUST STREET 469.92 SUR LOT 44 4/3 CARR ADD 254.38 SUR LOT 54/4 3 CARR ADD 254.38 SUR LOT 54/4 3 CARR ADD 25.71 SUR LOT 51/3 OF 1/4 INT 3 AC EAGLE BEND EEE 25.71 SUR LOT 64 FOWN OF CLAY 112.66 112.06 SUR LOT 46 TOWN OF CLAY 112.66 120.67 SUR LOT 34-38 INC 93-96 CARR ADDN 29.53 SUR LOT 34-38 INC 93-96 CARR ADDN 155.60 SUR LO
53 54 55 56 66 67 56 66 57 56 66 57 56 66 57 56 66 57 50 50 50 50 50 50 50 50 50 50	DUNN S JILL ZEGEER DUNN S JILL ZEGEER ERSKINE JOSIE L ERSKINE JOSIE L FARRAR ROBERT FITZWATER CHARLES E FUGATE AQUAYLA GARRON MCKINNEY LLC GILL BILL ETUX GILMARTIN CARLA LOUISE HALL O L HRS HALL O L HRS HALL O L HRS HANSHAW EVA FAYE WHITE HRS HOLCOMB JESSIE C EST HUBBARD PROPERTIES LLC HUBBARD PROPERTIES LLC HUBARD PROPERTIES LLC HUBBARD PROPERTIES HUBARD HUB	1/3 OF 1/2 INT LOT 97 CARR ADDN SUR 29.53 SUR 1/3 OF 1/2 INT LOT 53 REED ADDN 33.72 SUR 1/3 OF 1/2 INT LOT 54 REED ADDN 34.09 SUR 1/2 OF 1/2 INT LOT EAGLE BEND (150X167) SUR LOT 4 CAGLE BEND 25.71 SUR LOTS 16-17-18 BF STEP ADDN 308.34 SUR LOTS 1-6 INC PT 7 STEP ADD 1084.26 SUR LT 10 BLK B STEPHENSON ADD 144.48 SUR LT 10 BLK B STEPHENSON ADD 145.62 SUR LT 10 BLK B STEPHENSON ADD 145.62 SUR 1/2 OF 1/3 OF 1/4 OF 1/3 OF 1/4 3 AC EAGLE BEND FEE 40.75 2/3 OF 1/4 & 1/2 OF 1/3 OF 1/4 1/8 AC C CHAPMAN TR SUR 33.72 SUR 1/2 OF 1/7 OF 1/2 INT LOT CHESTNUT STREET 25.71 SUR IT 42-43 CARR ADD 264.38 SUR LOT 44 LOCUST STREET 40.92 25.71 SUR IT 42-43 CARR ADD 264.38 SUR LOT 44 LOCUST STREE DDIN 594.38 SUR LOT 44 TH 107 G CARA ADDN SUR 29.53 SUR LOT 46 TOWN OF CLAY 112.766 1/3 OF 1/2 INT LOT 97 CARR ADDN SUR 29.53 SUR LOT 134 MAIN STREET 20.29 SUR 120 NG FT MAIN STREET 30.29 SUR LOT 134 MAIN STREET 20.29 SUR 120 NG ART ADDN 155.60<
53 54 55 56 66 67 58 68 67 58 68 59 50 50 50 50 50 50 50 50 50 50	DUNN S JILL ZEGEER BRSKINE JOSIE L ERSKINE JOSIE L FARRAR ROBERT FITZWATER CHARLES E FUGATE AQUAYLA GARRON MCKINNEY LLC GILL BILL ETUX GILL BILL ETUX GILL BILL ETUX GILL BILL ETUX GILL AARTIN CARLA LOUISE HALL O L HRS HALL O L HRS HALL O L HRS HANSHAW EVA FAYE WHITE HRS HOLCOMB JESSIE C EST HUBBARD PROPERTIES LLC HUBBARD PROPERTIES LLC JARVIS JOHN K MARLING JOHN L EST MCKINNEY ROGER DEREK ETAL MICHAU MARGARET W NEFF TREVOR MICHAEL ETAL PRITT DARRELL V II ETAL RAMSEY DAVID SHAWN STONE DIANNE JOHNSON STOVER JERRY D WILLIAMS M VIRGINIA Y DISTRICT ADKINS JAMES ETUX ADKINS LARRY K APPLEATCHA LAND LLC APPLEATCHA LAND LLC	1/3 OF 1/2 INT LOT 97 CARR ADDN SUR 29.53 SUR 1/3 OF 1/2 INT LOT 54 REED ADDN 33.72 SUR 1/3 OF 1/2 INT LOT 54 REED ADDN 34.09 SUR 1/2 OF 1/2 INT LOT EAGLE BEND 25.71 SUR LOTS 16-17-18 BF STEP ADDN 308.34 SUR LOT 4 EAGLE BEND 25.71 SUR LOT 516-17-18 BF STEP ADDN 308.34 SUR LOTS 16-17-18 BF STEP ADDN 1084.26 SUR LI 10 BLK B STEPHENSON ADD 144.48 SUR LI 10 TH 48X40 COR LOC & CHEST ST 190.15 2/3 OF 1/4 & 1/2 OF 1/3 OF 1/4 4 78 AC CHAPMAN TR SUR CHAPMAN TR SUR 33.72 SUR LI 2 OF 1/3 OF 1/4 1/8 AC CHAPMAN TR SUR CHAPMAN TR SUR 25.71 SUR PT LOT 44 LOCUST STREET 469.92 SUR LI 2 OF 1/3 OF 1/4 INT 4 1/8 AC CHAPMAN TR CHAPMAN TR 25.71 SUR PT OF LOTS 7-8-9 STEP ADDN 594.38 SUR LOT 34 MAIN STREET 242.67 SUR LOT 134 MAIN STREET 30.29 SUR LOT 134 MAIN STREET 30.29 SUR LOT 134 MAIN STREET 30.29 SUR LOT 34-38 INC 93-96 CARR ADDN 133.34 SUR LOT 134 MAIN STREET 30.29
53 54 55 56 66 67 66 97 78 80 84 99 20 5 60 60 84 99 20 5 60 60 84 99 20 5 60 60 84 99 20 5 60 8 60 8 60 8 60 8 77 80 8 84 99 20 5 60 60 8 77 80 8 84 99 20 5 60 8 77 80 8 84 99 20 5 60 8 77 80 8 84 99 20 5 60 8 77 80 8 84 99 20 5 60 8 77 80 8 84 99 20 5 60 8 77 80 8 80 8 77 80 80 8 77 80 80 80 80 80 80 80 80 80 80 80 80 80	DUNN S JILL ZEGEER BRSKINE JOSIE L ERSKINE JOSIE L FARRAR ROBERT FITZWATER CHARLES E FUGATE AQUAYLA GARRON MCKINNEY LLC GILL BILL ETUX GILL BILL ETUX GILL BILL ETUX GILL ALTO L HRS HALL O L HRS HANSHAW EVA FAYE WHITE HRS HOLCOMB JESSIE C EST HUBBARD PROPERTIES LLC HUBBARD PROPERTIES LLC JARVIS JOHN K MARLING JOHN L EST MCKINNEY ROGER DEREK ETAL MICHAU MARGARET W NEFF TREVOR MICHAEL ETAL PRITT DARRELL V II ETAL RAMSEY DAVID SHAWN STONE DIANNE JOHNSON STOVER JERRY D WILLIAMS M VIRGINIA Y DISTRICT ADKINS ANDY SR ETUX ADKINS JAMES ETUX ADKINS LARRY K APPLEATCHA LAND LLC APPLEATCHA LAND LLC	1/3 OF 1/2 INT LOT 97 CARR ADDN SUR 29.53 SUR 1/3 OF 1/2 INT LOT 54 REED ADDN 33.72 SUR 1/3 OF 1/2 INT LOT 54 REED ADDN 34.09 SUR 1/2 OF 1/2 INT LOT EAGLE BEND 25.71 SUR LOT 51 6-17-18 BF STEP ADDN 308.34 SUR LOT 4 EAGLE BEND 25.71 SUR LOT 51 6-17-18 BF STEP ADDN 308.34 SUR LOT 51 6-17-18 BF STEP ADDN 1084.26 SUR LI 10 BLK B STEPHENSON ADD 144.48 SUR LOT 10 BLK B STEPHENSON ADD 145.62 SUR 1/2 INT 48X40 COR LOC & CHEST ST 190.15 2/3 OF 1/4 & 1/2 OF 1/3 OF 1/4 4 3 AC CHAPMAN TR SUR SUR 1/2 OF 1/7 OF 1/2 INT LOT 469.92 SUR LT 42-43 CARR ADD 264.38 SUR LOT 544-45 CARR ADD 2545.92 1/2 OF 1/3 OF 1/4 INT 3 AC EAGLE BEND FEE 25.71 SUR PT OF LOTS 7-8-9 STEP ADDN 594.38 SUR LOT 46 TOWN OF CLAY 1127.66 1/3 OF 1/4 INT 3 AC EAGLE BEND FEE SUR 1/2 OF 1/3 OF 1/4 INT 4 1/8 AC CHAPMAN TR CHAPMAN TR 25.71 SUR PT OF LOTS 7-8-9 STEP ADDN 594.38 SUR LOT 34 MAIN STREET 242.67 SUR LO
53 54 55 56 66 67 56 66 67 58 60 84 99 20 50 50 60 84 99 20 50 50 60 84 99 20 50 50 60 84 99 20 50 50 60 84 99 20 50 50 60 84 99 20 50 50 60 84 99 20 50 50 60 80 84 99 20 50 50 60 80 80 80 80 80 80 80 80 80 8	DUNN S JILL ZEGEER BRSKINE JOSIE L ERSKINE JOSIE L FARRAR ROBERT FITZWATER CHARLES E FUGATE AQUAYLA GARRON MCKINNEY LLC GILL BILL ETUX GILMARTIN CARLA LOUISE HALL O L HRS HALL O L HRS HALL O L HRS HANSHAW EVA FAYE WHITE HRS HOLCOMB JESSIE C EST HUBBARD PROPERTIES LLC HUBBARD PROPERTIES LLC JARVIS JOHN K ARLING JOHN L EST MCKINNEY ROGER DEREK ETAL MICHAU MARGARET W NEFF TREVOR MICHAEL ETAL PRITT DARRELL V II ETAL RAMSEY DAVID SHAWN STONE DIANNE JOHNSON STOVER JERRY D WILLIAMS M VIRGINIA Y DISTRICT ADKINS ANDY SR ETUX ADKINS JAMES ETUX ADKINS JAMES ETUX ADKINS JAMES ETUX ADKINS JAMES ETUX ADKINS JAMES ETUX ADKINS JAMES ETUX ADKINS LARRY K APPLEATCHA LAND LLC APPLEATCHA LAND LLC	1/3 OF 1/2 INT LOT 97 CARR ADDN SUR 29.53 SUR 1/3 OF 1/2 INT LOT 53 REED ADDN 33.72 SUR 1/3 OF 1/2 INT LOT 54 REED ADDN 34.09 SUR 1/2 OF 1/2 INT LOT EAGLE BEND 25.71 SUR LOT 5 16-17-18 BF STEP ADDN 308.34 SUR LOT 5 16-17-18 BF STEP ADDN 308.34 SUR LOT 5 16-17-18 BF STEP ADDN 308.34 SUR LOT 5 16-17-18 BF STEP ADDN 1084.26 SUR LT 10 BLK B STEPHENSON ADD 145.62 SUR LT 10 TOT 5 1/3 OF 1/4 3 AC EAGLE BEND FE 40.75 2/3 OF 1/4 & 1/2 OF 1/3 OF 1/4 1/8 AC CHAPMAN TR SUR 33.72 SUR LOT 5 4/4 CARR ADD 25.71 SUR LT 42.43 CARR ADD 264.38 SUR LOT 1/4 LOCUST STREET 469.92 SUR LT 42.43 CARR ADD 2545.92 SUR LOT 1/3 OF 1/4 INT 3 AC EAGLE BEND FEE 25.71 SUR PT OF LOTS 7-8-9 STEP ADDN 594.38 SUR LOT 134 MAIN STREET 20.29 SUR LOT 134 MAIN STREET 20.29 25.71 SUR LOT 134 MAIN STREET 30.29 SUR LOT 134 MAIN STREET 30.29 SUR LOT 134 MAIN STREET 30.29 SUR LOT S 4-38 INC 93-96 CARR ADDN 143.34 SUR LOT 34-38 INC 93-96 CARR ADDN 143.34
53 54 55 56 66 67 66 97 78 80 84 99 20 5 60 60 84 99 20 5 60 60 84 99 20 5 60 60 84 99 20 5 60 8 60 8 60 8 60 8 77 80 8 84 99 20 5 60 60 8 77 80 8 84 99 20 5 60 8 77 80 8 84 99 20 5 60 8 77 80 8 84 99 20 5 60 8 77 80 8 84 99 20 5 60 8 77 80 8 84 99 20 5 60 8 77 80 8 80 8 77 80 80 8 77 80 80 80 80 80 80 80 80 80 80 80 80 80	DUNN S JILL ZEGEER BRSKINE JOSIE L ERSKINE JOSIE L FARRAR ROBERT FITZWATER CHARLES E FUGATE AQUAYLA GARRON MCKINNEY LLC GILL BILL ETUX GILL BILL ETUX GILL BILL ETUX GILL ALTO L HRS HALL O L HRS HALL O L HRS HALL O L HRS HALL O L HRS HAUSHAW EVA FAYE WHITE HRS HOLCOMB JESSIE C EST HUBBARD PROPERTIES LLC HUBBARD PROPERTIES LLC JARVIS JOHN K MARLING JOHN L EST MCKINNEY ROGER DEREK ETAL MICHAU MARGARET W NEFF TREVOR MICHAEL ETAL PRITT DARRELL V II ETAL RAMSEY DAVID SHAWN STONE DIANNE JOHNSON STOVER JERRY D WILLIAMS M VIRGINIA Y DISTRICT ADKINS ANDY SR ETUX ADKINS JAMES ETUX ADKINS LARRY K APPLEATCHA LAND LLC APPLEATCHA LAND LLC	1/3 OF 1/2 INT LOT 97 CARR ADDN SUR 29.53 SUR 1/3 OF 1/2 INT LOT 54 REED ADDN 33.72 SUR 1/3 OF 1/2 INT LOT 54 REED ADDN 34.09 SUR 1/2 OF 1/2 INT LOT EAGLE BEND 25.71 SUR LOT 51 6-17-18 BF STEP ADDN 308.34 SUR LOT 4 EAGLE BEND 25.71 SUR LOT 51 6-17-18 BF STEP ADDN 308.34 SUR LOT 51 6-17-18 BF STEP ADDN 1084.26 SUR LI 10 BLK B STEPHENSON ADD 144.48 SUR LOT 10 BLK B STEPHENSON ADD 145.62 SUR 1/2 INT 48X40 COR LOC & CHEST ST 190.15 2/3 OF 1/4 & 1/2 OF 1/3 OF 1/4 4 3 AC CHAPMAN TR SUR SUR 1/2 OF 1/7 OF 1/2 INT LOT 469.92 SUR LT 42-43 CARR ADD 264.38 SUR LOT 544-45 CARR ADD 2545.92 1/2 OF 1/3 OF 1/4 INT 3 AC EAGLE BEND FEE SUR LOT 544-45 CARR ADD 25.71 SUR PT OF LOTS 7-8-9 STEP ADDN 594.38 SUR LOT 46 TOWN OF CLAY 1127.66 1/3 OF 1/4 INT 3 AC EAGLE BEND 75.33 SUR 107 134 MAIN STREET 242.67 SUR LOT 34 AAIN STREET 30.29 SUR LOT 34 AAIN STREET 30.29 SUR LOT 34 AAIN STREET <td< td=""></td<>
53 54 55 66 67 69 77 80 84 99 90 50 60 84 99 90 50 60 84 99 90 50 60 84 99 90 50 60 84 19 90 50 60 84 19 90 50 60 84 19 90 50 60 84 19 90 50 60 84 19 90 50 60 84 19 90 50 60 84 19 10 50 60 84 10 10 10 10 10 10 10 10 10 10	DUNN S JILL ZEGEER DUNN S JILL ZEGEER ERSKINE JOSIE L FARRAR ROBERT FITZWATER CHARLES E FUGATE AQUAYLA GARRON MCKINNEY LLC GILL BILL ETUX GILMARTIN CARLA LOUISE HALL O L HRS HALL O L HRS HALL O L HRS HALL O L HRS HALL O L HRS HALS D HNS HALS D HNS HALS D HNS HOLCOMB JESSIE C EST HUBBARD PROPERTIES LLC HUBBARD HUS HANN HILLANS MURGINIA HICHAL HAND SR ETUX ADKINS JAMES HILC APPLEATCHA LAND LLC APPLEATCHA LAND LLC	1/3 OF 1/2 INT LOT 97 CARR ADDN SUR 29.53 SUR 1/3 OF 1/2 INT LOT 53 REED ADDN 33.72 SUR 1/2 OF 1/2 INT LOT 54 REED ADDN 34.09 SUR 1/2 OF 1/2 INT LOT EAGLE BEND 22.94 MIN 1/2 OF 2/3 INT 3 AC SALISBURY TR 25.71 SUR LOT 4 EAGLE BEND 25.71 SUR LOT 5 16-17-18 BF STEP ADDN 308.34 SUR LOT 4 EAGLE BEND 25.71 SUR LOT 51-6 INC PT 7 STEP AD 1084.26 SUR LT 10 BLK B STEPHENSON ADD 145.62 SUR LT 10 BLK B STEPHENSON ADD 145.62 SUR 1/2 OF 1/4 & 1/2 OF 1/3 OF 1/4 4 1/8 AC CHAPMAN TR SUR CHAPMAN TR SUR 33.72 SUR 1/2 OF 1/7 OF 1/2 INT LOT CHESTNUT STREET SUR LOTS 44-45 CARR ADD 264.38 SUR LOTS 44-45 CARR ADDN 2545.92 1/2 OF 1/3 OF 1/4 INT 3 AC EAGLE BEND 25.71 SUR LOT 46 TOWN OF CLAY 1127.66 1/3 OF 1/2 INT LOT 97 CARR ADDN SUR 29.53 SUR LOT 46 TOWN OF CLAY 127.66 1/3 OF 1/2 INT LOT 97 CARR ADDN SUR 29.53 SUR LOT 34 MAIN STREET 24.267 SUR LOT 34 MAIN STREET 24.267 SUR LOT 34 MAIN STREET
53 54 55 66 67 69 777 80 841 992 606 617 608 614 626 637 608 646 6508 647 6508 6484 692 6508 647 6508 647 6508 647 6508 647 6508 647 6508 647 6508 647 6509 6509 6508 647 6509 6508 6509 6509 6509 6707 682 6795 6795 6795 6795 6795	DUNN S JILL ZEGEER DUNN S JILL ZEGEER ERSKINE JOSIE L FARRAR ROBERT FITZWATER CHARLES E FUGATE AQUAYLA GARRON MCKINNEY LLC GILL BILL ETUX GILMARTIN CARLA LOUISE HALL O L HRS HALL O L HRS HALL O L HRS HALL O L HRS HANSHAW EVA FAYE WHITE HRS HOLCOMB JESSIE C EST HUBBARD PROPERTIES LLC HUBBARD PROPERTIES HIS HALL HAND HING HUCHAU MARGARET W NEFF TREVOR MICHAEL ETAL PRITT DARRELL V II ETAL RAMSEY DAVID SHAWN STOVER JERRY D WILLIAMS M VIRGINIA Y DISTRICT ADKINS JAMES ETUX ADKINS	1/3 OF 1/2 INT LOT 97 CARR ADDN SUR 29.53 SUR 1/3 OF 1/2 INT LOT 53 REED ADDN 33.72 SUR 1/3 OF 1/2 INT LOT 54 REED ADDN 30.09 SUR 1/2 OF 1/2 INT LOT EAGLE BEND 150.00 (150X167) 32.94 MIN 1/2 OF 2/3 INT 3 AC SALISBURY TR 25.71 SUR LOT 4 EAGLE BEND 25.71 SUR LOT 4 EAGLE BEND 25.71 SUR LOT 4 EAGLE BEND 1084.26 SUR LOT 1-6 INC PT 7 STEP AD 1084.26 SUR LI 10 BLK B STEPHENSON ADD 145.62 SUR 1/2 INT 48X40 COR LOC & CHEST ST 101.14 2/3 OF 1/4 & 1/2 OF 1/3 OF 1/4 1/4 3 AC EAGLE BEND FEE 40.75 2/3 OF 1/4 & 1/2 OF 1/3 OF 1/4 1/8 AC CHAPMAN TR SUR 33.72 SUR 1/2 OF 1/3 OF 1/4 INT 3 AC EAGLE BEND 264.38 SUR LOT 44 COCUST STREET 46.92 SUR LOT 5 44.45 CARR ADD 254.592 1/2 OF 1/3 OF 1/4 INT 4 1/8 AC CHAPMAN TR 25.71 SUR 1/2 OF 1/3 OF 1/4 INT 3 AC EAGLE BEND 25.71 SUR LOT 64 COWN OF CLAY 1127.66 SUR LOT 134 MAIN STREET 30.29 24.267 30.29 59.33 SUR LOT 1/3 OF 1/4 INT 3 AC EAGLE BEND 25.51 30.29 55.60 <t< td=""></t<>
53 54 55 66 67 69 77 80 84 99 90 50 60 84 99 90 50 60 84 99 90 50 60 84 99 90 50 60 84 19 90 50 60 84 19 90 50 60 84 19 90 50 60 84 19 90 50 60 84 19 90 50 60 84 19 90 50 60 84 19 10 50 60 84 10 10 10 10 10 10 10 10 10 10	DUNN S JILL ZEGEER DUNN S JILL ZEGEER ERSKINE JOSIE L FARRAR ROBERT FITZWATER CHARLES E FUGATE AQUAYLA GARRON MCKINNEY LLC GILL BILL ETUX GILMARTIN CARLA LOUISE HALL O L HRS HALL O L HRS HALL O L HRS HALL O L HRS HALL O L HRS HALS D HNS HALS D HNS HALS D HNS HOLCOMB JESSIE C EST HUBBARD PROPERTIES LLC HUBBARD HUS HANN HILLANS MURGINIA HICHAL HAND SR ETUX ADKINS JAMES HILC APPLEATCHA LAND LLC APPLEATCHA LAND LLC	1/3 OF 1/2 INT LOT 97 CARR ADDN SUR 29.53 SUR 1/3 OF 1/2 INT LOT 53 REED ADDN 33.72 SUR 1/2 OF 1/2 INT LOT 54 REED ADDN 34.09 SUR 1/2 OF 1/2 INT LOT EAGLE BEND 22.94 MIN 1/2 OF 2/3 INT 3 AC SALISBURY TR 25.71 SUR LOT 4 EAGLE BEND 25.71 SUR LOT 5 16-17-18 BF STEP ADDN 308.34 SUR LOT 4 EAGLE BEND 25.71 SUR LOT 51-6 INC PT 7 STEP AD 1084.26 SUR LT 10 BLK B STEPHENSON ADD 145.62 SUR LT 10 BLK B STEPHENSON ADD 145.62 SUR 1/2 OF 1/4 & 1/2 OF 1/3 OF 1/4 4 1/8 AC CHAPMAN TR SUR CHAPMAN TR SUR 33.72 SUR 1/2 OF 1/7 OF 1/2 INT LOT CHESTNUT STREET SUR LOTS 44-45 CARR ADD 264.38 SUR LOTS 44-45 CARR ADDN 2545.92 1/2 OF 1/3 OF 1/4 INT 3 AC EAGLE BEND 25.71 SUR LOT 46 TOWN OF CLAY 1127.66 1/3 OF 1/2 INT LOT 97 CARR ADDN SUR 29.53 SUR LOT 46 TOWN OF CLAY 127.66 1/3 OF 1/2 INT LOT 97 CARR ADDN SUR 29.53 SUR LOT 34 MAIN STREET 24.267 SUR LOT 34 MAIN STREET 24.267 SUR LOT 34 MAIN STREET
53 54 55 66 67 684 992 606 614 626 677 608 614 626 637 608 642 6508 646 677 638 639 670 677 638 639 647 6508 647 6508 647 6508 647 6508 647 6508 647 6508 647 6509 6508 6509 6508 6509 6508 6509 6509 6508 6509 6509 6707 680 6708 <	DUNN S JILL ZEGEER DUNN S JILL ZEGEER ERSKINE JOSIE L FARRAR ROBERT FITZWATER CHARLES E FUGATE AQUAYLA GARRON MCKINNEY LLC GILL BILL ETUX GILMARTIN CARLA LOUISE HALL O L HRS HALL O L HRS HALL O L HRS HALL O L HRS HANSHAW EVA FAYE WHITE HRS HOLCOMB JESSIE C EST HUBBARD PROPERTIES LLC HUBBARD PROPERTIES HIS HALL HAND HING HUCHAU MARGARET W NEFF TREVOR MICHAEL ETAL PRITT DARRELL V II ETAL RAMSEY DAVID SHAWN STOVER JERRY D WILLIAMS M VIRGINIA Y DISTRICT ADKINS JAMES ETUX ADKINS	1/3 OF 1/2 INT LOT 97 CARR ADDN SUR 29.53 SUR 1/3 OF 1/2 INT LOT 54 REED ADDN 33.72 SUR 1/3 OF 1/2 INT LOT 54 REED ADDN 30.99 SUR 1/2 OF 1/2 INT LOT EAGLE BEND 157.11 SUR LOTS 16-17-18 BF STEP ADDN 308.34 SUR LOT 4 EAGLE BEND 25.71 SUR LOT 5 I-6 INC PT 7 STEP ADD 108.426 SUR LOT 1-6 INC PT 7 STEP AD 108.426 SUR LI 10 BLK B STEPHENSON ADD 145.62 SUR LI 2 INT 48X40 COR LOC & CHEST ST 190.15 2/3 OF 1/4 & 1/2 OF 1/3 OF 1/4 1/8 AC CHAPMAN TR SUR 33.72 SUR LOT 44 KA40 COR LOC & CHEST ST 25.71 SUR 1/2 OF 1/7 OF 1/2 INT LOT CHAPMAN TR SUR 25.71 SUR LOT 44 LOCUST STREET 40.92 SUR LOT 44 4/5 CARR ADD 264.38 SUR LOT 54 4/45 CARR ADD 25.71 SUR 1/2 OF 1/3 OF 1/4 INT 4 1/8 AC CHAPMAN TR CHAPMAN TR 25.71 SUR LOT 64 TOWN OF CLAY 1127.66 1/3 OF 1/2 INT LOT 97 CARR ADDN SUR 29.53 SUR LOT 134 MAIN STREET 30.29 SUR LOT 34-38 INC 93-96 CARR ADDN 143.34 SUR 1/2 ONT LUT 1 BC STAR HARD ADDN 155.60

			LEG	jΑL			
	NQUENT REAL ESTATE LIST			4262	ERSKINE JOSIE L ERSKINE JOSIE L	MIN 1/2 OF 2/3 INT 75 AC N S ELK	25.64
	RY DISTRICT continued from previous APPLEATCHA LAND LLC	FEE LESS O&G T-13 381.90 AC	095.24	4263		MIN (C OUT) 1/2 OF 2/3 INT 84 AC N S ELK	25.07
3127	APPLEATCHA LAND LLC	SUR 2.95 AC LEATHERWOOD	1085.24 112.96	4264 4265	ERSKINE JOSIE L ERSKINE JOSIE L	MIN (C OUT) 1/2 OF 2/3 INT 12 AC TWO RUN MIN 1/2 OF 2/12 INT 22.5 AC LAUREL &	
3128 3129	APPLEATCHA LAND LLC APPLEATCHA LAND LLC	SUR 1/5 OF 1/2 INT 5 AC WTS BUFFALO COAL (LESS EAGLE SEAM) 61 AC WTS	58.23	4266	ERSKINE JOSIE L	OTTER MIN 1/2 OF 2/12 INT 229 AC LAUREL &	24.36
3130	APPLEATCHA LAND LLC	BUFFALO COAL 60 AC WTS BUFFALO	24.36 24.36	4267	ERSKINE JOSIE L	OTTER MIN 1/2 OF 2/12 INT 70 AC LAUREL &	24.36
3131	APPLEATCHA LAND LLC	COAL (LESS EAGLE SEAM) 2013.355 AC LEATHERWOOD	24.36	4268	ERSKINE JOSIE L	OTTER MIN 1/2 OF 2/12 INT 161 AC LAUREL &	24.36
3132	APPLEATCHA LAND LLC	1/2 INT (LESS EAGLE SEAM) 40 AC WTS BUFFALO COAL	24.79	4269	ERSKINE JOSIE L	OTTER MIN(C OUT) 1/2 OF 4/9 INT 100 AC N S ELK	24.36 24.36
3133	APPLEATCHA LAND LLC	COAL (LESS EAGLE SEAM) 80 AC LEATHERWOOD	24.36	4270 4271	ERSKINE JOSIE L ERSKINE JOSIE L	MIN (C OUT) 1/2 OF 4/9 INT 250 AC N S ELK MIN 1/2 OF 2/9 INT 203 AC HORSE FK	
3134	APPLEATCHA LAND LLC	COAL (LESS EAGLE SEAM) 8 AC LEATHERWOOD	24.36	4272	ERSKINE JOSIE L	SANDY MIN 1/2 OF 2/9 INT 65 AC HORSE FK	24.36
3135	APPLEATCHA LAND LLC	COAL (LESS EAGLE SEAM) 5 AC LILLY FORK	24.36	4273	ERSKINE JOSIE L	SANDY O&G 1/2 OF 1/12 INT 23 AC GRANNIES CRK	24.36
3136	APPLEATCHA LAND LLC	COAL (LESS EAGLE SEAM) 145.87 AC LILLY FORK	24.36	4274	ERSKINE JOSIE L	O&G 1/2 OF 1/16 INT 111 AC SUMMERS FK LAUREL	24.36
3137	APPLEATCHA LAND LLC	COAL (LESS EAGLE SEAM) 50 AC HAMRICK RUN	24.36	4275 4296	ERSKINE JOSIE L FACEMIRE JAMES	O&G 1/2 OF 1/16 INT 72 AC WTS LAUREL SUR .25 AC LIL LAUREL	
3138	APPLEATCHA LAND LLC	1/2 INT LESS EAGLE SEAM 40 AC WTS BUFFALO COAL	60.69	4297 4298	FACEMIRE JAMES FACEMIRE JAMES FACEMIRE JAMES	SUR 6 AC ISLAND SUR 4.5 AC ISLAND	29.57 26.95
3139	APPLEATCHA LAND LLC	COAL (LESS EAGLE SEAM) 25 AC ELK & BUFFALO	24.36	4298 4299 4300	FACEMIRE JAMES FACEMIRE JAMES A FACEMIRE JAMES A & SHELIA	SUR 1 AC WTS UGLY RUN O&G 1/16 INT 38 AC LITTLE LAUREL	20.95 33.03 24.36
3140	APPLEATCHA LAND LLC	1/4 INT (LESS EAGLE SEAM) 133 AC WTS	5	4301	FACEMIRE JAMES A & SHIELA	O&G 1/16 INT 42 AC LITTLE LAUREL	24.36
3141	APPLEATCHA LAND LLC	LAUREL COAL COAL 51 AC BIG LAUREL	24.36 24.36	4302 4419	FACEMIRE SHIELA K FRAME BILLY GENE	SUR 16 AC N S ELK MIN (1/2 O&G OUT) 1/2 INT 32 AC	85.15
3142	APPLEATCHA LAND LLC	1/3 INT (LESS EAGLE SEAM) 67 AC ELK & BUFFALO COAL	24.36	4420	FRAME BILLY GENE	REDHOUSE MIN (1/4 O&G OUT) 1/2 INT 25 AC HAYES	
3143	APPLEATCHA LAND LLC		3814.04	4421	FRAME BILLY GENE	TWO RUN O&G 1/2 OF 1/2 INT 36 AC HAYES TWO RUN	
3144	APPLEATCHA LAND LLC	COAL T-5 (LESS EAGLE SEAM) 36.400 AC LEATHERWOOD	78.49	4423	FRAME F J HRS	7/8 OF 1/4 & 1/2 OF 1/4 INT 32 AC REDHSE MIN (1/2 O&G OUT)	24.36
3145	APPLEATCHA LAND LLC	COAL (LESS EAGLE SEAM 7 AC WTS BIG LAUREL	24.36	4424 4425	FRAME F J HRS FRAME F J HRS	7/8 OF 1/2 OF 1/4 INT 40 AC LIL LAUREL MIN O&G OUT) 7/8 OF 1/4 & 1/2 OF 25 AC	24.36
3146 3147	APPLEATCHA LAND LLC APPLEATCHA LAND LLC	COAL (LESS EAGLE SEAM) 100 AC S S ELK COAL (LESS EAGLE SEAM) 355 AC S S ELK		4426	FRAME F J HRS	HAYES TWO RUN MIN (1/4 7/8 OF 1/2 OF 1/4 INT 36 AC HAYES TWO	24.36
3148 3149	APPLEATCHA LAND LLC APPLEATCHA LAND LLC	COAL 131 S S ELK COAL (LESS EAGLE SEAM) 700 AC S S ELK	43.32 45.78	4428	FRAME JASON	RUN O&G SUR 1/3 INT 45 AC LITTLE LAUREL	24.36 137.57
3150	APPLEATCHA LAND LLC	COAL (LESS EAGLE SEAM) 5 AC WTS BUFFALO	24.36		FRAME JASON GARY APRIL ELLEN	MIN 1/3 OF 1/2 OF 1/2 INT 40 AC LIL LAUREL SUR 2.96 AC HORNERS FORK	24.36 594.26
3151	APPLEATCHA LAND LLC	COAL (LESS EAGLE SEAM) 1.547 AC WTS BUFFALO	24.36	4601 4617	GRAHAM J EARL HRS GRAY BRIAN	O&G 1/8 OF 1/16 INT 13 AC WTS SANDY	22.13 192.01
3152	APPLEATCHA LAND LLC	97/100 INT (LESS EAGLE SEAM) 66 AC WTS BUFFALO MIN LESS O&G	141.93	4713 4714	GRUBB VAUGHN GAROLD JR GRUBB VAUGHN GAROLD JR	SUR 1/4 INT 91.5 AC WTS LAUREL SUR 100 SQ RDS WTS LAUREL	62.40 21.92
3153	APPLEATCHA LAND LLC	3/100 INT (LESS EAGLE SEAM) 66 AC WTS BUFFALO COAL	24.36		HALL O L HRS	1/12 & 1/2 OF 1/3 OF 1/12 INT 23 AC WTS SANDY FEE 2/3 OF	28.98
3154 3155	APPLEATCHA LAND LLC APPLEATCHA LAND LLC	COAL 28578.58 AC LESS ROW WTS BUFF 3 COAL 100 AC MOUTH OF BUFFALO		4768	HALL O L HRS	1/2 & 1/2 OF 1/3 OF 1/2 INT 76 AC WTS LAUREL MIN 2/3 OF	25.35
3155	APPLEATCHA LAND LLC	COAL 100 AC MOUTH OF BUFFALO COAL (LESS EAGLE SEAM) 68 AC LILLY FORK	24.36	4769	HALL O L HRS	1/2 & 1/2 OF 1/3 OF 1/2 INT 3.5 AC WTS	25.35 24.36
3157	APPLEATCHA LAND LLC	FORK COAL 286.33 AC LILLY FORK COAL (LESS EAGLE SEAM) 48 AC LILLY	24.36 323.34	4770	HALL O L HRS	LAUREL MIN 2/3 OF 1/2 & 1/2 OF 1/3 OF 1/2 INT 10 AC WTS SANDY MIN 2/3 OF	
3158	APPLEATCHA LAND LLC	FORK	27.53	4771	HALL O L HRS	SANDY MIN 2/3 OF (C OUT) 2/3 OF 1/4 & 1/2 OF 125 AC WTS BIG LAUREL MIN	24.36
3159	APPLEATCHA LAND LLC APPLEATCHA LAND LLC		229.08	4772	HALL O L HRS	BIG LAUREL MIN & 1/2 OF 1/3 OF 1/4 INT 5 AC BLUE KNOB	
3160		COAL (LESS EAGLE SEAM) 50 AC WTS BUFFALO	24.36	4773	HALL O L HRS	MIN 2/3 OF 1/4 O&G 2/3 & 1/2 OF 1/3 INT 1 AC WTS LAUREL	24.36 24.36
3161	APPLEATCHA LAND LLC	COAL (LESS EAGLE SEAM) 20 AC BUFFALO CREEK	24.36	4774	HALL O L HRS	2/3 OF 6/80 & 1/2 OF 144 AC WTS SANDY & LAUREL O&G	43.18
3162	APPLEATCHA LAND LLC	COAL (LESS EAGLE SEAM) 58 AC LILLY FORK	24.36	4775	HALL O L HRS	& 1/2 OF 1/3 OF 1/8 INT 13 AC WTS SANDY O&G 2/3 OF 1/8	24.36
3163	APPLEATCHA LAND LLC	(O&G OUT) LESS EAGLE SEAM 4922.645 AC LEATHERWOOD MIN	8651.29	4776	HALL O L HRS	& 1/2 OF 1/3 OF 1/4 INT 12 AC WTS SANDY O&G 2/3 OF 1/4	24.36
3164	APPLEATCHA LAND LLC	(O&G OUT) LESS EAGLE SEAM 148.3 AC LEATHERWOOD MIN	24.36	4777	HALL O L HRS	& 1/2 OF 1/3 OF 1/2 INT 1 AC BIG LAUREL O&G 2/3 OF 1/2	24.36
3165	APPLEATCHA LAND LLC	(LESS O&G) LESS EAGLE SEAM 15 AC LEATHERWOOD MIN	24.36	4778	HALL O L HRS	1/12 & 1/2 OF 1/3 OF 1/12 INT 55 AC WTS SANDY O&G 2/3 OF	24.36
3166 3167	APPLEATCHA LAND LLC APPLEATCHA LAND LLC	COAL 32 AC LILLY FORK COAL (LESS EAGLE SEAM) 38.40 AC	24.36	4779	HALL O L HRS	OF 1/2 & 1/2 OF 1/3 OF 1/2 INT 27.25 AC SUMMERS FORK O&G 2/3	24.36
3168	APPLEATCHA LAND LLC	LEATHERWOOD MIN O&G OUT 31 AC LILLY FORK	24.36 24.36	4780	HALL O L HRS	1/16 & 1/2 OF 1/3 OF 1/16 INT 11 AC SUMMERS FORK O&G 2/3 OF	24.36
3184	AUCHMUTY MARY E AUCHMUTY MARY E	O&G 1/2 INT 343.10 AC WTS BLUE KNOB O&G & U 1/2 INT 10 AC WTS BLUE KNOB	24.36	4781	HALL O L HRS	1/8 & 1/2 OF 1/3 OF 1/8 INT 106 AC CHAPMAN TR O&G 2/3 OF	24.36
	BARNES J E BECKETT RODGER K	MIN 1/4 INT 11 AC WTS LIL LAUREL SUR 7.6 AC WTS SANDY	24.36 189.42	4782	HALL O L HRS	21/512 & 1/2 OF 1/3 OF 21/512 250 AC GRANNIES CRK O&G 2/3 OF	31.45
	BELCHER T R HRS BELT CHRISTAL	SUR 20 AC WTS BIG LAUREL SUR LOT 2 1.82 AC SPREAD	101.67 133.82	4783	HALL O L HRS	1/2 OF 1/3 OF 1/4 INT 90 AC N S ELK O&G 2/3 OF 1/4 &	24.36
3315	BLANKENSHIP ROGER BLANKENSHIP ROGER	SUR 285X66 TWO RUN (B&T) SUR 2 AC LOWER TWO RUN	46.06 37.83	4784	HALL O L HRS	OF 1/6 & 1/2 OF 1/3 OF 1/6 INT 27.5 AC WTS BIG LAUREL O&G 2/3	24.30
3358	BOURNE MARIEANNA	.93 AC BIG SANDY SUR	233.29	4785	HALL O L HRS	1/2 & 1/2 OF 1/3 OF 1/2 INT 111.6 AC N S	
3365 3366	BRAGG ANDREW CRAIG BRAGG ANDREW ETAL	.50 AC WTS LAUREL SUR BRAGG JENNIFER ETAL SUR	154.66 30.44	4786	HALL O L HRS	ELK COAL 2/3 OF 2/5 & 1/2 OF 1/3 OF 2/5 INT 649 AC	27.10
3386 3394	BRAGG JENNIFER ETAL BRALEY HAZEL B HRS	LOT NS ELK & RED HOUSE SUR SUR 8 AC WTS LAUREL	218.95 118.17	4787	HALL O L HRS	WTS BUFFALO COAL 2/3 OF 1/4 & 1/2 OF 1/3 OF 1/4 INT 95.17 AC	35.50
3406	BREEDLOVE-COOK SHELLY	MIN (C OUT) 1/4 OF 1/2 INT LOTS 21-23-25 E HARTLAND	24.36	4809	HAMRICK MASON T	N S ELK COAL 2/3 OF SUR 1.18 AC MAYSEL	24.36 52.14
3407	BREEDLOVE-COOK SHELLY	MIN (C OUT) 1/4 OF 1/2 INT 4.5 AC E HARTLAND	24.36	4810	HAMRICK MATTHEW	LIFE EST COLEMAN HAMRICK ETAL .27 AC WTS DOG RUN SUR	24.36
3432 3460	BROWN ELIHUE BULLARD EDITH HRS	SUR 38.5 AC WTS LAUREL MIN 1/24 INT 62.5 AC SANDY	177.25 24.36	4811	HAMRICK MATTHEW	EST MILDRED HAMRICK .70 AC WTS DOG RUN SUR LIFE	115.14
3462 3463	BULLARD GARY HUSTON BULLARD GARY HUSTON	SUR LOT WTS LAUREL SUR LOT .06 AC WTS LAUREL	229.36 35.21	4839 4843	HANSHAW GEARY R HANSHAW LEAMON W	SUR 4.18 AC SUMMERS FORK O&G 1/3 INT 12 AC WTS SANDY	44.34 24.36
3464 3533	BULLARD GARY HUSTON CALLISON GEORGIA Y HEIRS	SUR LOT LOWER TWO RUN MIN 1/10 OF 42/512 INT 250 AC	76.48	4844 4864	HANSHAW LEAMON W HAROLD LINZIE J	O&G 6.25 AC TWO RUN SUR 4 AC WTS LAUREL	24.36 492.61
3534	CALLISON GEORGIA Y HEIRS	GRANNIES CRK O&G 1/10 INT 31.5 AC LILLY FORK	24.36 24.36		HARRISON LYDIA HARRISON LYDIA	O&G 2/12 INT 177 AC S S ELK MIN 1/6 INT 575 AC N S ELK	24.36 39.11
3535 3536	CALLISON GEORGIA Y HEIRS CALLISON GEORGIA Y HEIRS	MIN 1/10 INT 13 AC WTS LAUREL MIN 1/10 OF 21/512 INT 250 AC	24.36	4873	HART ROSALIE JULIANA HART ROSALIE JULIANA		228.52 32.16
3537	CALLISON GEORGIA Y HEIRS	GRANNIES CRK O&G 1/10 INT 62.5 AC JOE SPRING KNOE	24.36	4876	HAYES ROBERT HAYNES PATRICIA	MIN 4/5 OF 1/6 OF 1/7 128 AC BLUE KNOB	
3538 3539	CALLISON GEORGIA Y HEIRS CALLISON GEORGIA Y HEIRS CALLISON GEORGIA Y HEIRS	O&G 1/10 INT 12.5 AC JOE SFRING KNOE O&G 1/10 INT 12.5 AC TWO RUN O&G 1/10 OF 1/5 INT 50 AC WTS LAUREL	24.36		HAYNES TIFFANY ELIZABETH HILL TODD BROOKS ETAL		421.37
3539 3540 3541	CALLISON GEORGIA Y HEIRS CALLISON GEORGIA Y HEIRS CALLISON GEORGIA Y HRS	0&G 1/10 OF 1/3 INT 50 AC W IS LAUREL 0&G 1/10 OF 2/12 INT 111 AC WTS LAUREL DONOHUE TR 1/10 OF 1/2 INT 78.75 AC		4932 4939	HILL TODD BROOKS ETAL HOLCOMB BRIAN ETUX	WTS LAUREL SUR 40.80 AC SUMMERS FORK & LAUREL	24.36 415 29
	CLAY CO SERVICES UNLIMITED IN	WTS LAUREL O&G	24.36 318.86	4945	HOLCOMB BRIAN ETUX HOLCOMB DEWEY HRS JARVIS JOHN K	SUR 40.80 AC SUMMERS FORK & LAUREL 4 SUR 1/4 INT PT LT 2 REED ADD FEE 1/2 OF 1/3 OF 1/12 INT 23 AC WTS	24.36
	CLAY CO SERVICES UNLIMITED IN CLAY CO SERVICES UNLIMITED IN CLAY CO SERVICES UNLIMITED IN	C SUR & ROW 5.89 AC WTS LAUREL	318.86 378.81 198.97		JARVIS JOHN K	SANDY MIN 1/2 OF 1/3 OF 1/2 INT 76 AC WTS	24.36
	CLAY YOUTH ATHLETIC ASSOC LLO	C SUR 3.48 AC LESS ROW WTS BUFF	99.93 79.08		JARVIS JOHN K	MIN 1/2 OF 1/3 OF 1/2 IN 1 /6 AC W IS LAUREL MIN 1/2 OF 1/3 OF 1/2 INT 3.5 AC WTS	24.36
3684 3687 3709	CLAY YOUTH ATHLETIC ASSOC LLO CLAYMORE JUNE W COG 2 LLC	SUR 1.13 AC LESS ROW WIS BUFF SUR LOT N S ELK O&G 1/5 INT 148 AC UGLY RUN	79.08 76.48 25.07			LAUREL	24.36
3711	COG 2 LLC	MIN 1/4 INT 35 AC WTS BIG LAUREL	24.36		JARVIS JOHN K JARVIS JOHN K	MIN 1/2 OF 1/3 OF 1/2 INT 10 AC WTS SANDY (C OUT) 1/2 OF 1/3 OF 1/4 INT 125 AC	24.36
3809 3814 2815	COLLINS MELLISA CONNER CHESSIE C HRS	SUR 1.88 AC & ROW WTS SANDY O&G 3/8 OF 1/2 INT 42 AC WTS BUFFALO				(C OUT) 1/2 OF 1/3 OF 1/4 INT 125 AC WTS BIG LAUREL MIN	24.36
3912	CONNER CHESSIE C HRS COTTRELL JEREMY B ETAL	O&G 3/8 OF 1/4 INT 41 AC N S ELK SUR 14.7 AC LIL LAUREL	24.36 360.14	5073	JARVIS JOHN K JARVIS JOHN K	MIN 1/2 OF 1/3 OF 1/4 INT 5 AC BLUE KNOB O&G 1/2 OF 1/3 INT 1 AC WTS LAUREL	24.36 24.36
3991	CRUICKSHANKS PHYLLIS DAVIS DAVID ETAL	SUR & ROW 18 AC WTS SANDY SUR .50 AC WTS LAUREL	97.19 54.76	5074	JARVIS JOHN K	O&G 1/2 OF 1/3 OF 6/80 INT 144 AC WTS SANDY & LAUREL	24.36
3993	DAVIS DAVID ETAL DAVIS DAVID ETAL	SUR .25 AC REED FORK FEE 1 AC WTS SANDY	27.83 25.21		JARVIS JOHN K	O&G 1/2 OF 1/3 OF 1/8 INT 13 AC WTS SANDY	24.36
3994 3995	DAVIS DAVID ETAL DAVIS DAVID ETAL	SUR 20590 SQ FT LAMBS PLACE SUR 0.517 AC WTS LAUREL	72.99 263.25		JARVIS JOHN K	O&G 1/2 OF 1/3 OF 1/4 INT 12 AC WTS SANDY	24.36
3997	DAVIS DAVID ETAL DAVIS DAVID ETAL	SUR 1 AC WTS LAUREL SUR LOT WTS LAUREL	30.44 265.87		JARVIS JOHN K	O&G 1/2 OF 1/3 OF 1/2 INT 1 AC BIG LAUREL	24.36
3998 3999	DAVIS DAVID ETAL DAVIS DAVID ETAL	SUR LOT WTS LAUREL SUR (T) LOT 3 WTS LAUREL	109.50 82.56	5078	JARVIS JOHN K	O&G 1/2 OF 1/3 OF 1/12 INT 55 AC WTS SANDY	24.36
4000 4001	DAVIS DAVID ETAL DAVIS DAVID ETAL	SUR (T) 4 AC WTS TWO RUN SUR LT 80X337 W OF CH ST CARR ADD	100.80 44.34	5079	JARVIS JOHN K	O&G 1/2 OF 1/3 OF 1/2 INT 27.25 AC SUMMERS FORK	24.36
4002 4003	DAVIS DAVID ETAL DAVIS DAVID ETAL	SUR .47 AC N S ELK FEE LOT 8 BA REED ADDN	105.14 46.06	5080	JARVIS JOHN K	O&G 1/2 OF 1/3 OF 1/16 INT 11 AC SUMMERS FORK	24.36
4004	DAVIS DAVID ETAL DAVIS DAVID ETAL	SUR LOT 92-96 INC E HARTLAND MIN 1/2 INT 7 AC BIG LAUREL	31.31 24.36	5081	JARVIS JOHN K	O&G 1/2 OF 1/3 OF 1/8 INT 106 AC CHAPMAN TR	24.36
4006	DAVIS DAVID ETAL DAVIS DAVID ETAL DAVIS DAVID ETAL	MIN 1/2 INT / AC DIO LAOREL MIN .22% INT 160 AC NEAR BEN'S RUN MIN .22% INT 160 AC NEAR BEN'S RUN	24.36	5082	JARVIS JOHN K	O&G 1/2 OF 1/3 OF 21/512 INT 250 AC GRANNIES CRK	30.73
4008	DAVIS DAVID ETAL DAVIS DAVID ETAL DAVIS DAVID ETAL	MIN .90% INT 160 AC NEAR BEN'S RUN	24.36		JARVIS JOHN K JARVIS JOHN K	O&G 1/2 OF 1/3 OF 1/4 INT 90 AC N S ELK O&G 1/2 OF 1/3 OF 1/6 INT 27.5 AC WTS	
4010	DAVIS DAVID ETAL	MIN .22% INT 160 AC NEAR BEN'S RUN MIN 5.88% INT 160 AC NEAR BEN'S RUN SUB LOT N S ELV	24.36			BIG LAUREL	24.36
4011 4107	DAVIS DAVID ETAL DOBBINS VIRGINIA	SUR LOT N S ELK SUR (2H) 2 AC TWISTABOUT	24.36 51.15		JARVIS JOHN K	COAL 1/2 OF 1/3 OF 1/2 INT 111.6 AC N S ELK	24.36
4159 4160	DUNN S JILL ZEGEER DUNN S JILL ZEGEER	SUR 1/3 OF 1/2 INT LT 57 REED ADDN SUR 1/3 OF 1/2 OF 1/4 INT LOT 1 REED	24.36		JARVIS JOHN K	COAL 1/2 OF 1/3 OF 2/5 INT 649 AC WTS BUFFALO	24.36
	DUNN S JILL ZEGEER	ADDN 1/3 OF 1/2 OF 1/4 INT LOT REED ADDN SUR			JARVIS JOHN K	COAL 1/2 OF 1/3 OF 1/4 INT 95.17 AC N S ELK	24.36
4254	ERSKINE JOSIE ERSKINE JOSIE	1/2 INT SUR LOT N S ELK FEE 1/2 OF 1/2 INT LOT S S ELK	24.36 24.36		JEFFERS DORIS K ETAL	OUT) 1/8 OF 1/4 INT 32 AC REDHOUSE MIN (1/2 O&G	24.36
4255	ERSKINE JOSIE L	FEE 1/2 OF 1/12 INT 23 AC GRANNIES CREEK	24.36	5105	JEFFERS DORIS K ETAL	1/8 OF 1/2 OF 1/4 INT 40 AC LIL LAUREL MIN	24.36
4256 4257	ERSKINE JOSIE L ERSKINE JOSIE L	1/2 INTEREST SUR 24.5 AC N S ELK FEE 1/2 OF 2/3 INT 1 AC ROCK QUARRY	70.40	5106	JEFFERS DORIS K ETAL	(1/4 O&G OUT) 1/8 OF 1/4 INT 25 AC HAYES TWO RUN MIN	24.36
4258 4259	ERSKINE JOSIE L ERSKINE JOSIE L	O&G 1/2 OF 1/48 INT 82 AC WTS LAUREL O&G 1/2 OF 8/360 INT 82 AC WTS LAUREL	24.36	5107	JEFFERS DORIS K ETAL	1/8 OF 1/2 OF 1/4 INT 36 AC HAYES TWO RUN O&G	24.36
4260	ERSKINE JOSIE L	MIN (C OUT) 1/2 OF 2/3 INT 332 AC CAMP CREEK	40.13	5143 5153	KARDOS THOMAS F KEEN BILLY J SR ETAL	O&G 1/3 OF 1/10 INT 50 AC BIG LAUREL SUR LOT ELK RIVER	24.36 50.42
4261	ERSKINE JOSIE L	MIN (C OUT) 1/2 OF 2/3 INT 219 AC CAMP CREEK	33.33	5225	KING JIMMY	SUR 1/8 & 1/7 OF 1/8 INT 63 AC LOWER TWO RUN	22.24
				(5)		Continued on nex	rt nage

				GAL			
	NQUENT REAL ESTATE LIST Y DISTRICT continued from previous p	age		4262 4263	ERSKINE JOSIE L ERSKINE JOSIE L	MIN 1/2 OF 2/3 INT 75 AC N S ELK MIN (C OUT) 1/2 OF 2/3 INT 84 AC N S	25.64
	APPLEATCHA LAND LLC	FEE LESS O&G T-13 381.90 AC	1085.24	4264	ERSKINE JOSIE L	ELK MIN (C OUT) 1/2 OF 2/3 INT 12 AC TWO RUN	25.07 24.36
3127 3128	APPLEATCHA LAND LLC APPLEATCHA LAND LLC	SUR 2.95 AC LEATHERWOOD SUR 1/5 OF 1/2 INT 5 AC WTS BUFFALO	112.96 58.23	4265	ERSKINE JOSIE L	MIN 1/2 OF 2/12 INT 22.5 AC LAUREL & OTTER	24.36
3129	APPLEATCHA LAND LLC	COAL (LESS EAGLE SEAM) 61 AC WTS BUFFALO	24.36	4266	ERSKINE JOSIE L	MIN 1/2 OF 2/12 INT 229 AC LAUREL & OTTER	24.36
3130 3131	APPLEATCHA LAND LLC APPLEATCHA LAND LLC	COAL 60 AC WTS BUFFALO COAL (LESS EAGLE SEAM) 2013.355 AC	24.36	4267	ERSKINE JOSIE L	MIN 1/2 OF 2/12 INT 70 AC LAUREL & OTTER	24.36
3132	APPLEATCHA LAND LLC	LEATHERWOOD 1/2 INT (LESS EAGLE SEAM) 40 AC WTS	24.36	4268	ERSKINE JOSIE L	MIN 1/2 OF 2/12 INT 161 AC LAUREL & OTTER	24.36
3133		BUFFALO COAL COAL (LESS EAGLE SEAM) 80 AC	24.79	4269 4270	ERSKINE JOSIE L ERSKINE JOSIE L	MIN(C OUT) 1/2 OF 4/9 INT 100 AC N S ELK MIN (C OUT) 1/2 OF 4/9 INT 250 AC N S ELK	24.36
		LEATHERWOOD	24.36	4270	ERSKINE JOSIE L ERSKINE JOSIE L	MIN 1/2 OF 2/9 INT 203 AC HORSE FK	
3134		COAL (LESS EAGLE SEAM) 8 AC LEATHERWOOD	24.36	4272	ERSKINE JOSIE L	SANDY MIN 1/2 OF 2/9 INT 65 AC HORSE FK	24.36
3135		COAL (LESS EAGLE SEAM) 5 AC LILLY FORK	24.36	4273	ERSKINE JOSIE L	SANDY O&G 1/2 OF 1/12 INT 23 AC GRANNIES CRK	24.36 24.36
3136	APPLEATCHA LAND LLC	COAL (LESS EAGLE SEAM) 145.87 AC LILLY FORK	24.36	4274	ERSKINE JOSIE L	O&G 1/2 OF 1/16 INT 111 AC SUMMERS FK LAUREL	24.36
3137		COAL (LESS EAGLE SEAM) 50 AC HAMRICK RUN	24.36	4275 4296	ERSKINE JOSIE L FACEMIRE JAMES	O&G 1/2 OF 1/16 INT 72 AC WTS LAUREL SUR .25 AC LIL LAUREL	37.39
3138	APPLEATCHA LAND LLC	1/2 INT LESS EAGLE SEAM 40 AC WTS BUFFALO COAL	60.69	4297 4298	FACEMIRE JAMES FACEMIRE JAMES	SUR 6 AC ISLAND SUR 4.5 AC ISLAND	29.57 26.95
3139	APPLEATCHA LAND LLC	COAL (LESS EAGLE SEAM) 25 AC ELK & BUFFALO	24.36	4299 4300	FACEMIRE JAMES A FACEMIRE JAMES A & SHELIA	SUR 1 AC WTS UGLY RUN O&G 1/16 INT 38 AC LITTLE LAUREL	33.03 24.36
3140	APPLEATCHA LAND LLC	1/4 INT (LESS EAGLE SEAM) 133 AC WTS LAUREL COAL	S 24.36	4301 4302	FACEMIRE JAMES A & SHIELA FACEMIRE SHIELA K	O&G 1/16 INT 42 AC LITTLE LAUREL SUR 16 AC N S ELK	24.36 85.15
3141 3142	APPLEATCHA LAND LLC APPLEATCHA LAND LLC	COAL 51 AC BIG LAUREL 1/3 INT (LESS EAGLE SEAM) 67 AC ELK	24.36	4419	FRAME BILLY GENE	MIN (1/2 O&G OUT) 1/2 INT 32 AC REDHOUSE	24.36
3143	APPLEATCHA LAND LLC	& BUFFALO COAL T-1 (LESS EAGLE SEAM) (LESS 2650.700	24.36	4420	FRAME BILLY GENE	MIN (1/4 O&G OUT) 1/2 INT 25 AC HAYES TWO RUN	24.36
3144	APPLEATCHA LAND LLC		3814.04	4421 4423	FRAME BILLY GENE FRAME F J HRS	O&G 1/2 OF 1/2 INT 36 AC HAYES TWO RUN 7/8 OF 1/4 & 1/2 OF 1/4 INT 32 AC REDHSE	24.36
3145		AC LEATHERWOOD COAL (LESS EAGLE SEAM 7 AC WTS	78.49	4424	FRAME F J HRS	MIN (1/2 O&G OUT) 7/8 OF 1/2 OF 1/4 INT 40 AC LIL LAUREL MIN	24.36
3146		BIG LAUREL COAL (LESS EAGLE SEAM) 100 AC S S ELK	24.36	4425	FRAME F J HRS	O&G OUT) 7/8 OF 1/4 & 1/2 OF 25 AC HAYES TWO RUN MIN (1/4	24.36
3147		COAL (LESS EAGLE SEAM) 355 AC S S ELK COAL 131 S S ELK		4426	FRAME F J HRS	7/8 OF 1/2 OF 1/4 INT 36 AC HAYES TWO RUN O&G	24.36
3149	APPLEATCHA LAND LLC	COAL (LESS EAGLE SEAM) 700 AC S S ELK		4428	FRAME JASON	SUR 1/3 INT 45 AC LITTLE LAUREL	137.57
3150	APPLEATCHA LAND LLC	COAL (LESS EAGLE SEAM) 5 AC WTS BUFFALO COAL (LESS EAGLE SEAM) 1 547 AC	24.36	4517	FRAME JASON GARY APRIL ELLEN CRAHAM LEARL HDS		594.26
3151		COAL (LESS EAGLE SEAM) 1.547 AC WTS BUFFALO	24.36	4617	GRAHAM J EARL HRS GRAY BRIAN		192.01
3152	APPLEATCHA LAND LLC		141.93	4713 4714	GRUBB VAUGHN GAROLD JR GRUBB VAUGHN GAROLD JR	SUR 1/4 INT 91.5 AC WTS LAUREL SUR 100 SQ RDS WTS LAUREL	62.40 21.92
	APPLEATCHA LAND LLC	3/100 INT (LESS EAGLE SEAM) 66 AC WTS BUFFALO COAL	24.36		HALL O L HRS	1/12 & 1/2 OF 1/3 OF 1/12 INT 23 AC WTS SANDY FEE 2/3 OF	28.98
3155	APPLEATCHA LAND LLC	COAL 28578.58 AC LESS ROW WTS BUFF 3 COAL 100 AC MOUTH OF BUFFALO	31.45		HALL O L HRS	1/2 & 1/2 OF 1/3 OF 1/2 INT 76 AC WTS LAUREL MIN 2/3 OF	25.35
3156	APPLEATCHA LAND LLC	COAL (LESS EAGLE SEAM) 68 AC LILLY FORK	24.36	4769	HALL O L HRS	1/2 & 1/2 OF 1/3 OF 1/2 INT 3.5 AC WTS LAUREL MIN 2/3 OF	24.36
3157 3158		COAL 286.33 AC LILLY FORK COAL (LESS EAGLE SEAM) 48 AC LILLY	323.34	4770	HALL O L HRS	1/2 & 1/2 OF 1/3 OF 1/2 INT 10 AC WTS SANDY MIN 2/3 OF	24.36
3159		FORK COAL (LESS EAGLE SEAM) 390 AC LILLY	27.53	4771	HALL O L HRS	(C OUT) 2/3 OF 1/4 & 1/2 OF 125 AC WTS BIG LAUREL MIN	24.79
3160		FORK COAL (LESS EAGLE SEAM) 50 AC WTS	229.08	4772	HALL O L HRS	& 1/2 OF 1/3 OF 1/4 INT 5 AC BLUE KNOB MIN 2/3 OF 1/4	
3161	APPLEATCHA LAND LLC	BUFFALO COAL (LESS EAGLE SEAM) 20 AC	24.36	4773 4774	HALL O L HRS HALL O L HRS	0&G 2/3 & 1/2 OF 1/3 INT 1 AC WTS LAUREL 2/3 OF 6/80 & 1/2 OF 144 AC WTS SANDY	
3162		BUFFALO CREEK COAL (LESS EAGLE SEAM) 58 AC LILLY	24.36		HALL O L HRS	& LAUREL O&G & 1/2 OF 1/3 OF 1/8 INT 13 AC WTS SANDY	43.18
3163	APPLEATCHA LAND LLC	FORK (O&G OUT) LESS EAGLE SEAM 4922.645	24.36		HALL O L HRS	0&G 2/3 OF 1/8 OF 1/4 INT 12 AC WTS SANDY & 1/2 OF 1/3 OF 1/4 INT 12 AC WTS SANDY	24.36
	APPLEATCHA LAND LLC	AC LEATHERWOOD MIN 3	3651.29			& 1/2 OF 1/3 OF 1/4 INT 12 AC W13 SANDT O&G 2/3 OF 1/4 & 1/2 OF 1/3 OF 1/2 INT 1 AC BIG LAUREL	24.36
3164		(O&G OUT) LESS EAGLE SEAM 148.3 AC LEATHERWOOD MIN	24.36		HALL O L HRS	O&G 2/3 OF 1/2	24.36
3165	APPLEATCHA LAND LLC	(LESS O&G) LESS EAGLE SEAM 15 AC LEATHERWOOD MIN	24.36		HALL O L HRS	1/12 & 1/2 OF 1/3 OF 1/12 INT 55 AC WTS SANDY O&G 2/3 OF	24.36
3166 3167	APPLEATCHA LAND LLC APPLEATCHA LAND LLC	COAL 32 AC LILLY FORK COAL (LESS EAGLE SEAM) 38.40 AC	24.36	4779	HALL O L HRS	OF 1/2 & 1/2 OF 1/3 OF 1/2 INT 27.25 AC SUMMERS FORK O&G 2/3	24.36
3168	APPLEATCHA LAND LLC	LEATHERWOOD MIN O&G OUT 31 AC LILLY FORK	24.36 24.36	4780	HALL O L HRS	1/16 & 1/2 OF 1/3 OF 1/16 INT 11 AC SUMMERS FORK O&G 2/3 OF	24.36
3184 3185	AUCHMUTY MARY E AUCHMUTY MARY E	O&G 1/2 INT 343.10 AC WTS BLUE KNOB O&G & U 1/2 INT 10 AC WTS BLUE KNOB		4781	HALL O L HRS	1/8 & 1/2 OF 1/3 OF 1/8 INT 106 AC CHAPMAN TR O&G 2/3 OF	24.36
3224 3253	BARNES J E BECKETT RODGER K	MIN 1/4 INT 11 AC WTS LIL LAUREL SUR 7.6 AC WTS SANDY	24.36 189.42	4782	HALL O L HRS	21/512 & 1/2 OF 1/3 OF 21/512 250 AC GRANNIES CRK O&G 2/3 OF	31.45
3265 3270	BELCHER T R HRS BELT CHRISTAL	SUR 20 AC WTS BIG LAUREL SUR LOT 2 1.82 AC SPREAD	101.67 133.82	4783	HALL O L HRS	1/2 OF 1/3 OF 1/4 INT 90 AC N S ELK O&G 2/3 OF 1/4 &	24.36
3315 3316	BLANKENSHIP ROGER BLANKENSHIP ROGER	SUR 285X66 TWO RUN (B&T) SUR 2 AC LOWER TWO RUN	46.06 37.83	4784	HALL O L HRS	OF 1/6 & 1/2 OF 1/3 OF 1/6 INT 27.5 AC WTS BIG LAUREL 0&G 2/3	24.36
3358 3365	BOURNE MARIEANNA BRAGG ANDREW CRAIG	.93 AC BIG SANDY SUR .50 AC WTS LAUREL SUR	233.29 154.66	4785	HALL O L HRS	1/2 & 1/2 OF 1/3 OF 1/2 INT 111.6 AC N S ELK COAL 2/3 OF	27.10
3366 3386	BRAGG ANDREW ETAL BRAGG JENNIFER ETAL	BRAGG JENNIFER ETAL SUR	30.44 218.95	4786	HALL O L HRS	2/5 & 1/2 OF 1/3 OF 2/5 INT 649 AC WTS BUFFALO COAL 2/3 OF	35.50
3394 3406	BRALEY HAZEL B HRS BREEDLOVE-COOK SHELLY	SUR 8 AC WTS LAUREL MIN (C OUT) 1/4 OF 1/2 INT LOTS	118.17	4787	HALL O L HRS	1/4 & 1/2 OF 1/3 OF 1/4 INT 95.17 AC N S ELK COAL 2/3 OF	24.36
3400		21-23-25 E HARTLAND MIN (C OUT) 1/4 OF 1/2 INT 4.5 AC E	24.36	4809 4810	HAMRICK MASON T HAMRICK MATTHEW	SUR 1.18 AC MAYSEL LIFE EST COLEMAN HAMRICK ETAL	52.14
3432		HARTLAND SUR 38.5 AC WTS LAUREL	24.36 177.25	4810		.27 AC WTS DOG RUN SUR EST MILDRED HAMRICK .70 AC WTS	24.36
3460	BULLARD EDITH HRS	MIN 1/24 INT 62.5 AC SANDY	24.36		HAMRICK MATTHEW	DOG RUN SUR LIFE	115.14
3462 3463	BULLARD GARY HUSTON	SUR LOT .06 AC WTS LAUREL	229.36 35.21	4839 4843	HANSHAW GEARY R HANSHAW LEAMON W	SUR 4.18 AC SUMMERS FORK O&G 1/3 INT 12 AC WTS SANDY	44.34 24.36
3464 3533	BULLARD GARY HUSTON CALLISON GEORGIA Y HEIRS	SUR LOT LOWER TWO RUN MIN 1/10 OF 42/512 INT 250 AC	76.48	4844 4864	HANSHAW LEAMON W HAROLD LINZIE J		24.36 492.61
3534		GRANNIES CRK O&G 1/10 INT 31.5 AC LILLY FORK	24.36 24.36	4869 4870	HARRISON LYDIA HARRISON LYDIA	O&G 2/12 INT 177 AC S S ELK MIN 1/6 INT 575 AC N S ELK	24.36 39.11
3535 3536	CALLISON GEORGIA Y HEIRS CALLISON GEORGIA Y HEIRS	MIN 1/10 INT 13 AC WTS LAUREL MIN 1/10 OF 21/512 INT 250 AC	24.36	4873 4874	HART ROSALIE JULIANA HART ROSALIE JULIANA	SUR 6 AC LOWER TWO RUN	228.52 32.16
3537	CALLISON GEORGIA Y HEIRS	GRANNIES CRK O&G 1/10 INT 62.5 AC JOE SPRING KNOE		4876 4879	HAYES ROBERT HAYNES PATRICIA		298.01
3538 3539	CALLISON GEORGIA Y HEIRS CALLISON GEORGIA Y HEIRS	O&G 1/10 INT 12.5 AC TWO RUN O&G 1/10 OF 1/5 INT 50 AC WTS LAUREL		4882 4932	HAYNES TIFFANY ELIZABETH HILL TODD BROOKS ETAL	O&G 1/5 OF 3/48 INT(HARDMAN) 82 AC	421.37
3540 3541	CALLISON GEORGIA Y HEIRS CALLISON GEORGIA Y HRS	O&G 1/10 OF 2/12 INT 111 AC WTS LAUREL DONOHUE TR 1/10 OF 1/2 INT 78.75 AC		4939	HOLCOMB BRIAN ETUX	WTS LAUREL SUR 40.80 AC SUMMERS FORK & LAUREL	24.36 415.29
3679	CLAY CO SERVICES UNLIMITED INC	WTS LAUREL O&G	24.36 318.86	4945 5067	HOLCOMB DEWEY HRS JARVIS JOHN K	SUR 1/4 INT PT LT 2 REED ADD FEE 1/2 OF 1/3 OF 1/12 INT 23 AC WTS	24.36
	CLAY CO SERVICES UNLIMITED INC CLAY CO SERVICES UNLIMITED INC CLAY CO SERVICES UNLIMITED INC	SUR & ROW 5.89 AC WTS LAUREL	378.81 198.97	5068	JARVIS JOHN K	SANDY MIN 1/2 OF 1/3 OF 1/2 INT 76 AC WTS	24.36
3683 3684	CLAY YOUTH ATHLETIC ASSOC LLC CLAY YOUTH ATHLETIC ASSOC LLC	SUR 3.48 AC LESS ROW WTS BUFF	99.93 79.08	5069	JARVIS JOHN K	LAUREL MIN 1/2 OF 1/3 OF 1/2 INT 3.5 AC WTS	24.36
3687 3709	CLAYMORE JUNE W COG 2 LLC	SUR LOT N S ELK O&G 1/5 INT 148 AC UGLY RUN	76.48 25.07	5070	JARVIS JOHN K	LAUREL MIN 1/2 OF 1/3 OF 1/2 INT 10 AC WTS	24.36
3711 3809	COG 2 LLC COLLINS MELLISA	MIN 1/4 INT 35 AC WTS BIG LAUREL SUR 1.88 AC & ROW WTS SANDY	24.36 504.78	5070	JARVIS JOHN K	SANDY (C OUT) 1/2 OF 1/3 OF 1/4 INT 125 AC	24.36
3814 3815	CONNER CHESSIE C HRS CONNER CHESSIE C HRS	O&G 3/8 OF 1/2 INT 42 AC WTS BUFFALO O&G 3/8 OF 1/4 INT 41 AC N S ELK		5071	JARVIS JOHN K	WTS BIG LAUREL MIN MIN 1/2 OF 1/3 OF 1/4 INT 5 AC BLUE KNOB	24.36 24.36
	CONNER CHESSIE C HKS COTTRELL JEREMY B ETAL CRUICKSHANKS PHYLLIS	SUR 14.7 AC LIL LAUREL SUR & ROW 18 AC WTS SANDY	24.30 360.14 97.19	5072 5073 5074	JARVIS JOHN K JARVIS JOHN K JARVIS JOHN K	0&G 1/2 OF 1/3 OF 1/4 INT 5 AC BLUE KNOB 0&G 1/2 OF 1/3 INT 1 AC WTS LAUREL 0&G 1/2 OF 1/3 OF 6/80 INT 144 AC WTS	24.36 24.36
3940 3991 3992	DAVIS DAVID ETAL	SUR .50 AC WTS LAUREL	97.19 54.76 27.83			SANDY & LAUREL	24.36
3993	DAVIS DAVID ETAL DAVIS DAVID ETAL DAVIS DAVID ETAL	SUR .25 AC REED FORK FEE 1 AC WTS SANDY SUP 20590 SO FT LAMBS PLACE	25.21	5075	JARVIS JOHN K	O&G 1/2 OF 1/3 OF 1/8 INT 13 AC WTS SANDY O&G 1/2 OF 1/3 OF 1/4 INT 12 AC WTS	24.36
3994 3995 3006	DAVIS DAVID ETAL DAVIS DAVID ETAL DAVIS DAVID ETAL	SUR 20590 SQ FT LAMBS PLACE SUR 0.517 AC WTS LAUREL	72.99 263.25 20.44		JARVIS JOHN K	O&G 1/2 OF 1/3 OF 1/4 INT 12 AC WTS SANDY O&C 1/2 OF 1/2 OF 1/2 INT 1 AC PIC	24.36
3996 3997 2008	DAVIS DAVID ETAL DAVIS DAVID ETAL		30.44 265.87		JARVIS JOHN K	O&G 1/2 OF 1/3 OF 1/2 INT 1 AC BIG LAUREL	24.36
3998 3999	DAVIS DAVID ETAL DAVIS DAVID ETAL	SUR LOT WTS LAUREL SUR (T) LOT 3 WTS LAUREL	109.50 82.56		JARVIS JOHN K	O&G 1/2 OF 1/3 OF 1/12 INT 55 AC WTS SANDY	24.36
4000 4001	DAVIS DAVID ETAL DAVIS DAVID ETAL	SUR (T) 4 AC WTS TWO RUN SUR LT 80X337 W OF CH ST CARR ADD	100.80 44.34	5079	JARVIS JOHN K	O&G 1/2 OF 1/3 OF 1/2 INT 27.25 AC SUMMERS FORK	24.36
4002 4003	DAVIS DAVID ETAL DAVIS DAVID ETAL	SUR .47 AC N S ELK FEE LOT 8 BA REED ADDN	105.14 46.06		JARVIS JOHN K	O&G 1/2 OF 1/3 OF 1/16 INT 11 AC SUMMERS FORK	24.36
4004 4005	DAVIS DAVID ETAL DAVIS DAVID ETAL	SUR LOT 92-96 INC E HARTLAND MIN 1/2 INT 7 AC BIG LAUREL	31.31 24.36	5081	JARVIS JOHN K	O&G 1/2 OF 1/3 OF 1/8 INT 106 AC CHAPMAN TR	24.36
4006 4007	DAVIS DAVID ETAL DAVIS DAVID ETAL	MIN .22% INT 160 AC NEAR BEN'S RUN MIN .22% INT 160 AC NEAR BEN'S RUN	24.36 24.36	5082	JARVIS JOHN K	O&G 1/2 OF 1/3 OF 21/512 INT 250 AC GRANNIES CRK	30.73
4008 4009	DAVIS DAVID ETAL	MIN .22% INT 160 AC NEAR BEN'S RUN MIN .22% INT 160 AC NEAR BEN'S RUN		5083 5084	JARVIS JOHN K JARVIS JOHN K	O&G 1/2 OF 1/3 OF 1/4 INT 90 AC N S ELK O&G 1/2 OF 1/3 OF 1/6 INT 27.5 AC WTS	
4010 4011	DAVIS DAVID ETAL DAVIS DAVID ETAL DAVIS DAVID ETAL	MIN 5.88% INT 160 AC NEAR BEN'S RUN SUR LOT N S ELK		5084	JARVIS JOHN K	BIG LAUREL COAL 1/2 OF 1/3 OF 1/2 INT 111.6 AC	24.36
4011 4107 4159	DOBBINS VIRGINIA DUNN S JILL ZEGEER	SUR LOT N S ELK SUR (2H) 2 AC TWISTABOUT SUR 1/3 OF 1/2 INT LT 57 REED ADDN	24.36 51.15 24.36	5085	JARVIS JOHN K	N S ELK COAL 1/2 OF 1/3 OF 2/5 INT 649 AC WTS	24.36
4159 4160	DUNN S JILL ZEGEER DUNN S JILL ZEGEER	SUR 1/3 OF 1/2 INT LT 57 REED ADDN SUR 1/3 OF 1/2 OF 1/4 INT LOT 1 REED ADDN				BUFFALO	24.36
4168	DUNN S JILL ZEGEER	1/3 OF 1/2 OF 1/4 INT LOT REED ADDN SUF		5087	JARVIS JOHN K	COAL 1/2 OF 1/3 OF 1/4 INT 95.17 AC N S ELK	24.36
		1/2 INT SUR LOT N S ELK FEE 1/2 OF 1/2 INT LOT S S ELK	24.36 24.36		JEFFERS DORIS K ETAL		24.36
4255	ERSKINE JOSIE L	FEE 1/2 OF 1/12 INT 23 AC GRANNIES CREEK	24.36	5105	JEFFERS DORIS K ETAL	1/8 OF 1/2 OF 1/4 INT 40 AC LIL LAUREL MIN	24.36
4256 4257	ERSKINE JOSIE L ERSKINE JOSIE L	1/2 INTEREST SUR 24.5 AC N S ELK FEE 1/2 OF 2/3 INT 1 AC ROCK QUARRY		5106	JEFFERS DORIS K ETAL	(1/4 O&G OUT) 1/8 OF 1/4 INT 25 AC HAYES TWO RUN MIN	24.36
4258 4259	ERSKINE JOSIE L ERSKINE JOSIE L	O&G 1/2 OF 1/48 INT 82 AC WTS LAUREL O&G 1/2 OF 8/360 INT 82 AC WTS LAUREL		5107	JEFFERS DORIS K ETAL	1/8 OF 1/2 OF 1/4 INT 36 AC HAYES TWO RUN O&G	24.36
4260	ERSKINE JOSIE L	MIN (C OUT) 1/2 OF 2/3 INT 332 AC CAMP CREEK	40.13	5143 5153	KARDOS THOMAS F KEEN BILLY J SR ETAL	O&G 1/3 OF 1/10 INT 50 AC BIG LAUREL SUR LOT ELK RIVER	24.36 50.42
4261	ERSKINE JOSIE L	MIN (C OUT) 1/2 OF 2/3 INT 219 AC CAMP CREEK	33.33	5225	KING JIMMY	SUR 1/8 & 1/7 OF 1/8 INT 63 AC LOWER TWO RUN	22.24
1				(5)		Continued on nex	

DELIY	NQUENT REAL ESTATE LIST			6717	SCREAMING EAGLE COAL LLC	T-1 (EAGLE SEAM) 2650.700 AC	
	Y DISTRICT continued from previous j KOCH DAYMON ETUX		131.64	6718	SCREAMING EAGLE COAL LLC	LEATHERWOOD COAL COAL T-1 LITTLE EAGLE SEAM 4.59 AC	24.36
5342	LEGG DENNIS	SUR .74 AC WTS BUFFALO	29.57			LEATHERWOOD	24.36
5354 5356	LEGG TAD LEGG VIOLA	SUR 26.80 AC WTS SANDY MIN 1/9 INT 102 AC WTS SANDY	167.70 24.36	6719	SCREAMING EAGLE COAL LLC	COAL T-5 (EAGLE SEAM) 36.400 AC LEATHERWOOD	24.36
5401	LOCKE ALFRED L	MIN 1/24 INT 62.5 AC WTS SANDY &		6720	SCREAMING EAGLE COAL LLC	COAL (EAGLE SEAM) 7 AC WTS BIG	
5471	MCCLUNG VIRGIL R	LAUREL FEE 8.83 AC WTS BUFFALO	24.36 132.36	6721	SCREAMING EAGLE COAL LLC	COAL (EAGLE SEAM) 100 AC S S ELK	24.36 24.36
5472 5475	MCCOMMAS DANNY MCCUMBERS BECKIE ELLEN	SUR 1.54 AC WTS LAUREL LIFE EST RICKEY MCCUMBERS .75 AC	106.88	6722 6723	SCREAMING EAGLE COAL LLC SCREAMING EAGLE COAL LLC		24.36 45.78
5563	MICHAU MARGARET W	WTS LAUREL SUR MIN 1/3 OF 1/2 INT 22 AC WTS BLUE KNOB	86.46 24.36	6724 6725	SCREAMING EAGLE COAL LLC SCREAMING EAGLE COAL LLC	COAL (EAGLE SEAM) 5 AC WTS BUFFALO COAL (EAGLE SEAM) 1.547 AC WTS BUFFALO	
5564	MICHAU MARGARET W	MIN 1/3 OF 3/56 INT 128 AC WTS BLUE		6726	SCREAMING EAGLE COAL LLC	3/100 INT (EAGLE SEAM) 66 AC WTS	
5565	MICHAU MARGARET W	KNOB MIN 1/3 OF 3/16 INT 67.155 AC WTS LAUREL	24.36 24.36	6727	SCREAMING EAGLE COAL LLC	BUFFALO COAL O&G 97/100 INT (EAGLE SEAM) 66 AC	24.36
5710 5711	MILLS THOMAS W ETAL MILLS THOMAS W ETAL	SUR 2.96 AC WTS SANDY SUR 40 AC WTS SANDY	26.08 102.98	6728	SCREAMING EAGLE COAL LLC	WTS BUFFALO MIN LESS 1 COAL (EAGLE SEAM) 68 AC LILLY FORK	130.06 24.36
5712	MILLS THOMAS W ETAL	SUR 46.69 AC WTS SANDY	120.35	6729	SCREAMING EAGLE COAL LLC	COAL (EAGLE SEAM) 48 AC LILLY FORK	24.36
5717 5718	MOHLER WILLIAM E II ETAL MOHLER WILLIAM E II ETAL	MIN 50 AC UPPER TWO RUN MIN 58 AC LOWER TWO RUN	29.57 32.74	6731	SCREAMING EAGLE COAL LLC SCREAMING EAGLE COAL LLC	COAL (EAGLE SEAM) 390 AC LILLY FORK 3 COAL (EAGLE SEAM) 50 AC WTS BUFFALO	
5719 5720	MOHLER WILLIAM E II ETAL MOHLER WILLIAM E II ETAL	MIN 100 AC N S ELK MIN 62.66 AC N S ELK	42.59 34.19	6732 6733	SCREAMING EAGLE COAL LLC SCREAMING EAGLE COAL LLC	COAL (EAGLE SEAM) 20 AC BUFFALO CREEK COAL (EAGLE SEAM) 58 AC LILLY FORK	
5721 5722	MOHLER WILLIAM E II ETAL MOHLER WILLIAM E II ETAL	MIN 1/2 INT 570 AC N S ELK MIN 1/2 INT 675 AC N S ELK	84.43 96.32	6734	SCREAMING EAGLE COAL LLC	(O&G OUT) EAGLE SÉAM 4922.645 AC LEATHERWOOD MIN 10	015.32
5723	MOHLER WILLIAM E II ETAL	MIN 1/2 INT 200 AC HORSE FK SANDY	39.11	6735	SCREAMING EAGLE COAL LLC	(O&G OUT) EAGLE SEAM 148.3 AC	
5724 5725	MOHLER WILLIAM E II ETAL MOHLER WILLIAM E II ETAL	MIN 25 AC N S ELK & SPREAD MIN 1/2 INT 50 AC BIG LAUREL	25.64 25.64	6736	SCREAMING EAGLE COAL LLC	LEATHERWOOD MIN (LESS O&G) EAGLE SEAM 15 AC	24.36
5726 5732	MOHLER WILLIAM E II ETAL MOORE BRENDA ETAL	MIN 1/2 INT 50 AC UPPER TWO RUN SUR .05 AC WTS LAUREL	25.07 22.18	6737	SCREAMING EAGLE COAL LLC	LEATHERWOOD MIN COAL (EAGLE SEAM) 38.40 AC	24.36
5733	MOORE BRENDA ETAL	SUR LOT REED FORK	137.28			LEATHERWOOD	24.36
5737	MOORE GREGORY	MIN (C OUT) 1/4 OF 1/2 INT LOTS 21-23-25 E HARTLAND	24.36	6765 6766	SHAMBLIN ROCKY ETUX SHAMBLIN WILLIAM L		201.15 35.72
5738	MOORE GREGORY	MIN (C OUT) 1/4 OF 1/2 INT 4.5 AC E HARTLAND	24.36	6903	SMITH JONATHAN	LIFE EST PAMMY & JOHN SMITH PT LTS 25X150 WTS LAUREL SUR	33.03
5750	MOORE MICHAEL WAYNE ETUX	SUR (M) 2.30 AC WTS LEATHERWOOD	134.69	6904	SMITH JONATHAN	LIFE EST PAMMY & JOHN SMITH 1 LOT	
5752	MOORE ROBERT	MIN (C OUT) 1/4 OF 1/2 INT LOTS 21-23-25 E HARTLAND	24.36	6905	SMITH JONATHAN	WTS LAUREL SUR LIFE EST PAMMY & JOHN SMITH 5 AC	39.98
5753	MOORE ROBERT	MIN (C OUT) 1/4 OF 1/2 INT 4.5 AC E HARTLAND	24.36	6967	STAPLES ROBERT W ETAL	BIG LAUREL SUR MIN 1/3 OF 1/8 INTEREST 4.50 AC N S ELK	79.94 24 36
5757	MOORE TONY	MIN (C OUT) 1/4 OF 1/2 INT LOTS		7010	STOVER BOBBY M ETAL	SUR .90 AC S S ELK 2	264.99
5758	MOORE TONY	21-23-25 E HARTLAND MIN (C OUT) 1/2 INT 4.5 AC E HARTLAND	24.36 24.36	7016	STOVER BOBBY M ETAL STOVER JERRY	SUR 11 AC S S ELK	94.72 62.58
5779 5855	MORRIS JAMES RANDALL II MULLINS TRESSIE	FEE LOT 12 (.365) N S ELK SUR 1/2 INT .72 AC WTS LAUREL	446.64 45.19		STUMP DUSTIN K STUTLER DALLAS BILL		446.14 62.58
5856	MULLINS TRESSIE	WTS LAUREL SUR 1/2 INT 4.2 AC LESS 2 LOTS & 2 ROW	27.38	7029	STUTLER DALLAS BILL STUTLER DON ETAL	SUR 40.37 AC TWO RUN 3	316.25 90.39
	MULLINS TRESSIE	MIN 1/2 INT 39.5 AC WTS LAUREL	24.50	7032	STUTLER DON ETAL	SUR 69 AC HAYES TWO RUN 2	233.29
5859 5907	MULLINS VIRGIL JR ETAL MURDOCK MARY SUE	SUR LOT MAYSEL	221.57 24.36	7137	SUMMERS NEELY TAYLOR CARL		24.36 40.85
5908 6006	MURDOCK MARY SUE NUTTER JEFFERY FANE ETUX	SUR (T) 1 AC MAYSEL	166.39 277.59	7167	TAYLOR PAMELA JANE ETVIR TAYLOR TIMOTHY B	SUR .433 AC N S ELK 3	326.69 34.78
6011	O'DELL DOUGLAS ETUX	SUR 3 AC WTS LAUREL	24.25	7221	THORTON JOHN C	SUR LOT LAUREL	93.41
6012 6013	O'DELL DOUGLAS ETUX O'DELL DOUGLAS ETUX	SUR 4.58 AC WTS SANDY SUR 5.48 AC GRANNIES CREEK	25.11 36.09	7299	TRIPLETT LEE HRS TRUMAN JASON L ETUX	SUR (T) 2.23 AC LOWER TWO RUN	31.72 98.19
6014 6015	O'DELL DOUGLAS ETUX O'DELL DOUGLAS ETUX	(T) SUR 44 AC GRANNIES CREEK SUR 5.1 AC WTS LAUREL	99.79 32.16		VAUGHN ROBERT KEITH ETAL	LIFE EST MARTHA DAVIS & 2.19 AC	37.68
6013	OHIO VALLEY UNIVERSITY INC	(LESS C B METHANE) 76.75 AC WTS			WALLS ANNA MAY	SUR 13 AC NS ELK	99.93
6020	OHIO VALLEY UNIVERSITY INC	OTTER COAL (LESS CB METHANE) 80 AC WTS RUSH	24.36	7515	WALLS ANNA MAY WELCH TRACI LEE	SUR 20 AC WTS BLUE KNOB 1	168.57 144.23
6021	OHIO VALLEY UNIVERSITY INC	FORK COAL (LESS C B METHANE) 1/2 INT 142 AC	24.36	7516 7543	WELCH TRACI LEE WHEELER JEFFREY SMITH		39.55
6022		SANDY COAL	24.36			BEN'S RUN	24.36
	OHIO VALLEY UNIVERSITY INC	(LESS C B METHANE) 13 AC LEATHERWOOD COAL	24.36	7549	WHITE LAUREN REV LIVING TRUST	GRANNIES CRK	22.13
6023	OK EAGLE LLC	COAL T-1 LITTLE EAGLE SEAM 2130.27 AC LEATHERWOOD	24.36	7550	WHITE LAUREN REV LIVING TRUST	CO&G 1/3 OF 1/3 OF 2/8 INT 82 AC WTS LAUREL	22.13
6065 6075	P'SIMER JAMES F PARSONS PETER D JR ETUX	SUR LOT A 4.36 AC N S ELK SUR LT 5 BLK A E HARTLAND	38.24 55.63	7618 7620	WILMOTH JERAMIAH WILSON J F HRS	SUR 1 AC N S ELK 1	109.93 28.69
6076	PARSONS PETER D JR ETUX	SUR LT 79 BLK A E HARTLAND	77.35	7632	WOOD ROY A ETAL	SUR (T) 0.50 AC BIG LAUREL 1	153.80
6077 6078	PARSONS PETER D JR ETUX PARSONS PETER D JR ETUX	SUR LTS 13-14 BLK B E HARTLAND SUR LTS 15-16 BLK B E HARTLAND	149.46 80.82	7640 7641	WOODS CYNTHIA WOODS CYNTHIA		70.40 220.69
6086 6087	PATTERSON DAVID ETAL PATTERSON DAVID ETAL		144.23 79.08	7642	WOODS CYNTHIA WOODS CYNTHIA		145.97
6088	PATTERSON DAVID ETAL	SUR 6 AC N S ELK	44.34	7644	WOODS HOWARD ETAL	SUR (T) .33 AC LEATHERWOOD	31.72
6092 6218	PATTERSON VIRGINIA PRITT CHRISTOPHER	O&G 1/5 OF 3/48 INT 82 AC WTS LAUREL SUR 6 AC REED FORK	24.36 229.36		WOODS HOWARD ETUX WOODS HOWARD HRS	SUR LESS ROW 23.59 AC LEATHERWOOD 1 SUR 1 AC LOWER TWO RUN	104.27 33.03
6219 6222	PRITT CHRISTOPHER PRITT CHRISTOPHER	SUR 1/2 INT 1/8 AC HORNERS FORK SUR 1/2 INT 9 AC HORNERS FORK	24.36 305.84		YOUNG GINNY D ETAL R DISTRICT		263.69
6265	RAMSEY DAVID SHAWN	SUR 1.22 AC CARR ADDN	24.36	8390	ARNOLD MARK ALLEN ETAL		613.37
6396 6397	REED JOE W REED JOE W	MIN 1/24 INT 100 AC WTS LAUREL MIN 1/16 INT 32 AC LAUREL	24.36 24.36		ARNOLD MARK ALLEN ETAL BAILE TERESA LYNN BOWERS	10 AC WTS WEST FORK SUR LESS O&G 1/8 INT 85 AC WTS OTTER FEE	39.11 62.29
6398 6399	REED JOE W REED JOE W	O&G 1/12 INT 8 AC LAUREL O&G 1/4 INT 41 AC N S ELK	24.36 24.36	8438	BARBER HOWARD HRS BARBER HOWARD HRS	O&G 1/8 INTEREST 69.2 AC WTS OTTER O&G 7/8 OF 1/5 INT 50 AC BARBER	
6400	REED JOE W	O&G 1/4 INT 41 AC N S ELK	24.36			LOW GAP	24.36
6401 6402	REED JOE W REED JOE W	O&G 1/4 INT 20 AC N S ELK O&G 1/4 INT 69 AC N S ELK	24.36 24.36		BLAKE JONATHAN BOGGS BRENT ETAL		573.40 24.36
6403 6404	REED JOE W REED JOE W	O&G 1/4 INT 41 AC N S ELK MIN 1/8 INT 133 AC LAUREL	24.36 24.36		BOGGS BRENT ETAL BOGGS GAIL	O&G 1/16 INT 106 AC WTS W FK	24.36 24.36
6405	REED JOE W	MIN 1/12 INT 96.5 AC LAUREL	24.36	8624	BOGGS GAIL	MIN 1/5 OF 1/16 INT 67 AC WTS STINSON	24.36
6406 6407	REED JOE W REED JOE W	O&G 1/6 INT 94 AC BLUE KNOB O&G 1/4 INTEREST 16 AC N S ELK	24.36 24.36		BOGGS GAIL BOGGS GAIL	O&G 1/5 OF 1/8 INT 400 AC WTS OTTER COAL 1/5 OF 1/4 INT 41 AC WTS STINSON	
6409	REED KATHI A	MIN 30% OF 1/4 INT 1/6 AC LAUREL & OTTER	24.36	8627 8628	BOGGS GAIL BOGGS GAIL	COAL 1/5 OF 1/4 INT 30.5 AC WTS STINSON O&G 1/16 OF 7/8 INT 6 LTS UNDERWOOD	
6410	REED KATHI A	(BL 682 1/2) 30% OF 1/4 OF 229 AC				LAND	24.36
6411	REED KATHI A	LAUREL & SANDY MIN 30% OF 1/4 OF 1/6 INT 70 AC WTS SANDY	24.36	8629	BOGGS GAIL	O&G 1/16 OF 1/2 INT 100 AC WTS OTTER ROSE TR	24.36
6412	REED KATHI A	MIN 30% OF 1/4 OF 1/6 INT 161 AC RUSH	24.36		BOGGS GAIL BOGGS GAIL		24.36 24.36
		FORK MIN	24.36	8632	BOGGS GAIL	O&G 1/16 OF 1/2 INT 50 AC WTS OTTER	24.36
6413	REED KATHI A	30% OF 1/4 OF 1/6 INT 290 AC WTS LAUREL MIN	24.36		BOGGS GAIL BOGGS GAIL	O&G 1/16 OF 1/2 INT 10.5 AC WTS W FK	24.36 24.36
6414	REED KATHI A	30% OF 1/4 OF 1/6 INT 13 AC LEATHERWOOD MIN	24.36	8635 8636	BOGGS GAIL BOGGS GAIL	O&G 1/16 INT 51 AC R L NICHOLS TR O&G 1/16 OF 1/4 INT 10 AC WTS W FK	24.36 24.36
6415	REED KATHI A	30% OF 1/4 OF 1/6 OF 1/2 INT 50 AC WTS BIG LAUREL MIN	24.36	8637 8638	BOGGS GAIL BOGGS GAIL	O&G 1/16 OF 1/4 INT 8 AC WTS WEST FORK O&G 1/16 OF 1/4 INT 7.5 AC WTS OTTER	
6461	REED THOMAS B III	MIN 30% OF 1/4 INT 1/6 AC LAUREL				MOSS	24.36
6462	REED THOMAS B III	& OTTER (BL 682 1/2) 30% OF 1/4 OF 229 AC	24.36	8639 8640	BOGGS GAIL BOGGS GAIL	O&G 1/16 OF 1/4 INT 4.5 AC WTS OTTER O&G 1/16 OF 1/4 INT 74 AC WTS STINSON	
6463	REED THOMAS B III	LAUREL & SANDY MIN 30% OF 1/4 OF 1/6 INT 70 AC WTS	24.36	8641	BOGGS GAIL	O&G 1/16 OF 7/8 INT 46 AC UNDERWOOD	24.36
6464	REED THOMAS B III	SANDY MIN 30% OF 1/4 OF 1/6 INT 161 AC RUSH	24.36	8642	BOGGS GAIL	O&G 1/16 OF 7/8 INT 3 AC UNDERWOOD	24.36
		FORK MIN	24.36		BOGGS GAIL	MIN 1/16 OF 1/2 INT LOTS 26-27-28 IVYDALE	24.36
6465	REED THOMAS B III	30% OF 1/4 OF 1/6 INT 290 AC WTS LAUREL MIN	24.36	8645	BOGGS GAIL BOGGS GAIL	O&G 1/16 OF 1/4 INT 100 AC WTS STINSON	
6466	REED THOMAS B III	30% OF 1/4 OF 1/6 INT 13 AC LEATHERWOOD MIN	24.36	8646	BOGGS GAIL	O&G 1/16 OF 1/4 INT 100 AC RUSH FORK O&G 1/16 OF 1/3 OF 1/4 INT 30 AC WTS W FK	24.36
6467	REED THOMAS B III	30% OF 1/4 OF 1/6 OF 1/2 INT 50 AC		8648	BOGGS GAIL	O&G 1/16 OF 1/3 OF 1/8 INT 12 AC WTS W FK	24.36
6481	RHODES JOSEPH A ETUX	WTS BIG LAUREL MIN SUR 1.24 AC GRANNIES CREEK	24.36 98.62	8650	BOGGS GAIL BOGGS GAIL		24.36 24.36
6510 6515	ROANE LAND CO ROCK LARRY P ETAL	O&G 35.29% INT 140 AC WTS SANDY SUR 3 AC WTS SANDY	24.18 109.50	8651	BOGGS GAIL	O&G 1/16 OF 1/3 OF 1/2 INT 22 AC WTS W FK	24.36
6527 6528		O&G 1/2 INT 117.155 AC WTS LAUREL	30.14 24.36	8652	BOGGS GAIL	O&G 1/16 OF 1/3 OF 1/2 INT 5.5 AC WTS	24.36
6534	ROGERS INES E	SUR 5/6 INT 39 AC WTS SANDY	24.36 206.07	8653	BOGGS GAIL	MIN 1/4 INT 67.7 AC BIG OTTER	24.36 24.36
6547	ROGERS TERRY RAY	SUR 1/2 INT & 112 AC MIN 110.88 AC WTS BIG LAUREL	105.14	8654	BOGGS GAIL	O&G 1/8 INTEREST 110.5 AC WTS OTTER & SANDY	24.36
6594 6609	SAMPLES CARLOS F SAMPLES JASON	SUR 6/8 INT 2 AC WTS LAUREL	25.21 146.85		BOGGS GAIL BOGGS GAIL	O&G 1/16 INT 78 AC RICHARDSON FORK	
6617	SAMPLES MABEL E	LAUREL SUR LOT 1 2.2 AC LESS ROW WTS	186.37	8657	BOGGS GAIL	O&G 1/16 INT 139.39 AC RICHARDSON FK	24.36
6636 6697	SAMPLES ROMIE R SCREAMING EAGLE COAL LLC	EAGLE COAL SEAM 50 AC COVE HOLLOW		8659	BOGGS GAIL BOGGS GAIL	O&G 1/16 INT 212 AC RUSH FORK	24.36 24.36
6698 6699	SCREAMING EAGLE COAL LLC SCREAMING EAGLE COAL LLC	EAGLE COAL SEAM 125 AC COVE HOLLOW COAL (EAGLE COAL SEAM ONLY) 72.41	25.50	8660 8662	BOGGS GAIL BOGGS GAIL L	O&G 1/16 INT 85 AC RUSH FORK O&G 1/16 OF 1/4 INT 44 AC WTS WEST FORK	24.36 24.36
		AC COVE HOLLOW	24.36	8709	BOGGS J MICHAEL	1/4 OF 1/6 OF 3/4 INT MIN 230 AC OTTER	24.36
6700 6701	SCREAMING EAGLE COAL LLC SCREAMING EAGLE COAL LLC	EAGLE COAL SEAM 100 AC COVE HOLLOW EAGLE COAL SEAM 125 AC COVE HOLLOW	105.29	8712	BOGGS JEAN BOGGS JEAN	MIN 1/5 OF 1/16 INT 67 AC WTS STINSON	
6702 6703	SCREAMING EAGLE COAL LLC SCREAMING EAGLE COAL LLC	EAGLE COAL SEAM 38.5 AC LEATHERWOOD EAGLE COAL SEAM 155 AC WTS LILLY			BOGGS JEAN BOGGS JEAN	O&G 1/5 OF 1/8 INT 400 AC WTS OTTER COAL 1/5 OF 1/4 INT 41 AC WTS STINSON	
6704	SCREAMING EAGLE COAL LLC	T-13 (EAGLE COAL SEAM) 381.90 AC	450.62	8715	BOGGS JEAN BURNSIDE RICKEY WAYNE ETAL	COAL 1/5 OF 1/4 INT 30.5 AC WTS STINSON SUR 4/5 INT LOTS 17-18-19 OTTER TOWN 2	24.36
6705	SCREAMING EAGLE COAL LLC	COAL (EAGLE SEAM) 61 AC WTS BUFFALO		8989	CHAPMAN IRA	MIN 1/9 INT 50 AC RUSH FORK	24.36
6706	SCREAMING EAGLE COAL LLC	COAL (EAGLE SEAM) 2013.355 AC LEATHERWOOD	24.36	9015	CHAPMAN K E HRS CLAYPOOL MICHAEL ETUX	SUR 2 AC WTS OTTER	24.36 87.77
6707	SCREAMING EAGLE COAL LLC	1/2 INT (EAGLE SEAM) 40 AC WTS BUFFALO COAL	24.36	9022	CLEVENGER L MAE CLEVENGER RICHARD E	O&G 1/8 OF 1/11 INT 15 AC LOG SHOALS O&G 1/3 OF 1/11 INT 112 AC WTS OTTER	24.36
6708 6709	SCREAMING EAGLE COAL LLC	COAL (EAGLE SEAM) 80 AC LEATHERWOOD	24.50	9026	CLEVENGER RICHARD E	O&G 1/3 OF 1/11 INT 15 AC LOG SHOALS	24.36
6709 6710	SCREAMING EAGLE COAL LLC SCREAMING EAGLE COAL LLC	COAL (EAGLE SEAM) 8 AC LEATHERWOOD COAL (EAGLE SEAM) 5 AC LILLY FORK	24.36	9044	COG 2 LLC COG 2 LLC	O&G 1/16 INT 78 AC RICHARDSON FORK	
6711 6712	SCREAMING EAGLE COAL LLC SCREAMING EAGLE COAL LLC	COAL (ÉAGLE SEAM) 145.87 AC LILLY FORK COAL (EAGLE SEAM) 50 AC HAMRICK RUN		9045 9046	COG 2 LLC COG 2 LLC		24.36 24.36
6713	SCREAMING EAGLE COAL LLC	1/2 INT EAGLE SEAM 40 AC WTS BUFFALO COAL	24.36	9049	COLE MICHAEL ALLEN CUMMINGS LOIS ETAL		291.63
6714	SCREAMING EAGLE COAL LLC	COAL (EAGLE SEAM) 25 AC ELK &		9500	CUTLIP WOODROW R JR	SUR .93 AC OTTER	26.08
6715	SCREAMING EAGLE COAL LLC	BUFFALO 1/4 INT (EAGLE SEAM) 133 AC WTS	24.36	9501 9502	CUTLIP WOODROW RAY SR CUTLIP WOODROW SR ETUX	SUR 1 AC OTTER 1	98.04 135.99
6716	SCREAMING EAGLE COAL LLC	LAUREL COAL 1/3 INT (EAGLE SEAM) 67 AC ELK &	24.36		D&L CONTRACTING LLC D&L CONTRACTING LLC	SUR 19.56 AC WTS STINSON 9	920.04 66.04
5/10		BUFFALO COAL	24.36	9304 (6)		Continued on next	

DELIN	NQUENT REAL ESTATE LIST		
OTTE 9505	R DISTRICT continued from previous DAGUE GLADYS	O&G 6/7 OF 1/32 INT 54 AC WEST FORK	
9506 9520	DAGUE GLADYS DAVIS DAVID ETAL		120.78
9521 9522 9523	DAVIS DAVID ETAL DAVIS DAVID ETAL DAVIS DAVID ETAL	SUR .78 AC N S ELK SUR 7 AC WTS OTTER SUR LOT N S ELK	105.14 48.68 87.77
9653 9669	DULANEY ISAC ETAL EBERHART CATHY B	SUR (T) 7.87 AC WTS STINSON O&G 1/7 OF 1/2 INT 55 AC WTS SANDY	99.49 24.36
9751 9770	ELLISON PANSY ERSKINE JOSIE L	MIN 1 AC WEST FORK MIN 1/2 OF 2/12 INT 200 AC LAUREL	24.36
9771	ERSKINE JOSIE L	FORK OTTER MIN 1/2 INT 54 AC WTS BIG SANDY	24.36 26.08
9773 9774	FACEMIRE JAMES A & SHIELA K FACEMIRE JAMES A ETAL	COAL 1/9 OF 1/6 INT 216.5 AC WTS O'BRION SUR L L 1971 2.99 AC WALKER FORK	32.16
9903 9905	GIBSON TERRY A & CHRISTINA S GILL GLEN A SR ETAL	SUR 58.77 AC WTS OBRION	200.54 331.02
9906 9918 9923	GILL GLEN A SR ETAL GOODEN DARREN BLAINE GRAHAM ELIZABETH HRS	SUR 6.23 AC WTS OBRION MIN 1/9 & 1/36 INT 100 AC STINSON O&G 1/24 INT 13.5 AC WTS ELK & OTTER	146.85 24.36 24.36
9924 9925	GRAHAM ELIZABETH HRS GRAHAM ELIZABETH HRS	O&G 1/16 INT 331 AC WEST FORK O&G 1/24 INT 69.5 AC WEST FORK	24.36 24.36
9926 9927	GRAHAM ELIZABETH HRS GRAHAM ELIZABETH HRS	O&G 1/8 INT 50 AC WEST FORK O&G 1/8 INT 30 AC WEST FORK	28.69 24.36
9928 9929	GRAHAM ELIZABETH HRS GRAHAM ELIZABETH HRS		24.36 148.01
9930 9931	GRAHAM ELIZABETH HRS GRAHAM W H	O&G 1/8 INT 22 AC WEST FORK O&G 1/12 INT 13.5 AC ELK & OTTER	24.36 24.36
9932 9950	GRAHAM W H GROSE JASON S ETAL	O&G 1/12 INT 69.5 AC WEST FORK SUR (LIFE EST TROY A GROSE JR 12.76 AC & ROW LESS LOT OTTER	24.36 170.73
9951 9969	GROSE JASON S ETAL GUZMAN RONA KAY	COAL 70 AC WTS OTTER O&G 1/3 INT 75 AC WTS O'BRION	24.36 34.63
	HALL O L	2/28 & 1/2 OF 1/3 OF 2/28 INT 109 AC RUSH FORK MIN 2/3 OF	24.36
	HALL O L	2/28 & 1/2 OF 1/3 OF 2/28 INT 1 AC RUSH FORK MIN 2/3 OF	24.36
	HALL O L	1/2 OF 1/3 OF 1/4 INT 12 AC GOULD MIN 2/3 OF 1/4 &	24.36
	HALL O L HALL O L	2/28 & 1/2 OF 1/3 OF 2/28 INT 1 AC RUSH FORK 2/3 OF 1/2 & 1/2 OF 1/3 OF 1/2 INT LOT 26-27-28	24.36
	HALL O L	GOULD MIN 2/3 OF 2/28 & 1/2 OF 1/3 OF 2/28 INT 1/4 AC	24.36
	HALL O L	RUSH FORK MIN 2/3 OF OF 1/8 & 1/2 OF 1/3 OF 1/8 INT 46 AC	24.36
10054	HALL O L	UNDERWOOD LAND O&G 2/3 OF 1/8 & 1/2 OF 1/3 OF 1/8 INT 6 LOTS	24.36
10055	HALL O L	UNDERWOOD LAND O&G 2/3 OF 1/8 & 1/2 OF 1/3 OF 1/8 INT 50 AC	24.36
10056	HALL O L	WTS WEST FORK O&G 2/3 OF 1/8 & 1/2 OF 1/3 OF 1/8 INT 46 AC	24.36 24.36
10057	HALL O L	UNDERWOOD LAND 0&G 2/3 OF 1/8 & 1/2 OF 1/3 OF 1/8 INT 6 LOTS UNDERWOOD LAND 0&G 2/3	24.36 24.36
	HALL O L HALL O L	2/3 & 1/2 OF 1/3 INT 10 AC WTS W FK O&G 1/8 & 1/2 OF 1/3 OF 1/8 INT 50 AC WTS	24.36
10060	HALL O L	W FK O&G 2/3 OF & 1/2 OF 1/3 OF 1/8 INT 80 AC WTS W FK	24.36
10061	HALL O L	O&G 2/3 OF 1/8 OF 1/8 & 1/2 OF 1/3 OF 1/8 INT 3 AC	24.36
10062	HALL O L	UNDERWOOD LAND O&G 2/3 1/2 & 1/2 OF 1/3 OF 1/2 INT 26.5 AC	24.36
10063	HALL O L	UNDERWOOD LAND 0&G 2/3 OF 1/3 OF 1/4 & 1/2 OF 1/3 OF 30 AC UNDERWOOD LAND 0&G 2/3	24.36 24.36
10064	HALL O L	OF 2/3 & 1/2 OF 1/3 OF 2/3 INT 25 AC UNDERWOOD LAND O&G 2/3	24.36
10065	HALL O L	1/4 & 1/2 OF 1/3 OF 1/4 INT 3682 AC N S ELK O&G 2/3 OF	153.21
10066	HALL O L	3/8 & 1/2 OF 1/3 OF 3/8 INT 50 AC WTS WEST FORK O&G 2/3 OF	59.97
	HALL O L	2/10 & 1/2 OF 1/3 OF 2/10 INT 70 AC WTS WEST FORK O&G 2/3 OF	24.36
	HALL O L	1/3 OF 1/8 & 1/2 OF 1/3 OF 1/3 12 AC WTS WEST FORK 0&G 2/3 OF OF 1/3 OF 1/4 & 1/2 OF 1/3 OF 106 AC WTS	24.36
	HALL O L HALL O L	WEST FORK O&G 2/3 OF 1/3 OF 1/2 & 1/2 OF 1/3 OF 22 AC WTS	24.36
	HALL O L	WEST FORK O&G 2/3 OF 1/3 OF 1/2 & 1/2 OF 1/3 OF 5.5 AC WTS	24.36
	HARDMAN GEORGE		24.36 424.14
10096	HARDMAN GEORGE HARDMAN GEORGE	SUR 25.99 AC BIG OTTER CREEK	117.67 541.43
10098	HARDMAN GEORGE JR HARDMAN GEORGE W IV HARDMAN GEORGE W IV	MIN 4/8 INTEREST 125 AC WTS OTTER FEE 1/3 O&G OUT 172.4 AC WTS OTTER SUR 86 AC WTS OTTER	25.60 368.19 184.46
10100	HARDMAN GEORGE W IV HARDMAN GEORGE W IV	(PT LOT 4) SUR 1.42 AC WTS OTTER	47.20 372.30
10102	HARDMAN GEORGE W IV HARDMAN GEORGE W JR	FEE & ROW 43 AC WTS OTTER	109.81 303.02
	HARTLEY SCOTT HILL TODD BROOKS ETAL	SUR 2.68 AC WILSON FORK OF OTTER MIN 1/5 INT(1/3 O&G OUT) 86 AC	32.16
10155	HILL TODD BROOKS ETAL	MCCUMBERS TR MIN 1/3 OF 1/3 OF 1/2 INT 370 AC WTS	24.36
	JACKSON DOUGLAS ETUX JACKSON EARL L JR ETUX	OTTER SUR 2 AC MOORE FORK OTTER SUR 9.957 AC WTS OTTER	24.36 22.62 517.81
	JARVIS JOHN K	MIN 1/2 OF 1/3 OF 2/28 INT 109 AC RUSH FORK	24.36
10278	JARVIS JOHN K	MIN 1/2 OF 1/3 OF 2/28 INT 1 AC RUSH FORK	24.36
10280	JARVIS JOHN K JARVIS JOHN K	MIN 1/2 OF 1/3 OF 1/4 INT 12 AC GOULD MIN 1/2 OF 1/3 OF 2/28 INT 1 AC RUSH FORK	24.36
	JARVIS JOHN K	MIN 1/2 OF 1/3 OF 1/2 INT LOT 26-27-28 GOULD	24.36
	JARVIS JOHN K	MIN 1/2 OF 1/3 OF 2/28 INT 1/4 AC RUSH FORK	24.36
	JARVIS JOHN K JARVIS JOHN K	O&G 1/2 OF 1/3 OF 1/8 INT 46 AC UNDERWOOD LAND O&G 1/2 OF 1/3 OF 1/8 INT 6 LOTS	24.36
	JARVIS JOHN K	UNDERWOOD LAND 0&G 1/2 OF 1/3 OF 1/8 INT 50 AC WTS	24.36
	JARVIS JOHN K	WEST FORK O&G 1/2 OF 1/3 OF 1/8 INT 46 AC	24.36
10287	JARVIS JOHN K	UNDERWOOD LAND O&G 1/2 OF 1/3 OF 1/8 INT 6 LOTS	24.36
	JARVIS JOHN K JARVIS JOHN K	UNDERWOOD LAND O&G 1/2 OF 1/3 INT 10 AC WTS W FK O&G 1/2 OF 1/3 OF 1/8 INT 50 AC WTS W FK	
10290	JARVIS JOHN K JARVIS JOHN K JARVIS JOHN K	O&G 1/2 OF 1/3 OF 1/8 INT 30 AC W1S W FK O&G 1/2 OF 1/3 OF 1/8 INT 80 AC WTS W FK O&G 1/2 OF 1/3 OF 1/8 INT 3 AC	
	JARVIS JOHN K	UNDERWOOD LAND O&G 1/2 OF 1/3 OF 1/2 INT 26.5 AC	24.36
10293	JARVIS JOHN K	UNDERWOOD LAND 1/2 OF 1/3 OF 1/3 OF 1/4 INT 30 AC	24.36
10294	JARVIS JOHN K	UNDERWOOD LAND O&G O&G 1/2 OF 1/3 OF 2/3 INT 25 AC	24.36
	JARVIS JOHN K	UNDERWOOD LAND O&G 1/2 OF 1/3 OF 1/4 INT 3682 AC N S ELK	24.36 46.64
	JARVIS JOHN K JARVIS JOHN K	O&G 1/2 OF 1/3 OF 3/8 INT 50 AC WTS WEST FORK O&G 1/2 OF 1/3 OF 2/10 INT 70 AC WTS	24.36
	JARVIS JOHN K	WEST FORK 1/2 OF 1/3 OF 1/3 OF 1/8 INT 12 AC WTS	24.36
	JARVIS JOHN K	WEST FORK O&G 1/2 OF 1/3 OF 1/3 OF 1/4 INT 106 AC WTS	24.36
10300	JARVIS JOHN K	WEST FORK O&G 1/2 OF 1/3 OF 1/3 OF 1/2 INT 22 AC WTS	24.36
10301	JARVIS JOHN K	WEST FORK O&G 1/2 OF 1/3 OF 1/3 OF 1/2 INT 5.5 AC WTS WEST FOPK O&G	24.36
	JARVIS MICHAEL N KENTON MEADOWS CO INC	WEST FORK O&G MIN 1/3 INT 19.5 AC WTS BIG OTTER MIN 28 AC WTS OTTER	24.36 24.36 26.37
	KENTON MEADOWS CO INC KING MITCHEL H	MIN 28 AC W IS OTTER MIN 1/2 OF 2/6 INT LESS COAL 84.5 AC N S ELK	24.36
10376	KING MITCHEL H	MIN 1/2 OF 1/10 INT LESS COAL 62.5 AC N S ELK	24.36
	KING MITCHEL H	MIN 1/2 OF 1/10 INT LESS COAL 26 AC N S ELK	24.36
10379	KING MITCHEL H KING MITCHEL H	MIN 1/2 OF 1/10 INT 10.75 AC N S ELK MIN 1/2 OF 1/10 INT 5 AC STINSON	24.36 24.36
	KING MITCHEL H KING MITCHEL H	MIN COAL OUT 1/2 OF 1/20 INT 39.5 AC STINSON MIN 1/2 OF 1/2 INT 5.25 AC STINSON	24.36 24.36
10382	KING MITCHEL H KING MITCHEL H KING MITCHEL H	O&G 1/2 OF 1/20 INT 3.25 AC STINSON MIN 1/2 OF 1/20 INT 39 AC STINSON MIN 1/2 OF 1/10 INT 5.25 AC STINSON	24.36 24.36 24.36
	KING MITCHEL H	MIN 1/2 OF 1/10 INT 5.25 AC STINSON	24.36

10385	KING MITCHEL H	MIN 1/2 OF 1/10 INT 5.5 AC STINSON	24.36
	KING MITCHEL H KNOTTS FRENCH	MIN 1/2 OF 1/10 INT 11 AC STINSON O&G 1/9 INT 173 AC WTS OTTER	24.36 24.36
10394	KNOTTS FRENCH	O&G 1/9 INT 20.5 AC WTS OTTER	24.36
10396	KNOTTS FRENCH KNOTTS FRENCH	O&G 1/9 INT 2 AC WTS OTTER O&G 1/9 INT 18 AC WTS OTTER	24.36 24.36
	LEGG JAMES W ETUX LORI JANET MARLENE	SUR 1 AC WTS OTTER MIN 1/2 OF 1/9 INT 100 AC STINSON	90.80 24.36
10517	LUCAS MARY E	COAL OUT 1/2 OF 1/11 INT 137 AC WTS OTTER MIN	24.36
	LUCAS MARY E	O&G 1/2 OF 1/11 INT 41 AC BUTLER FORK	
	LUCAS MARY E	COAL OUT 1/2 OF 1/11 INT 10.5 AC BUTLER FORK MIN	24.36
	MAGOUN BESSIE MAE MAGOUN BESSIE MAE	MIN 1/6 INT 15 AC N S ELK MIN 1/6 INT 13 AC NS ELK	24.36 24.36
10552	MARCHAL ROBERT J	SUR 1/2 INT 131X50X144X50 N S ELK	30.00
10564	MARCHAL THEODORS J MARSH CHARLENE I ETAL		30.00 130.76
	MCCOURT BETTY MCCRACKEN EVERETT	SUR (T) LOT #3 .67 AC N S ELK MIN 1/12 INT 46 AC WTS O'BRION	112.53 24.36
	MCCRACKEN EVERETT MCCRACKEN EVERETT	MIN 1/12 INT 39 WTS O'BRION COAL OUT1/12 OF 1/5 INT 80 AC WTS	24.36
		O'BRION MIN	24.36
10708	MEADOWS ACEL RAMSEY MEADOWS ACEL RAMSEY	SUR 3.95 AC OTTER	106.88 144.23
	MEADOWS CHARLES K MEDVETZ CONNIE PRESLEY ETAL	SUR 28 AC WTS OTTER SUR (M) 113.34 AC LESS 1.5 AC WTS OTTE 10	138.15 086.26
10713	MEDVETZ CONNIE PRESLEY ETAL	SUR KÁYO'S MOBILE HOME SALES 1.5 AC P/O 113.34 AC WTS OTTER	96.32
	MEDVETZ CONNIE PRESLEY ETAL	SUR .87 AC RUSH FORK	46.93
	MILLER JENNIFER ROSE ETAL MOLLOHAN JENNINGS	SUR 1/2 INT 16 AC WTS WEST FORK MIN 1/6 OF 1/2 INT 54 AC WTS STINSON	46.50 24.36
	MOLLOHAN JENNINGS MONNAHAN PATRICK JAMES ETUX	O&G 1/6 OF 1/2 INT 3 AC WTS STINSON SUR 2.90 AC WTS OTTER	24.36 32.16
11027	MONNAHAN PATRICK JAMES ETUX MOUNTAINEER METAL MANUFACT LLC	SUR 10 AC WTS OTTER	58.23 276.28
11124	MOUNTAINEER METAL MANUFACT LLC	SUR 56.67 AC WTS STINSON 5	512.58
	MOUNTAINEER METAL MANUFACT LLC MOUNTAINEER METAL MANUFACT LLC		46.93
11164	MURPHY VIOLET	WTS STINSON MIN 1/6 OF 1/2 INT 54 AC WTS STINSON	196.94 24.36
11165	MURPHY VIOLET	O&G 1/6 OF 1/2 INT 3 AC WTS STINSON	24.36
11236	NICHOLS BILLIE J NOTTINGHAM MARILYN J	MIN (COAL OUT) 1/11 INT 137 AC WTS OTTER	
	NOTTINGHAM MARILYN J NOTTINGHAM MARILYN J	O&G 1/11 INT 41 AC BUTLER FORK MIN COAL OUT 1/11 INT 10.5 AC BUTLER	24.36
11247	OHIO VALLEY UNIVERSITY INC	FORK (LESS C B METHANE) 30 AC WTS OTTER	24.36
		COAL	24.36
	OHIO VALLEY UNIVERSITY INC	COAL (LESS C B METHANE) 44 AC WTS WEST FORK	24.36
11249	OHIO VALLEY UNIVERSITY INC	(LESS C B METHANE) 8 AC WTS WEST FORK COAL	24.36
11322	PATTERSON VIRGINIA	MIN 1/5 INT(1/3 O&G OUT) 86 AC MCCUMBERS TR	24.36
	PETTIT TODD	SUR (M) 3 AC WTS O'BRION	201.58
11372	PIEDMONT LLC RAMSEY ERIC C		24.36 141.20
	REED JOE W REED JOE W	O&G 1/8 INT 75 AC SNAKE CREEK O&G 2/8 INT 183AC & 57 PLS WTS O'BRION	24.36 27.97
	REED JOE W REED JOE W	O&G 1/4 INT 183 AC WTS O'BRION O&G 1/8 INT 65 AC WTS OTTER	27.97 24.36
	REED KATHI A	30% OF 1/4 OF 1/6 INT 200 AC WTS	
11406	REED KATHI A	OTTER MIN 30% OF 1/4 OF 1/6 INT 70 AC RUSH	24.36
11407	REED KATHI A	FORK MIN 30% OF 1/4 OF 1/6 INT 30 AC WTS	24.36
11408	REED KATHI A	OTTER MIN MIN 30% OF 1/14 INT 48.5 AC N S ELK	24.36
		JMF DOWNEY	24.36
11409	REED KATHI A	MIN 30% OF 1/7 INT 43 AC N S ELK JMF DOWNEY	24.36
11410	REED KATHI A	MIN 30% OF 1/7 INT 13.5 AC N S ELK JMF DOWNEY	24.36
	REED KATHI A	MIN 30% OF 1/7 INT 12.5 AC N S ELK JMF DOWNEY	24.36
11465	REED THOMAS B III	30% OF 1/4 OF 1/6 INT 200 AC WTS OTTER MIN	24.36
11466	REED THOMAS B III	30% OF 1/4 OF 1/6 INT 70 AC RUSH FORK MIN	24.36
11467	REED THOMAS B III	30% OF 1/4 OF 1/6 INT 30 AC WTS	
11468	REED THOMAS B III	OTTER MIN MIN 30% OF 1/14 INT 48.5 AC N S ELK JMF	
11469	REED THOMAS B III	DOWNEY MIN 30% OF 1/7 INT 43 AC N S ELK JMF	24.36
11470	REED THOMAS B III	DOWNEY MIN 30% OF 1/7 INT 13.5 AC N S ELK JMF	24.36
11471	REED THOMAS B III	DOWNEY MIN 30% OF 1/7 INT 12.5 AC N S ELK JMF	24.36
	ROBINSON MARVIN	DOWNEY 1/2 INTEREST 28.21 AC WTS WEST FORK	24.36 47.37
11506	ROBINSON MARVIN ROEBUCK GARY M ETUX	1/2 INTEREST 9.36 AC WTS WEST FORK 2 SUR 28.22 AC RUSH FORK	235.03
11513	ROGERS SHIRLEY A	MIN 3/4 MIN OUT 64.81 AC WTS STINSON	
	ROSS MARK & TAMELA ROSS MARK ETUX	SUR 1.07 AC WTS OTTER 22 SUR 1.22 AC OTTER 22	203.16 90.39
	ROSS MARK ETUX ROSS MARK ETUX	SUR 16.83 AC WTS O'BRION SUR 5 AC WTS OTTER	84.72 63.01
11522	SALVATION ARMY CHARLESTON AREA	COAL 2/6 INT 84.5 AC N S ELK	24.30
11544 11545	SALVATION ARMY CHARLESTON AREA SALVATION ARMY CHARLESTON AREA	COAL 1/10 INT 62.5 AC N S ELK COAL 1/10 INT 26 AC N S ELK	24.36 24.36
11621 11695	SEARS JOHN B JR ETUX SIGMAN JERRY A	SUR 9.05 AC WTS OTTER SUR .41 AC OTTER COAL 2/6 INT 84.5 AC N S ELK COAL 1/10 INT 62.5 AC N S ELK COAL 1/10 INT 26 AC N S ELK SUR .69 AC WTS OTTER SUR 5.3 AC WTS O'BRION	115.14 102.10
11710	SIRK VIRGINIA L	O&G 1/3 OF 1/5 INT 80 AC DUCK CREEK COAL 1/3 OF 1/5 OF 1/2 INT 80 AC DUCK	24.36
11/11		CREEK	24.36
11715	SIZEMORE R L HRS SIZEMORE R L HRS	COAL OUT 1/8 INT 182.62 AC N S ELK MIN O&G 1/2 INT 50 AC OTTER LICK	31.72 24.36
11905 11946	SALVATION ARMY CHARLESTON AREA SEARS JOHN B JR ETUX SIGMAN JERRY A SIRK VIRGINIA L SIZEMORE R L HRS SIZEMORE R L HRS SIZEMORE R L HRS STEWART TERESA ANN SWINDLER MARY SWINDLER MARY TANNER DANIEL ETAL TANNER DANIEL ETAL TANNER DANIEL ETAL TANNER DANIEL ETAL TAYLOR JAMES M ETUX	O&G 1/2 INT 50 AC OTTER LICK SUR LOT 8 N S ELK SUR 5.100 AC N S ELK SUR 12.200 AC N S ELK	25.21 63.45
11947 11967	SWINDLER MARY TANNER DANIEL ETAL	SUR (LESS 5 AC) 52 AC WEST FORK	303.65 292.65
11968	TANNER DANIEL ETAL	SUR (5 CABINS) 5 AC WEST FORK 29	955.83
12041	TAYLOR JAMES M ETUX	SUR LIFE EST JAMES E TAYLOR 11.5	158.57
12042	TAYLOR JAMES M ETUX	SQ RDS N S ELK SUR LIFE EST JAMES E TAYLOR 16	39.55
	TAYLOR ROBIN DENISE ETAL	SQ RDS N S ELK MIN 1/2 INTEREST 24.5 AC WTS OTTER	36.09 24.36
12228	VAUGHAN IRMA JEAN GOAD	MIN 1/6 INT 15 AC N S ELK	24.36
12336	WALLER KATHERINE ETAL	MIN 1/6 INT 13 AC N S ELK SUR 18 AC WTS OTTER SUR LOT 5 TWISTING CHUTE SUR 2.01 AC WTS O'BRION SUR 40 AC OTTER TOWN SUR .51 AC WTS OTTER	138.15
12365	WEDGE VICKIE LYNN WELCH JOHN W WHITE FRANK B ETUX	SUR 2.01 AC WTS O'BRION	93.85
12369	WHITE FRANK BEIUX WHITE RICHARD	SUR 40 AC OTTER TOWN SUR .51 AC WTS OTTER SUR 15.14 AC WTS OTTER	226.77 24.36
12422 PLEAS	WHITE RICHARD WISEMAN RICK E II ETAL SANT DISTRICT	SUR 15.14 AC W1S OTTER	140.33
12752 12753	ADKINS BESSIE ADKINS BESSIE	SUR 7.44 AC LAUREL FK OF ADJ SUR .71 AC LAUREL FK OF ADJ SUR 1 AC BIG SYCAMORE SUR 47.55 AC MID CRK SUR 60 AC MID CRK	50.42 29.57
12777 12827	AKERS CINDY ETAL APPLEATCHA LAND LLC	SUR 1 AC BIG SYCAMORE SUR 47.55 AC MID CRK	93.41 195.50
12828	APPLEATCHA LAND LLC	SUR 60 AC MID CRK	252.83
12829	WHITE FRANK B ETUX WHITE RICHARD WISEMAN RICK E II ETAL SANT DISTRICT ADKINS BESSIE AKERS CINDY ETAL APPLEATCHA LAND LLC APPLEATCHA LAND LLC APPLEATCHA LAND LLC APPLEATCHA LAND LLC APPLEATCHA LAND LLC APPLEATCHA LAND LLC	SUR 90 AC LEATHERWOOD	34.78 408.34
			536.84
12833	APPLEATCHA LAND LLC APPLEATCHA LAND LLC	SUR 3/6 INT 42.5 AC LEATHERWOOD	30.44 122.96
12834	APPLEATCHA LAND LLC APPLEATCHA LAND LLC		54.32 26.23
12836	APPLEATCHA LAND LLC	SUR 1/4 INT 7.68 AC MIDDLE CREEK	27.83
12838	APPLEATCHA LAND LLC APPLEATCHA LAND LLC		79.08 334.48
12839	APPLEATCHA LAND LLC	(LESS O&G) LESS EAGLE SEAM 75 AC WTS BIG SYCAMORE FEE	338.99
	APPLEATCHA LAND LLC APPLEATCHA LAND LLC		281.46
	APPLEATCHA LAND LLC	AC BELL CREEK	240.09
		COAL LESS EAGLE SEAM 51.06 AC WTS MID CREEK	35.79
	APPLEATCHA LAND LLC	COAL LESS EAGLE SEAM 35 AC WTS MID CREEK	29.71
	APPLEATCHA LAND LLC	COAL LESS EAGLE SEAM 55.5 AC WTS MID CREEK	32.74
12845	APPLEATCHA LAND LLC	COAL LESS EAGLE SEAM 36 AC WTS MID CREEK	31.72
(7)		Continued on nex	

EGA

DELINQUENT REAL ESTATE LIST	
OTTER DISTRICT continued from previou 12846 APPLEATCHA LAND LLC	1/7 OF 1/3 INT LESS EAGLE SEAM 2.9 AC
12847 APPLEATCHA LAND LLC	WTS BIG SYCAMORE COAL 24.36 1/2 INT LESS EAGLE SEAM .25 AC WTS BIG SYC COAL 24.36
12848 APPLEATCHA LAND LLC	1/2 INT LESS EAGLE SEAM .50 AC LIZEMORE COAL 24.36
12849 APPLEATCHA LAND LLC	COAL MIDDLE KITTANNING 55 AC MID CRK & LEATHERWOOD 24.36
12850 APPLEATCHA LAND LLC	COAL LESS EAGLE SEAM 81.10 AC MID CRK & LEATHERWOOD 49.26
12851 APPLEATCHA LAND LLC	COAL 1/6 INT COAL MD OUT 77 AC WTS BIG SYC 24.36
12852 APPLEATCHA LAND LLC	COAL LESS EAGLE SEAM 4099.18 AC WTS SYC 2886.77
12853 APPLEATCHA LAND LLC 12854 APPLEATCHA LAND LLC	COAL 10 AC BIG SYCAMORE 24.36 LESS EAGLE SEAM 39 AC BIG SYCAMORE COAL 24.36
12855 APPLEATCHA LAND LLC 12856 APPLEATCHA LAND LLC	COAL 24.36 COAL 1276.772 AC SANGAMON & BELL 31.16 COAL T-3 LESS EAGLE SEAM 57 AC WTS
12857 APPLEATCHA LAND LLC	SYC CREEK 30.29 COAL LESS EAGLE SEAM 25 AC WTS
12858 APPLEATCHA LAND LLC	MID CREEK 24.36 1/4 INT LESS EAGLE SEAM 111 AC WTS
12859 APPLEATCHA LAND LLC	MID CREEK COAL 24.64 1/4 INT LESS EAGLE SEAM 50 AC WTS
12860 APPLEATCHA LAND LLC	MID CREEK COAL 24.36 1/4 INT LESS EAGLE SEAM 165 AC WTS
12861 APPLEATCHA LAND LLC	MID CREEK COAL 33.18 1/4 INT LESS EAGLE SEAM 77.75 AC WTS MID CRK COAL 24.94
12869 ASBURY CARRIE E	LIFE EST CONNIE LANE 5.121 AC MIDDLE CREEK SUR 67.79
12870 ASBURY CARRIE E	LIFE EST CONNIE LANE 21 AC MIDDLE CR SUR (TR1) 61.71
12871 ASBURY CARRIE E	SUR LIFE EST CONNIÉ E LANE 3 AC MIDDLE CREEK 91.67
12874 ATHA JARED ETUX 12949 BANK ONE WV TRUST	FEE 1.61 AC SYC 101.82 MIN 1/4 INT 40 AC BIG SYC 27.24
13004 BIRD DAVID E 13005 BIRD DOW W	SUR 1 AC WTS SYC 136.87 SUR 1/2 INT .50 AC SYC 28.69
13085 BOGGS DAVID E ETUX	SUR LIFE EST ROBERTA SUE BOGGS2 AC WTS SYCAMORE (LOT 2)646.67SUR 2 AC (LOT 3) WTS BIG SYC23.92
13086 BOGGS DAVID E ETUX 13087 BOGGS DAVID E ETUX 13088 BOGGS DAVID ETAL	SUR 2 AC (LOT 3) WTS BIG SYC 23.92 SUR (BARN) 2 AC (LOT 4) 98.62 SUR LOT #10 1.12 AC WTS SYC 75.61
13088 BOGGS DAVID ETAL 13089 BOGGS DAVID ETUX 13090 BOGGS DAVID ETUX	SUR HOUSE 2 AC (LOT 5) 305.45
13091 BOGGS DAVID EUGENE 13092 BOGGS DAVID EUGENE ETUX 12006 POCCS LANELLE DENE	SUR 1/4 INT LOT SYC 55 55
13116 BREEDLOVE-COOK SHELLY	SUR 3/4 INT LOT SYC 72.13 SUR 1/4 INT 1 AC MID CRK 27.83
13123 BROWN DARIN13145 BROWN GARY ETAL	SUR LOT MID CRK 29.13 MIN 1/8 INT 15 ACS WTS BIG SYC 24.36
13156 BROWN JAMES LEE 13157 BROWN JAMES LEE	SUR 1 AC MIDDLE CR 57.37 SUR 27 AC MID CREEK 22.18
13250 BURNS WILLIAM G 13251 BURNS WILLIAM G	1/2 OF 1/3 OF 1/2 INT 10 ACS W IS SYC COAL 24.36 O&G 1/2 OF 1/3 OF 1/2 INT 47.37 ACS WTS PIG SVC 24.36
13252 BURNS WILLIAM G	SUR LOT MID CRK 29.13 MIN 1/8 INT 15 ACS WTS BIG SYC 24.36 SUR 1 AC MIDDLE CR 57.37 SUR .27 AC MID CREEK 22.18 1/2 OF 1/3 OF 1/2 INT 10 ACS WTS SYC COAL 24.36 O&G 1/2 OF 1/3 OF 1/2 INT 47.37 ACS WTS BIG SYC 1/2 OF 1/3 OF 1/4 INT 65 ACS WTS BIG 24.36 SYC MIN 24.36 SUR 1/10 INT 2 AC BIG SYC 24.36
13289 CALLISON GEORGIA Y HEIRS 13290 CAMPBELL DAVID M	SUR 1/10 INT 2 AC BIG SYC 24.36 SUR 12 AC WTS SYC 139.02
13292 CANNON DERRICK 13293 CANNON DERRICK	SUR 1/10 INT 2 AC BIG SYC 24.36 SUR 12 AC WTS SYC 139.02 SUR ROW MIDDLE CREEK 24.36 SUR 288 AC MID CRK 1241.49 SUR 5 AC MIDDLE CREEK 53.01
13294 CANNON DERRICK 13348 CLARK MICHELLE	SUR 5 AC MIDDLE CREEK53.01SUR 24 AC WTS BIG SYCAMORE122.52
13349 CLARK MICHELLE 13375 COG 2 LLC 12276 COG 2 LLC	SUR 6 AC SYC 44.34 MIN 1/4 INT 25 AC BELL CREEK 24.36 OSC 1/2 OF 1/4 DIT 25 AC BELL CREEK 24.36
13378 COG 2 LLC 13378 COG 2 LLC	O&G 1/4 INT 25 AC BELL CREEK 24.36 O&G 1/4 INT 25 AC BELL CREEK 24.36 O&G 1/4 INT 35 AC BELL CREEK 24.36
13379 COG 2 LLC 13381 COG 2 LLC	O&G 1/2 OF 1/4 INT 35 AC BELL CREEK 24.36 MIN 1/6 INT 90 AC WTS SYC 25.07
13382 COG 2 LLC 13383 COG 2 LLC	O&G 1/5 OF 1/3 INT 153.68 AC WTS BIG SYC 24.36 MIN 1/2 INT 72 AC S S ELK 28.11
13384 COG 2 LLC 13386 COG 2 LLC	MIN 1/12 INT 50 AC WTS BIG SYC 24.36 O&G 1/5 OF 1/4 INT 1653 AC WTS BIG SYC 26.08
13397 COLEMAN DANIEL 13505 COTTRILL KEVIN D	SUR 30.159 AC WTS BIG SYCAMORE393.15FEE .45 AC BIG SYC91.4791.4791.47
13552 DAVIS DAVID ETAL 13553 DAVIS DAVID ETAL	SUR 1/10 INT 2 AC BIG SYC24.36SUR 12 AC WTS SYC139.02SUR ROW MIDDLE CREEK24.36SUR 288 AC MID CRK1241.49SUR 5 AC MIDDLE CREEK53.01SUR 24 AC WTS BIG SYCAMORE122.52SUR 6 AC SYC44.34MIN 1/4 INT 25 AC BELL CREEK24.36O&G 1/2 OF 1/4 INT 25 AC BELL CREEK24.36O&G 1/2 OF 1/4 INT 25 AC BELL CREEK24.36O&G 1/2 OF 1/4 INT 35 AC BELL CREEK24.36O&G 1/5 OF 1/3 INT 153.68 AC WTS BIG SYC25.07O&G 1/5 OF 1/3 INT 153.68 AC WTS BIG SYC24.36MIN 1/2 INT 72 AC S S ELK28.11MIN 1/2 INT 70 AC WTS BIG SYC24.36O&G 1/5 OF 1/4 INT 1653 AC WTS BIG SYC24.36SUR 30.159 AC WTS BIG SYC91.47SUR 1.95 AC LOT 2395.60SUR 7.25 AC LOT 2499.06SUR 1 AC LESS LOT BIG SYC93.85FEE 1/3 INT 1/16 AC WTS BELL CRK24.36SUR 100 X 116 BENTREE27.83FEE 50 AC WTS SYC185.03FEE 50 AC WTS SYC185.03SUR 9 AC WTS BIG SYC21.17SUR & ROW 1.36 AC WTS BIG SYC23.05SUR 10 AC WTS SYC60.84SUR 0.48 AC WTS BIG SYC22.18SUR 0.48 AC WTS BIG SYC22.18
13554 DAVIS DAVID ETAL 13555 DAVIS DAVID ETAL 13556 DAVIS DAVID ETAL	SUR 1 AC LESS LOT BIG SYC 95.85 FEE 1/3 INT 1/16 AC WTS BELL CRK 24.36 SUB 1 OT 2500 EL KHUPST 24.36
13557 DAVIS DAVID ETAL 13557 DAVIS DAVID ETAL 13606 DORSEY CODY L	SUR 100 X 116 BENTREE 27.83 FEE 50 AC WTS SYC 185.03
13607 DORSEY CURTIS R ETAL 13645 DUFFIELD DANIEL ETAL	FEE 33.25 AC BIG SYC 95.15 SUR 9 AC WTS BIG SYC 117.74
 13645 DUFFIELD DANIEL ETAL 13646 DUFFIELD DANIEL ETAL 13647 DUFFIELD DANIEL P 13648 DUFFIELD DANIEL P ETAL 13649 DUFFIELD DANIEL P ETAL 13663 EASY STREET 13722 ELLIOTT FREDDIE ETUX 13723 ELLIOTT FREDDIE ETUX 	SUR & ROW 1.36 AC WTS BIG SYC 23.05 SUR 10 AC WTS SYC 60.84
13648 DUFFIELD DANIEL P ETAL 13649 DUFFIELD DANIEL P ETAL	SUR 0.48 AC WTS BIG SYC22.18SUR .84 AC WTS BIG SYC22.18CUR .84 AC WTS BIG SYC22.18
13003 EASY SIREET 13722 ELLIOTT FREDDIE ETUX	SUR 1/3 OF 1/16 INT 8 AC WTS SYC 22.18 SUR 17.17 AC WTS SYCAMORE 99.93 MIN 1/4 INT 8 AC WTS BELL CREEK 24.36
13723 ELLIOTT FREDDIE ETUX 13766 FACEMIRE JAMES A 13767 FACEMIRE JAMES A 13768 FACEMIRE JAMES A ETAL	SUR 1 AC BIG SYC 24.36 SUR 1/6 OF 1/11 INT 25 AC MID CRK & ADJ 24.36
13768 FACEMIRE JAMES A ETAL 13769 FACEMIRE JAMES A ETAL	SUR 3/7 INT 25 AC BIG SYC 61.99 SUR 1/6 OF 1/11 INT 25 AC MID CRK & ADJ 24.36
13770 FACEMIRE JAMES A ETAL13773 FACEMYERS DOROTHY	MIN 1/7 OF 1/3 INT 30.159 AC WTS BIG SYC 24.36 MIN 1/3 OF 1/144 INT MIN 46.25 AC WTS SYC 24.36
13783 FERRELL ERIC NELSON ETAL13784 FIELDS CONNIE	LIFE EST ROBERT ERIC 2 AC BELL CRK SUR 89.51 SUR 1/2 INT (3H) LOT WTS MIDDLE CREEK 44.11
13788 FITZWATER BARBARA JUNE 13812 FITZWATER KARL K ETUX	SUR 1/8 INT 45.5 AC WTS BIG SYC 42.45 SUR 21.13 AC BIG SYC 301.47
13825 FOSTER CHRISTIAN 13826 FOSTER CHRISTIAN 12824 FOSTER HESSE	SUR 21.13 AC BIG SYC 301.47 SUR 1 AC WTS BIG SYC 48.05 SUR 2 AC WTS BIG SYC SUR 29.56 SUR (T) .25 AC WTS BIG SYC 51.71
13834 FOSTER JESSE 13898 GOULD LLOYD 13914 LORETTA GRAY ETAL	SUR (1).25 AC W1S BIG SYC 51.71 SUR 1 AC LEATHERWOOD & MID CREEK 227.21 SUR (2 H).5 AC WTS SYC 289.32
13916 GRAY LOWELL 13929 GROSE KENNETH ETUX	SUR (2 H) .5 AC WIS SYC 289.52 MIN 1/8 INT 15 AC WTS BIG SYC 24.36 SUR 1 AC BIG SYC 150.25
13932 GROSE ROBERT ETAL 13953 HALL O L HRS	SUR .25 AC BELL CK 145.10 2/24 & 1/2 OF 1/3 OF 2/24 INT 17.96 AC
13954 HALLOLHRS	WTS SYC MIN 2/3 OF 24.36 1/2 & 1/2 OF 1/3 OF 1/2 INT 30.77 AC BIG
13955 HALLOLHRS	SYC 0&G 2/3 OF 24.36 1/4 & 1/2 OF 1/3 OF 1/4 INT 39.32 AC BIG 24.36 SYC 0&G 2/3 OF 24.36
13997 HARVEY WILLIAM JR 14074 HOLCOMB J W	SYC O&G 2/3 OF 24.36 SUR 31.5 AC BIG SYC 193.76 SUR 1/6 & 2/8 OF 1/6 INT 120 AC MID CREEK 90.10
14074 HOLCOMB J W 14120 HOLCOMB MARY E 14152 HOLLEY AMANDA	SUR 4/6 INT 34.20 AC WTS MID CRK 119.62 SUR 20 AC BIG SYCAMORE 73.87
14153 HOLLEY AMANDA 14154 HOLLEY AMANDA	SUR 13.8 AC WTS SYCAMORE21.16SUR 20 AC WTS SYCAMORE58.23SUR 10 AC WTS BIG SYC56.06
14157 HOOVER ROBERT L	MIN 1/2 OF 1/3 OF 1/4 INT 17.96 AC WTS SYC 24.36
14234 JARVIS JOHN K 14235 JARVIS JOHN K 14236 JARVIS JOHN K 14240 JEFFERS DORIS K ETAL	1/2 OF 1/3 OF 1/4 INT 30.77 AC BIG SYC O&G 24.36 O&G 1/2 OF 1/3 OF 1/4 INT 39.32 AC BIG SYC 24.36
	LIFE EST NORMA LEE FRIEND 3 AC & 19 SQ RDS SYC SUR 55.63 SUB LOT 1(250 AC S S ELK 151 18
14286 JONES GLORIA FAYE ETAL 14293 JONES JEREMY ETAL	SUR LOT 16 2.50 AC S S ELK151.18LIFE EST SANDRA JONES ETVIR LOT15.40 AC WTS SYC SUR57.66
14294 JONES JEREMY ETAL	LIFE EST SANDRA JONES ETVIR LOT 16, 11 AC WTS SYC SUR 23,92
14311 JONES ROBERT A ETAL 14384 KUSHNER MICHAEL A	SUR .294 AC WTS BIG SYC 115.57 SUR 1/6 INT 120 AC MID CREEK 76.05
14385 KUSHNER MICHAEL A 14434 LEGG JOYCE J	SUR 1/6 INT 34.20 AC WTS MID CRK 44.90 O&G 1/2 OF 1/4 INT 3 AC WTS SYC 24.36 O&G 1/5 OF 1/4 INT 3 AC WTS PIC SYC 24.36
14434 LEGG JOYCE J 14499 LITTON DORIS M 14500 LITTON DORIS M 14501 LITTON DORIS M 14502 LITTON DORIS M 14538 MALLOW TERESAL ETVIR	O&G 1/5 OF 1/3 INT 140.65 AC WTS BIG SYC 24.36 O&G 1/5 OF 1/3 INT 136 AC WTS BIG SYC 24.36 O&G 1/5 OF 1/3 INT 234 15 AC WTS BIG SYC 24.36
14501 LITTON DORIS M 14502 LITTON DORIS M 14538 MALLOW TERESA L ETVIR	O&G 1/5 OF 1/3 INT 234.15 AC WTS BIG SYC 24.36 O&G 1/5 OF 1/2 INT 382.17 AC WTS BIG SYC 26.66 SUR 1/2 INT LOTS 17-18 MAYFAIR ADDN 118.17
14538 MALLOW TERESAL ETVIK 14539 MALLOW TERESAL ETVIR 14558 MAXEY HERMAN ETUX	SUR 1/2 INT LOTS 1/-18 MATPAIR ADDIN 110.17 SUR 1/2 INT .29 AC ELKHURST 33.03 MIN 1/6 OF 13/288 INT 106 AC WTS BIG SYC 24.36
14567 MAYO JENNIFER ETAL 14581 MCCUNE DANNY ETUX	SUR LOT 11 ELKHURST 39.98 SUR (H&T) 15 AC WTS SYC 63.78
14595 MCINTYRE GOLDIE BOGGS	TOD TIMOTHY W MCINTYRE 2.18 AC S S ELK SU 59.97
14691 MILLER WILLIAM GEORGE 14716 MONTANA CHARLOTTE 14717 MONTANA CHARLOTTE M	SUR 1/2 INT 2 AC MIDDLE CREEK22.18SUR .35 AC MIDDLE CREEK33.90SUB 60 25 AC MIDDLE CRE222.22
14717 MONTANA CHARLOTTE M 14718 MONTANA CHARLOTTE M 14727 MOORE ERIC ETUX	SUR 60.35 AC MIDDLE CR 322.33 SUR 3963 SQ FT MIDDLE CRK 22.18 SUR (T) 21.81 AC BIG SYC 223.14
	223.14
14728 MOORE ERIC ETUX 14733 MOORE GREGORY	SUR 20 AC SYC 58.23 SUR 1/4 INT 1 AC MID CRK 27.83

JAL			
	MOORE GREGORY H ETAL	SUR 29.92 AC BIG SYC	83.43
	MOORE GREGORY H ETAL MOORE PAMELA JO	SUR 70 AC BIG SYC FEE 1/3 OF 1/4 INT 25 AC BIG SYCAMORE	208.10
14748	MOORE ROBERT	SUR 1/4 INT 1 AC MID CRK	27.83
	MOORE TONY MORRIS BERTIE	SUR 1/4 INT 1 AC MID CRK SUR 18 AC SYCAMORE	27.83 57.37
	MORTON AARON S ETAL		264.99
	MORTON AARON S ETAL MORTON HATTIE MOY	MIN 6 AC WTS SYC MIN 1/6 INT 77 AC WTS BIG SYC	24.36 24.36
	MORTON HATTIE MOY	MIN 1/6 INT 99 AC WTS BIG SYC	24.36
	MORTON RAMONA NEFF JAMIE ARNOLD	SUR PT LOT 9 ELKHURST SUR 1 AC MIDDLE CREEK & ELK	26.95 119.91
15068	NICHOLS JAMES E		150.16
	NICHOLS JAMES EDWARD NOTTINGHAM BRADFORD W ETUX	FEE 1/3 OF 1/4 INT 25 AC BIG SYCAMORE	49.84
13110	NOT HINGHAM BRADFORD W ETUX	MIDDLE CREEK SUR	54.76
	NOTTINGHAM ROSE ANN ETAL	(T) SUR 1.56 AC LESS LOT MIDDLE CREEK	
	NOTTINGHAM ROSE ANN ETAL NOTTINGHAM SAMUEL HRS	SUR .83 AC LESS ROW MID CRK SUR (5.38) LOT 18 WTS SYC	34.33 41.73
15123	NOTTINGHAM SAMUEL HRS	SUR 3.50 AC WTS BIG SYC	99.93
	NOTTINGHAM SAMUEL HRS OHIO VALLEY UNIVERSITY INC	SUR 125 AC BIG SYC CB METHANE) 2/3 OF 1/18 INT 77 AC	526.49
		WTS SYC COAL (LESS	24.36
15138	OHIO VALLEY UNIVERSITY INC	C B METHANE) 2/3 OF 1/18 INT 99 AC WTS SYC COAL (LESS	24.36
15203	OSBURN GARIN CLEM ETUX	MIN 1/4 INT 36.61 AC BIG SYC	24.36
	PARSONS PAMELA L ETAL		198.53
	PREAST CONNIE JEAN PRITT AMY ETAL	SUR .81 AC SANGAMON (T) LIFE EST MILFORD PRITT .82 AC	41.29
1 5 3 1 3	DADED DOUBLE LO ETUID	MIDDLE CREEK SUR	48.68
	RADER BONNIE JO ETVIR RAMSEY DARRELL ETUX	LIFE EST TRACY BIRD 1.5 AC ADJ SUR LIFE EST ARTHUR RAMSEY 1 AC BIG	127.95
		SYC SUR (T)	93.41
	RAMSEY DAVID W II ETUX REED JOE W	SUR .39 AC WTS BIG SYC O&G 1/8 INT 50.96 AC WTS BIG SYC &	144.23
13402	KEED JOE W	MID CRK	24.36
15403	REED JOE W	MIN (C OUT) 1/10 INT 82.47 AC WTS BIG SYC	24.36
15404	REED JOE W	MIN 1/4 INT 62 AC WTS BIG SYC	24.50 34.63
	REED JOE W	MIN 1/4 OF 1/2 INT 100.55 AC MID CRK	27.68
	REED KATHI A REED KATHI A	30% OF 1/4 OF 1/6 INT 39 AC BIG SYC O&G 30% OF 1/4 OF 1/6 OF 1/2 INT 77.5 AC BIG	24.36
		SYC O&G	24.36
15408	REED KATHI A	30% OF 1/4 OF 1/6 INT 77.5 AC BIG SYC COAL	24.36
	REED KATHI A	30% OF 1/4 OF 1/6 INT 2.06 AC BIG SYC SUR	24.36
	REED THOMAS B III REED THOMAS B III	30% OF 1/4 OF 1/6 INT 39 AC BIG SYC O&G 30% OF 1/4 OF 1/6 OF 1/2 INT 77.5 AC	24.36
		BIG SYC O&G	24.36
15424	REED THOMAS B III	30% OF 1/4 OF 1/6 INT 77.5 AC BIG SYC COAL	
15425	REED THOMAS B III	30% OF 1/4 OF 1/6 INT 2.06 AC BIG SYC SUR	
15450	RICHARDSON CATHY	FEE 1/5 INT LOT WTS SYCAMORE	22.18
	ROBINSON MICHELLE LYNN ROGERS DIMPLE	SUR PT OF 12214 SQ FT SYC SUR 6 AC WTS BIG SYC	211.56 77.35
15489	ROGERS DIMPLE	SUR 6 AC WISBIGSYC SUR LOT ADONIJAH	48.68
15490	ROGERS DIMPLE	SUR (T) LOT BIG SYC	98.19
	ROGERS DIMPLE ROGERS DIMPLE ETAL	SUR 1 AC BIG SYC SUR LOT BIG SYC	145.10 37.39
15493	ROGERS JOHN	SUR 2 AC WTS BIG SYC	27.83
	ROGERS JOHN ROGERS JOHN	SUR LOT ADONIJAH SUR 1 AC BIG SYC	26.95 36.52
	ROGERS JOHN	MIN 1 AC WTS BIG SYC	24.36
15497	ROGERS JOHN C SR ETUX	SUR 3.79 AC LITTLE SYC	46.06
	ROGERS JOHN ETAL ROGERS JOHN ETUX	SUR 1 AC WTS BIG SYC SUR 10 AC WTS BIG SYC	26.52 49.11
	ROGERS JOHN ETUX	SUR 20 AC BIG SYC	61.27
	ROGERS JOHN ETUX	SUR 10 AC BIG SYC	40.42
	ROGERS JOHN ETUX ROSS-KUHN BETH RAINBOW	SUR 11 AC BIG SYC SUR .16 AC S S ELK	41.29 27.83
15506	ROSS-KUHN BETH RAINBOW	SUR .26 AC S S ELK	22.18
	SCHINTZ MICHAEL SCREAMING EAGLE COAL LLC	SUR .25 AC SYC EAGLE COAL SEAM 75 AC WTS BIG	23.92
15550	SCREAMING EAGLE COAL LLC	SYCAMORE	24.36
15557	SCREAMING EAGLE COAL LLC	COAL T-3 EAGLE SEAM 1274.10 AC	75.32
15558	SCREAMING EAGLE COAL LLC	BELL CREEK COAL EAGLE SEAM 51.06 AC WTS	13.32
15550	SCREAMING EAGLE COAL LLC	MID CREEK COAL EAGLE SEAM 35 AC WTS MID CREEK	24.36
	SCREAMING EAGLE COAL LLC	COAL EAGLE SEAM 55 AC WIS MID CREEK COAL EAGLE SEAM 55.5 AC WIS MID CREEK	
	SCREAMING EAGLE COAL LLC	COAL EAGLE SEAM 36 AC WTS MID CREEK	24.36
15562	SCREAMING EAGLE COAL LLC	1/7 OF 1/3 INT EAGLE SEAM 2.9 AC WTS BIG SYCAMORE COAL	24.36
15563	SCREAMING EAGLE COAL LLC	1/2 INT EAGLE SEAM .25 AC WTS BIG	
15564	SCREAMING EAGLE COAL LLC	SYC COAL 1/2 INT EAGLE SEAM .50 AC LIZEMORE	24.36
15504	SCREAMING EAGLE COAL LLC	COAL	24.36
15565	SCREAMING EAGLE COAL LLC	COAL MIDDLE KITTANNING 55 AC	24.26
15566	SCREAMING EAGLE COAL LLC	MID CRK & LEATHERWOOD COAL EAGLE SEAM 81.10 AC MID CRK &	24.36
		LEATHERWOOD	24.36
15567	SCREAMING EAGLE COAL LLC	COAL 1/6 INT COAL MD OUT 77 AC WTS BIG SYC	24.36
15568	SCREAMING EAGLE COAL LLC	COAL EAGLE SEAM 4099.18 AC WTS SYC :	
	SCREAMING EAGLE COAL LLC SCREAMING EAGLE COAL LLC	COAL EAGLE SEAM 39 AC BIG SYCAMORE COAL T-3 EAGLE SEAM 57 AC WTS SYC CREEK	
	SCREAMING EAGLE COAL LLC	COAL I-S EAGLE SEAM 57 AC WIS SYC CREEK COAL EAGLE SEAM 25 AC WTS MID CREEK	
	SCREAMING EAGLE COAL LLC	COAL 1/4 INT EAGLE SEAM 111 AC	
15573	SCREAMING EAGLE COAL LLC	WTS MID CREEK COAL 1/4 INT EAGLE SEAM 50 AC	24.36
		WTS MID CREEK	24.36
15574	SCREAMING EAGLE COAL LLC	COAL 1/4 INT EAGLE SEAM 165 AC	24.36
15575	SCREAMING EAGLE COAL LLC	WTS MID CREEK COAL 1/4 INT EAGLE SEAM 77.75 AC	24.36
		WTS MID CRK	24.36
	SHULZE GRACE E SIMPSON NELL JEAN	SUR 25.75 AC MIDDLE CREEK FEE 1/11 INT 36.13 AC LESS ROW WTS SYC	120.78 34.48
15606	SIMPSON NELL JEAN	SUR (T) 1/11 INT 1 AC WTS SYCAMORE	22.18
	SIMPSON NELL JEAN SIMPSON NELL JEAN	SUR 1/11 INT 6 AC & ROW WTS SYCAMORE MIN 1/11 INT 6 AC WTS SYCAMORE	22.18 24.36
15609	SIMPSON NELL JEAN	MIN 1/11 INT 1 AC WTS SYCAMORE	24.36 24.36
15610	SIMPSON NELL JEAN	MIN 1/11 OF 5/12 INT 90 AC WTS SYCAMORE & BELL	24.36
15611	SIMPSON NELL JEAN	O&G 1/11 OF 5/12 INT 33.75 AC WTS	∠ 1 .30
		SYCAMORE & BELL	24.36
15612	SIMPSON NELL JEAN	O&G 1/11 OF 5/12 INT 170.19 AC WTS SYCAMORE & BELL	25.50
	SIMPSON NELL JEAN	MIN 1/11 INT 3.87 AC WTS SYC	24.36
	SIZEMORE EMILY SIZEMORE EMILY	SUR 16.75 AC BELL CRK SUR T 2 AC BELL CRK	114.70 72.13
15655	SIZEMORE ROBERT OWEN	SUR 5.49 AC BELL CREEK	460.46
	SKIDMORE WENDY DAWN	FEE LOTS 16 & 17 ELKHURST	62.28
	TANNER JERRY ETAL TANNER KATHLEEN EST		114.70 216.77
15825	TANNER KATHLEEN EST		281.08
	TAYLOR CARL TAYLOR CARL	SUR 3/8 OF 1/6 INT 120 AC MID CREEK SUR 1/8 OF 1/6 INT 120 AC MID CREEK	41.00 27.03
15848	TAYLOR JOSHUA ETUX	SUR .5 AC WTS SYC	153.36
	TAYLOR REBECCA ETAL	FEE LOTS 30-31-32 & 20 FT S ELK	65.18
	TAYLOR RETHA TAYLOR RITCHIE	SUR 2.50 AC LESS LOT MID CRK SUR 43.23 AC WTS SYCAMORE	93.41 188.55
	TAYLOR TIMMY ETAL		260.23
	THOMAS ROBERT L SR ETUX TRUMAN ARTHUR ETAL		171.45 207.22
15921	TRUMAN ARTHUR ETUX		80.82
	TRUMAN ARTHUR WESLEY ETUX TRUMAN RUTH A		131.20 262.38
	TRUMAN RUTH A TRUMAN RUTH A	SUR (2 73) LOT 12 WTS SYC	262.38 142.51
	WILLIAMS GARY	SUR 2.29 AC S S ELK (LOT 18)	62.14
	WILLIAMS GARY WOODS TRAVIS ETAL	SUR 2.5 AC MID CREEK	28.26 116.45
16139	WOODS TRAVIS ETAL	SUR 1.5 AC MID CREEK	56.50
	WORKMAN JOHN FLOYD		121.65
	WORTHINGTON JOHN J WORTHINGTON JOHN J	MIN 1/2 OF 1/18 INT 2 AC WTS BIG SYC MIN 1/2 OF 1/18 INT 77 AC WTS BIG SYC	24.36 24.36
16156	WORTHINGTON JOHN J	MIN 1/2 OF 1/36 INT 50 AC WTS BIG SYC	24.36
	WORTHINGTON JOHN J WORTHINGTON JOHN J	MIN 1/2 OF 1/18 INT 99 AC WTS BIG SYC COAL 1/2 OF 1/18 INT 25 AC WTS BIG SYC	
16159	WORTHINGTON JOHN J	MIN 1/2 OF 1/36 INT 9.5 AC WTS BIG SYC	24.36
	WYANT LESLIE ETAL		52.30
TINTE			002 (7
	N DISTRICT ANDERSON DUSTIN	SUR 1 AC N S ELK	293.67
16566	N DISTRICT	LOT 56 1/6 INT & 1/30 INT .52 AC JACKS	
16566 16582	N DISTRICT ANDERSON DUSTIN ARMSTEAD CHARLES V ETUX	LOT 56 1/6 INT & 1/30 INT .52 AC JACKS BEND SUR	31.87
16566 16582 16595	N DISTRICT ANDERSON DUSTIN	LOT 56 1/6 INT & 1/30 INT .52 AC JACKS BEND SUR FEE 3/5 INT 100 AC N S ELK O&G 12.50% OF 2739/15000 INT 238	31.87 379.25
16566 16582 16595 16633	N DISTRICT ANDERSON DUSTIN ARMSTEAD CHARLES V ETUX ATKINSON JAMES HRS BARNES ELIZABETH C	LOT 56 1/6 INT & 1/30 INT .52 AC JACKS BEND SUR FEE 3/5 INT 100 AC N S ELK O&G 12.50% OF 2739/15000 INT 238 WTS QU SHOALS	31.87
16566 16582 16595 16633	N DISTRICT ANDERSON DUSTIN ARMSTEAD CHARLES V ETUX ATKINSON JAMES HRS	LOT 56 1/6 INT & 1/30 INT .52 AC JACKS BEND SUR FEE 3/5 INT 100 AC N S ELK O&G 12.50% OF 2739/15000 INT 238 WTS QU SHOALS O&G 12.50% OF 2739/15000 INT 1276.06	31.87 379.25 24.36
16566 16582 16595 16633	N DISTRICT ANDERSON DUSTIN ARMSTEAD CHARLES V ETUX ATKINSON JAMES HRS BARNES ELIZABETH C	LOT 56 1/6 INT & 1/30 INT .52 AC JACKS BEND SUR FEE 3/5 INT 100 AC N S ELK O&G 12.50% OF 2739/15000 INT 238 WTS QU SHOALS	31.87 379.25 24.36 24.36

BIRCH RUN

40.13

	C	Λ	
	•	_	

UNION DISTRUCT continued from pre-impose precent set of the set o	DELIN	QUENT REAL ESTATE LIST		LEG
BEND 115-33 16651 BATTLEGROUND MINISTRIES INS IER LOT J ACKS BEND 80.00 16658 BATTLEGROUND MINISTRIES INS IER LOT J ACKS BEND 92.00 1679 BOARD JANNETTE 51.00 1673 BOARD JANNETTE 51.00 1673 BOARD JANNETTE (C) CUT J1 4 OF L/6 OF L2 INT 78 AC 1673 BOARD JANNETTE (C) CUT J1 4 OF L/6 OF L2 INT 78 AC 1673 BOARD JANNETTE (C) CUT J1 4 OF L/6 OF L2 INT 78 AC 1674 BOGGS C T IRS SUR 6 AC WTS PORTER 23.34 1679 BROWN PIELEMY SUR 15A AC SS LEX 84 ACKS BEND 23.93 16825 BURDETTE CONNER PATRICK EE 14 OF L2 INT 4 AC WTS FILE Z2 23.43 1683 BURDETTE WILLIAM MAY SUR 4 SOW L37 AC WTS LAW 2.77.16 13.14 1644 BURDETTE WILLIAM FETAL SUR 4 SOW L37 AC WTS BIG LAUREL 73.33 16457 CALDWELL GINA RENEE SUR 157 AC WTS BIG LAUREL 75.37 16458 BURDETTE WILLIAM FETAL SUR 4 SOW L37 AC WTS BIG LAUREL 75.37 16458 CALLISON GEORGIA Y IRS MIN (100 CF 12 INT 58 AC PORTE	UNIO	N DISTRICT continued from previous p		
1665 BATTLEGROUND MINISTRIES INC. SUR LOT 5 (2003 QFT) JACKS BEND 46.03 16652 BATTLEGROUND MINISTRIES INC. SUR LOT 5 (2003 QFT) JACKS BEND 21.03 16654 BATTLEGROUND MINISTRIES INC. SUR LT 3 JACKS BEND 25.03 16658 BEAN BRENDA LIDECOME SUR LT 3 JACKS BEND 26.08 16738 BOARD JANNETTE CUT 114 OF 16 OF 12 INT 78 AC 24.36 16738 BOARD JANNETTE CUT 114 OF 16 OF 12 INT 78 AC 24.36 16748 BOGGS C T HRS SUR 50 AC WTS PORTER 33.44 1679 BROWN PALLA SUR 30 AC WTS PORTER 33.44 1679 BROWN PALLA SUR 50 AC WTS PORTER 33.44 1679 BROWN PALLA SUR 30 AC WTS PORTER 33.43 16818 BURDETTE WILLIAM E FAL SUR 22 AC S S 14 K & JACKS BEND 32.84 1684 BURDETTE WILLIAM E FAL SUR 15 AC WTS PORTER 33.43 1685 CALLISON GEORGIA Y HRS SUR 15 AC WTS FORTER 33.64 1686 CALLISON GEORGIA Y HRS SUR 15 AC WTS FORTER 24.36 16882 <t< td=""><td>16650</td><td>BATTLEGROUND MINISTRIES INC</td><td>· · · · · · · · · · · · · · · · · · ·</td><td>115.43</td></t<>	16650	BATTLEGROUND MINISTRIES INC	· · · · · · · · · · · · · · · · · · ·	115.43
1665 BATTLEGROUND MINISTRIES INC SUR 17.3 JACKS BEND 99.98 1665 BEAN RRENDA L HOLCOME SUR 105 XEX 105 X5 JACKS BEND 26.08 1673 BOARD JANNETTE KIN 105 KEX 105 K				86.03
1665 BATTLEGROUND MINISTRIES INC SUR 105X282/105X75 JACKS BEND 26.08 1653 BOARD JANNETTE MIN 14 OF 16 INT 6 AC WTS PORTER 24.36 1673 BOARD JANNETTE MIN 14 OF 16 INT 6 AC WTS PORTER 24.36 1674 BOGGS CT TIRS SUR 6 AC WTS PORTER 23.35 1674 BOGGS CT TIRS SUR 6 AC WTS PORTER 23.35 1675 BOROW NULLIAM DAVID FTW SUR 5 AC WTS PORTER 27.35 1678 BOROW NULLIAM DAVID FTW SUR 22 AC S FLK & JACKS BEND 39.48 16825 BURDETTE CONDOR PATRICK SUR 22 AC S S FLK & JACKS BEND 27.35 16849 BURDETTE WILLIAM FETAL SUR 14 AC WTS ELK & JACKS BEND 27.42 16849 BURDETTE WILLIAM FETAL SUR 14 AC WTS BURL 13.13 186 16849 BURDETTE WILLIAM FETAL SUR 15 WILL 01 AR ENERE 24.36 16850 CALLISON GEORGIA Y HRS MIN 1/0 OF 12 AL WTS 14 ORTER 24.36 16865 CALLISON GEORGIA Y HRS MIN 1/0 OF 12 AL WTS 14 ORTER 24.36 16889 CALLISON GEORGIA Y HRS MIN 1/0 OF 12 AL WTS 34 C PORTER 24.				
16737 BOARD JANNETTE MIN 14 0F 16 INT 6 AC WTS PORTER 24.36 16738 BOARD JANNETTE WTS PORTER MIN 24.36 16738 BOARD JANNETTE WTS PORTER MIN 24.36 16738 BOARD JANNETTE SUR 50.4C WTS PORTER 25.35 16749 BOGOS C T HRS SUR 50.4C WTS PORTER 25.36 16759 BROWN WELLM M DAVID FTUX SUR 22.4C S SELK 4. LKS BEND 32.16 16789 BURDETTE CHARLES E R FE 14 OF 12 INT 4.4C WTS FILK 24.36 16825 BURDETTE WILLIAM FETAL SUR LSS 50 FT STRIP 3.10 AC N S ELK 27.16 31.89 16841 BURDETTE WILLIAM FETAL SUR 1.57.AC WTS BIG LAUREL 31.31 1646 BURDETTE WILLIAM FETAL SUR 1.57.AC WTS BIG LAUREL 31.31 1646 BURDETTE WILLIAM FETAL SUR 1.57.AC WTS BIG LAUREL 31.32 16385 CALLISON GEORGIA Y HRS MIN 10.00 F1 21 NT 16 AC CONTER 34.36 16885 CALLISON GEORGIA Y HRS MIN 10.00 F1 24 NT 23 AC PORTER 24.36 16886 CALLISON GEORGIA Y HRS MIN 10.00 F1 24 NT 23 AC PORTER 24.36 </td <td></td> <td></td> <td></td> <td></td>				
16738 BOARD JANNETTE (C OUT) 14 OF 1/6 OF 1/2 NT 78 AC 16748 BOGGS CT HIRS SUR 6AC WTS PORTER 25.95 16748 BOGGS CT HIRS SUR 6AC WTS PORTER 15.44 16789 BROWN PALLA SUR 5AC WTS PORTER 272.38 16780 BROWN PALLA SUR 5AC WTS PORTER 272.38 16780 BROWN PALLA SUR 5AC WTS PORTER 272.38 16859 BROETTE CORNOR PARICK SUR 5A CWTS PORTER 273.3 16859 BURDETTE WILLIAM F FTAL SUR 5A CWTS PORTER 273.3 16850 GALDETTE WILLIAM F FTAL SUR 35 AC WTS BIG LAUREL 286.72 16846 BURDETTE WILLIAM F FTAL SUR 5A CWTS BORTER 21.36 16857 CALDWELL GUNA RENEE SUR LOT WTS PORTER 21.36 16868 CALLISON GEORGIA Y HRS MIN 1/10 OF 1/2 NT 1/6 AC PORTER 24.36 16886 CALLISON GEORGIA Y HRS MIN 1/10 OF 1/2 NT 1/6 AC PORTER 24.36 16886 CALLISON GEORGIA Y HRS MIN 1/10 OF 1/2 NT 1/6 AC PORTER 24.36 16887 CALLISON GEORGIA Y HRS MI				
				24.30
1674 BOGOS CT HIRS SUR 50 AC WTS PORTER 13.44 16779 BROWN PRULA SUR 50 AC WTS PORTER 13.46 16780 BROWN PULLIAM DAVID ETUX SUR 55 AC WTS PORTER 272.38 16790 BROWN WILLIAM DAVID ETUX SUR 52 AC SE SI K & JACKS BEND 23.46 16790 BROWN WILLIAM DAVID ETUX SUR 22 AC SE SI K & JACKS BEND 24.36 16829 BURDETTE CONDER PATRICK 27.33 24.36 16839 BURDETTE WILLIAM ETAL SUR JS AC WTS BIG LAUREL 26.672 16449 BURDETTE WILLIAM ETAL SUR JS AC WTS BIG LAUREL 27.33 16457 CALDWELL GIAN ARNEE SUR LOT WTS PORTER 24.36 16858 CALLISON GEORGIA Y HES MIN 1/0 INT 44 AC WTS PORTER 24.36 16858 CALLISON GEORGIA Y HES MIN (COAL OUT) 1/10 INT 43 AC 24.36 16859 CALLISON GEORGIA Y HES MIN 1/20 INT 44 AC WTS PORTER 24.36 16859 CALLISON GEORGIA Y HES MIN 1/20 INT 43 AC PORTERS 24.36 16859 CALLISON GEORGIA Y HES MIN 1/20 INT 42 AC PORTERS CERES 24.36			WTS PÓRTER MIN	
1679 BROWN FRULA SUR 35 AC S S LLK & JACKS BEND 32.16 1678) BROWN WILLAM DAVID ETVX SUR 5.2 XPS FORTER 27.23 1679) BROWN WILLAM DAVID ETVX SUR 5.2 XPS FORTER 27.33 16825 BURDETTE CONNOR PATRICK 27.43 16836 BURDETTE CONNOR PATRICK 27.43 16841 BURDETTE WILLAM FETAL SUR LESS OFT STRP 3.104 AC N S ELK 27.16 16841 BURDETTE WILLAM FETAL SUR LESS OFT STRP 3.104 AC N S ELK 27.16 16475 BURDETTE WILLAM FETAL SUR 1.57 AC WTS BIG LAUREL 23.66 16476 BURDETTE WILLAM RETEL SUR 1.57 AC WTS BIG LAUREL 23.66 16870 CALLISON GEORGIA Y HES MIN 100 FI 21 NT 165 AC PORTER 24.36 16885 CALLISON GEORGIA Y HES MIN 110 OF 1/21 NT 13 AC 29.06 16886 CALLISON GEORGIA Y HES MIN 110 OF 1/21 NT 13 AC 24.36 16886 CALLISON GEORGIA Y HES MIN 110 OF 1/21 NT 13 AC 23.66 16886 CALLISON GEORGIA Y HES MIN 110 OF 1/21 NT 13 AC 23.67 16887 CALLISON GEORGIA Y HES MIN 110				
16790 BROWN WILLIAM DAVID ETUX SUR 22A CS S ELK & JACKS BEND 39.98 16825 BURDETTE CONNOR PATRICK LIFE EST WILLIAM BURDETTE ETAL 22.66 16841 BURDETTE CONNOR PATRICK ZAT WISTABOUT SUR 27.83 16843 BURDETTE WILLIAM SUR LESS 50 FT STRP 3.04 AC N S ELK 27.16 24.66 16441 BURDETTE WILLIAM FTAL SUR JACK ST SIG LAUREL 24.67 16446 BURDETTE WILLIAM FETAL SUR JACK ST BIG LAUREL 24.66 22 16484 BURDETTE WILLIAM FETAL SUR JACK ST BIG LAUREL 24.56 24.36 16785 CALLISON GEORGIA Y IRS MIN 100 INT 44 AC WTS PORTER 24.36 16885 CALLISON GEORGIA Y IRS MIN 100 OF 1/2 INT 130 AC 24.36 16886 CALLISON GEORGIA Y IRS MIN 100 OF 1/2 INT 130 AC 24.36 16887 CALLISON GEORGIA Y IRS MIN 100 OF 1/2 INT 130 AC 24.36 16886 CALLISON GEORGIA Y IRS MIN 100 OF 1/2 INT 130 AC 24.36 16887 CALLISON GEORGIA Y IRS MIN 100 OF 1/2 INT 130 AC 24.36 16886 CALLISON	16779	BROWN JEREMY	SUR .135 AC S S ELK & JACKS BEND	32.16
16625 BURDETTE CHARLES E SR FEE 1/4 OF 1/2 INT 4AC WTS ELK 24.36 16629 BURDETTE ROBERT ETAL 2AC TWISTABOUT SUR 27.33 16339 BURDETTE ROBERT ETAL SUR & ESS OF TSRIP 3.104 AC N S ELK 27.31 16346 BURDETTE WILLIAM FETAL SUR & LSX AC WTS BIG LAUREL 22.62 1647 BURDETTE WILLIAM FETAL SUR JA AC WTS BIG LAUREL 25.62 1648 BURDETTE WILLIAM FETAL SUR JA AC WTS BIG LAUREL 27.33 1687 CALDWELL GINA RENEE SUR LOT WTS PORTER 24.36 1688 CALLISON GEORGIA Y IRS MIN 1/10 OT 1/4 AC WTS PORTER 24.36 16885 CALLISON GEORGIA Y IRS MIN 1/10 OT 1/2 INT 163 AC PORTER SCREE 43.36 PORTER CREEK 24.36 16886 CALLISON GEORGIA Y IRS MIN 1/10 OT 1/2 INT 130 AC 24.36 16887 CALLISON GEORGIA Y IRS MIN 1/10 OT 1/2 INT 134 AC 24.36 16888 CALLISON GEORGIA Y IRS MIN 1/10 OT 1/2 INT 134 AC 24.36 16889 CALLISON GEORGIA Y IRS MIN 1/10 OT 1/2 INT 134 AC 25.27 16893 CALLISON GEORGIA Y IRS				
2.AC TWISTABOUT SUR 27.83 16339 BURDETTE WILLIAM SUR LESS OF TSTRIP.31/04.04. NS ELK. 277.16 1644 BURDETTE WILLIAM FETAL. SUR 34.06. WTS LAUREL 23.62 1645 BURDETTE WILLIAM FETAL. SUR 35.06. WTS BIG LAUREL 27.62 1647 BURDETTE WILLIAM FETAL. SUR 35.07. WTS BIG LAUREL 175.37 1687 CALDWELL CINA RENEE SUR LOT WTS PORTER 24.36 1688 CALLISON GEORGIA Y HES MIN (COAL OUT) 1/10 INT 45.02 PORTER 24.36 16886 CALLISON GEORGIA Y HES MIN (COAL OUT) 1/10 INT 43.02 24.36 16886 CALLISON GEORGIA Y HES MIN 1/10 OF 1/24 INT 239.04 PORTERS 24.36 16886 CALLISON GEORGIA Y HES MIN 1/10 OF 1/24 INT 239.04 PORTERS 24.36 16880 CALLISON GEORGIA Y HES MIN 1/10 OF 1/24 INT 239.04 PORTERS 24.36 16880 CALLISON GEORGIA Y HES MIN 1/10 OF 1/24 INT 239.04 PORTERS 24.36 16880 CALLISON GEORGIA Y HES MIN 1/10 OF 1/24 INT 239.04 PORTERS 24.36 16890 CALLISON GEORGIA Y HES MIN 1/10 OF 1/24 INT 239.04 PORTERS 24.36	16825	BURDETTE CHARLES E SR		
16389 BURDETTE ROBERT ETAL SUR LESS 50 FT STIP 3.104 AC N S ELK 27.16 16341 BURDETTE WILLIAM F ETAL SUR & ROW US 37 AC WTS BIG LAUREL 22.02 16347 BURDETTE WILLIAM F ETAL SUR 3.70 WTS BIG LAUREL 22.02 16348 BURDETTE WILLIAM F ETAL SUR 3.70 WTS BIG LAUREL 22.02 16387 CALDWELL GINA RENEE SUR 1.07 WTS PORTER 23.31 16385 CALUSON GEORGIA Y IRS MIN 1/0 ON 14 AC WTS PORTER 24.36 16385 CALUSON GEORGIA Y IRS MIN 1/10 ON 14 3 AC PORTER 24.36 16386 CALUSON GEORGIA Y IRS MIN 1/10 ON 1/2 INT 140 AC PORTER CREEK 24.36 16387 CALUSON GEORGIA Y IRS MIN 1/10 ON 1/2 INT 43 AC PORTER CREEK 24.36 16889 CALUSON GEORGIA Y IRS MIN 1/10 ON 1/2 INT 43 AC PORTER CREEK 24.36 16890 CALUSON GEORGIA Y IRS MIN 1/10 ON 1/2 INT 43 AC PORTER CREEK 24.36 16890 CALUSON GEORGIA Y IRS MIN 1/10 ON 1/2 INT 43 AC PORTER CREEK 24.36 16890 CALUSON GEORGIA Y IRS SUR 3/2 AC LOT QUEN SHOALS 35.2	16829	BURDETTE CONNOR PATRICK		27.83
1646 BURDETTE WILLIAM FETAL SUR 1.34 AC WTS BIG LAUREL 22.62 16478 BURDETTE WILLIAM FETAL SUR 3.57 AC WTS BIG LAUREL 27.57 16488 CALDWELL GINA RENEE SUR 1.57 AC WTS BIG LAUREL 27.53 16887 CALDWELL GINA RENEE SUR 1.07 WTS PORTER 24.36 16883 CALDWELL GINA RENEE SUR 1.07 WTS PORTER 24.36 16885 CALLISON GEORGIA Y HRS MIN 1/0 INT 44 AC WTS PORTER 24.36 16886 CALLISON GEORGIA Y HRS MIN 1/0 ON T 43 AC TO TS 0.AC PORTER CREEK 24.36 16887 CALLISON GEORGIA Y HRS MIN 1/10 ON T 43 AC PORTER CREEK 24.36 16889 CALLISON GEORGIA Y HRS MIN 1/10 ON T 43 AC PORTER CREEK 24.36 16890 CALLISON OFORGIA Y HRS MIN 1/10 ON T 43 AC PORTER CREEK 24.36 16891 CALLISON OFORGIA Y HRS MIN 1/10 ON T 43 AC 24.36 16892 CALLISON OFORGIA Y HRS MIN 1/10 ON T 42 AC 75.36 16890 CALLISON OFORGIA Y HRS MIN 1/10 ON T 43 AC 73.56 16991 CALL	16839	BURDETTE ROBERT ETAL		
1647 BURDETTE WILLIAM F ETAL. SUR. 37A CWTS BIG LAUREL 286.72 16484 BURDETTE WILLIAM F ETAL. SUR 157A CWTS BIG LAUREL. 75.37 16878 CALDWELL GINA RENEE SUR LOT WTS PORTER 31.89 16885 CALLISON GEORGIA Y HRS MIN 1/0 INT 44 AC WTS PORTER 24.36 16886 CALLISON GEORGIA Y HRS MIN 1/0 INT 45 AC PORTER 24.36 16886 CALLISON GEORGIA Y HRS MIN 1/0 IO 12 INT 165 AC PORTERS CREEK 24.36 16886 CALLISON GEORGIA Y HRS PORTER CREEK 24.36 16889 CALLISON OEORGIA Y HRS PORTER CREEK 24.36 16890 CALLISON OEORGIA Y HRS MIN 1/0 OF 1/24 INT 239 AC PORTERS 24.36 16890 CALLISON JOHINNE P SUR 3/9 KINT 49 AC LACKS BEND 53.257 16692 CARTER ELIZABETH MIN 52 AC LOT QUEEN SHOALS 36.52 16992 CARTER ELIZABETH MIN 52 AC LOT SUEEN 31.87 16992 CARTER ELIZABETH MIN 52 AC LOT SUEEN 31.87 16992 CARTER ELIZABETH MIN 52 AC LUSY C5.64 1706 13.87 16994 CARTER EL				
1637 CALDWELL GINA RENEE SUR LOT WTS PORTER 31.89 16387 CALDWELL GINA RENEE SUR LOT WTS PORTER 24.36 16883 CALLISON GEORGIA Y HRS MIN (COAL OUT) 1/10 INT 45 AC PORTER 24.36 16886 CALLISON GEORGIA Y HRS MIN (COAL OUT) 1/10 INT 45 AC PORTERS CREEK 24.36 16886 CALLISON GEORGIA Y HRS PORTER CREEK 24.36 16886 CALLISON GEORGIA Y HRS PORTER CREEK 24.36 16888 CALLISON OEORGIA Y HRS PORTER CREEK 24.36 16890 CALRISON OEORGIA Y HRS PORTERS CREEK 24.36 16890 CALLISON OEORGIA Y HRS MIN 1/10 OF 1/24 INT 239 AC PORTERS 24.36 16990 CALLISON ODINNIE P SUR 49% INT 49 AC 1ACKS BEND 53.25 1693 CARTER ELIZABETH MIN 52 AC LID SY TS BLUE CREEK 24.36 16990 CARTER ELIZABETH SUR 33 AC CAMP CRK 119.37 1699 CLARVENGER SAMUEL A ETUX SUR 33 AC CAMP CRK 119.37 16990 CARTER ELIZABETH SUR 33 AC CAMP CRK 119.37 1699 CARTER ELIZABETH SUR 33 AC CAMP CRK <t< td=""><td></td><td></td><td></td><td></td></t<>				
16879CALDWELL GINA RENEESUR LOT WTS PORTER24.3616883CALLISON GEORGIA Y HRSMIN 1/0 INT 44 AC WTS PORTER24.3616885CALLISON GEORGIA Y HRSMIN 1/0 ONT 45 AC PORTER CREEK24.3616887CALLISON GEORGIA Y HRSMIN 1/0 ONT 1/1 D'N T4 3AC24.3616888CALLISON GEORGIA Y HRSMIN 1/0 ONT 1/1 D'N T4 3AC24.3616889CALLISON GEORGIA Y HRSMIN 1/0 ONT 1/1 D'N T4 3AC24.3616889CALLISON OEORGIA Y HRSMIN 1/0 ONT 1/3 AC24.3616890CALLISON OEORGIA Y HRSMIN 1/0 ONT 1/3 AC24.3616890CALLISON OORGIA Y HRSMIN 1/10 ONT 43 AC24.3616980CALLISON OORDRIFESUR 5/2 AC LOT QUEEN SHOALS36.5216991CARTER ELIZABETHMIN 5/2 AC WTS BULL CREEK28.9816994CHAMBERS PAUL D ETUXLOT 50 16/1 NT 4/3 OINT 5/2 AC JACKS25.6417070CONNER CHESSIE HRSFEE 38 OF 5% INT 5/A CLIL SYC51.6417070CONNER CHESSIE HRSFEE 38 OF 5% INT 5/A CLIL SYC51.6417071CONRER CHESSIE HRSFEE 38 OF 5% INT 5/A CLIL SYC51.6417111COOPER DAVID R ETALSUR 3/A CAP CRK11.9317115COOPER DAVID R ETALSUR 3/A CAP CRK11.9317116COOPER DAVID R ETALSUR 3/A CAP SELK40.6117117COOPER ALD ANYONNE ETALSUR 3/A CAP SELK40.6317118COOPER OLVID R ETALSUR 3/A CAP SELK40.6317119COOPER ALD ANDER A CUN SALVANDER AC SERVEN 24.44 <t< td=""><td></td><td></td><td></td><td></td></t<>				
16883 CALLISON GEORGIA Y HRS MIN 1/10 INT 44 AC WTS PORTER 24.36 16885 CALLISON GEORGIA Y HRS MIN 1/10 INT 163 AC PORTERS CEEK 24.36 16886 CALLISON GEORGIA Y HRS MIN 1/10 OF 12 NT 165 AC PORTERS CEEK 24.36 16886 CALLISON GEORGIA Y HRS MIN 1/10 OF 12 NT 165 AC PORTERS CEEK 24.36 16889 CALLISON GEORGIA Y HRS MIN 1/10 OF 1/24 INT 239 AC PORTERS 24.36 16889 CALLISON GEORGIA Y HRS MIN 1/10 OF 1/24 INT 239 AC PORTERS 24.36 16890 CALLISON GEORGIA Y HRS MIN 1/10 OF 1/24 INT 239 AC PORTERS 24.36 16891 CAMP ASSOCIATES SUR 49% INT 49 AC JACKS BEND 63.45 31.87 16930 CARTER ELIZABETH MIN 32 AC WTS BLUE CREEK 28.98 16945 CHAMBERS ADLL D ETUX SUR 35 AC CAMP CRK 119.87 17060 CONNER CHESSE HRS FEE 38 OF 58 INT 54 AC LLL SYC 75.46 17070 CONNER CHESSE HRS FEE 38 OF 58 INT 54 AC LLL SYC 61.13 17071 CONNER CHESSE HRS FEE 38 OF 58 INT 54 AC LLL SYC 66.6 17110 COOPER DAVID R ETAL				
$\begin{array}{c} CREEk & - 24.36 \\ I6886 & CALLISON GEORGIA Y HRS \\ MIN 1/100 & I2 NT 165 AC PORTER CREEK & 43.36 \\ I6887 & CALLISON GEORGIA Y HRS \\ MIN (COAL OUT) 1/10 INT 13A AC \\ PORTER CREEK & 24.36 \\ I6889 & CALLISON GEORGIA Y HRS \\ MIN (IOAL OUT) 1/10 INT 13A AC \\ PORTERS CREEK & 24.36 \\ I6890 & CALLISON GEORGIA Y HRS \\ MIN 1/10 OF I24 INT 239 AC PORTERS \\ CREEK & 24.36 \\ I6890 & CALLISON GEORGIA Y HRS \\ IND NID NID OFI I24 INT 39A CACKS BEND 53.2 \\ I6890 & CAMP ASSOCIATES \\ SUR 4978 NIT 49A CACKS BEND 53.2 \\ CARP ASSOCIATES \\ SUR 1978 NID 49A CACKS BEND 53.2 \\ I6990 CALEAVENGER SAMUELA ETUX \\ ID750 ID10 NID 151 AC ILSYC 754 \\ ID760 CONNER CHESSE HRS \\ FEE 380 OF 58 NIT 54 AC LLSYC 754 \\ 17070 CONNER CHESSE HRS \\ FEE 380 OF 58 INT 54 AC LLSYC C1.3 \\ 318 \\ 7110 COONER CHESSE HRS \\ FEE 380 OF 58 INT 54 AC LLSYC C1.3 \\ 17110 COOPER DAVID R TAL SUR 130 AC SL LSYC 13.3 \\ C120 DAVID R TAL LSST MBER 617.4 C1ACSS BEND SUR 137.4 \\ C00PER JAVID R TAL LSST MBER 617.4 CACKS BEND 101.6 \\ 71118 COOPER JAVID R TAL SUR 133.4C SELK 102.7 \\ 130 200 DAVID R TAL SUR 134.4C NSELK 135.3 \\ 17110 COOPER JAVID R TAL LSST MAC NS LSK NS $	16883	CALDWELL ORETA	MIN 1/10 INT 44 AC WTS PORTER	24.36
16886 CALLISON GEORGIA Y HRS MIN (COAL OUT) 1/10 INT 130 AC 24.36 16887 CALLISON GEORGIA Y HRS MIN (COAL OUT) 1/10 INT 130 AC 24.36 16888 CALLISON GEORGIA Y HRS MIN (COAL OUT) 1/10 INT 130 AC 24.36 16889 CALLISON GEORGIA Y HRS MIN (COAL OUT) 1/10 INT 130 AC 24.36 16890 CALLISON JOHNNEP SUR 49/A INT 49 AC LOCKS BEND 05.52 36.521 16891 CAMP ASSOCIATES SUR 49/A INT 49 AC LACKS BEND 05.23 31.87 16992 CARTER ELIZABETH MIN 52 AC WTS BLUE CREEK 28.98 16994 CHAVENGER SAMUEL A ETUX BEND SUR 31.87 16998 CLEAVENGER SAMUEL A ETUX BUR 33 AC CMP CRK 119.87 17068 CONNER CHESSIE HRS FEE 38 00 F 58 INT 5 AC LL SYC 25.64 17070 CONNER CHESSIE HRS FEE 38 AO F 58 INT 5 AC LL SYC 25.64 1708 COOK CRAIG SUR 1/07 AC S S ELK 21.01 AC 1709 CONNER CHESSIE HRS FEE 38 AO F 58 INT 5 AC LL SYC 25.64 17000 CONNER CHESSIE HRS FEE 38 AO S AC S S ELK 20.27	16885	CALLISON GEORGIA Y HRS	· · · · · ·	
PORTER CREEK 24.36 16888 CALLISON GEORGIA Y HRS MIN (COAL OUT) 1/0 INT 43 AC 24.36 16889 CALLISON GEORGIA Y HRS MIN 1/10 OF 1/24 INT 29 AC PORTERS 24.36 16890 CALLISON JOHNNE P SUR 49/A INT 49 AC LOT QUEEN SHOALS 36.52 16891 CAMP ASSOCIATES SUR 49/A INT 49 AC LACKS BEND 63.45 16932 CARTER ELIZABETH MIN 52 AC WTS BLUE CREEK 28.98 16954 CHAMBERS PAUL D ETUX LOT 56 1/6 INT 4 JOI NT. 52 AC JACKS BEND SUR 16989 CLEAVENGER SAMUEL A ETUX BUN 33 AC CAMP CRK 119.87 17068 CONNER CHESSIE HRS FEE 38 OF 5/8 INT 5 AC LLL SYC 25.64 17070 CONNER CHESSIE HRS FEE 38 OF 5/8 INT 5 AC LLL SYC 25.50 1708 COOK CRAIG SUR 1/3 AC S S LK 416.16 17117 COOPER DAVID R ETAL SUR 3/3 AC S S ELK 210.17.3 17120 COOPER ADVID R ETAL SUR 1/3 AC N S ELK 23.87 17120 COOPER DAVID R TAL SUR 1/3 AC S S ELK 20.73 17120 COOPER DAVID R TAL <td< td=""><td>16886</td><td>CALLISON GEORGIA Y HRS</td><td></td><td></td></td<>	16886	CALLISON GEORGIA Y HRS		
16888 CALLISON GEORGIA Y HRS MIN (COAL OUT) 1/10 INT 43 AC PORTERS CREEK 24.36 16889 CALLISON GEORGIA Y HRS MIN 1/10 OF 1/24 INT 239 AC PORTERS 24.36 16890 CALLISON JOHNNE P SUR. 52 AC LOT QUEEN SHOALS 36.52 16891 CAMP ASSOCIATES SUR LSS TIMBER 11.65 AC JACKS BEND 52.2.57 16939 CARTER ELIZABETH MIN 52 AC WTS BLUE CREEK 28.98 16998 CLEAVENGER SAMUEL A ETUX SUR JSA C CAMP CRK 119.87 17069 CONNER CHESSE HRS FEE 38 OF 58 INT 5 AC LL SYC 75.46 17070 CONNER CHESSE HRS FEE 38 OF 58 INT 5 AC LL SYC 25.46 1701 CONNER CHESSE HRS FEE 38 OF 58 INT 5 AC LL SYC 21.38 1701 CONNER CHESSE HRS FEE 38 OF 58 INT 5 AC LL SYC 21.38 17110 COOPER DAVID R ETAL SUR 35 AC S S ELK 27.38 17112 COOPER JAVID R ETAL SUR 13/AC S S ELK 27.38 17120 COOPER JAVID R TAL SUR 14/C ALLING ROCK 60.84 17120 COOPER JAVID R TAL SUR 14/C ALLING ROCK 60.84	16887	CALLISON GEORGIA Y HRS		24.26
	16888	CALLISON GEORGIA Y HRS		24.50
$ \begin{array}{c} {\rm CREEK} & (24) 36 \\ {\rm CALLISON JOHNNE P} \\ {\rm SUR, 52 AC LOT OUEEN SHOALS} & 36, 52 \\ {\rm I6891} & {\rm CAMP ASSOCIATES} & {\rm SUR 49\% ENT 49 AC JACKS BEND} & 63, 45 \\ {\rm I6932} & {\rm CAMP ASSOCIATES} & {\rm SUR LESS TIMBER 11.65 AC JACKS BEND} & 532, 57 \\ {\rm I6939} & {\rm CARTER ELIZABETH} & {\rm MIN S2AC WTS BLUE CREEK} & 28, 98 \\ {\rm I6954} & {\rm CHAMBERS PAUL D ETUX} & {\rm LOT 56 16 INT & 1/30 INT .52 AC JACKS} & {\rm BEND} & 532, 57 \\ {\rm I6998} & {\rm CLEAVENGER SAMUEL A ETUX} & {\rm SUR .33 AC CAMP CRK} & 119, 87 \\ {\rm I7068} & {\rm CONNER CHESSIE HRS} & {\rm FEE 3/80 OF 5/8 INT 5AC LLL SYC} & 25, 64 \\ {\rm I7070} & {\rm CONNER CHESSIE HRS} & {\rm FEE 3/80 OF 5/8 INT 5AC LLL SYC} & 25, 50 \\ {\rm I7071} & {\rm CONNER CHESSIE HRS} & {\rm FEE 3/80 OF 5/8 INT 5AC LLL SYC} & 25, 50 \\ {\rm I7071} & {\rm CONNER CHESSIE HRS} & {\rm FEE 3/80 OF 5/8 INT 5AC LLL SYC} & 25, 50 \\ {\rm I7071} & {\rm CONNER CHESSIE HRS} & {\rm FEE 3/80 OF 5/8 INT 5AC LLL SYC} & 25, 50 \\ {\rm I7171} & {\rm COOPER DAVID R ETAL} & {\rm SUR 3-5AC S S ELK} & 27, 38 \\ {\rm I7119} & {\rm COOPER OLDER TAL ETAL} & {\rm SUR 3-5AC S S ELK} & 27, 38 \\ {\rm I7119} & {\rm COOPER OLDER TAL ETAL} & {\rm SUR 3-5AC S S ELK} & 27, 38 \\ {\rm I7120} & {\rm OAVID R ETAL} & {\rm SUR 1.8AC N S ELK} & 157, 26 \\ {\rm I7120} & {\rm OAVID AETAL D ETVIR} & {\rm SUR 1.8AC N S ELK} & 157, 26 \\ {\rm I7120} & {\rm DAVID B ETAL} & {\rm SUR 1.6AC AC S S ELK} & 200, 27 \\ {\rm I7120} & {\rm CONINRGHAM ENRGY LEASEACLLC FEE 103/200 INT 6 AC LL SYC} & 26, 66 \\ {\rm I7200} & {\rm DAVID D ETAL} & {\rm FLC1} + {\rm SUR 1.6AC AC S US DULLS CREEK} & 4160, 75 \\ {\rm I7200} & {\rm DAVID D ETAL} & {\rm SUR 1.642 AC WTS DULLS CREEK} & 416, 15 \\ {\rm I7200} & {\rm DAVID B TAL} & {\rm SUR 1.642 AC WTS DULLS CREEK} & 4160, 75 \\ {\rm I7200} & {\rm DAVID D ETAL} & {\rm SUR 1.642 AC WTS DULLS CREEK} & 4160, 75 \\ {\rm I7210} & {\rm DAVID D ETAL} & {\rm SUR 1.642 AC WTS DULLS CREEK} & 4160, 75 \\ {\rm I7210} & {\rm DAVID D ETAL} & {\rm SUR 1.642 AC WTS DULLS CREEK} & 51607 \\ {\rm I7210} & {\rm DAVID D ETAL} & {\rm SUR 1.642 AC WTS S DULLS CREEK} & 51607 \\ {\rm I7210} & {\rm DAVID D ETAL} & {\rm SUR 1.76 AC & WTS MOLLS $	1 (0 0 0	CALLICON CEODOLA VUDO		24.36
16890 CALLISON JOHNNIE P SUR. 52 AC LOT QUEEN SHOALS 35.22 16891 CAMP ASSOCIATES SUR LESS TIMBER 11.65 AC JACKS BEND 63.45 16932 CARTER ELIZABETH MIN 52 AC WTS BLUE CREEK 28.98 16954 CHAMBERS PAUL D ETUX SUR 33 AC CAMP CRK 119.87 16988 CLEAVENGER SAMUEL A ETUX SUR 33 AC CAMP CRK 119.87 17068 CONNER CHESSIE HRS FEE 38 OF 58 INT 53 AC LLI SYC 25.46 17070 CONNER CHESSIE HRS FEE 38 OF 58 INT 54 AC LLI SYC 25.50 17011 CONRER CHESSIE HRS FEE 38 OF 58 INT 54 AC LLI SYC 25.50 17011 CONRER CHESSIE HRS FEE 38 OF 58 INT 54 AC LLI SYC 25.50 17011 COORER DAVID R ETAL SUR 3.5 AC S S ELK 200.27 17120 COOPER DAVID R ETAL SUR 3.5 AC S S ELK 200.27 17120 COOPER LORENTA K ETAL SUR 1.6 AC N S ELK 200.27 17120 COOPER LORENTA K ETAL SUR 1.6 AC N S ELK 200.27 17120 COOPER LORENTA K ETAL SUR 1.6 AC N S ELK 200.27 1712	16889	CALLISON GEORGIA Y HRS		24.36
16892CAMP ASSOCIATESSUR LESS TIMBER 11.65 AC JACKS BEND 532.5716939CARTER ELIZABETHMIN 52 AC WTS BLUE CREEK28.9810954CHAMBERS PAUL D ETUXLOT 56 1.6 INT & 1/30 INT. 52 AC JACKS10998CLEAVENGER SAMUEL A ETUXSUR 33 AC CAMP CRK119.8717068CONNER CHESSIE HRSFEE 3/8 0F 5/8 INT 5A AC LIL SYC25.6417070CONNER CHESSIE HRSFEE 3/8 0F 5/8 INT 5A AC LIL SYC25.5017081COOK CRAIGSUR LOT 2 VAUGHAN LAND206.7917011CONNER CHESSIE HRSFEE 3/8 0F 5/8 INT 5 AC LIL SYC25.5017081COOK CRAIGSUR LOT 2 VAUGHAN LAND206.7917112COOPER DAVID R ETALSUR 21.07 AC S S ELK416.1617112COOPER DAVID R ETALSUR 1.35 AC S S ELK27.3817119COOPER IOART AK FATALSUR 1.8AC N S FLK157.2617120COUPER LORETA K ETALSUR 1.8AC N S FLK157.2617120COUPER LORETA K ETALSUR 1.8AC N S ELK30.3017210DAVIS ALEXANDER B CSUR 1.4C FALLING ROCK60.8417200DAVIS DAVID ETALFUT of 4 SUR. 7AC N S ELK34.3117200DAVIS DAVID ETALSUR 1.604 AC WTS DULLS CREEK28.0617200DAVIS DAVID ETALSUR 1.604 AC WTS DULLS CREEK516.0717210DAVIS DAVID ETALSUR 1.604 AC WTS DULLS CREEK516.0717200DAVIS DAVID ETALSUR 1.604 AC WTS DULLS CREEK516.0717210DAVIS DAVID ETALSUR 1.604 AC WTS DULLS CREEK516.07			SUR .52 AC LOT QUEEN SHOALS	36.52
1693 CARTER ELIZABETH MIN 52 AC WTS BLUE CREEK 28.98 16954 CHAMBERS PAUL D ETUX LOT 56 1/6 INT & 1/30 INT .52 AC JACKS 16998 CLEAVENGER SAMUEL A ETUX SUR. 33 AC CAMP CRK 31.87 17068 CONNER CHESSIE HRS FEE 3/8 OF 5/8 INT 5 AC LIL SYC 75.46 17070 CONNER CHESSIE HRS FEE 3/8 OF 5/8 INT 5 AC LIL SYC 61.13 17071 CONNER CHESSIE HRS FEE 3/8 OF 5/8 INT 5 AC LIL SYC 25.60 17081 COOK CRAIG SUR 21.07 AC S S ELK 21.67 17012 COOPER ALONID R ETAL SUR 3/5 AC S S ELK 27.38 17112 COOPER GLENNA YVONNE ETAL LESS TIMBER AC 17 AC JACKS BEND SUR 101.67 17120 COOPER ALORETTA K ETAL SUR 3/5 AC S S ELK 200.27 17120 COULTER CRYSTAL D ETVIR SUR 1.6 AC ALIL SYC 26.66 17200 DAVID ALEXANDER B C SUR (2H) LOT 2 N S ELK 25.80 17200 DAVIS DAVID ETAL SUR LOT 1 3.21 AC N S ELK 30.30 17210 DAVIS DAVID ETAL SUR LOT 1 3.21 AC N S ELK 34.19 17200 DAVI				
BEND SUR 31.87 16998CLEAVENGER SAMUELA ETUXSUR. 33 AC CAMP CRK119.8717068CONNER CHESSIE HRSFEE 38 OF 58 INT 5 AC LIL SYC75.4617070CONNER CHESSIE HRSFEE 38 OF 58 INT 5 AC LIL SYC61.1317071CONNER CHESSIE HRSFEE 38 OF 58 INT 5 AC LIL SYC61.1317071CONNER CHESSIE HRSFEE 38 OF 58 INT 5 AC LIL SYC25.5017081COOK CRAIGSUR LOT 2 VAUCHAN LAND206.7917117COOPER DAVID R ETALSUR 3.5 AC S S ELK27.3817119COOPER GLENA YVONNE ETALSUR 3.5 AC S S ELK27.3817120COUPER GLENA YVONNE ETALSUR 53 CS S ELK200.2717120COUPER GLENA YVONNE ETALSUR 53 CS S ELK27.3817210COUPER GLENA YVONNE ETALSUR 1.8 C N S FLK157.2617190CUNNINGHAM ENERGY LEASE AC LLCFEE 103/200 INT 6 AC LIL SYC26.6617200DAVIS ALEXANDER B CSUR 1.4 C FALLING ROCK60.8417200DAVIS DAVID ETALSUR 1.29 AC S S ELK393.3017200DAVIS DAVID ETALSUR 1.29 AC S S ELK343.19172009DAVIS DAVID ETALSUR 1.60.4 C WTS DULLS CREEK516.0717210DAVIS DAVID ETALSUR 1.60.4 C WTS LAUREL474.3617210DAVIS DAVID ETALSUR 1.60.4 C WTS LAUREL474.3617211DAVIS DAVID ETALSUR 1.60.4 C WTS LAUREL159.0017212DAVIS DAVID ETALSUR 1.76 AC & ROW TWISTABOUT359.7017214DAVIS DAVID ETA	16939	CARTER ELIZABETH	MIN 52 AC WTS BLUE CREEK	
16998 CLEAVENGER SAMUEL A ETUX SUR. 33 AC CAMP CRK 119.87 17068 CONNER CHESSIE HRS FEE 3/8 OF 5/8 INT 5 AC LLL SYC 25.64 17070 CONNER CHESSIE HRS FEE 3/8 OF 5/8 INT 5 AC LLL SYC 25.64 17071 CONNER CHESSIE HRS FEE 3/8 OF 5/8 INT 5 AC LLL SYC 25.50 17081 COONCRE CHESSIE HRS FEE 3/8 OF 5/8 INT 5 AC LLL SYC 25.50 17011 CONNER CHESSIE HRS FEE 3/8 OF 5/8 INT 5 AC LLL SYC 25.50 17110 COOPER DAVID R ETAL SUR 21.07 AC S S ELK 27.38 17112 COOPER LORENTA K FTAL SUR 21.07 AC S S ELK 200.27 17126 COUDER LORENTA K FTAL SUR 1.07 2 N SUR 1.07 AC XS S ELK 25.66 17200 DOPER LORENTA K ETAL LESS TIMBER.617 AC JACKS BEND SUR 101.67 17.26 17200 DAVIS ALEXANDER B C SUR 1.8A C N S ELK 258.04 17200 DAVIS DAVID ETAL SUR 1.07 1 3.21 AC N S ELK 258.04 17200 DAVIS DAVID ETAL SUR 1.07 1 3.21 AC N S ELK 273.03 17209 DAVIS DAVID ETAL SUR 1.694 AC WTS DULLS CREEK <t< td=""><td>16954</td><td>CHAMBERS PAUL D ETUX</td><td></td><td>31.87</td></t<>	16954	CHAMBERS PAUL D ETUX		31.87
17069 CONNER CHESSIE HRS SUR 3/8 OF 5/8 INT 5 AC LL SYC 25.64 17070 CONNER CHESSIE HRS FEE 3/8 OF 5/8 INT 5 AC LL SYC 25.50 17081 COOK CRAIG SUR LOT 2 VAUGHAN LAND 206.79 17117 COOPER DAVID R ETAL SUR 3/2 C S ELK 416.16 17118 COOPER DAVID R ETAL SUR 3/2 C S ELK 27.38 17119 COOPER CORTTA K ETAL SUR 3/2 C S ELK 200.27 17120 COOPER CORTTA K ETAL SUR 1/8 AC N S ELK 200.27 17120 COUNTROHAM ENERGY LEASE AC LLC FEE 103/200 INT 6 AC LLL SYC 2.6.66 17200 DAVIS DAVID ETAL SUR 1/A C FALLING ROCK 60.84 17201 DAVIS DAVID ETAL SUR 1/A C FALLING ROCK 60.84 17209 DAVIS DAVID ETAL SUR 1/A C FALLING ROCK 60.84 17209 DAVIS DAVID ETAL SUR 1/A C FALLING ROCK 60.84 17209 DAVIS DAVID ETAL SUR 1/A C FALLING ROCK 61.67 17209 DAVIS DAVID ETAL SUR 1/A C FALLING ROCK 516.67 17210 DAVIS DAVID ETAL	16998	CLEAVENGER SAMUEL A ETUX	SUR .33 AC CAMP CRK	
17070 CONNER CHESSIE HRS FEE 3% OF 5% INT 5 AC LIL SYC 6.1.3 17071 CONNER CHESSIE HRS FEE 3% OF 5% INT 5 AC LIL SYC 25.50 17081 COOK CRAIG SUR LOT 2 VAUGHAN LAND 206.79 17111 COOPER DAVID R ETAL SUR 21.07 AC S S ELK 416.16 17118 COOPER DAVID R ETAL SUR 3.5 AC S S ELK 27.38 17110 COOPER GLENNA YVONNE ETAL LESS TIMBER.617 AC JACKS BEND SUR 101.67 17120 COULTER CRYSTAL D ETVIR SUR 33 AC S S ELK 200.27 17126 COULTER CRYSTAL D ETVIR SUR 18 AC N S ELK 157.26 17120 DAVIS ALEXANDER B C SUR (2H) LOT 2 N S ELK 258.04 17207 DAVIS DAVID ETAL SUR (2H) LOT 2 N S ELK 28.04 17207 DAVIS DAVID ETAL SUR (2H) LOT 2 N S ELK 343.19 17209 DAVIS DAVID ETAL SUR 1.62 AC WTS DULLS CREEK 241.55 17210 DAVIS DAVID ETAL SUR 1.62 AC WTS DULLS CREEK 241.55 17211 DAVIS DAVID ETAL SUR 1.62 AC WTS DULLS CREEK 241.55 17212 DAVIS DAVID ETAL SUR 1.63 AC QUEEN SHOALS 243.6 <td< td=""><td></td><td></td><td></td><td></td></td<>				
17081 COOK CRAIG SUR LOT 2 VAUGHAN LAND 206.79 17117 COOPER DAVID R ETAL SUR 3.5 AC S S ELK 416.16 17118 COOPER DAVID R ETAL SUR 3.5 AC S S ELK 27.38 17119 COOPER GLENNA YVONNE ETAL LESS TIMBER.617 AC JACKS BEND SUR 101.67 17120 COOPER LORETTA K ETAL SUR .93 AC S S ELK 200.27 17126 COULTER CRYSTAL D ETVIR SUR .93 AC S S ELK 200.27 17126 COUNINGHAM ENERGY LEASE ACLL FEE 103/200 INT 6 AC LIL SYC 26.66 17200 DAVIS DAVID ETAL SUR 1.AC FALLING ROCK 60.84 17206 DAVIS DAVID ETAL SUR LOT 1 3.21 AC N S ELK 33.19 17209 DAVIS DAVID ETAL SUR LOT 1 3.21 AC N S ELK 303.01 17210 DAVIS DAVID ETAL SUR 1.682 AC WTS DULLS CREEK 516.07 17211 DAVIS DAVID ETAL SUR 1.662 AC WTS DULLS CREEK 516.07 17212 DAVIS DAVID ETAL FEE (7) 1.95 AC WTS LAUREL 474.36 17213 DAVIS DAVID ETAL SUR 1.662 AC WT WISTABOUT 359.70 17215 DAVIS DAVID ETAL SUR 1.604 AC WTS DIGLS CREEK 516.07				
17117COOPER DAVID R ETALSUR 21.07 AC S S ELK416.1617118COOPER GLENNA YVONNE ETALSUR 3.5 AC S S ELK27.3817119COOPER GLENNA YVONNE ETALSUR 3.5 AC S S ELK200.2717126COULTER CRYSTAL D ETVIRSUR 1.8 AC N S ELK157.2617139CUNNINGHAM ENERGY LEASE ACLLCFEE 103/200 INT 6 AC LIL SYC26.6617200DAVIS DAVID ETALSUR (2H) LOT 2 N S ELK288.0417207DAVIS DAVID ETALSUR (2H) LOT 2 N S ELK288.0417209DAVIS DAVID ETALSUR LOT 1 3.21 AC N S ELK343.1917209DAVIS DAVID ETALSUR 1.062 AC WTS DULLS CREEK341.0717209DAVIS DAVID ETALSUR 1.682 AC WTS DULLS CREEK346.0717210DAVIS DAVID ETALSUR 1.604 AC WTS LAUREL474.3617211DAVIS DAVID ETALSUR 1.604 AC WTS LAUREL159.0017212DAVIS DAVID ETALSUR 1.76 AC & ROW TNISTABOUT359.7017215DAVIS DAVID ETALSUR 0.23 AC QUEEN SHOALS24.3617216DAVIS DAVID ETALSUR 0.23 AC QUEEN SHOALS24.3617217DAVIS DAVID ETALSUR 0.02 AC S S ELK170.3017218DAVIS DAVID ETALSUR 1.03 AC JACKS BEND24.3617219DAVIS DAVID ETALSUR 0.02 AC QUEEN SHOALS24.3617214DAVIS DAVID ETALSUR 6.00 CS WTS BIG LAUREL170.3017245DEWESS KELLY JSUR 6.00 AC SWTS BIG LAUREL170.3017245DAVIS DAVID ETALSUR 6.00 AC SWTS BIG LAUREL173.78 <td></td> <td></td> <td></td> <td></td>				
17118COOPER DAVID R ETALSUR 3.5 AC S S ELK27.3817119COOPER LORETTA K ETALLESS TIMBER. 617 AC JACKS BEND SUR 101.6717120COOPER LORETTA K ETALSUR .93 AC S S ELK200.2717126COULTER CRYSTAL D ETVIRSUR 1.8 AC N S ELK157.2617159CUNNINGHAM ENERGY LEASE AC LICFEE 103.200 NT 6 AC LIL SYC26.6617200DAVIS ALEXANDER B CSUR 1.AC FALLING ROCK60.8417207DAVIS DAVID ETALSUR (2H) LOT 2 N S ELK258.0417207DAVIS DAVID ETALSUR L29 AC S S ELK309.30172109DAVIS DAVID ETALSUR 1.29 AC S S ELK309.3017210DAVIS DAVID ETALSUR 1.604 AC WTS DULLS CREEK51.60717212DAVIS DAVID ETALSUR 1.604 AC WTS DULLS CREEK51.60717212DAVIS DAVID ETALSUR 1.604 AC WTS LAUREL474.3617213DAVIS DAVID ETALSUR 1.76 AC & ROW TWISTABOUT359.7017215DAVIS DAVID ETALSUR 0.45 AC QUEEN SHOALS24.3617216DAVIS DAVID ETALSUR 0.402 AC CUEEN SHOALS24.3617217DAVIS DAVID ETALSUR 1.76 AC & ST BLK170.3017218DAVIS DAVID ETALSUR 1.92 AC S S ELK61.7117249DAVIS DAVID ETALSUR 60 ACS WTS BIG LAUREL197.6617249DAVIS DAVID ETALSUR 1.07 L0.720.28 AC S S ELK61.7117249DAVIS DAVID ETALSUR 1.02 AC S AC S S ELK61.7117249DAVIS DAVID ETALSUR 1.60 AC S WTS BIG LAUREL197.66 <td< td=""><td></td><td></td><td></td><td></td></td<>				
17120 COOPER LORETTA K ETAL SUR. 93 AC S S ELK 200.27 17120 COULTER CRYSTAL D ETVIR SUR 1.8 AC N S ELK 157.26 17159 CUNNINGHAM ENERGY LEASE ACLLC FEE 103/200 INT 6 AC LIL SYC 26.66 17200 DAVIS ALEXANDER B C SUR 1 AC FALLING ROCK 60.84 17207 DAVIS DAVID ETAL SUR (2H) LOT 2 N S ELK 258.04 17207 DAVIS DAVID ETAL SUR 1.07 1 3.21 AC N S ELK 343.19 17208 DAVIS DAVID ETAL SUR 1.694 AC WTS DULLS CREEK 241.55 17210 DAVIS DAVID ETAL SUR 1.604 AC WTS DULLS CREEK 241.55 17211 DAVIS DAVID ETAL SUR 1.604 AC WTS LAUREL 474.36 17212 DAVIS DAVID ETAL SUR 1.604 AC WTS LAUREL 159.00 17214 DAVIS DAVID ETAL SUR 0.45 AC QUEEN SHOALS 24.36 17215 DAVIS DAVID ETAL SUR 0.45 AC QUEEN SHOALS 24.36 17216 DAVIS DAVID ETAL SUR 0.45 AC QUEEN SHOALS 24.36 17217 DAVIS DAVID ETAL SUR 0.45 AC QUEEN SHOALS 24.36 17218 DAVID DAVID ETAL SUR 0.07 #20.28 AC S S ELK 61.71 <t< td=""><td>17118</td><td>COOPER DAVID R ETAL</td><td>SUR 3.5 AC S S ELK</td><td>27.38</td></t<>	17118	COOPER DAVID R ETAL	SUR 3.5 AC S S ELK	27.38
17126 COULTER CRYSTAL D ETVIR SUR 1.8 AC N S ELK 157.26 17199 CUNNINGHAM ENERGY LEASE AC LLC FEE 103/200 INT 6 AC LIL SYC 26.66 17200 DAVIS DAVID ETAL SUR 1.AC FALLING ROCK 60.84 17207 DAVIS DAVID ETAL PT LOT 4 SUR .78 AC N S ELK 258.04 17207 DAVIS DAVID ETAL SUR 1.07 4 SUR .78 AC N S ELK 343.19 17209 DAVIS DAVID ETAL SUR 1.29 AC S S ELK 309.30 17210 DAVIS DAVID ETAL SUR 1.604 AC WTS DULLS CREEK 241.55 17211 DAVIS DAVID ETAL SUR 1.604 AC WTS DULLS CREEK 474.36 17212 DAVIS DAVID ETAL FEE (T) 1.95 AC WTS LAUREL 159.00 17214 DAVIS DAVID ETAL SUR 1.604 AC WTS DULLS CREEK 241.55 17215 DAVIS DAVID ETAL SUR 1.76 AC & ROW TWISTABOUT 359.70 17215 DAVIS DAVID ETAL SUR .045 AC QUEEN SHOALS 24.36 17217 DAVIS DAVID ETAL SUR 1.32 AC QUEEN SHOALS 24.36 17218 DAVIS DAVID ETAL SUR 1.76 AC & SELK 17.70.30 17218 DAVIS DAVID ETAL SUR 1.72 AC S S ELK 17.17.30 <td></td> <td></td> <td></td> <td></td>				
17207 DAVIS DAVID ETAL PT LOT 4 SUR .78 AC N S ELK LOT 3 & 160.75 17208 DAVIS DAVID ETAL SUR LOT 1 3.21 AC N S ELK 343.19 17209 DAVIS DAVID ETAL SUR LOT 1 3.21 AC N S ELK 309.30 17210 DAVIS DAVID ETAL SUR 1.604 AC WTS DULLS CREEK 241.55 17211 DAVIS DAVID ETAL SUR 1.604 AC WTS DULLS CREEK 216.07 17212 DAVIS DAVID ETAL FEE 50.48 AC WTS DULLS CREEK 241.65 17213 DAVIS DAVID ETAL FEE (T) 1.95 AC WTS LAUREL 159.00 17214 DAVIS DAVID ETAL SUR 1.76 AC & ROW TWISTABOUT 359.70 17215 DAVIS DAVID ETAL SUR .045 AC QUEEN SHOALS 24.36 17216 DAVIS DAVID ETAL SUR .023 AC QUEEN SHOALS 24.36 17217 DAVIS DAVID ETAL SUR 1.045 AC QUEEN SHOALS 24.36 17218 DAVID DAVID ETAL SUR 1.07 #20.28 AC S S ELK 17.17 17248 DEWES KELLY J SUR 1.07 #20.28 AC S S ELK 160.34 17297 DUFFIELD BILLY J SUR 5 AC N S ELK 173.78 17297 DUFFIELD MICHAEL W SUR 2.04 AC ACKS BEND 294.54	17126	COULTER CRYSTAL D ETVIR	SUR 1.8 AC N S ELK	
17207 DAVIS DAVID ETAL PT LOT 4 SUR .78 AC N S ELK LOT 3 & 160.75 17208 DAVIS DAVID ETAL SUR LOT 1 3.21 AC N S ELK 343.19 17209 DAVIS DAVID ETAL SUR LOT 1 3.21 AC N S ELK 309.30 17210 DAVIS DAVID ETAL SUR 1.604 AC WTS DULLS CREEK 241.55 17211 DAVIS DAVID ETAL SUR 1.604 AC WTS DULLS CREEK 216.07 17212 DAVIS DAVID ETAL FEE 50.48 AC WTS DULLS CREEK 241.65 17213 DAVIS DAVID ETAL FEE (T) 1.95 AC WTS LAUREL 159.00 17214 DAVIS DAVID ETAL SUR 1.76 AC & ROW TWISTABOUT 359.70 17215 DAVIS DAVID ETAL SUR .045 AC QUEEN SHOALS 24.36 17216 DAVIS DAVID ETAL SUR .023 AC QUEEN SHOALS 24.36 17217 DAVIS DAVID ETAL SUR 1.045 AC QUEEN SHOALS 24.36 17218 DAVID DAVID ETAL SUR 1.07 #20.28 AC S S ELK 171 17248 DEWES KELLY J SUR 1.07 #20.28 AC S S ELK 160.34 17297 DUFFIELD BILLY J SUR 5 AC N S ELK 173.78 17297 DUFFIELD MICHAEL W SUR 2.04 AC ASS BEND 294.54 174	17159	CUNNINGHAM ENERGY LEASE AC LLC DAVIS ALEXANDER B C	FEE 103/200 INT 6 AC LIL SYC SUR 1 AC FALLING ROCK	
17207 DAVIS DAVID ETAL PT LOT 4 SUR .78 AC N S ELK LOT 3 & 160.75 17208 DAVIS DAVID ETAL SUR LOT 1 3.21 AC N S ELK 343.19 17209 DAVIS DAVID ETAL SUR LOT 1 3.21 AC N S ELK 309.30 17210 DAVIS DAVID ETAL SUR 1.604 AC WTS DULLS CREEK 241.55 17211 DAVIS DAVID ETAL SUR 1.604 AC WTS DULLS CREEK 216.07 17212 DAVIS DAVID ETAL FEE 50.48 AC WTS DULLS CREEK 241.65 17213 DAVIS DAVID ETAL FEE (T) 1.95 AC WTS LAUREL 159.00 17214 DAVIS DAVID ETAL SUR 1.76 AC & ROW TWISTABOUT 359.70 17215 DAVIS DAVID ETAL SUR .045 AC QUEEN SHOALS 24.36 17216 DAVIS DAVID ETAL SUR .023 AC QUEEN SHOALS 24.36 17217 DAVIS DAVID ETAL SUR 1.045 AC QUEEN SHOALS 24.36 17218 DAVID DAVID ETAL SUR 1.07 #20.28 AC S S ELK 171 17248 DEWES KELLY J SUR 1.07 #20.28 AC S S ELK 160.34 17297 DUFFIELD BILLY J SUR 5 AC N S ELK 173.78 17297 DUFFIELD MICHAEL W SUR 2.04 AC ASS BEND 294.54 174	17206	DAVIS DAVID ETAL	SUR (2H) LOT 2 N S ELK	258.04
17297 DUFFIELD BILLY J SUR 1.33 AC JACKS BEND 78.86 17298 DUFFIELD BILLY J SUR .50 AC JACKS BEND 42.10 17299 DUFFIELD MICHAEL W SUR 2.02 AC JACKS BEND 294.54 17405 ELSWICK RUSSELL SUR LOT N S ELK 128.61 17406 ELSWICK RUSSELL SUR .50 AC N S ELK 110.36 17464 EPLING TERRY E SUR .75 AC S S ELK 131.20 17476 EVANS PATRICIA ANN ETAL SUR 1 AC WTS PORTER 162.49 17479 FACEMIRE JAMES SUR 1.75 AC WTS PORTER 303.22 17500 FITZGERALD BRIAN W ETUX LOT 56 1/6 INT 1/30 INT .52 AC JACKS BEND SUR 17461 GRIFFIN MAURICE 1/3 INTEREST MIN 26.26 AC QUEEN SHOALS 24.36 17724 HALL SHARON G SUR LOT QUEEN SHOALS 193.76 17809 HOBBS DAVID A ETAL SUR 30 AC WTS PORTER 24.21 17829 HOLCOMB ORDY ETUX SUR .50 AC N S ELK 169.73 17831 HOLCOMB ORDY ETUX SUR 4 AC WTS PORTER 71.68 17839 HUDSON CHARLES WETUX SUR 1.071 AC N S ELK 142.95 17876 JARVI	17207	DAVIS DAVID ETAL DAVIS DAVID ETAL	PT LOT 4 SUR .78 AC N S ELK LOT 3 &	
17297 DUFFIELD BILLY J SUR 1.33 AC JACKS BEND 78.86 17298 DUFFIELD BILLY J SUR .50 AC JACKS BEND 42.10 17299 DUFFIELD MICHAEL W SUR 2.02 AC JACKS BEND 294.54 17405 ELSWICK RUSSELL SUR LOT N S ELK 128.61 17406 ELSWICK RUSSELL SUR .50 AC N S ELK 110.36 17464 EPLING TERRY E SUR .75 AC S S ELK 131.20 17476 EVANS PATRICIA ANN ETAL SUR 1 AC WTS PORTER 162.49 17479 FACEMIRE JAMES SUR 1.75 AC WTS PORTER 303.22 17500 FITZGERALD BRIAN W ETUX LOT 56 1/6 INT 1/30 INT .52 AC JACKS BEND SUR 17461 GRIFFIN MAURICE 1/3 INTEREST MIN 26.26 AC QUEEN SHOALS 24.36 17724 HALL SHARON G SUR LOT QUEEN SHOALS 193.76 17809 HOBBS DAVID A ETAL SUR 30 AC WTS PORTER 24.21 17829 HOLCOMB ORDY ETUX SUR .50 AC N S ELK 169.73 17831 HOLCOMB ORDY ETUX SUR 4 AC WTS PORTER 71.68 17839 HUDSON CHARLES WETUX SUR 1.071 AC N S ELK 142.95 17876 JARVI	17209	DAVIS DAVID ETAL	SUR 1.29 AC S S ELK	
17297 DUFFIELD BILLY J SUR 1.33 AC JACKS BEND 78.86 17298 DUFFIELD BILLY J SUR .50 AC JACKS BEND 42.10 17299 DUFFIELD MICHAEL W SUR 2.02 AC JACKS BEND 294.54 17405 ELSWICK RUSSELL SUR LOT N S ELK 128.61 17406 ELSWICK RUSSELL SUR .50 AC N S ELK 110.36 17464 EPLING TERRY E SUR .75 AC S S ELK 131.20 17476 EVANS PATRICIA ANN ETAL SUR 1 AC WTS PORTER 162.49 17479 FACEMIRE JAMES SUR 1.75 AC WTS PORTER 303.22 17500 FITZGERALD BRIAN W ETUX LOT 56 1/6 INT 1/30 INT .52 AC JACKS BEND SUR 17461 GRIFFIN MAURICE 1/3 INTEREST MIN 26.26 AC QUEEN SHOALS 24.36 17724 HALL SHARON G SUR LOT QUEEN SHOALS 193.76 17809 HOBBS DAVID A ETAL SUR 30 AC WTS PORTER 24.21 17829 HOLCOMB ORDY ETUX SUR .50 AC N S ELK 169.73 17831 HOLCOMB ORDY ETUX SUR 4 AC WTS PORTER 71.68 17839 HUDSON CHARLES WETUX SUR 1.071 AC N S ELK 142.95 17876 JARVI	17210	DAVIS DAVID ETAL		
17297 DUFFIELD BILLY J SUR 1.33 AC JACKS BEND 78.86 17298 DUFFIELD BILLY J SUR .50 AC JACKS BEND 42.10 17299 DUFFIELD MICHAEL W SUR 2.02 AC JACKS BEND 294.54 17405 ELSWICK RUSSELL SUR LOT N S ELK 128.61 17406 ELSWICK RUSSELL SUR .50 AC N S ELK 110.36 17464 EPLING TERRY E SUR .75 AC S S ELK 131.20 17476 EVANS PATRICIA ANN ETAL SUR 1 AC WTS PORTER 162.49 17479 FACEMIRE JAMES SUR 1.75 AC WTS PORTER 303.22 17500 FITZGERALD BRIAN W ETUX LOT 56 1/6 INT 1/30 INT .52 AC JACKS BEND SUR 17461 GRIFFIN MAURICE 1/3 INTEREST MIN 26.26 AC QUEEN SHOALS 24.36 17724 HALL SHARON G SUR LOT QUEEN SHOALS 193.76 17809 HOBBS DAVID A ETAL SUR 30 AC WTS PORTER 24.21 17829 HOLCOMB ORDY ETUX SUR .50 AC N S ELK 169.73 17831 HOLCOMB ORDY ETUX SUR 4 AC WTS PORTER 71.68 17839 HUDSON CHARLES WETUX SUR 1.071 AC N S ELK 142.95 17876 JARVI	17211	DAVIS DAVID ETAL DAVIS DAVID ETAL		
17297 DUFFIELD BILLY J SUR 1.33 AC JACKS BEND 78.86 17298 DUFFIELD BILLY J SUR .50 AC JACKS BEND 42.10 17299 DUFFIELD MICHAEL W SUR 2.02 AC JACKS BEND 294.54 17405 ELSWICK RUSSELL SUR LOT N S ELK 128.61 17406 ELSWICK RUSSELL SUR .50 AC N S ELK 110.36 17464 EPLING TERRY E SUR .75 AC S S ELK 131.20 17476 EVANS PATRICIA ANN ETAL SUR 1 AC WTS PORTER 162.49 17479 FACEMIRE JAMES SUR 1.75 AC WTS PORTER 303.22 17500 FITZGERALD BRIAN W ETUX LOT 56 1/6 INT 1/30 INT .52 AC JACKS BEND SUR 17461 GRIFFIN MAURICE 1/3 INTEREST MIN 26.26 AC QUEEN SHOALS 24.36 17724 HALL SHARON G SUR LOT QUEEN SHOALS 193.76 17809 HOBBS DAVID A ETAL SUR 30 AC WTS PORTER 24.21 17829 HOLCOMB ORDY ETUX SUR .50 AC N S ELK 169.73 17831 HOLCOMB ORDY ETUX SUR 4 AC WTS PORTER 71.68 17839 HUDSON CHARLES WETUX SUR 1.071 AC N S ELK 142.95 17876 JARVI	17213	DAVIS DAVID ETAL	FEE (T) 1.95 AC WTS LAUREL	159.00
17297 DUFFIELD BILLY J SUR 1.33 AC JACKS BEND 78.86 17298 DUFFIELD BILLY J SUR .50 AC JACKS BEND 42.10 17299 DUFFIELD MICHAEL W SUR 2.02 AC JACKS BEND 294.54 17405 ELSWICK RUSSELL SUR LOT N S ELK 128.61 17406 ELSWICK RUSSELL SUR .50 AC N S ELK 110.36 17464 EPLING TERRY E SUR .75 AC S S ELK 131.20 17476 EVANS PATRICIA ANN ETAL SUR 1 AC WTS PORTER 162.49 17479 FACEMIRE JAMES SUR 1.75 AC WTS PORTER 303.22 17500 FITZGERALD BRIAN W ETUX LOT 56 1/6 INT 1/30 INT .52 AC JACKS BEND SUR 17461 GRIFFIN MAURICE 1/3 INTEREST MIN 26.26 AC QUEEN SHOALS 24.36 17724 HALL SHARON G SUR LOT QUEEN SHOALS 193.76 17809 HOBBS DAVID A ETAL SUR 30 AC WTS PORTER 24.21 17829 HOLCOMB ORDY ETUX SUR .50 AC N S ELK 169.73 17831 HOLCOMB ORDY ETUX SUR 4 AC WTS PORTER 71.68 17839 HUDSON CHARLES WETUX SUR 1.071 AC N S ELK 142.95 17876 JARVI	17214	DAVIS DAVID ETAL DAVIS DAVID ETAL		
17297 DUFFIELD BILLY J SUR 1.33 AC JACKS BEND 78.86 17298 DUFFIELD BILLY J SUR .50 AC JACKS BEND 42.10 17299 DUFFIELD MICHAEL W SUR 2.02 AC JACKS BEND 294.54 17405 ELSWICK RUSSELL SUR LOT N S ELK 128.61 17406 ELSWICK RUSSELL SUR .50 AC N S ELK 110.36 17464 EPLING TERRY E SUR .75 AC S S ELK 131.20 17476 EVANS PATRICIA ANN ETAL SUR 1 AC WTS PORTER 162.49 17479 FACEMIRE JAMES SUR 1.75 AC WTS PORTER 303.22 17500 FITZGERALD BRIAN W ETUX LOT 56 1/6 INT 1/30 INT .52 AC JACKS BEND SUR 17461 GRIFFIN MAURICE 1/3 INTEREST MIN 26.26 AC QUEEN SHOALS 24.36 17724 HALL SHARON G SUR LOT QUEEN SHOALS 193.76 17809 HOBBS DAVID A ETAL SUR 30 AC WTS PORTER 24.21 17829 HOLCOMB ORDY ETUX SUR .50 AC N S ELK 169.73 17831 HOLCOMB ORDY ETUX SUR 4 AC WTS PORTER 71.68 17839 HUDSON CHARLES WETUX SUR 1.071 AC N S ELK 142.95 17876 JARVI	17216	DAVIS DAVID ETAL	SUR .023 AC QUEEN SHOALS	24.36
17297 DUFFIELD BILLY J SUR 1.33 AC JACKS BEND 78.86 17298 DUFFIELD BILLY J SUR .50 AC JACKS BEND 42.10 17299 DUFFIELD MICHAEL W SUR 2.02 AC JACKS BEND 294.54 17405 ELSWICK RUSSELL SUR LOT N S ELK 128.61 17406 ELSWICK RUSSELL SUR .50 AC N S ELK 110.36 17464 EPLING TERRY E SUR .75 AC S S ELK 131.20 17476 EVANS PATRICIA ANN ETAL SUR 1 AC WTS PORTER 162.49 17479 FACEMIRE JAMES SUR 1.75 AC WTS PORTER 303.22 17500 FITZGERALD BRIAN W ETUX LOT 56 1/6 INT 1/30 INT .52 AC JACKS BEND SUR 17461 GRIFFIN MAURICE 1/3 INTEREST MIN 26.26 AC QUEEN SHOALS 24.36 17724 HALL SHARON G SUR LOT QUEEN SHOALS 193.76 17809 HOBBS DAVID A ETAL SUR 30 AC WTS PORTER 24.21 17829 HOLCOMB ORDY ETUX SUR .50 AC N S ELK 169.73 17831 HOLCOMB ORDY ETUX SUR 4 AC WTS PORTER 71.68 17839 HUDSON CHARLES WETUX SUR 1.071 AC N S ELK 142.95 17876 JARVI	17217	DAVIS DAVID ETAL DAVIS DAVID ETAL	SUR 11,354 SQ FT N S ELK SUR 50 AC FALLING ROCK	
17297 DUFFIELD BILLY J SUR 1.33 AC JACKS BEND 78.86 17298 DUFFIELD BILLY J SUR .50 AC JACKS BEND 42.10 17299 DUFFIELD MICHAEL W SUR 2.02 AC JACKS BEND 294.54 17405 ELSWICK RUSSELL SUR LOT N S ELK 128.61 17406 ELSWICK RUSSELL SUR .50 AC N S ELK 110.36 17464 EPLING TERRY E SUR .75 AC S S ELK 131.20 17476 EVANS PATRICIA ANN ETAL SUR 1 AC WTS PORTER 162.49 17479 FACEMIRE JAMES SUR 1.75 AC WTS PORTER 303.22 17500 FITZGERALD BRIAN W ETUX LOT 56 1/6 INT 1/30 INT .52 AC JACKS BEND SUR 17461 GRIFFIN MAURICE 1/3 INTEREST MIN 26.26 AC QUEEN SHOALS 24.36 17724 HALL SHARON G SUR LOT QUEEN SHOALS 193.76 17809 HOBBS DAVID A ETAL SUR 30 AC WTS PORTER 24.21 17829 HOLCOMB ORDY ETUX SUR .50 AC N S ELK 169.73 17831 HOLCOMB ORDY ETUX SUR 4 AC WTS PORTER 71.68 17839 HUDSON CHARLES WETUX SUR 1.071 AC N S ELK 142.95 17876 JARVI	17219	DAVIS DAVID ETAL	SUR LOT #20 .28 AC S S ELK	
17297 DUFFIELD BILLY J SUR 1.33 AC JACKS BEND 78.86 17298 DUFFIELD BILLY J SUR .50 AC JACKS BEND 42.10 17299 DUFFIELD MICHAEL W SUR 2.02 AC JACKS BEND 294.54 17405 ELSWICK RUSSELL SUR LOT N S ELK 128.61 17406 ELSWICK RUSSELL SUR .50 AC N S ELK 110.36 17464 EPLING TERRY E SUR .75 AC S S ELK 131.20 17476 EVANS PATRICIA ANN ETAL SUR 1 AC WTS PORTER 162.49 17479 FACEMIRE JAMES SUR 1.75 AC WTS PORTER 303.22 17500 FITZGERALD BRIAN W ETUX LOT 56 1/6 INT 1/30 INT .52 AC JACKS BEND SUR 17461 GRIFFIN MAURICE 1/3 INTEREST MIN 26.26 AC QUEEN SHOALS 24.36 17724 HALL SHARON G SUR LOT QUEEN SHOALS 193.76 17809 HOBBS DAVID A ETAL SUR 30 AC WTS PORTER 24.21 17829 HOLCOMB ORDY ETUX SUR .50 AC N S ELK 169.73 17831 HOLCOMB ORDY ETUX SUR 4 AC WTS PORTER 71.68 17839 HUDSON CHARLES WETUX SUR 1.071 AC N S ELK 142.95 17876 JARVI	17248	DEEMS CECIL J	SUR .60 ACS WTS BIG LAUREL	
17297 DUFFIELD BILLY J SUR 1.33 AC JACKS BEND 78.86 17298 DUFFIELD BILLY J SUR .50 AC JACKS BEND 42.10 17299 DUFFIELD MICHAEL W SUR 2.02 AC JACKS BEND 294.54 17405 ELSWICK RUSSELL SUR LOT N S ELK 128.61 17406 ELSWICK RUSSELL SUR .50 AC N S ELK 110.36 17464 EPLING TERRY E SUR .75 AC S S ELK 131.20 17476 EVANS PATRICIA ANN ETAL SUR 1 AC WTS PORTER 162.49 17479 FACEMIRE JAMES SUR 1.75 AC WTS PORTER 303.22 17500 FITZGERALD BRIAN W ETUX LOT 56 1/6 INT 1/30 INT .52 AC JACKS BEND SUR 17461 GRIFFIN MAURICE 1/3 INTEREST MIN 26.26 AC QUEEN SHOALS 24.36 17724 HALL SHARON G SUR LOT QUEEN SHOALS 193.76 17809 HOBBS DAVID A ETAL SUR 30 AC WTS PORTER 24.21 17829 HOLCOMB ORDY ETUX SUR .50 AC N S ELK 169.73 17831 HOLCOMB ORDY ETUX SUR 4 AC WTS PORTER 71.68 17839 HUDSON CHARLES WETUX SUR 1.071 AC N S ELK 142.95 17876 JARVI	17282	DOBBINS HARRY PAUL ETAL	SUR 5 AC N S ELK	
BEND SUR 31.87 17661 GRIFFIN MAURICE 1/3 INTEREST MIN 26.26 AC QUEEN SHOALS 24.36 17724 HALL SHARON G SUR LOT QUEEN SHOALS 193.76 17809 HOBBS DAVID A ETAL SUR 30 AC WTS PORTER 24.21 17829 HOLCOMB ORDY ETUX SUR .50 AC N S ELK 65.18 17830 HOLCOMB ORDY ETUX SUR LOT N S ELK 169.73 17831 HOLCOMB PATRICIA ETAL SUR 4 AC WTS PORTER 71.68 17839 HUDSON CHARLES ROBERT SUR 1.17 AC N S ELK 218.95 17876 JARVIS CHARLES W ETUX SUR 1.071 AC N S ELK 142.95 17925 KEENER RENFORD 1/7 OF 1/7 MIN COAL OUT 227.603 AC	17297	DUFFIELD BILLY J	SUR 1.33 AC JACKS BEND	
BEND SUR 31.87 17661 GRIFFIN MAURICE 1/3 INTEREST MIN 26.26 AC QUEEN SHOALS 24.36 17724 HALL SHARON G SUR LOT QUEEN SHOALS 193.76 17809 HOBBS DAVID A ETAL SUR 30 AC WTS PORTER 24.21 17829 HOLCOMB ORDY ETUX SUR .50 AC N S ELK 65.18 17830 HOLCOMB ORDY ETUX SUR LOT N S ELK 169.73 17831 HOLCOMB PATRICIA ETAL SUR 4 AC WTS PORTER 71.68 17839 HUDSON CHARLES ROBERT SUR 1.17 AC N S ELK 218.95 17876 JARVIS CHARLES W ETUX SUR 1.071 AC N S ELK 142.95 17925 KEENER RENFORD 1/7 OF 1/7 MIN COAL OUT 227.603 AC	17298	DUFFIELD BILLY J DUFFIELD MICHAEL W	SUR 2.02 AC JACKS BEND	
BEND SUR 31.87 17661 GRIFFIN MAURICE 1/3 INTEREST MIN 26.26 AC QUEEN SHOALS 24.36 17724 HALL SHARON G SUR LOT QUEEN SHOALS 193.76 17809 HOBBS DAVID A ETAL SUR 30 AC WTS PORTER 24.21 17829 HOLCOMB ORDY ETUX SUR .50 AC N S ELK 65.18 17830 HOLCOMB ORDY ETUX SUR LOT N S ELK 169.73 17831 HOLCOMB PATRICIA ETAL SUR 4 AC WTS PORTER 71.68 17876 JARVIS CHARLES ROBERT SUR 1.17 AC N S ELK 218.95 17876 JARVIS CHARLES W ETUX SUR 1.071 AC N S ELK 142.95 17925 KEENER RENFORD 1/7 OF 1/7 MIN COAL OUT 227.603 AC	17405	ELSWICK RUSSELL	SUR LOT N S ELK	128.61
BEND SUR 31.87 17661 GRIFFIN MAURICE 1/3 INTEREST MIN 26.26 AC QUEEN SHOALS 24.36 17724 HALL SHARON G SUR LOT QUEEN SHOALS 193.76 17809 HOBBS DAVID A ETAL SUR 30 AC WTS PORTER 24.21 17829 HOLCOMB ORDY ETUX SUR .50 AC N S ELK 65.18 17830 HOLCOMB ORDY ETUX SUR LOT N S ELK 169.73 17831 HOLCOMB PATRICIA ETAL SUR 4 AC WTS PORTER 71.68 17876 JARVIS CHARLES ROBERT SUR 1.17 AC N S ELK 218.95 17876 JARVIS CHARLES W ETUX SUR 1.071 AC N S ELK 142.95 17925 KEENER RENFORD 1/7 OF 1/7 MIN COAL OUT 227.603 AC	17406 17464	ELSWICK RUSSELL EPLING TERRY E	SUR .50 AC N S ELK SUR .75 AC S S ELK	
BEND SUR 31.87 17661 GRIFFIN MAURICE 1/3 INTEREST MIN 26.26 AC QUEEN SHOALS 24.36 17724 HALL SHARON G SUR LOT QUEEN SHOALS 193.76 17809 HOBBS DAVID A ETAL SUR 30 AC WTS PORTER 24.21 17829 HOLCOMB ORDY ETUX SUR .50 AC N S ELK 65.18 17830 HOLCOMB ORDY ETUX SUR LOT N S ELK 169.73 17831 HOLCOMB PATRICIA ETAL SUR 4 AC WTS PORTER 71.68 17876 JARVIS CHARLES ROBERT SUR 1.17 AC N S ELK 218.95 17876 JARVIS CHARLES W ETUX SUR 1.071 AC N S ELK 142.95 17925 KEENER RENFORD 1/7 OF 1/7 MIN COAL OUT 227.603 AC	17476	EVANS PATRICIA ANN ETAL	SUR 1 AC WTS PORTER	162.49
BEND SUR 31.87 17661 GRIFFIN MAURICE 1/3 INTEREST MIN 26.26 AC QUEEN SHOALS 24.36 17724 HALL SHARON G SUR LOT QUEEN SHOALS 193.76 17809 HOBBS DAVID A ETAL SUR 30 AC WTS PORTER 24.21 17829 HOLCOMB ORDY ETUX SUR .50 AC N S ELK 65.18 17830 HOLCOMB ORDY ETUX SUR LOT N S ELK 169.73 17831 HOLCOMB PATRICIA ETAL SUR 4 AC WTS PORTER 71.68 17876 JARVIS CHARLES ROBERT SUR 1.17 AC N S ELK 218.95 17876 JARVIS CHARLES W ETUX SUR 1.071 AC N S ELK 142.95 17925 KEENER RENFORD 1/7 OF 1/7 MIN COAL OUT 227.603 AC	1/4/9	FACEMIRE JAMES FAULKNER SAMUEL E ETAL	SUR 1/4 INT 60 AC NS ELK SUR 1.75 AC WTS PORTER	
17661 GRIFFIN MAURICE 1/3 INTEREST MIN 26.26 AC QUEEN SHOALS 24.36 17724 HALL SHARON G SUR LOT QUEEN SHOALS 193.76 17809 HOBBS DAVID A ETAL SUR 30 AC WTS PORTER 24.21 17829 HOLCOMB ORDY ETUX SUR .50 AC N S ELK 65.18 17830 HOLCOMB ORDY ETUX SUR LOT N S ELK 169.73 17831 HOLCOMB PATRICIA ETAL SUR 4 AC WTS PORTER 71.68 17839 HUDSON CHARLES ROBERT SUR 1.17 AC N S ELK 218.95 17876 JARVIS CHARLES W ETUX SUR 1.071 AC N S ELK 142.95 17925 KEENER RENFORD 1/7 OF 1/7 MIN COAL OUT 227.603 AC		FITZGERALD BRIAN W ETUX		
17830 HOLCOMB ORDY ETUX SUR LOT N S ELK 169.73 17831 HOLCOMB PATRICIA ETAL SUR 4 AC WTS PORTER 71.68 17839 HUDSON CHARLES ROBERT SUR 1.17 AC N S ELK 218.95 17876 JARVIS CHARLES W ETUX SUR 1.071 AC N S ELK 142.95 17925 KEENER RENFORD 1/7 OF 1/7 MIN COAL OUT 227.603 AC 142.95	17661	CRIFFIN MALIPICE	1/3 INTEREST MIN 26 26 AC OLIFEN SHOALS	24 36
17830 HOLCOMB ORDY ETUX SUR LOT N S ELK 169.73 17831 HOLCOMB PATRICIA ETAL SUR 4 AC WTS PORTER 71.68 17839 HUDSON CHARLES ROBERT SUR 1.17 AC N S ELK 218.95 17876 JARVIS CHARLES W ETUX SUR 1.071 AC N S ELK 142.95 17925 KEENER RENFORD 1/7 OF 1/7 MIN COAL OUT 227.603 AC 142.95	17724	HALL SHARON G	SUR LOT QUEEN SHOALS	24.50 193.76
17830 HOLCOMB ORDY ETUX SUR LOT N S ELK 169.73 17831 HOLCOMB PATRICIA ETAL SUR 4 AC WTS PORTER 71.68 17839 HUDSON CHARLES ROBERT SUR 1.17 AC N S ELK 218.95 17876 JARVIS CHARLES W ETUX SUR 1.071 AC N S ELK 142.95 17925 KEENER RENFORD 1/7 OF 1/7 MIN COAL OUT 227.603 AC 142.95	17809	HOBBS DAVID A ETAL	SUR 30 AC WTS PORTER	24.21
1/925 KEENER RENFORD I// OF 1// MIN COAL OUT 22/.603 AC	17829 17830	HOLCOMB ORDY ETUX HOLCOMB ORDY ETUX	SUR LOT N S ELK	05.18 169.73
1/925 KEENER RENFORD I// OF 1// MIN COAL OUT 22/.603 AC	17831	HOLCOMB PATRICIA ETAL	SUR 4 AC WTS PORTER	71.68
1/925 KEENER RENFORD I// OF 1// MIN COAL OUT 22/.603 AC	17839 17876	JARVIS CHARLES W ETUX	SUR 1.17 AU N S ELK SUR 1.071 AC N S ELK	∠18.95 142.95
	17925	KEENER RENFORD	1// OF 1// MIN COAL OUT 227.603 AC	

17026	KEENER RENFORD M JR	1/7 OF 1/7 INT MIN 5.3 AC QUEEN SHOALS	40.13
	KING MITCHEL H	MIN 1/2 OF 1/7 INT 31.5 AC QUEEN SHOALS	
17976	KING MITCHEL H	MIN 1/2 OF 1/7 INT 1.5 AC QUEEN SHOALS	24.36
17977	KING MITCHEL H	MIN 1/2 OF 1/7 INT 4 AC QUEEN SHOALS	24.36
	KING MITCHELL H	MIN 1/2 OF 1/2 OF 1/5 INT 57.5 AC	
17900	KING WITCHEEL II		24.26
		TWISTABOUT	24.36
17987	KNIGHT WILLIAM F	MIN 10 AC QUEEN SHOALS	25.93
18063	LIGHT LARRY	SUR .50 AC QUEEN SHOALS	161.18
	MADDOX MARK A	SUR 1.75 AC JACKS BEND	114.27
			114.27
18127	MARTIN THOMAS MICHAEL ETUX	LOT 56 1/6 INT & 1/30 INT .52 AC JACKS	
		BEND SUR	31.87
18296	MILLER ALBERT JOSEPH II	SUR 1.22 AC WTS PORTER(TIM OUT)	24.36
	MITCHELL VINCENT ETUX	SUR 2 AC WTS PORTER	457.00
	MOSLEY CLARENCE R II	SUR 27.55 AC N S ELK	153.80
18401	MYERS JUSTIN	SUR LOT 9 VAUGHN LAND	91.67
18441	OHIO VALLEY UNIVERSITY INC	(LESS C B METHANE) 2 AC S S ELK COAL	24.36
	PARK H C	SUR 3/4 & 11/12 OF 1/4 INT 10 AC WTS	2
10400	FARKIIC		
		BIG LAUREL	59.97
18474	PATRICIA LINEBERRY EST	SUR 1/4 INT 53 AC LITTLE SYCAMORE	88.06
18480	PAULEY LISA A	SUR 2 AC FALLING RK	300.62
	PETTRY RAELYNN A	LIFE EST KAREN FISHER .36 AC ELK	
16501	I ETIKI KALLINNA		72.07
		RIVER SUR	73.87
18630	REED WILLIAM	SUR 4 AC WTS PORTER	200.72
18638	RIDDLE PAULINE	SUR 84.94 AC LESS ROW N S ELK	50.96
	RIDDLE PAULINE	(T) SUR 14.39 AC N S ELK	62.92
	ROGERS CONNIE	SUR 1/2 INT 2 AC LITTLE SYCAMORE	39.55
18651	ROGERS JOHN	SUR 2 AC LITTLE SYCAMORE	115.57
18652	ROGERS JOHN C SR ETUX	SUR 19.08 AC BLUE CREEK & SYC	95.60
	ROGERS JOHN CLINTON	SUR LOT LITTLE SYCAMORE	114.70
	ROGERS JOHN CLINTON	SUR 28 AC WTS LITTLE SYCAMORE	129.48
18655	ROGERS JOHN CLINTON JR	SUR 1/2 INT 2 AC LITTLE SYCAMORE	39.55
18670	ROUSH BRANDI MARIE	MIN 2/28 INT 57 AC FALLING ROCK	24.36
	RYMAL JAMES AVIS ETUX	1/2 OF 1/2 INT O&G 135 AC WTS PORTER	
			24.30
18691	RYMAL JAMES AVIS ETUX	O&G 1/2 OF 8667/15000 INT 238 WTS	
		QUEEN SHOALS	24.36
18692	RYMAL JAMES AVIS ETUX	O&G 1/2 OF 8667/15000 INT 1276.06 AC	
		WTS QUEEN SHOALS	24.36
10(02	DVALAL LOGEDU HOLLEV		
	RYMAL JOSEPH HOLLEY	1/2 OF 1/2 INT O&G 135 AC WTS PORTER	24.36
18694	RYMAL JOSEPH HOLLEY	O&G 1/2 OF 8667/15000 INT 238 WTS	
		QUEEN SHOALS	32.02
18695	RYMAL JOSEPH HOLLEY	O&G 1/2 OF 8667/15000 INT 1276.06 AC	
10075	KTM//E JOBELTI HOEEET		94.01
		WTS QUEEN SHOALS	84.01
10-00	a contract of the set		
18700	SALVATION ARMY CHARLESTON AREA	COAL 5/10 INT 118 AC WTS QUEEN SHOALS	27.53
18713	SAMPLES CLIFFORD A ETAL	SUR LOT N S ELK	71.98
18713 18748	SAMPLES CLIFFORD A ETAL SAMPLES JOYCE A	SUR LOT N S ELK SUR 2.25 AC WTS PORTER	71.98 555.60
18713 18748 18818	SAMPLES CLIFFORD A ETAL SAMPLES JOYCE A SAUNDERS GUY MICHAEL	SUR LOT N S ELK SUR 2.25 AC WTS PORTER LESS ROW SUR 49.5 AC SPRUCE FORK	71.98 555.60 152.92
18713 18748 18818 18890	SAMPLES CLIFFORD A ETAL SAMPLES JOYCE A SAUNDERS GUY MICHAEL SIMMONS THOMAS EUGENE	SUR LOT N S ELK SUR 2.25 AC WTS PORTER LESS ROW SUR 49.5 AC SPRUCE FORK SUR 1.5 AC PORTER	71.98 555.60
18713 18748 18818 18890	SAMPLES CLIFFORD A ETAL SAMPLES JOYCE A SAUNDERS GUY MICHAEL	SUR LOT N S ELK SUR 2.25 AC WTS PORTER LESS ROW SUR 49.5 AC SPRUCE FORK	71.98 555.60 152.92
18713 18748 18818 18890 18917	SAMPLES CLIFFORD A ETAL SAMPLES JOYCE A SAUNDERS GUY MICHAEL SIMMONS THOMAS EUGENE SMITH DAVID H ETUX	SUR LOT N S ELK SUR 2.25 AC WTS PORTER LESS ROW SUR 49.5 AC SPRUCE FORK SUR 1.5 AC PORTER SUR LOT WTS PORTER	71.98 555.60 152.92 119.04 26.08
18713 18748 18818 18890 18917 18927	SAMPLES CLIFFORD A ETAL SAMPLES JOYCE A SAUNDERS GUY MICHAEL SIMMONS THOMAS EUGENE SMITH DAVID H ETUX SMITH TAMMY RENAE ETVIR	SUR LOT N S ELK SUR 2.25 AC WTS PORTER LESS ROW SUR 49.5 AC SPRUCE FORK SUR 1.5 AC PORTER SUR LOT WTS PORTER (T) SUR 4.5 AC FALLING ROCK	71.98 555.60 152.92 119.04 26.08 85.15
18713 18748 18818 18890 18917 18927 18962	SAMPLES CLIFFORD A ETAL SAMPLES JOYCE A SAUNDERS GUY MICHAEL SIMMONS THOMAS EUGENE SMITH DAVID H ETUX SMITH TAMMY RENAE ETVIR STARCHER RONALD R ETAL	SUR LOT N S ELK SUR 2.25 AC WTS PORTER LESS ROW SUR 49.5 AC SPRUCE FORK SUR 1.5 AC PORTER SUR LOT WTS PORTER (T) SUR 4.5 AC FALLING ROCK SUR (T) LOT 11 MCWAKI	71.98 555.60 152.92 119.04 26.08 85.15 73.44
18713 18748 18818 18890 18917 18927 18962 18995	SAMPLES CLIFFORD A ETAL SAMPLES JOYCE A SAUNDERS GUY MICHAEL SIMMONS THOMAS EUGENE SMITH DAVID H ETUX SMITH TAMMY RENAE ETVIR STARCHER RONALD R ETAL SUMMERS-BAIR KATE D ETVIR	SUR LOT N S ELK SUR 2.25 AC WTS PORTER LESS ROW SUR 49.5 AC SPRUCE FORK SUR 1.5 AC PORTER SUR LOT WTS PORTER (T) SUR 4.5 AC FALLING ROCK SUR (T) LOT 11 MCWAKI SUR 105 AC BIRCH RUN	71.98 555.60 152.92 119.04 26.08 85.15 73.44 436.14
18713 18748 18818 18890 18917 18927 18962 18995	SAMPLES CLIFFORD A ETAL SAMPLES JOYCE A SAUNDERS GUY MICHAEL SIMMONS THOMAS EUGENE SMITH DAVID H ETUX SMITH TAMMY RENAE ETVIR STARCHER RONALD R ETAL	SUR LOT N S ELK SUR 2.25 AC WTS PORTER LESS ROW SUR 49.5 AC SPRUCE FORK SUR 1.5 AC PORTER SUR LOT WTS PORTER (T) SUR 4.5 AC FALLING ROCK SUR (T) LOT 11 MCWAKI	71.98 555.60 152.92 119.04 26.08 85.15 73.44
18713 18748 18818 18890 18917 18927 18962 18995 18996	SAMPLES CLIFFORD A ETAL SAMPLES JOYCE A SAUNDERS GUY MICHAEL SIMMONS THOMAS EUGENE SMITH DAVID H ETUX SMITH TAMMY RENAE ETVIR STARCHER RONALD R ETAL SUMMERS-BAIR KATE D ETVIR SUMMERS-BAIR KATE D ETVIR	SUR LOT N S ELK SUR 2.25 AC WTS PORTER LESS ROW SUR 49.5 AC SPRUCE FORK SUR 1.5 AC PORTER SUR LOT WTS PORTER (T) SUR 4.5 AC FALLING ROCK SUR (T) LOT 11 MCWAKI SUR 105 AC BIRCH RUN SUR 50 AC BIRCH RUN	71.98 555.60 152.92 119.04 26.08 85.15 73.44 436.14 225.90
18713 18748 18818 18890 18917 18927 18962 18995 18996 19000	SAMPLES CLIFFORD A ETAL SAMPLES JOYCE A SAUNDERS GUY MICHAEL SIMMONS THOMAS EUGENE SMITH DAVID H ETUX SMITH TAMMY RENAE ETVIR STARCHER RONALD R ETAL SUMMERS-BAIR KATE D ETVIR SUMMERS-BAIR KATE D ETVIR TACKETT ANTHONY N ETUX	SUR LOT N S ELK SUR 2.25 AC WTS PORTER LESS ROW SUR 49.5 AC SPRUCE FORK SUR 1.5 AC PORTER SUR LOT WTS PORTER (T) SUR 4.5 AC FALLING ROCK SUR (T) LOT 11 MCWAKI SUR 105 AC BIRCH RUN SUR 50 AC BIRCH RUN SUR 50 AC & ROW N S ELK	71.98 555.60 152.92 119.04 26.08 85.15 73.44 436.14 225.90 75.18
18713 18748 18818 18890 18917 18927 18962 18995 18996 19000 19013	SAMPLES CLIFFORD A ETAL SAMPLES JOYCE A SAUNDERS GUY MICHAEL SIMMONS THOMAS EUGENE SMITH DAVID H ETUX SMITH TAMMY RENAE ETVIR STARCHER RONALD R ETAL SUMMERS-BAIR KATE D ETVIR SUMMERS-BAIR KATE D ETVIR TACKETT ANTHONY N ETUX TAYLOR DONALD W ETAL	SUR LOT N S ELK SUR 2.25 AC WTS PORTER LESS ROW SUR 49.5 AC SPRUCE FORK SUR 1.5 AC PORTER SUR LOT WTS PORTER (T) SUR 4.5 AC FALLING ROCK SUR (T) LOT 11 MCWAKI SUR 105 AC BIRCH RUN SUR 50 AC BIRCH RUN SUR 50 AC & ROW N S ELK SUR 1.75 AC WTS PORTER	71.98 555.60 152.92 119.04 26.08 85.15 73.44 436.14 225.90 75.18 37.39
18713 18748 18818 18890 18917 18927 18962 18995 18996 19000 19013 19031	SAMPLES CLIFFORD A ETAL SAMPLES JOYCE A SAUNDERS GUY MICHAEL SIMMONS THOMAS EUGENE SMITH DAVID H ETUX SMITH TAMMY RENAE ETVIR STARCHER RONALD R ETAL SUMMERS-BAIR KATE D ETVIR SUMMERS-BAIR KATE D ETVIR TACKETT ANTHONY N ETUX TAYLOR DONALD W ETAL TAYLOR STEPHEN ETUX	SUR LOT N S ELK SUR 2.25 AC WTS PORTER LESS ROW SUR 49.5 AC SPRUCE FORK SUR 1.5 AC PORTER SUR LOT WTS PORTER (T) SUR 4.5 AC FALLING ROCK SUR (T) LOT 11 MCWAKI SUR 105 AC BIRCH RUN SUR 50 AC BIRCH RUN SUR 50 AC & ROW N S ELK SUR 1.75 AC WTS PORTER SUR 61 AC LITTLE SYCAMORE	71.98 555.60 152.92 119.04 26.08 85.15 73.44 436.14 225.90 75.18 37.39 572.45
18713 18748 18818 18890 18917 18927 18962 18995 18996 19000 19013 19031	SAMPLES CLIFFORD A ETAL SAMPLES JOYCE A SAUNDERS GUY MICHAEL SIMMONS THOMAS EUGENE SMITH DAVID H ETUX SMITH TAMMY RENAE ETVIR STARCHER RONALD R ETAL SUMMERS-BAIR KATE D ETVIR SUMMERS-BAIR KATE D ETVIR TACKETT ANTHONY N ETUX TAYLOR DONALD W ETAL	SUR LOT N S ELK SUR 2.25 AC WTS PORTER LESS ROW SUR 49.5 AC SPRUCE FORK SUR 1.5 AC PORTER SUR LOT WTS PORTER (T) SUR 4.5 AC FALLING ROCK SUR (T) LOT 11 MCWAKI SUR 105 AC BIRCH RUN SUR 50 AC BIRCH RUN SUR 50 AC & ROW N S ELK SUR 1.75 AC WTS PORTER	71.98 555.60 152.92 119.04 26.08 85.15 73.44 436.14 225.90 75.18 37.39
18713 18748 18818 18890 18917 18927 18962 18995 18996 19000 19013 19031 19045	SAMPLES CLIFFORD A ETAL SAMPLES JOYCE A SAUNDERS GUY MICHAEL SIMMONS THOMAS EUGENE SMITH DAVID H ETUX SMITH TAMMY RENAE ETVIR STARCHER RONALD R ETAL SUMMERS-BAIR KATE D ETVIR SUMMERS-BAIR KATE D ETVIR TACKETT ANTHONY N ETUX TAYLOR DONALD W ETAL TAYLOR STEPHEN ETUX	SUR LOT N S ELK SUR 2.25 AC WTS PORTER LESS ROW SUR 49.5 AC SPRUCE FORK SUR 1.5 AC PORTER SUR LOT WTS PORTER (T) SUR 4.5 AC FALLING ROCK SUR (T) LOT 11 MCWAKI SUR 105 AC BIRCH RUN SUR 50 AC BIRCH RUN SUR 50 AC & ROW N S ELK SUR 1.75 AC WTS PORTER SUR 61 AC LITTLE SYCAMORE	71.98 555.60 152.92 119.04 26.08 85.15 73.44 436.14 225.90 75.18 37.39 572.45
18713 18748 18818 18890 18917 18927 18962 18995 18996 19000 19013 19031 19045 19079	SAMPLES CLIFFORD A ETAL SAMPLES JOYCE A SAUNDERS GUY MICHAEL SIMMONS THOMAS EUGENE SMITH DAVID H ETUX SMITH TAMMY RENAE ETVIR STARCHER RONALD R ETAL SUMMERS-BAIR KATE D ETVIR SUMMERS-BAIR KATE D ETVIR TACKETT ANTHONY N ETUX TAYLOR DONALD W ETAL TAYLOR STEPHEN ETUX THOMPSON AMY TOWNSEND ROBERT E	SUR LOT N S ELK SUR 2.25 AC WTS PORTER LESS ROW SUR 49.5 AC SPRUCE FORK SUR 1.5 AC PORTER SUR LOT WTS PORTER (T) SUR 4.5 AC FALLING ROCK SUR (T) LOT 11 MCWAKI SUR 105 AC BIRCH RUN SUR 50 AC BIRCH RUN SUR 50 AC BIRCH RUN SUR 50 AC & ROW N S ELK SUR 1.75 AC WTS PORTER SUR 61 AC LITTLE SYCAMORE SUR 1/5 INT 1.14 AC JACKS BEND LT 18 SUR 1/2 INT 65.3 AC FALLING ROCK	71.98 555.60 152.92 119.04 26.08 85.15 73.44 436.14 225.90 75.18 37.39 572.45 38.18 299.61
18713 18748 18818 18890 18917 18927 18962 18995 18996 19000 19013 19031 19045 19079 19159	SAMPLES CLIFFORD A ETAL SAMPLES JOYCE A SAUNDERS GUY MICHAEL SIMMONS THOMAS EUGENE SMITH DAVID H ETUX SMITH TAMMY RENAE ETVIR STARCHER RONALD R ETAL SUMMERS-BAIR KATE D ETVIR SUMMERS-BAIR KATE D ETVIR TACKETT ANTHONY N ETUX TAYLOR DONALD W ETAL TAYLOR STEPHEN ETUX THOMPSON AMY TOWNSEND ROBERT E WALKER DUSTY DALE ETAL	SUR LOT N S ELK SUR 2.25 AC WTS PORTER LESS ROW SUR 49.5 AC SPRUCE FORK SUR 1.5 AC PORTER SUR LOT WTS PORTER (T) SUR 4.5 AC FALLING ROCK SUR (T) LOT 11 MCWAKI SUR 105 AC BIRCH RUN SUR 50 AC BIRCH RUN SUR 50 AC BIRCH RUN SUR .50 AC & ROW N S ELK SUR 1.75 AC WTS PORTER SUR 61 AC LITTLE SYCAMORE SUR 1/5 INT 1.14 AC JACKS BEND LT 18 SUR 1/2 INT 65.3 AC FALLING ROCK SUR 6.98 QUEEN SHOALS	71.98 555.60 152.92 119.04 26.08 85.15 73.44 436.14 225.90 75.18 37.39 572.45 38.18 299.61 92.98
18713 18748 18818 18890 18917 18927 18962 18995 18996 19000 19013 19031 19045 19079 19159 19162	SAMPLES CLIFFORD A ETAL SAMPLES JOYCE A SAUNDERS GUY MICHAEL SIMMONS THOMAS EUGENE SMITH DAVID H ETUX SMITH TAMMY RENAE ETVIR STARCHER RONALD R ETAL SUMMERS-BAIR KATE D ETVIR SUMMERS-BAIR KATE D ETVIR TACKETT ANTHONY N ETUX TAYLOR DONALD W ETAL TAYLOR STEPHEN ETUX THOMPSON AMY TOWNSEND ROBERT E WALKER DUSTY DALE ETAL WALKER JEFFREY V	SUR LOT N S ELK SUR 2.25 AC WTS PORTER LESS ROW SUR 49.5 AC SPRUCE FORK SUR 1.5 AC PORTER SUR LOT WTS PORTER (T) SUR 4.5 AC FALLING ROCK SUR (T) LOT 11 MCWAKI SUR 105 AC BIRCH RUN SUR 50 AC BIRCH RUN SUR 50 AC & ROW N S ELK SUR 1.75 AC WTS PORTER SUR 61 AC LITTLE SYCAMORE SUR 1/5 INT 1.14 AC JACKS BEND LT 18 SUR 1/2 INT 65.3 AC FALLING ROCK SUR 6.98 QUEEN SHOALS SUR .96 AC JACKS BEND	71.98 555.60 152.92 119.04 26.08 85.15 73.44 436.14 225.90 75.18 37.39 572.45 38.18 299.61 92.98 93.41
18713 18748 18818 18817 18927 18962 18995 18996 19000 19013 19045 19079 19159 19162 19177	SAMPLES CLIFFORD A ETAL SAMPLES JOYCE A SAUNDERS GUY MICHAEL SIMMONS THOMAS EUGENE SMITH DAVID H ETUX SMITH TAMMY RENAE ETVIR STARCHER RONALD R ETAL SUMMERS-BAIR KATE D ETVIR SUMMERS-BAIR KATE D ETVIR TACKETT ANTHONY N ETUX TAYLOR DONALD W ETAL TAYLOR STEPHEN ETUX THOMPSON AMY TOWNSEND ROBERT E WALKER DUSTY DALE ETAL WALKER JEFFREY V WARDEN CHARLES D JR	SUR LOT N S ELK SUR 2.25 AC WTS PORTER LESS ROW SUR 49.5 AC SPRUCE FORK SUR 1.5 AC PORTER SUR LOT WTS PORTER (T) SUR 4.5 AC FALLING ROCK SUR (T) LOT 11 MCWAKI SUR 105 AC BIRCH RUN SUR 50 AC BIRCH RUN SUR 50 AC BIRCH RUN SUR 50 AC & ROW N S ELK SUR 1.75 AC WTS PORTER SUR 61 AC LITTLE SYCAMORE SUR 1/2 INT 65.3 AC FALLING ROCK SUR .98 QUEEN SHOALS SUR .96 AC JACKS BEND SUR 20.5 AC S S ELK	71.98 555.60 152.92 119.04 26.08 85.15 73.44 436.14 225.90 75.18 37.39 572.45 38.18 299.61 92.98 93.41 112.09
18713 18748 18818 18817 18927 18962 18995 18996 19000 19013 19045 19079 19159 19162 19177	SAMPLES CLIFFORD A ETAL SAMPLES JOYCE A SAUNDERS GUY MICHAEL SIMMONS THOMAS EUGENE SMITH DAVID H ETUX SMITH TAMMY RENAE ETVIR STARCHER RONALD R ETAL SUMMERS-BAIR KATE D ETVIR SUMMERS-BAIR KATE D ETVIR TACKETT ANTHONY N ETUX TAYLOR DONALD W ETAL TAYLOR STEPHEN ETUX THOMPSON AMY TOWNSEND ROBERT E WALKER DUSTY DALE ETAL WALKER JEFFREY V	SUR LOT N S ELK SUR 2.25 AC WTS PORTER LESS ROW SUR 49.5 AC SPRUCE FORK SUR 1.5 AC PORTER SUR LOT WTS PORTER (T) SUR 4.5 AC FALLING ROCK SUR (T) LOT 11 MCWAKI SUR 105 AC BIRCH RUN SUR 50 AC BIRCH RUN SUR 50 AC & ROW N S ELK SUR 1.75 AC WTS PORTER SUR 61 AC LITTLE SYCAMORE SUR 1/5 INT 1.14 AC JACKS BEND LT 18 SUR 1/2 INT 65.3 AC FALLING ROCK SUR 6.98 QUEEN SHOALS SUR .96 AC JACKS BEND	71.98 555.60 152.92 119.04 26.08 85.15 73.44 436.14 225.90 75.18 37.39 572.45 38.18 299.61 92.98 93.41
18713 18748 18818 18890 18917 18927 18962 18995 18996 19000 19013 19031 19045 19079 19159 19162 19177 19178	SAMPLES CLIFFORD A ETAL SAMPLES JOYCE A SAUNDERS GUY MICHAEL SIMMONS THOMAS EUGENE SMITH DAVID H ETUX SMITH TAMMY RENAE ETVIR STARCHER RONALD R ETAL SUMMERS-BAIR KATE D ETVIR SUMMERS-BAIR KATE D ETVIR TACKETT ANTHONY N ETUX TAYLOR DONALD W ETAL TAYLOR STEPHEN ETUX THOMPSON AMY TOWNSEND ROBERT E WALKER DISTY DALE ETAL WALKER JEFFREY V WARDEN CHARLES D JR WARDEN CHARLES D JR	SUR LOT N S ELK SUR 2.25 AC WTS PORTER LESS ROW SUR 49.5 AC SPRUCE FORK SUR 1.5 AC PORTER SUR LOT WTS PORTER (T) SUR 4.5 AC FALLING ROCK SUR (T) LOT 11 MCWAKI SUR 105 AC BIRCH RUN SUR 50 AC BIRCH RUN SUR 50 AC & ROW N S ELK SUR 1.75 AC WTS PORTER SUR 61 AC LITTLE SYCAMORE SUR 1/2 INT 1.14 AC JACKS BEND LT 18 SUR 1/2 INT 65.3 AC FALLING ROCK SUR .98 QUEEN SHOALS SUR 2.5 AC S S ELK SUR 2.5 AC S S ELK	71.98 555.60 152.92 119.04 26.08 85.15 73.44 436.14 225.90 75.18 37.39 572.45 38.18 299.61 92.98 93.41 112.09 27.83
18713 18748 18818 18890 18917 18962 18995 18996 19000 19013 19031 19045 19079 19159 19162 19177 19178 19179	SAMPLES CLIFFORD A ETAL SAMPLES JOYCE A SAUNDERS GUY MICHAEL SIMMONS THOMAS EUGENE SMITH DAVID H ETUX SMITH TAMMY RENAE ETVIR STARCHER RONALD R ETAL SUMMERS-BAIR KATE D ETVIR SUMMERS-BAIR KATE D ETVIR TACKETT ANTHONY N ETUX TAYLOR DONALD W ETAL TAYLOR STEPHEN ETUX THOMPSON AMY TOWNSEND ROBERT E WALKER DUSTY DALE ETAL WALKER JEFFREY V WARDEN CHARLES D JR WARDEN CHARLES D JR	SUR LOT N S ELK SUR 2.25 AC WTS PORTER LESS ROW SUR 49.5 AC SPRUCE FORK SUR 1.5 AC PORTER SUR LOT WTS PORTER (T) SUR 4.5 AC FALLING ROCK SUR (T) LOT 11 MCWAKI SUR 105 AC BIRCH RUN SUR 50 AC BIRCH RUN SUR 50 AC BIRCH RUN SUR 50 AC & ROW N S ELK SUR 1.75 AC WTS PORTER SUR 61 AC LITTLE SYCAMORE SUR 1/2 INT 65.3 AC FALLING ROCK SUR 6.98 QUEEN SHOALS SUR 96 AC JACKS BEND SUR 20.5 AC S ELK SUR 2 AC S S ELK	71.98 555.60 152.92 119.04 26.08 85.15 73.44 436.14 225.90 75.18 37.39 572.45 38.18 299.61 92.98 93.41 112.09 27.83 189.42
18713 18748 18818 18890 18917 18962 18996 19000 19013 19031 19045 19079 19159 19159 19177 19178 19179	SAMPLES CLIFFORD A ETAL SAMPLES JOYCE A SAUNDERS GUY MICHAEL SIMMONS THOMAS EUGENE SMITH DAVID H ETUX SMITH TAMMY RENAE ETVIR STARCHER RONALD R ETAL SUMMERS-BAIR KATE D ETVIR SUMMERS-BAIR KATE D ETVIR TACKETT ANTHONY N ETUX TAYLOR DONALD W ETAL TAYLOR STEPHEN ETUX THOMPSON AMY TOWNSEND ROBERT E WALKER DUSTY DALE ETAL WALKER JEFFREY V WARDEN CHARLES D JR WARDEN CHARLES D JR WARDEN CHARLES D JR	SUR LOT N S ELK SUR 2.25 AC WTS PORTER LESS ROW SUR 49.5 AC SPRUCE FORK SUR 1.5 AC PORTER SUR LOT WTS PORTER (T) SUR 4.5 AC FALLING ROCK SUR (T) LOT 11 MCWAKI SUR 105 AC BIRCH RUN SUR 50 AC BIRCH RUN SUR 50 AC BIRCH RUN SUR 1.75 AC WTS PORTER SUR 61 AC LITTLE SYCAMORE SUR 1/5 INT 1.14 AC JACKS BEND LT 18 SUR 1/2 INT 65.3 AC FALLING ROCK SUR 6.98 QUEEN SHOALS SUR .96 AC JACKS BEND SUR 20.5 AC S ELK SUR 38 AC S S ELK SUR 1 AC S S ELK	71.98 555.60 152.92 119.04 26.08 85.15 73.44 436.14 225.90 75.18 37.39 572.45 38.18 299.61 92.98 93.41 112.09 27.83 189.42 24.36
18713 18748 18818 18890 18917 18927 18962 18995 18996 19000 19013 19031 19045 19079 19159 19162 19177 19178 19179 19180 19190	SAMPLES CLIFFORD A ETAL SAMPLES JOYCE A SAUNDERS GUY MICHAEL SIMMONS THOMAS EUGENE SMITH DAVID H ETUX SMITH TAMMY RENAE ETVIR STARCHER RONALD R ETAL SUMMERS-BAIR KATE D ETVIR SUMMERS-BAIR KATE D ETVIR TACKETT ANTHONY N ETUX TAYLOR DONALD W ETAL TAYLOR DONALD W ETAL TAYLOR STEPHEN ETUX THOMPSON AMY TOWNSEND ROBERT E WALKER JUSTY DALE ETAL WALKER JEFFREY V WARDEN CHARLES D JR WARDEN CHARLES D JR WARDEN CHARLES D JR WARDEN CHARLES D JR WARDEN CHARLES D JR	SUR LOT N S ELK SUR 2.25 AC WTS PORTER LESS ROW SUR 49.5 AC SPRUCE FORK SUR 1.5 AC PORTER SUR LOT WTS PORTER (T) SUR 4.5 AC FALLING ROCK SUR (T) LOT 11 MCWAKI SUR 105 AC BIRCH RUN SUR 50 AC BIRCH RUN SUR 50 AC BIRCH RUN SUR 50 AC & ROW N S ELK SUR 1.75 AC WTS PORTER SUR 61 AC LITTLE SYCAMORE SUR 1/5 INT 1.14 AC JACKS BEND LT 18 SUR 1/2 INT 65.3 AC FALLING ROCK SUR 6.98 QUEEN SHOALS SUR 96 AC JACKS BEND SUR 20.5 AC S S ELK SUR 2 AC S S ELK SUR 38 AC S S ELK SUR 1 AC S S ELK SUR 9 AC WTS BLUE CREEK	71.98 555.60 152.92 119.04 26.08 85.15 73.44 436.14 225.90 75.18 37.39 572.45 38.18 299.61 92.98 93.41 112.09 27.83 189.42 24.36 177.10
18713 18748 18818 18890 18917 18927 18962 18995 18996 19000 19013 19031 19045 19079 19159 19162 19177 19178 19179 19180 19190	SAMPLES CLIFFORD A ETAL SAMPLES JOYCE A SAUNDERS GUY MICHAEL SIMMONS THOMAS EUGENE SMITH DAVID H ETUX SMITH TAMMY RENAE ETVIR STARCHER RONALD R ETAL SUMMERS-BAIR KATE D ETVIR SUMMERS-BAIR KATE D ETVIR TACKETT ANTHONY N ETUX TAYLOR DONALD W ETAL TAYLOR STEPHEN ETUX THOMPSON AMY TOWNSEND ROBERT E WALKER DUSTY DALE ETAL WALKER JEFFREY V WARDEN CHARLES D JR WARDEN CHARLES D JR WARDEN CHARLES D JR	SUR LOT N S ELK SUR 2.25 AC WTS PORTER LESS ROW SUR 49.5 AC SPRUCE FORK SUR 1.5 AC PORTER SUR LOT WTS PORTER (T) SUR 4.5 AC FALLING ROCK SUR (T) LOT 11 MCWAKI SUR 105 AC BIRCH RUN SUR 50 AC BIRCH RUN SUR 50 AC BIRCH RUN SUR 1.75 AC WTS PORTER SUR 61 AC LITTLE SYCAMORE SUR 1/5 INT 1.14 AC JACKS BEND LT 18 SUR 1/2 INT 65.3 AC FALLING ROCK SUR 6.98 QUEEN SHOALS SUR .96 AC JACKS BEND SUR 20.5 AC S ELK SUR 38 AC S S ELK SUR 1 AC S S ELK	71.98 555.60 152.92 119.04 26.08 85.15 73.44 436.14 225.90 75.18 37.39 572.45 38.18 299.61 92.98 93.41 112.09 27.83 189.42 24.36
18713 18748 18818 18890 18917 18927 18962 18995 18996 19000 19013 19031 19045 19079 19159 19162 19177 19178 19179 19180 19190 19195	SAMPLES CLIFFORD A ETAL SAMPLES JOYCE A SAUNDERS GUY MICHAEL SIMMONS THOMAS EUGENE SMITH DAVID H ETUX SMITH TAMMY RENAE ETVIR STARCHER RONALD R ETAL SUMMERS-BAIR KATE D ETVIR SUMMERS-BAIR KATE D ETVIR TACKETT ANTHONY N ETUX TAYLOR DONALD W ETAL TAYLOR DONALD W ETAL TAYLOR STEPHEN ETUX THOMPSON AMY TOWNSEND ROBERT E WALKER JUSTY DALE ETAL WALKER JEFFREY V WARDEN CHARLES D JR WARDEN CHARLES D JR WARDEN CHARLES D JR WARDEN CHARLES D JR WARDEN CHARLES D JR	SUR LOT N S ELK SUR 2.25 AC WTS PORTER LESS ROW SUR 49.5 AC SPRUCE FORK SUR 1.5 AC PORTER SUR LOT WTS PORTER (T) SUR 4.5 AC FALLING ROCK SUR (T) LOT 11 MCWAKI SUR 105 AC BIRCH RUN SUR 50 AC BIRCH RUN SUR 50 AC BIRCH RUN SUR 50 AC & ROW N S ELK SUR 1.75 AC WTS PORTER SUR 61 AC LITTLE SYCAMORE SUR 1/5 INT 1.14 AC JACKS BEND LT 18 SUR 1/2 INT 65.3 AC FALLING ROCK SUR 6.98 QUEEN SHOALS SUR 96 AC JACKS BEND SUR 20.5 AC S S ELK SUR 2 AC S S ELK SUR 38 AC S S ELK SUR 1 AC S S ELK SUR 9 AC WTS BLUE CREEK	71.98 555.60 152.92 119.04 26.08 85.15 73.44 436.14 225.90 75.18 37.39 572.45 38.18 299.61 92.98 93.41 112.09 27.83 189.42 24.36 177.10
18713 18748 18818 18890 18917 18927 18962 18995 18996 19000 19013 19045 19079 19159 19162 19177 19178 19179 19180 19190 19195 19196	SAMPLES CLIFFORD A ETAL SAMPLES JOYCE A SAUNDERS GUY MICHAEL SIMMONS THOMAS EUGENE SMITH DAVID H ETUX SMITH TAMMY RENAE ETVIR STARCHER RONALD R ETAL SUMMERS-BAIR KATE D ETVIR SUMMERS-BAIR KATE D ETVIR TACKETT ANTHONY N ETUX TAYLOR DONALD W ETAL TAYLOR STEPHEN ETUX THOMPSON AMY TOWNSEND ROBERT E WALKER DUSTY DALE ETAL WALKER JEFFREY V WARDEN CHARLES D JR WARDEN CHARLES D JR WEAVER CAROL ETAL WEST JOAN D ETAL WEST JOAN D ETAL	SUR LOT N S ELK SUR 2.25 AC WTS PORTER LESS ROW SUR 49.5 AC SPRUCE FORK SUR 1.5 AC PORTER SUR LOT WTS PORTER (T) SUR 4.5 AC FALLING ROCK SUR (T) LOT 11 MCWAKI SUR 105 AC BIRCH RUN SUR 50 AC BIRCH RUN SUR 50 AC & ROW N S ELK SUR 1.75 AC WTS PORTER SUR 61 AC LITTLE SYCAMORE SUR 1/5 INT 1.14 AC JACKS BEND LT 18 SUR 1/2 INT 65.3 AC FALLING ROCK SUR 6.98 QUEEN SHOALS SUR 96 AC JACKS BEND SUR 20.5 AC S ELK SUR 2 AC S S ELK SUR 1 AC S S ELK SUR 9 AC WTS BLUE CREEK (T) SUR 6 AC TWISTABOUT SUR 1 AC TWISTABOUT	71.98 555.60 152.92 119.04 26.08 85.15 73.44 436.14 225.90 75.18 37.39 572.45 38.18 299.61 92.98 93.41 112.09 27.83 189.42 24.36 177.10 176.37 24.36
18713 18748 18818 18817 18927 18962 18995 18996 19000 19013 19031 19045 19079 19159 19162 19177 19178 19179 19180 19195 19196 19197	SAMPLES CLIFFORD A ETAL SAMPLES JOYCE A SAUNDERS GUY MICHAEL SIMMONS THOMAS EUGENE SMITH DAVID H ETUX SMITH TAMMY RENAE ETVIR STARCHER RONALD R ETAL SUMMERS-BAIR KATE D ETVIR SUMMERS-BAIR KATE D ETVIR TACKETT ANTHONY N ETUX TAYLOR DONALD W ETAL TAYLOR STEPHEN ETUX THOMPSON AMY TOWNSEND ROBERT E WALKER DUSTY DALE ETAL WALKER JEFFREY V WARDEN CHARLES D JR WARDEN CHARLES D JR WARDEN CHARLES D JR WARDEN CHARLES D JR WARDEN CHARLES D JR WEAVER CAROL ETAL WEST JOAN D ETAL WEST JOAN D ETAL	SUR LOT N S ELK SUR 2.25 AC WTS PORTER LESS ROW SUR 49.5 AC SPRUCE FORK SUR 1.5 AC PORTER SUR LOT WTS PORTER (T) SUR 4.5 AC FALLING ROCK SUR (T) LOT 11 MCWAKI SUR 105 AC BIRCH RUN SUR 50 AC BIRCH RUN SUR 50 AC BIRCH RUN SUR 50 AC & ROW N S ELK SUR 1.75 AC WTS PORTER SUR 61 AC LITTLE SYCAMORE SUR 1/5 INT 1.14 AC JACKS BEND LT 18 SUR 1/2 INT 65.3 AC FALLING ROCK SUR 6.98 QUEEN SHOALS SUR 20.5 AC S S ELK SUR 2 AC S S ELK SUR 1 AC S S ELK SUR 2 AC S S ELK SUR 1 AC S S ELK SUR 9 AC WTS BLUE CREEK (T) SUR 6 AC TWISTABOUT SUR 1 AC TWISTABOUT SUR 7 AC TWISTABOUT	71.98 555.60 152.92 119.04 26.08 85.15 73.44 436.14 225.90 75.18 37.39 572.45 38.18 299.61 92.98 93.41 112.09 27.83 189.42 24.36 177.10 176.37 24.36 360.57
18713 18748 18818 18890 18917 18927 18962 18995 18996 19000 19013 19031 19031 19045 19079 19159 19162 19177 19178 19179 19180 19195 19196	SAMPLES CLIFFORD A ETAL SAMPLES JOYCE A SAUNDERS GUY MICHAEL SIMMONS THOMAS EUGENE SMITH DAVID H ETUX SMITH TAMMY RENAE ETVIR STARCHER RONALD R ETAL SUMMERS-BAIR KATE D ETVIR SUMMERS-BAIR KATE D ETVIR TACKETT ANTHONY N ETUX TAYLOR DONALD W ETAL TAYLOR STEPHEN ETUX THOMPSON AMY TOWNSEND ROBERT E WALKER DUSTY DALE ETAL WARDEN CHARLES D JR WARDEN CHARLES D JR WARDEN CHARLES D JR WARDEN CHARLES D JR WEAVER CAROL ETAL WEST JOAN D ETAL WEST JOAN D ETAL WEST JOAN D ETAL WEST JOAN D ETAL WHITE CHARLES	SUR LOT N S ELK SUR 2.25 AC WTS PORTER LESS ROW SUR 49.5 AC SPRUCE FORK SUR 1.5 AC PORTER SUR LOT WTS PORTER (T) SUR 4.5 AC FALLING ROCK SUR (T) LOT 11 MCWAKI SUR 105 AC BIRCH RUN SUR 50 AC BIRCH RUN SUR 50 AC & ROW N S ELK SUR 1.75 AC WTS PORTER SUR 61 AC LITTLE SYCAMORE SUR 1/2 INT 65.3 AC FALLING ROCK SUR 1/2 INT 65.3 AC FALLING ROCK SUR 20.5 AC S ELK SUR 2.5 AC S S ELK SUR 2 AC S S ELK SUR 38 AC S S ELK SUR 38 AC S S ELK SUR 1 AC TWISTABOUT SUR 1 AC TWISTABOUT SUR 7 AC TWISTABOUT SUR 3.82 AC MOUTH BIG LAUREL	71.98 555.60 152.92 119.04 26.08 85.15 73.44 436.14 225.90 75.18 37.39 572.45 38.18 299.61 92.98 93.41 112.09 27.83 189.42 24.36 177.10 176.37 24.36 360.57 87.77
18713 18748 18818 18890 18917 18927 18962 18995 18996 19000 19013 19031 19031 19031 19045 19079 19159 19162 19177 19178 19179 19180 19195 19196 19197 19208 19209	SAMPLES CLIFFORD A ETAL SAMPLES JOYCE A SAUNDERS GUY MICHAEL SIMMONS THOMAS EUGENE SMITH DAVID H ETUX SMITH TAMMY RENAE ETVIR STARCHER RONALD R ETAL SUMMERS-BAIR KATE D ETVIR SUMMERS-BAIR KATE D ETVIR TACKETT ANTHONY N ETUX TAYLOR DONALD W ETAL TAYLOR DONALD W ETAL TAYLOR STEPHEN ETUX THOMPSON AMY TOWNSEND ROBERT E WALKER DUSTY DALE ETAL WARDEN CHARLES D JR WARDEN CHARLES D JR WEAVER CAROL ETAL WEST JOAN D ETAL WEST JOAN D ETAL WEST JOAN D ETAL WHITE CHARLES WHITE CHARLES E ETUX	SUR LOT N S ELK SUR 2.25 AC WTS PORTER LESS ROW SUR 49.5 AC SPRUCE FORK SUR 1.5 AC PORTER SUR LOT WTS PORTER (T) SUR 4.5 AC FALLING ROCK SUR (T) LOT 11 MCWAKI SUR 105 AC BIRCH RUN SUR 50 AC BIRCH RUN SUR 50 AC & ROW N S ELK SUR 1.75 AC WTS PORTER SUR 61 AC LITTLE SYCAMORE SUR 1/2 INT 65.3 AC FALLING ROCK SUR 2.50 AC & ROW N S ELK SUR 1/2 INT 65.3 AC FALLING ROCK SUR 2.50 AC S ELK SUR 2.50 AC S S ELK SUR 2.50 AC S S ELK SUR 38 AC S S ELK SUR 1 AC S S ELK SUR 1 AC S S ELK SUR 9 AC WTS BLUE CREEK (T) SUR 6 AC TWISTABOUT SUR 1 AC TWISTABOUT SUR 3.82 AC MOUTH BIG LAUREL SUR (T) 8.79 AC MOUTH BIG LAUREL	71.98 555.60 152.92 119.04 26.08 85.15 73.44 436.14 225.90 75.18 37.39 572.45 38.18 299.61 92.98 93.41 112.09 27.83 189.42 24.36 177.10 176.37 24.36 360.57
18713 18748 18818 18890 18917 18927 18962 18995 18996 19000 19013 19031 19031 19031 19045 19079 19159 19162 19177 19178 19179 19180 19195 19196 19197 19208 19209	SAMPLES CLIFFORD A ETAL SAMPLES JOYCE A SAUNDERS GUY MICHAEL SIMMONS THOMAS EUGENE SMITH DAVID H ETUX SMITH TAMMY RENAE ETVIR STARCHER RONALD R ETAL SUMMERS-BAIR KATE D ETVIR SUMMERS-BAIR KATE D ETVIR TACKETT ANTHONY N ETUX TAYLOR DONALD W ETAL TAYLOR STEPHEN ETUX THOMPSON AMY TOWNSEND ROBERT E WALKER DUSTY DALE ETAL WARDEN CHARLES D JR WARDEN CHARLES D JR WARDEN CHARLES D JR WARDEN CHARLES D JR WEAVER CAROL ETAL WEST JOAN D ETAL WEST JOAN D ETAL WEST JOAN D ETAL WEST JOAN D ETAL WHITE CHARLES	SUR LOT N S ELK SUR 2.25 AC WTS PORTER LESS ROW SUR 49.5 AC SPRUCE FORK SUR 1.5 AC PORTER SUR LOT WTS PORTER (T) SUR 4.5 AC FALLING ROCK SUR (T) LOT 11 MCWAKI SUR 105 AC BIRCH RUN SUR 50 AC BIRCH RUN SUR 50 AC & ROW N S ELK SUR 1.75 AC WTS PORTER SUR 61 AC LITTLE SYCAMORE SUR 1/2 INT 65.3 AC FALLING ROCK SUR 1/2 INT 65.3 AC FALLING ROCK SUR 20.5 AC S ELK SUR 2.5 AC S S ELK SUR 2 AC S S ELK SUR 38 AC S S ELK SUR 38 AC S S ELK SUR 1 AC TWISTABOUT SUR 1 AC TWISTABOUT SUR 7 AC TWISTABOUT SUR 3.82 AC MOUTH BIG LAUREL	71.98 555.60 152.92 119.04 26.08 85.15 73.44 436.14 225.90 75.18 37.39 572.45 38.18 299.61 92.98 93.41 112.09 27.83 189.42 24.36 177.10 176.37 24.36 360.57 87.77
18713 18748 18818 18890 18917 18927 18962 18995 18996 19000 19013 19031 19045 19079 19159 19162 19177 19178 19179 19180 19190 19195 19196 19197 19208 19209 19225	SAMPLES CLIFFORD A ETAL SAMPLES JOYCE A SAUNDERS GUY MICHAEL SIMMONS THOMAS EUGENE SMITH DAVID H ETUX SMITH TAMMY RENAE ETVIR STARCHER RONALD R ETAL SUMMERS-BAIR KATE D ETVIR SUMMERS-BAIR KATE D ETVIR TACKETT ANTHONY N ETUX TAYLOR DONALD W ETAL TAYLOR DONALD W ETAL TAYLOR STEPHEN ETUX THOMPSON AMY TOWNSEND ROBERT E WALKER JUSTY DALE ETAL WALKER JEFFREY V WARDEN CHARLES D JR WARDEN CHARLES D JR WEAVER CAROL ETAL WEST JOAN D ETAL WEST JOAN D ETAL WEST JOAN D ETAL WHITE CHARLES WHITE CHARLES E ETUX WILLIAMS JEFFERY L ETAL	SUR LOT N S ELK SUR 2.25 AC WTS PORTER LESS ROW SUR 49.5 AC SPRUCE FORK SUR 1.5 AC PORTER SUR LOT WTS PORTER (T) SUR 4.5 AC FALLING ROCK SUR (T) LOT 11 MCWAKI SUR 105 AC BIRCH RUN SUR 50 AC BIRCH RUN SUR 50 AC BIRCH RUN SUR 50 AC & ROW N S ELK SUR 1.75 AC WTS PORTER SUR 61 AC LITTLE SYCAMORE SUR 1/2 INT 65.3 AC FALLING ROCK SUR 6.98 QUEEN SHOALS SUR 96 AC JACKS BEND SUR 2.5 AC S S ELK SUR 2 AC S S ELK SUR 38 AC S S ELK SUR 1 AC S S ELK SUR 1 AC S S ELK SUR 9 AC WTS BLUE CREEK (T) SUR 6 AC TWISTABOUT SUR 1 AC TWISTABOUT SUR 1 AC TWISTABOUT SUR 1 AC TWISTABOUT SUR 7 AC TWISTABOUT SUR 7 AC MOUTH BIG LAUREL SUR 23.15 AC N S ELK	71.98 555.60 152.92 119.04 26.08 85.15 73.44 436.14 225.90 75.18 37.39 572.45 38.18 299.61 92.98 93.41 112.09 27.83 189.42 24.36 177.10 76.37 43.66 57 87.77 203.74
18713 18748 18818 18890 18917 18927 18962 18995 18996 19000 19013 19031 19045 19079 19159 19162 19177 19178 19179 19180 19190 19195 19196 19197 19208 19209 19225	SAMPLES CLIFFORD A ETAL SAMPLES JOYCE A SAUNDERS GUY MICHAEL SIMMONS THOMAS EUGENE SMITH DAVID H ETUX SMITH TAMMY RENAE ETVIR STARCHER RONALD R ETAL SUMMERS-BAIR KATE D ETVIR SUMMERS-BAIR KATE D ETVIR TACKETT ANTHONY N ETUX TAYLOR DONALD W ETAL TAYLOR DONALD W ETAL TAYLOR STEPHEN ETUX THOMPSON AMY TOWNSEND ROBERT E WALKER DUSTY DALE ETAL WARDEN CHARLES D JR WARDEN CHARLES D JR WEAVER CAROL ETAL WEST JOAN D ETAL WEST JOAN D ETAL WEST JOAN D ETAL WHITE CHARLES WHITE CHARLES E ETUX	SUR LOT N S ELK SUR 2.25 AC WTS PORTER LESS ROW SUR 49.5 AC SPRUCE FORK SUR 1.5 AC PORTER SUR LOT WTS PORTER (T) SUR 4.5 AC FALLING ROCK SUR (T) LOT 11 MCWAKI SUR 105 AC BIRCH RUN SUR 50 AC BIRCH RUN SUR 50 AC BIRCH RUN SUR 50 AC & ROW N S ELK SUR 1.75 AC WTS PORTER SUR 61 AC LITTLE SYCAMORE SUR 1/5 INT 1.14 AC JACKS BEND LT 18 SUR 1/2 INT 65.3 AC FALLING ROCK SUR 6.98 QUEEN SHOALS SUR 96 AC JACKS BEND SUR 20.5 AC S S ELK SUR 2 AC S S ELK SUR 1 AC S S ELK SUR 1 AC S S ELK SUR 9 AC WTS BLUE CREEK (T) SUR 6 AC TWISTABOUT SUR 1 AC TWISTABOUT SUR 1 AC TWISTABOUT SUR 1 AC TWISTABOUT SUR 1 AC S AC MOUTH BIG LAUREL SUR 23.15 AC N S ELK O&G (SWARTZ) 87.85715% INT 101.15	$\begin{array}{c} 71.98\\ 555.60\\ 152.92\\ 119.04\\ 26.08\\ 85.15\\ 73.44\\ 436.14\\ 225.90\\ 75.18\\ 37.39\\ 572.45\\ 38.18\\ 299.61\\ 92.98\\ 93.41\\ 112.09\\ 27.83\\ 189.42\\ 24.36\\ 177.10\\ 176.37\\ 24.36\\ 360.57\\ 87.77\\ 203.74\\ 204.18\\ \end{array}$
18713 18748 18818 18890 18917 18927 18962 18995 18996 19000 19013 19045 19079 19159 19162 19177 19178 19179 19180 19190 19195 19196 19197 19208 19209 19225 19229	SAMPLES CLIFFORD A ETAL SAMPLES JOYCE A SAUNDERS GUY MICHAEL SIMMONS THOMAS EUGENE SMITH DAVID H ETUX SMITH TAMMY RENAE ETVIR STARCHER RONALD R ETAL SUMMERS-BAIR KATE D ETVIR SUMMERS-BAIR KATE D ETVIR TACKETT ANTHONY N ETUX TAYLOR DONALD W ETAL TAYLOR STEPHEN ETUX THOMPSON AMY TOWNSEND ROBERT E WALKER DUSTY DALE ETAL WALKER JEFFREY V WARDEN CHARLES D JR WARDEN CHARLES D JR WARDEN CHARLES D JR WARDEN CHARLES D JR WARDEN CHARLES D JR WEAVER CAROL ETAL WEST JOAN D ETAL WEST JOAN D ETAL WEST JOAN D ETAL WHITE CHARLES WHITE CHARLES E TUX WILLIAMS JEFFERY L ETAL WILLIAMS JEFFERY L ETAL WILMINK ROBERT J	SUR LOT N S ELK SUR 2.25 AC WTS PORTER LESS ROW SUR 49.5 AC SPRUCE FORK SUR 1.5 AC PORTER SUR LOT WTS PORTER (T) SUR 4.5 AC FALLING ROCK SUR (T) LOT 11 MCWAKI SUR 105 AC BIRCH RUN SUR 50 AC BIRCH RUN SUR 50 AC & ROW N S ELK SUR 1.75 AC WTS PORTER SUR 61 AC LITTLE SYCAMORE SUR 1/5 INT 1.14 AC JACKS BEND LT 18 SUR 1/5 INT 1.14 AC JACKS BEND LT 18 SUR 1/2 INT 65.3 AC FALLING ROCK SUR 6.98 QUEEN SHOALS SUR 20.5 AC S ELK SUR 2 AC S S ELK SUR 1 AC S S ELK SUR 2 AC S S ELK SUR 1 AC S S ELK SUR 9 AC WTS BLUE CREEK (T) SUR 6 AC TWISTABOUT SUR 1 AC TWISTABOUT SUR 7 AC TWISTABOUT SUR 23.15 AC N S ELK O&G (SWARTZ) 87.85715% INT 101.15 AC N S ELK	71.98 555.60 152.92 119.04 26.08 85.15 73.44 436.14 225.90 75.18 37.39 572.45 38.18 299.61 92.98 93.41 112.09 27.83 189.42 24.36 177.10 176.37 24.36 360.57 87.77 203.74 204.18 35.50
18713 18748 18818 18890 18917 18927 18962 18995 18996 19000 19013 19045 19079 19159 19162 19177 19178 19179 19180 19190 19190 19195 19196 19197 19208 19229 19230	SAMPLES CLIFFORD A ETAL SAMPLES JOYCE A SAUNDERS GUY MICHAEL SIMMONS THOMAS EUGENE SMITH DAVID H ETUX SMITH TAMMY RENAE ETVIR STARCHER RONALD R ETAL SUMMERS-BAIR KATE D ETVIR SUMMERS-BAIR KATE D ETVIR TACKETT ANTHONY N ETUX TAYLOR DONALD W ETAL TAYLOR STEPHEN ETUX THOMPSON AMY TOWNSEND ROBERT E WALKER DUSTY DALE ETAL WALKER JEFFREY V WARDEN CHARLES D JR WARDEN CHARLES D JR WARDEN CHARLES D JR WARDEN CHARLES D JR WARDEN CHARLES D JR WEAVER CAROL ETAL WEST JOAN D ETAL WEST JOAN D ETAL WEST JOAN D ETAL WHITE CHARLES WHITE CHARLES E ETUX WILLIAMS JEFFERY L ETAL WINTER JOHN	SUR LOT N S ELK SUR 2.25 AC WTS PORTER LESS ROW SUR 49.5 AC SPRUCE FORK SUR 1.5 AC PORTER SUR LOT WTS PORTER (T) SUR 4.5 AC FALLING ROCK SUR (T) LOT 11 MCWAKI SUR 105 AC BIRCH RUN SUR 50 AC BIRCH RUN SUR 50 AC & ROW N S ELK SUR 1.75 AC WTS PORTER SUR 61 AC LITTLE SYCAMORE SUR 1/5 INT 1.14 AC JACKS BEND LT 18 SUR 1/2 INT 65.3 AC FALLING ROCK SUR 6.98 QUEEN SHOALS SUR 96 AC JACKS BEND SUR 20.5 AC S ELK SUR 2 AC S S ELK SUR 1 AC S S ELK SUR 9 AC WTS BLUE CREEK (T) SUR 6 AC TWISTABOUT SUR 1 AC TWISTABOUT SUR 1 AC TWISTABOUT SUR 7 AC TWISTABOUT SUR 3.82 AC MOUTH BIG LAUREL SUR (T) 8.79 AC MOUTH BIG LAUREL SUR 23.15 AC N S ELK O&G (SWARTZ) 87.85715% INT 101.15 AC N S ELK MIN 1/5 OF 1/6 INT 50 AC CAMP	71.98 555.60 152.92 119.04 26.08 85.15 73.44 436.14 225.90 75.18 37.39 572.45 38.18 299.61 92.98 93.41 112.09 27.83 189.42 24.36 177.10 176.37 24.36 360.57 87.77 203.74 204.18 35.50 24.36
18713 18748 18818 18890 18917 18927 18962 18995 18996 19000 19013 19045 19079 19159 19162 19177 19178 19179 19180 19190 19190 19195 19196 19197 19208 19229 19230	SAMPLES CLIFFORD A ETAL SAMPLES JOYCE A SAUNDERS GUY MICHAEL SIMMONS THOMAS EUGENE SMITH DAVID H ETUX SMITH TAMMY RENAE ETVIR STARCHER RONALD R ETAL SUMMERS-BAIR KATE D ETVIR SUMMERS-BAIR KATE D ETVIR TACKETT ANTHONY N ETUX TAYLOR DONALD W ETAL TAYLOR STEPHEN ETUX THOMPSON AMY TOWNSEND ROBERT E WALKER DUSTY DALE ETAL WALKER JEFFREY V WARDEN CHARLES D JR WARDEN CHARLES D JR WARDEN CHARLES D JR WARDEN CHARLES D JR WARDEN CHARLES D JR WEAVER CAROL ETAL WEST JOAN D ETAL WEST JOAN D ETAL WEST JOAN D ETAL WHITE CHARLES WHITE CHARLES E TUX WILLIAMS JEFFERY L ETAL WILLIAMS JEFFERY L ETAL WILMINK ROBERT J	SUR LOT N S ELK SUR 2.25 AC WTS PORTER LESS ROW SUR 49.5 AC SPRUCE FORK SUR 1.5 AC PORTER SUR LOT WTS PORTER (T) SUR 4.5 AC FALLING ROCK SUR (T) LOT 11 MCWAKI SUR 105 AC BIRCH RUN SUR 50 AC BIRCH RUN SUR 50 AC & ROW N S ELK SUR 1.75 AC WTS PORTER SUR 61 AC LITTLE SYCAMORE SUR 1/5 INT 1.14 AC JACKS BEND LT 18 SUR 1/5 INT 1.14 AC JACKS BEND LT 18 SUR 1/2 INT 65.3 AC FALLING ROCK SUR 6.98 QUEEN SHOALS SUR 20.5 AC S ELK SUR 2 AC S S ELK SUR 1 AC S S ELK SUR 2 AC S S ELK SUR 1 AC S S ELK SUR 9 AC WTS BLUE CREEK (T) SUR 6 AC TWISTABOUT SUR 1 AC TWISTABOUT SUR 7 AC TWISTABOUT SUR 23.15 AC N S ELK O&G (SWARTZ) 87.85715% INT 101.15 AC N S ELK	71.98 555.60 152.92 119.04 26.08 85.15 73.44 436.14 225.90 75.18 37.39 572.45 38.18 299.61 92.98 93.41 112.09 27.83 189.42 24.36 177.10 176.37 24.36 360.57 87.77 203.74 204.18 35.50
18713 18748 18818 18890 18917 18927 18962 18995 18996 19000 19013 19045 19079 19159 19162 19177 19178 19179 19180 19195 19196 19197 19208 19209 19225 19229 19230 19231	SAMPLES CLIFFORD A ETAL SAMPLES JOYCE A SAUNDERS GUY MICHAEL SIMMONS THOMAS EUGENE SMITH DAVID H ETUX SMITH TAMMY RENAE ETVIR STARCHER RONALD R ETAL SUMMERS-BAIR KATE D ETVIR SUMMERS-BAIR KATE D ETVIR TACKETT ANTHONY N ETUX TAYLOR DONALD W ETAL TAYLOR STEPHEN ETUX THOMPSON AMY TOWNSEND ROBERT E WALKER DUSTY DALE ETAL WALKER JEFFREY V WARDEN CHARLES D JR WARDEN CHARLES D JR WARDEN CHARLES D JR WARDEN CHARLES D JR WEAVER CAROL ETAL WEST JOAN D ETAL WEST JOAN D ETAL WEST JOAN D ETAL WHITE CHARLES WHITE CHARLES WHITE CHARLES E TUX WINTER JOHN WINTER JOHN	SUR LOT N S ELK SUR 2.25 AC WTS PORTER LESS ROW SUR 49.5 AC SPRUCE FORK SUR 1.5 AC PORTER SUR LOT WTS PORTER (T) SUR 4.5 AC FALLING ROCK SUR (T) LOT 11 MCWAKI SUR 105 AC BIRCH RUN SUR 50 AC BIRCH RUN SUR 50 AC & ROW N S ELK SUR 1.75 AC WTS PORTER SUR 61 AC LITTLE SYCAMORE SUR 1.75 INT 1.14 AC JACKS BEND LT 18 SUR 1/2 INT 65.3 AC FALLING ROCK SUR 6.98 QUEEN SHOALS SUR 96 AC JACKS BEND SUR 20.5 AC S S ELK SUR 2 AC S S ELK SUR 1 AC S S ELK SUR 2 AC S S ELK SUR 9 AC WTS BLUE CREEK (T) SUR 6 AC TWISTABOUT SUR 1 AC TWISTABOUT SUR 7 AC TWISTABOUT SUR 1 AC TWISTABOUT	71.98 555.60 152.92 119.04 26.08 85.15 73.44 436.14 225.90 75.18 37.39 572.45 38.18 299.61 92.98 93.41 112.09 27.83 189.42 24.36 177.10 176.37 24.36 360.57 87.77 203.74 204.18 35.50 24.36
18713 18748 18818 18890 18917 18927 18962 18995 18996 19000 19013 19045 19079 19159 19162 19177 19178 19179 19180 19195 19196 19197 19208 19209 19225 19229 19230 19231	SAMPLES CLIFFORD A ETAL SAMPLES JOYCE A SAUNDERS GUY MICHAEL SIMMONS THOMAS EUGENE SMITH DAVID H ETUX SMITH TAMMY RENAE ETVIR STARCHER RONALD R ETAL SUMMERS-BAIR KATE D ETVIR SUMMERS-BAIR KATE D ETVIR TACKETT ANTHONY N ETUX TAYLOR DONALD W ETAL TAYLOR STEPHEN ETUX THOMPSON AMY TOWNSEND ROBERT E WALKER DUSTY DALE ETAL WALKER JEFFREY V WARDEN CHARLES D JR WARDEN CHARLES D JR WARDEN CHARLES D JR WARDEN CHARLES D JR WARDEN CHARLES D JR WEAVER CAROL ETAL WEST JOAN D ETAL WEST JOAN D ETAL WEST JOAN D ETAL WHITE CHARLES WHITE CHARLES E ETUX WILLIAMS JEFFERY L ETAL WINTER JOHN	SUR LOT N S ELK SUR 2.25 AC WTS PORTER LESS ROW SUR 49.5 AC SPRUCE FORK SUR 1.5 AC PORTER SUR LOT WTS PORTER (T) SUR 4.5 AC FALLING ROCK SUR (T) LOT 11 MCWAKI SUR 105 AC BIRCH RUN SUR 50 AC BIRCH RUN SUR 50 AC BIRCH RUN SUR 50 AC & ROW N S ELK SUR 1.75 AC WTS PORTER SUR 61 AC LITTLE SYCAMORE SUR 1.75 INT 1.14 AC JACKS BEND LT 18 SUR 1/2 INT 65.3 AC FALLING ROCK SUR 6.98 QUEEN SHOALS SUR 20.5 AC S S ELK SUR 2 AC S S ELK SUR 2 AC S S ELK SUR 38 AC S S ELK SUR 38 AC S S ELK SUR 9 AC WTS BLUE CREEK (T) SUR 6 AC TWISTABOUT SUR 7 AC TWISTABOUT SUR 10.5 9 AC MOUTH BIG LAUREL SUR (T) 8.79 AC MOUTH BIG LAUREL SUR (T) 8.79 AC MOUTH BIG LAUREL SUR (T) S FLK O&G (SWARTZ) 87.85715% INT 101.15 AC N S ELK MIN 1/5 OF 1/6 INT 50 AC CAMP MIN 1/5 OF 1/6 INT 25 AC CAMP O&G 1/5 OF 1/6 OF 1/12 INT 55 AC WTS	71.98 555.60 152.92 119.04 26.08 85.15 73.44 436.14 225.90 75.18 37.39 572.45 38.18 299.61 92.98 93.41 112.09 27.83 189.42 24.36 177.10 176.37 24.36 360.57 87.77 203.74 204.18 35.50 24.36 24.36
18713 18748 18818 18890 18917 18927 18962 18995 18996 19000 19013 19031 19045 19079 19159 19162 19177 19178 19179 19180 19195 19196 19197 19208 19209 19225 19229 19230	SAMPLES CLIFFORD A ETAL SAMPLES JOYCE A SAUNDERS GUY MICHAEL SIMMONS THOMAS EUGENE SMITH DAVID H ETUX SMITH TAMMY RENAE ETVIR STARCHER RONALD R ETAL SUMMERS-BAIR KATE D ETVIR SUMMERS-BAIR KATE D ETVIR TACKETT ANTHONY N ETUX TAYLOR DONALD W ETAL TAYLOR STEPHEN ETUX THOMPSON AMY TOWNSEND ROBERT E WALKER DUSTY DALE ETAL WARDEN CHARLES D JR WARDEN CHARLES D JR WARDEN CHARLES D JR WARDEN CHARLES D JR WARDEN CHARLES D JR WEAVER CAROL ETAL WEST JOAN D ETAL WEST JOAN D ETAL WEST JOAN D ETAL WHITE CHARLES WHITE CHARLES E ETUX WILLIAMS JEFFERY L ETAL WINTER JOHN WINTER JOHN WINTER JOHN	SUR LOT N S ELK SUR 2.25 AC WTS PORTER LESS ROW SUR 49.5 AC SPRUCE FORK SUR 1.5 AC PORTER SUR LOT WTS PORTER (T) SUR 4.5 AC FALLING ROCK SUR (T) LOT 11 MCWAKI SUR 105 AC BIRCH RUN SUR 50 AC BIRCH RUN SUR 50 AC & ROW N S ELK SUR 1.75 AC WTS PORTER SUR 61 AC LITTLE SYCAMORE SUR 1.75 INT 1.14 AC JACKS BEND LT 18 SUR 1/2 INT 65.3 AC FALLING ROCK SUR .98 QUEEN SHOALS SUR 96 AC JACKS BEND SUR 20.5 AC S S ELK SUR 1 AC S S ELK SUR 38 AC S S ELK SUR 1 AC S S ELK SUR 9 AC WTS BLUE CREEK (T) SUR 6 AC TWISTABOUT SUR 1 AC TWISTABOUT SUR 7 AC TWISTABOUT SUR 7 AC TWISTABOUT SUR 23.15 AC N S ELK O&G (SWARTZ) 87.85715% INT 101.15 AC N S ELK MIN 1/5 OF 1/6 INT 25 AC CAMP O&G 1/5 OF 1/6 OF 1/12 INT 55 AC WTS PORTER	71.98 555.60 152.92 119.04 26.08 85.15 73.44 436.14 225.90 75.18 37.39 572.45 38.18 299.61 92.98 93.41 112.09 27.83 189.42 24.36 177.10 176.37 24.36 360.57 87.77 203.74 204.18 35.50 24.36
18713 18748 18818 18890 18917 18927 18962 18995 18996 19000 19013 19031 19045 19079 19159 19162 19177 19178 19179 19180 19195 19196 19197 19208 19209 19225 19229 19230	SAMPLES CLIFFORD A ETAL SAMPLES JOYCE A SAUNDERS GUY MICHAEL SIMMONS THOMAS EUGENE SMITH DAVID H ETUX SMITH TAMMY RENAE ETVIR STARCHER RONALD R ETAL SUMMERS-BAIR KATE D ETVIR SUMMERS-BAIR KATE D ETVIR TACKETT ANTHONY N ETUX TAYLOR DONALD W ETAL TAYLOR STEPHEN ETUX THOMPSON AMY TOWNSEND ROBERT E WALKER DUSTY DALE ETAL WALKER JEFFREY V WARDEN CHARLES D JR WARDEN CHARLES D JR WARDEN CHARLES D JR WARDEN CHARLES D JR WEAVER CAROL ETAL WEST JOAN D ETAL WEST JOAN D ETAL WEST JOAN D ETAL WHITE CHARLES WHITE CHARLES WHITE CHARLES E TUX WINTER JOHN WINTER JOHN	SUR LOT N S ELK SUR 2.25 AC WTS PORTER LESS ROW SUR 49.5 AC SPRUCE FORK SUR 1.5 AC PORTER SUR LOT WTS PORTER (T) SUR 4.5 AC FALLING ROCK SUR (T) LOT 11 MCWAKI SUR 105 AC BIRCH RUN SUR 50 AC BIRCH RUN SUR 50 AC & ROW N S ELK SUR 1.75 AC WTS PORTER SUR 61 AC LITTLE SYCAMORE SUR 1.75 INT 1.14 AC JACKS BEND LT 18 SUR 1/2 INT 65.3 AC FALLING ROCK SUR 1/2 INT 65.3 AC FALLING ROCK SUR 2.5 AC S S ELK SUR 2.5 AC S S ELK SUR 2.5 AC S S ELK SUR 38 AC S S ELK SUR 1 AC S S ELK SUR 9 AC WTS BLUE CREEK (T) SUR 4 AC TWISTABOUT SUR 7 AC TWISTABOUT SUR 7 AC TWISTABOUT SUR 7 AC TWISTABOUT SUR 7 AC N S ELK O&G (SWARTZ) 87.85715% INT 101.15 AC N S ELK MIN 1/5 OF 1/6 INT 50 AC CAMP MIN 1/5 OF 1/6 INT 50 AC WTS PORTER O&G 1/5 OF 1/6 OF 1/12 INT 55 AC WTS PORTER	71.98 555.60 152.92 119.04 26.08 85.15 73.44 436.14 225.90 75.18 37.39 572.45 38.18 299.61 92.98 93.41 112.09 27.83 189.42 24.36 360.57 87.77 203.74 204.18 35.50 24.36 24.36 24.36
18713 18748 18818 18890 18917 18927 18962 18995 18996 19000 19013 19031 19045 19079 19159 19162 19177 19178 19179 19180 19195 19196 19197 19208 19209 19225 19229 19230	SAMPLES CLIFFORD A ETAL SAMPLES JOYCE A SAUNDERS GUY MICHAEL SIMMONS THOMAS EUGENE SMITH DAVID H ETUX SMITH TAMMY RENAE ETVIR STARCHER RONALD R ETAL SUMMERS-BAIR KATE D ETVIR SUMMERS-BAIR KATE D ETVIR TACKETT ANTHONY N ETUX TAYLOR DONALD W ETAL TAYLOR STEPHEN ETUX THOMPSON AMY TOWNSEND ROBERT E WALKER DUSTY DALE ETAL WARDEN CHARLES D JR WARDEN CHARLES D JR WARDEN CHARLES D JR WARDEN CHARLES D JR WARDEN CHARLES D JR WEAVER CAROL ETAL WEST JOAN D ETAL WEST JOAN D ETAL WEST JOAN D ETAL WHITE CHARLES WHITE CHARLES E ETUX WILLIAMS JEFFERY L ETAL WINTER JOHN WINTER JOHN WINTER JOHN	SUR LOT N S ELK SUR 2.25 AC WTS PORTER LESS ROW SUR 49.5 AC SPRUCE FORK SUR 1.5 AC PORTER SUR LOT WTS PORTER (T) SUR 4.5 AC FALLING ROCK SUR (T) LOT 11 MCWAKI SUR 105 AC BIRCH RUN SUR 50 AC BIRCH RUN SUR 50 AC & ROW N S ELK SUR 1.75 AC WTS PORTER SUR 61 AC LITTLE SYCAMORE SUR 1.75 INT 1.14 AC JACKS BEND LT 18 SUR 1/2 INT 65.3 AC FALLING ROCK SUR .98 QUEEN SHOALS SUR 96 AC JACKS BEND SUR 20.5 AC S S ELK SUR 1 AC S S ELK SUR 38 AC S S ELK SUR 1 AC S S ELK SUR 9 AC WTS BLUE CREEK (T) SUR 6 AC TWISTABOUT SUR 1 AC TWISTABOUT SUR 7 AC TWISTABOUT SUR 7 AC TWISTABOUT SUR 23.15 AC N S ELK O&G (SWARTZ) 87.85715% INT 101.15 AC N S ELK MIN 1/5 OF 1/6 INT 25 AC CAMP O&G 1/5 OF 1/6 OF 1/12 INT 55 AC WTS PORTER	71.98 555.60 152.92 119.04 26.08 85.15 73.44 436.14 225.90 75.18 37.39 572.45 38.18 299.61 92.98 93.41 112.09 27.83 189.42 24.36 177.10 176.37 24.36 360.57 87.77 203.74 204.18 35.50 24.36 24.36
18713 18748 18818 18890 18917 18927 18962 18995 18996 19000 19013 19031 19045 19079 19159 19162 19177 19178 19179 19180 19190 19195 19196 19197 19208 19209 19225 19229 19230 19231 19233	SAMPLES CLIFFORD A ETAL SAMPLES JOYCE A SAUNDERS GUY MICHAEL SIMMONS THOMAS EUGENE SMITH DAVID H ETUX SMITH TAMMY RENAE ETVIR STARCHER RONALD R ETAL SUMMERS-BAIR KATE D ETVIR SUMMERS-BAIR KATE D ETVIR TACKETT ANTHONY N ETUX TAYLOR DONALD W ETAL TAYLOR DONALD W ETAL TAYLOR STEPHEN ETUX THOMPSON AMY TOWNSEND ROBERT E WALKER JEFFREY V WARDEN CHARLES D JR WARDEN CHARLES D JR WARDEN CHARLES D JR WARDEN CHARLES D JR WEAVER CAROL ETAL WEST JOAN D ETAL WEST JOAN D ETAL WEST JOAN D ETAL WHITE CHARLES WHITE CHARLES WHITE CHARLES E ETUX WILLIAMS JEFFERY L ETAL WINTER JOHN WINTER JOHN	SUR LOT N S ELK SUR 2.25 AC WTS PORTER LESS ROW SUR 49.5 AC SPRUCE FORK SUR 1.5 AC PORTER SUR LOT WTS PORTER (T) SUR 4.5 AC FALLING ROCK SUR (T) LOT 11 MCWAKI SUR 105 AC BIRCH RUN SUR 50 AC BIRCH RUN SUR 50 AC & ROW N S ELK SUR 1.75 AC WTS PORTER SUR 61 AC LITTLE SYCAMORE SUR 1/5 INT 1.14 AC JACKS BEND LT 18 SUR 1/2 INT 65.3 AC FALLING ROCK SUR 0.98 QUEEN SHOALS SUR 96 AC JACKS BEND SUR 2.05 AC S S ELK SUR 2 AC S S ELK SUR 38 AC S S ELK SUR 9 AC WTS BLUE CREEK (T) SUR 6 AC TWISTABOUT SUR 1 AC S S ELK SUR 1 AC TWISTABOUT SUR 1 AC TWISTABOUT SUR 1 AC TWISTABOUT SUR 7 AC TWISTABOUT SUR 7 AC TWISTABOUT SUR 7 AC TWISTABOUT SUR 7 AC TWISTABOUT SUR 1.82 AC MOUTH BIG LAUREL SUR (T) 8.79 AC MOUTH BIG LAUREL SUR (T) 8.79 AC MOUTH BIG LAUREL SUR 2.15 AC N S ELK O&G (SWARTZ) 87.85715% INT 101.15 AC N S ELK MIN 1/5 OF 1/6 INT 50 AC CAMP MIN 1/5 OF 1/6 INT 25 AC CAMP O&G 1/5 OF 1/6 OF 1/12 INT 55 AC WTS PORTER O&G 1/5 OF 1/6 OF 1/12 INT 50 AC WTS PORTER	71.98 555.60 152.92 119.04 26.08 85.15 73.44 436.14 225.90 75.18 37.39 572.45 38.18 299.61 92.98 93.41 112.09 27.83 189.42 24.36 360.57 87.77 203.74 204.18 35.50 24.36 24.36 24.36
18713 18748 18818 18890 18917 18927 18962 18995 18996 19000 19013 19031 19045 19079 19159 19162 19177 19178 19179 19180 19190 19195 19196 19197 19208 19209 19225 19229 19230 19231 19233	SAMPLES CLIFFORD A ETAL SAMPLES JOYCE A SAUNDERS GUY MICHAEL SIMMONS THOMAS EUGENE SMITH DAVID H ETUX SMITH TAMMY RENAE ETVIR STARCHER RONALD R ETAL SUMMERS-BAIR KATE D ETVIR SUMMERS-BAIR KATE D ETVIR TACKETT ANTHONY N ETUX TAYLOR DONALD W ETAL TAYLOR STEPHEN ETUX THOMPSON AMY TOWNSEND ROBERT E WALKER DUSTY DALE ETAL WARDEN CHARLES D JR WARDEN CHARLES D JR WARDEN CHARLES D JR WARDEN CHARLES D JR WARDEN CHARLES D JR WEAVER CAROL ETAL WEST JOAN D ETAL WEST JOAN D ETAL WEST JOAN D ETAL WHITE CHARLES WHITE CHARLES E ETUX WILLIAMS JEFFERY L ETAL WINTER JOHN WINTER JOHN WINTER JOHN	SUR LOT N S ELK SUR 2.25 AC WTS PORTER LESS ROW SUR 49.5 AC SPRUCE FORK SUR 1.5 AC PORTER SUR LOT WTS PORTER (T) SUR 4.5 AC FALLING ROCK SUR (T) LOT 11 MCWAKI SUR 105 AC BIRCH RUN SUR 50 AC BIRCH RUN SUR 50 AC & ROW N S ELK SUR 1.75 AC WTS PORTER SUR 61 AC LITTLE SYCAMORE SUR 1/5 INT 1.14 AC JACKS BEND LT 18 SUR 1/2 INT 65.3 AC FALLING ROCK SUR 6.98 QUEEN SHOALS SUR 2.6 AC JACKS BEND SUR 2.6 AC S S ELK SUR 2 AC S S ELK SUR 2 AC S S ELK SUR 38 AC S S ELK SUR 38 AC S S ELK SUR 9 AC WTS BLUE CREEK (T) SUR 6 AC TWISTABOUT SUR 1 AC TWISTABOUT SUR 7 AC TWISTABOUT SUR 7 AC TWISTABOUT SUR 7 AC TWISTABOUT SUR 2.15 AC N S ELK O&G (SWARTZ) 87.85715% INT 101.15 AC N S ELK MIN 1/5 OF 1/6 INT 50 AC CAMP MIN 1/5 OF 1/6 INT 50 AC CAMP MIN 1/5 OF 1/6 OF 1/12 INT 50 AC WTS PORTER O&G 1/5 OF 1/6 OF 1/12 INT 50 AC WTS PORTER	71.98 555.60 152.92 119.04 26.08 85.15 73.44 436.14 225.90 75.18 37.39 572.45 38.18 299.61 92.98 93.41 112.09 27.83 189.42 24.36 360.57 87.77 203.74 24.36 360.57 87.77 203.74 204.18 35.50 24.36 24.36 24.36
18713 18748 18818 18890 18917 18927 18962 18995 18996 19000 19013 19045 19079 19159 19162 19177 19178 19179 19180 19190 19195 19196 19197 19208 19209 19225 19229 19230 19233 19234	SAMPLES CLIFFORD A ETAL SAMPLES JOYCE A SAUNDERS GUY MICHAEL SIMMONS THOMAS EUGENE SMITH DAVID H ETUX SMITH TAMMY RENAE ETVIR STARCHER RONALD R ETAL SUMMERS-BAIR KATE D ETVIR SUMMERS-BAIR KATE D ETVIR TACKETT ANTHONY N ETUX TAYLOR DONALD W ETAL TAYLOR STEPHEN ETUX THOMPSON AMY TOWNSEND ROBERT E WALKER DUSTY DALE ETAL WALKER JEFFREY V WARDEN CHARLES D JR WARDEN CHARLES D JR WARDEN CHARLES D JR WARDEN CHARLES D JR WEAVER CAROL ETAL WEST JOAN D ETAL WEST JOAN D ETAL WEST JOAN D ETAL WHITE CHARLES WHITE CHARLES WHITE CHARLES E ETUX WILLIAMS JEFFERY L ETAL WINTER JOHN WINTER JOHN WINTER JOHN	SUR LOT N S ELK SUR 2.25 AC WTS PORTER LESS ROW SUR 49.5 AC SPRUCE FORK SUR 1.5 AC PORTER SUR LOT WTS PORTER (T) SUR 4.5 AC FALLING ROCK SUR (T) LOT 11 MCWAKI SUR 105 AC BIRCH RUN SUR 50 AC BIRCH RUN SUR 50 AC & ROW N S ELK SUR 1.75 AC WTS PORTER SUR 61 AC LITTLE SYCAMORE SUR 1/5 INT 1.14 AC JACKS BEND LT 18 SUR 1/2 INT 65.3 AC FALLING ROCK SUR 6.98 QUEEN SHOALS SUR 96 AC JACKS BEND SUR 20.5 AC S ELK SUR 2 AC S S ELK SUR 1 AC S S ELK SUR 1 AC S S ELK SUR 9 AC WTS BLUE CREEK (T) SUR 6 AC TWISTABOUT SUR 1 AC TWISTABOUT SUR 7 AC TWISTABOUT SUR 1 AC S ELK O&G (SWARTZ) 87.85715% INT 101.15 AC N S ELK MIN 1/5 OF 1/6 INT 25 AC CAMP MIN 1/5 OF 1/6 OF 1/12 INT 50 AC WTS PORTER O&G 1/5 OF 1/6 OF 1/12 INT 50 AC WTS PORTER	71.98 555.60 152.92 119.04 26.08 85.15 73.44 436.14 225.90 75.18 37.39 572.45 38.18 299.61 92.98 93.41 112.09 27.83 189.42 24.36 360.57 87.77 203.74 24.36 24.36 24.36 24.36
18713 18748 18818 18890 18917 18927 18962 18995 18996 19000 19013 19045 19079 19159 19162 19177 19178 19179 19180 19195 19195 19195 19195 19195 19195 19195 19195 19195 19195 19195 19208 19209 19225 19223 19233 19234 19235	SAMPLES CLIFFORD A ETAL SAMPLES JOYCE A SAUNDERS GUY MICHAEL SIMMONS THOMAS EUGENE SMITH DAVID H ETUX SMITH TAMMY RENAE ETVIR STARCHER RONALD R ETAL SUMMERS-BAIR KATE D ETVIR SUMMERS-BAIR KATE D ETVIR TACKETT ANTHONY N ETUX TAYLOR DONALD W ETAL TAYLOR STEPHEN ETUX THOMPSON AMY TOWNSEND ROBERT E WALKER DUSTY DALE ETAL WALKER JEFFREY V WARDEN CHARLES D JR WARDEN CHARLES D JR WARDEN CHARLES D JR WARDEN CHARLES D JR WEAVER CAROL ETAL WEST JOAN D ETAL WEST JOAN D ETAL WEST JOAN D ETAL WHITE CHARLES WHITE CHARLES WHITE CHARLES E TUX WILLIAMS JEFFERY L ETAL WINTER JOHN WINTER JOHN WINTER JOHN	SUR LOT N S ELK SUR 2.25 AC WTS PORTER LESS ROW SUR 49.5 AC SPRUCE FORK SUR 1.5 AC PORTER SUR LOT WTS PORTER (T) SUR 4.5 AC FALLING ROCK SUR (T) LOT 11 MCWAKI SUR 105 AC BIRCH RUN SUR 05 AC BIRCH RUN SUR 50 AC & ROW N S ELK SUR 1.75 AC WTS PORTER SUR 61 AC LITTLE SYCAMORE SUR 1/5 INT 1.14 AC JACKS BEND LT 18 SUR 1/2 INT 65.3 AC FALLING ROCK SUR 6.98 QUEEN SHOALS SUR 20.5 AC S ELK SUR 20.5 AC S S ELK SUR 2 AC S S ELK SUR 2 AC S S ELK SUR 1 AC S S ELK SUR 2 AC WTS BLUE CREEK (T) SUR 6 AC TWISTABOUT SUR 1 AC TWISTABOUT SUR 1 AC TWISTABOUT SUR 1 AC TWISTABOUT SUR 3.82 AC MOUTH BIG LAUREL SUR (T) 8.79 AC MOUTH BIG LAUREL SUR 23.15 AC N S ELK O&G (SWARTZ) 87.85715% INT 101.15 AC N S ELK MIN 1/5 OF 1/6 INT 50 AC CAMP MIN 1/5 OF 1/6 INT 50 AC CAMP MIN 1/5 OF 1/6 OF 1/12 INT 55 AC WTS PORTER O&G 1/5 OF 1/6 OF 1/12 INT 51 AC WTS PORTER MIN 1/5 OF 1/6 INT 94 AC CAMP	71.98 555.60 152.92 119.04 26.08 85.15 73.44 436.14 225.90 75.18 37.39 572.45 38.18 299.61 92.98 93.41 112.09 27.83 189.42 24.36 177.10 176.37 24.36 360.57 87.77 203.74 204.18 35.50 24.36 24.36 24.36 24.36
18713 18748 18818 18890 18917 18927 18962 18995 18996 19000 19013 19045 19079 19159 19162 19177 19178 19179 19180 19195 19195 19195 19195 19195 19195 19195 19195 19195 19195 19195 19208 19209 19225 19223 19233 19234 19235	SAMPLES CLIFFORD A ETAL SAMPLES JOYCE A SAUNDERS GUY MICHAEL SIMMONS THOMAS EUGENE SMITH DAVID H ETUX SMITH TAMMY RENAE ETVIR STARCHER RONALD R ETAL SUMMERS-BAIR KATE D ETVIR SUMMERS-BAIR KATE D ETVIR TACKETT ANTHONY N ETUX TAYLOR DONALD W ETAL TAYLOR STEPHEN ETUX THOMPSON AMY TOWNSEND ROBERT E WALKER DUSTY DALE ETAL WALKER JEFFREY V WARDEN CHARLES D JR WARDEN CHARLES D JR WARDEN CHARLES D JR WARDEN CHARLES D JR WEAVER CAROL ETAL WEST JOAN D ETAL WEST JOAN D ETAL WEST JOAN D ETAL WHITE CHARLES WHITE CHARLES WHITE CHARLES E ETUX WILLIAMS JEFFERY L ETAL WINTER JOHN WINTER JOHN WINTER JOHN	SUR LOT N S ELK SUR 2.25 AC WTS PORTER LESS ROW SUR 49.5 AC SPRUCE FORK SUR 1.5 AC PORTER SUR LOT WTS PORTER (T) SUR 4.5 AC FALLING ROCK SUR (T) LOT 11 MCWAKI SUR 105 AC BIRCH RUN SUR 50 AC BIRCH RUN SUR 50 AC & ROW N S ELK SUR 1.75 AC WTS PORTER SUR 61 AC LITTLE SYCAMORE SUR 1/5 INT 1.14 AC JACKS BEND LT 18 SUR 1/2 INT 65.3 AC FALLING ROCK SUR 6.98 QUEEN SHOALS SUR 96 AC JACKS BEND SUR 20.5 AC S ELK SUR 2 AC S S ELK SUR 1 AC S S ELK SUR 1 AC S S ELK SUR 9 AC WTS BLUE CREEK (T) SUR 6 AC TWISTABOUT SUR 1 AC TWISTABOUT SUR 7 AC TWISTABOUT SUR 1 AC S ELK O&G (SWARTZ) 87.85715% INT 101.15 AC N S ELK MIN 1/5 OF 1/6 INT 25 AC CAMP MIN 1/5 OF 1/6 OF 1/12 INT 50 AC WTS PORTER O&G 1/5 OF 1/6 OF 1/12 INT 50 AC WTS PORTER	71.98 555.60 152.92 119.04 26.08 85.15 73.44 436.14 225.90 75.18 37.39 572.45 38.18 299.61 92.98 93.41 112.09 27.83 189.42 24.36 360.57 87.77 203.74 24.36 24.36 24.36 24.36
18713 18748 18818 18890 18917 18927 18962 18995 18996 19000 19013 19031 19045 19079 19159 19162 19177 19178 19179 19180 19195 19196 19197 19208 19209 19225 19229 19230 19231 19234 19234	SAMPLES CLIFFORD A ETAL SAMPLES JOYCE A SAUNDERS GUY MICHAEL SIMMONS THOMAS EUGENE SMITH DAVID H ETUX SMITH TAMMY RENAE ETVIR STARCHER RONALD R ETAL SUMMERS-BAIR KATE D ETVIR SUMMERS-BAIR KATE D ETVIR TACKETT ANTHONY N ETUX TAYLOR DONALD W ETAL TAYLOR STEPHEN ETUX THOMPSON AMY TOWNSEND ROBERT E WALKER DUSTY DALE ETAL WARDEN CHARLES D JR WARDEN CHARLES D JR WARDEN CHARLES D JR WARDEN CHARLES D JR WEAVER CAROL ETAL WEST JOAN D ETAL WEST JOAN D ETAL WEST JOAN D ETAL WHITE CHARLES WHITE CHARLES E ETUX WILLIAMS JEFFERY L ETAL WINTER JOHN WINTER JOHN WINTER JOHN WINTER JOHN WINTER JOHN WINTER JOHN	SUR LOT N S ELK SUR 2.25 AC WTS PORTER LESS ROW SUR 49.5 AC SPRUCE FORK SUR 1.5 AC PORTER SUR LOT WTS PORTER (T) SUR 4.5 AC FALLING ROCK SUR (T) LOT 11 MCWAKI SUR 105 AC BIRCH RUN SUR 05 AC BIRCH RUN SUR 50 AC & ROW N S ELK SUR 1.75 AC WTS PORTER SUR 61 AC LITTLE SYCAMORE SUR 1/5 INT 1.14 AC JACKS BEND LT 18 SUR 1/2 INT 65.3 AC FALLING ROCK SUR 6.98 QUEEN SHOALS SUR 20.5 AC S ELK SUR 20.5 AC S S ELK SUR 2 AC S S ELK SUR 2 AC S S ELK SUR 1 AC S S ELK SUR 2 AC WTS BLUE CREEK (T) SUR 6 AC TWISTABOUT SUR 1 AC TWISTABOUT SUR 1 AC TWISTABOUT SUR 1 AC TWISTABOUT SUR 3.82 AC MOUTH BIG LAUREL SUR (T) 8.79 AC MOUTH BIG LAUREL SUR 23.15 AC N S ELK O&G (SWARTZ) 87.85715% INT 101.15 AC N S ELK MIN 1/5 OF 1/6 INT 50 AC CAMP MIN 1/5 OF 1/6 INT 50 AC CAMP MIN 1/5 OF 1/6 OF 1/12 INT 55 AC WTS PORTER O&G 1/5 OF 1/6 OF 1/12 INT 51 AC WTS PORTER MIN 1/5 OF 1/6 INT 94 AC CAMP	$\begin{array}{c} 71.98\\ 555.60\\ 152.92\\ 119.04\\ 26.08\\ 85.15\\ 73.44\\ 436.14\\ 225.90\\ 75.18\\ 37.39\\ 572.45\\ 38.18\\ 299.61\\ 92.98\\ 93.41\\ 112.09\\ 27.83\\ 189.42\\ 24.36\\ 177.10\\ 176.37\\ 24.36\\ 360.57\\ 87.77\\ 203.74\\ 204.18\\ 35.50\\ 24.36\\ 24$

*** Any person holding a West Virginia business registration certificate under the authority of article twelve, chapter eleven of this code who dies not pay all delinquent personal property taxes shall have his or her license to do business in this state suspended until the delinquency is cured. 11A-2-11

I, Allen King, sheriff (or deputy sheriff or collector) of the County of Clay, do swear that the foregoing list is, to the best of my knowledge and belief, complete and accurate, and that I have received none of th taxes listed therein. May 1, 2024

(9)

LEGAL Notice is hereby given that the following described tracts or lots of land in the County of CLAY have been certified by the Auditor of the State of West Virginia to G. Russell Rollyson, Jr., Deputy Commissioner of Delinquent and Nonentered Lands of said County, for sale at public auction. The lands will be offered for sale by the undersigned Deputy Commissioner at public auction in the Clay County Courthouse beginning at 000 AUC and 100 AUC

9:00 AM in the morning, on the 29th day of May, 2024. Each tract or lot as described below, will be sold to the highest bidder. The payment for any tract or lot purchased at a sale shall be made by check or money order payable to the sheriff of the county and delivered before the close of business on the day of the sale. If any of said tracts or lots remain unsold after the auction, they will be subject to sale by the Deputy Commissioner without additional advertising or public auction. The deputy commissioner sale may include tracts or lots remaining unsold from a previous auction not required by law to be readvertised and described for this subsequent auction of those same tracts and lots. All sales are subject to the approval of the Auditor of the State of West Virginia.

CERT	YEAR	pproval of the Auditor of the State of West	ligilia.		
NO.		NAME 1	NAME 2	DESCRIPTION	DISTRICT
082310	2020	BRIGHT LANDS LLC		5 AC FRAMES RUN COAL 1/3 INT	BUFFALO
082311	2020	MAGOUN BESSIE MAE		PT LOT VILLA NOVA 1/6 INT FEE	BUFFALO
082312	2020	MAGOUN BESSIE MAE		19 AC S S ELK 1/6 INTEREST COAL	BUFFALO
082312	2020	VAUGHAN IRMA JEAN GOAD		PT LOT VILLA NOVA 1/6 INT FEE	BUFFALO
082313	2020				
082314	2020	VAUGHAN IRMA JEAN GOAD WILLIS PAGE	BIRD ANNA JEAN (2021)	19 AC S S ELK 1/6 INT COAL 4 AC DILLE RUN MIN COAL OUT	BUFFALO BUFFALO
082313	2020		DIRDAININAJEAIN(2021)		
		GEARY DOLLIE EST		PT LOT LOCUST STREET SUR 1/3 INT	CLAY CORP
082317	2020	BRIGHT LANDS LLC		50 AC RUSH FORK MIN 1/9 INT	HENRY
082318	2020	BRIGHT MOUNTAIN ESTATES LLC		37 AC ELK & BUFFALO COAL	HENRY
082319	2020	BRIGHT MOUNTAIN ESTATES LLC		72 AC GRANNIES CREEK COAL	HENRY
082320	2020	BRIGHT MOUNTAIN ESTATES LLC		105 AC WTS TWO RUN COAL	HENRY
082321	2020	GEIGER THOMAS SR		.12 AC WTS LAUREL SUR	HENRY
082322	2020	STAPLES ROBERT W ETAL REVOCABLE TRUST		41 AC N S ELK MIN 1/3 OF 1/8 INTEREST	HENRY
082323	2020	BRIGHT LANDS LLC		43 AC NS ELK COAL 1/18 INT	OTTER
082324	2020	BRIGHT LANDS LLC		10 AC WTS WEST FORK COAL	OTTER
082325	2020	BRIGHT LANDS LLC		66 AC WTS STINSON COAL	OTTER
082326	2020	BRIGHT MOUNTAIN ESTATES LLC		160 AC WTS O'BRION COAL	OTTER
082327	2020	BRUNER LAND COMPANY INC		.5 AC WTS OTTER & BARBER SUR	OTTER
082328	2020	HAMRICK MICHELLE (2020)	DAWSON, KAREN ARELENE MOORE (2021)	20 AC WTS ELK MIN COAL OUT 1/5 OF 1/3 OF 1/16 OF 2/9 INT	OTTER
082329	2020	HAMRICK MICHELLE (2020)	DAWSON, KAREN ARELENE MOORE (2021)	76 AC N S ELK MIN 1/5 OF 1/3 OF 1/16 OF 2/9 INT	OTTER
082330	2020	HAMRICK MICHELLE (2020)	DAWSON, KAREN ARELENE MOORE (2021)	71.25 AC TWISTING CHUTE O&G 1/5 OF 1/3 OF 1/16 OF 2/9 INT	OTTER
082331	2020	HAMRICK MICHELLE	DAWSON, KAREN ARELENE MOORE (2021)	77.32 AC WTS O'BRION MIN 1/2 COAL OUT 1/5 OF 1/3 OF 1/16 INT	OTTER
082332	2020	HAMRICK MICHELLE (2020)	DAWSON, KAREN ARELENE MOORE (2021)	32.5 AC CROOKED RUN MIN 1/5 OF 1/3 OF 2/7 OF 1/2 INT	OTTER
082333	2020	HAMRICK MICHELLE (2020)	DAWSON, KAREN ARELENE MOORE (2021)	41 AC BUTLER FORK COAL 1/5 OF 1/3 OF 1/16 INT	OTTER
082334	2020	LORI JANET MARLENE (2020)	DAWSON, KAREN ARELENE MOORE (2021)	66.5 AC OTTER MIN COAL OUT 1/2 OF 1/3 OF 1/2INT	OTTER
082335	2020	LORI JANET MARLENE	,	99.5 AC OTTER MIN COAL OUT 1/2 OF 1/3 OF 1/2 INT	OTTER
082336	2020	MOORE MISTY (2020)	DAWSON, KAREN ARELENE MOORE (2021)	133.5 AC LOG SHOALS MIN COAL OUT 1/5 OF 1/3 OF 1/16 INT	OTTER
082337	2020	MOORE MISTY (2020)	DAWSON, KAREN ARELENE MOORE (2021)	137 AC WTS OTTER MIN COAL OUT 1/5 OF 1/3 OF 1/15 OF 1/11 INT	OTTER
082338	2020	MOORE MISTY (2020)	DAWSON, KAREN ARELENE MOORE (2021)	20 AC WTS ELK MIN COAL OUT 1/5 OF 1/3 OF 1/16 OF 2/9 INT	OTTER
082339	2020	MOORE MISTY (2020)	DAWSON, KAREN ARELENE MOORE (2021)	76 AC N S ELK MIN 1/5 OF 1/3 OF 1/16 OF 2/9 INT	OTTER
082340	2020	MOORE MISTY (2020)	DAWSON, KAREN ARELENE MOORE (2021)	71.25 AC TWISTING CHUTE O&G 1/5 OF 1/3 OF 1/16 OF 2/9 INT	OTTER
082341	2020	MOORE MISTY (2020)	DAWSON, KAREN ARELENE MOORE (2021)	77.32 AC WTS O`BRION MIN 1/2 COAL OUT 1/5 OF 1/3 OF 1/16 INT	OTTER
082342	2020	MOORE MISTY (2020)	DAWSON, KAREN ARELENE MOORE (2021)	32.5 AC CROOKED RUN MIN 1/5 OF 1/3 OF 2/7 OF 1/2 INT	OTTER
082343	2020	MOORE MISTY (2020)	DAWSON, KAREN ARELENE MOORE (2021)	41 AC BUTLER FORK COAL 1/5 OF 1/3 OF 1/16 INT	OTTER
082344	2020	SAMPLES WARREN N ETAL		24.6 AC WTS OTTER MIN (O&G OUT)	OTTER
082345	2020	SAMPLES WARREN N SR		12 AC GOULD MIN 1/2 INT	OTTER
082346	2020	SAMPLES WARREN N SR ETAL		100 AC WTS STINSON MIN 1/8 INT (O&G OUT)	OTTER
082347	2020	SAMPLES WARREN N SR ETAL		84.5 AC N S ELK MIN 1/6 INT (LESS O&G)	OTTER
082348	2020	STRADER MANDY (2020)	DAWSON, KAREN ARELENE MOORE (2021)	133.5 AC LOG SHOALS MIN COAL OUT 1/5 OF 1/3 OF 1/16 INT	OTTER
082349	2020	STRADER MANDY	DAWSON, KAREN ARELENE MOORE (2021)	137 AC WTS OTTER MIN COAL OUT 1/5 OF 1/3 OF 1/15 OF 1/11 INT	OTTER
082350	2020	STRADER MANDY (2020)	DAWSON, KAREN ARELENE MOORE (2021)	20 AC WTS ELK MIN COAL OUT 1/5 OF 1/3 OF 1/16 OF 2/9 INT	OTTER
082351	2020	STRADER MANDY (2020)	DAWSON, KAREN ARELENE MOORE (2021)	71.25 AC TWISTING CHUTE O&G 1/5 OF 1/3 OF 1/16 OF 2/9 INT	OTTER
082352	2020	STRADER MANDY (2020)	DAWSON, KAREN ARELENE MOORE (2021)	77.32 AC WTS O'BRION MIN 1/2 COAL OUT 1/5 OF 1/3 OF 1/16 INT	OTTER
082353	2020	STRADER MANDY (2020)	DAWSON, KAREN ARELENE MOORE (2021)	32.5 AC CROOKED RUN MIN 1/5 OF 1/3 OF 2/7 OF 1/2 INT	OTTER
082354	2020	STRADER MANDY (2020)	DAWSON, KAREN ARELENE MOORE (2021)	41 AC BUTLER FORK COAL 1/5 OF 1/3 OF 1/16 INT	OTTER
082355	2020	TANNER NOLAN	(2021)	18.124 AC WEST FORK MIN 1/32 INT	OTTER
082356	2020	HILL MELISSA		1 AC WTS BIG SYC SUR 1/5 INT	PLEASANT
082357	2020	HILL MELISSA		LOT WTS SYCAMORE FEE 1/5 INT	PLEASANT
082358	2020	MCCLASKEY T L ETAL (2020)	EASY STREET (2021)	8 AC WTS SYC SUR 1/3 OF 1/16 INT	PLEASANT
082359	2020	BRIGHT LANDS LLC		6 ACS N S ELK MIN 1/13 INT (LESS 3/4 O&G)	UNION
082360	2020	DUNN S JILL ZEGEER		81 AC QUEEN SHOALS COAL 1/3 OF 3/16 INT (PIERSON)	UNION
082361	2020	MICHAU MARGARET W		81 AC QUEEN SHOALS COAL 1/3 OF 3/16 INT (PIERSON)	UNION
082362	2020	SMYTH MARK A ETUX		LOT PORTER FEE	UNION

Any of the aforesaid tracts or lots may be redeemed by any person entitled to pay the taxes thereon at any time prior to the sale by payment to the Deputy Commissioner of the total amount of taxes, interest, and charges thereon up to the date of redemption. Lands listed above as escheated or waste and unappropriated lands may not be redeemed. Given under my hands this 5th day of April 2024.

G. Russel Koujor I

G. Russell Rollyson, Jr. Deputy Commissioner of Delinquent and Nonentered lands of Clay County

		ALLOT OF THE REPUBLIC	
	Clay County, WV	Primary Election	May 14, 2024
	INSTRUCTIONS TO VOTER To vote you must darken the oval ()	ANNE THE AD	THINKAL STREAM
	completely next to the candidate or issue	FOR STATE SENATOR 8TH SENATORIAL DISTRICT	
L	of your choice.	(Vote for ONE)	NONPARTISAN BALLOT OF ELECTION OF MAGISTRATE - DIVISION 1
10.12	No TIONA RE-	C GLENN D. JEFFRIES Red House Putnam Co.	(Vote For ONE)
	FOR PRESIDENT	FOR MEMBER OF HOUSE OF DELEGATES 52ND DELEGATE DISTRICT	Clay Clay Co.
	(Vote for ONE)	(Vote for ONE)	ANDY BRAGG Proclous Clay Co.
	O DONALD J. TRUMP Paim Beach, FL	O JUSTIN H. BORDAS Granisville Calhoun Co.	RYAN THOMAS
	 NIKKI R. HALEY Kiewah Island. SC 	- LAURA MCGINNIS	
	O DAVID STUCKENBERG	Nebo Clay Co. ROGER HANSHAW Windsk Clay Co. Co.	0
	O RYAN L BINKLEY Dallas, TX	the second s	Write-In, If Any
	C RACHEL HANNA MOHAWK SWIFT	Unintrigorngers	NONPARTISAN BALLOT OF ELECTION OF MAGISTRATE - DIVISION 2
-	FOR U.S. SENATOR	NONPARTISAN BALLOT OF ELECTION OF JUSTICE OF THE SUPREME COURT OF	MAGISTRATE - DIVISION 2 (Vole For ONE)
	(Vole for ONE)	APPEALS OF WEST VIRGINIA - DIVISION 1	- JEFF DAVIS
	O BRYAN BIRD	(Vote For ONE) HALEY BUNN	O NICOLE SUMMERS
-	Beckley Raleich Co.	Charleston Kanawha Co.	Clay Co.
-	Loet River Harry Co	0	BRANDY STUBER WOOD
	ZANE LAWHORN		WESLEY ARMES
-	Princeton Mercer Co.	WINH MANY	O WESLET ARMES Lizempres Clay Co.
-	Martinsburg Berkeley Co.	NONPARTISAN BALLOT OF ELECTION OF JUSTICE OF THE SUPREME COURT OF. APPEALS OF WEST VIRGINIA - DIVISION 2 (Vola For ONE)	
-	Lewisburg Greinbrier Co.	Well For ONE	0
	mwood Berkeley Co.	CHARLES S TRUMP IV Frikeley Springs Morgan Co.	Write-In, II Any
	FOR U.S. HOUSE OF REPRESENTATIVES 1ST CONGRESSIONAL DISTRICT	7	COUNTY-TICKE
	(Vote for ONE)	0	FOR COUNTY COMMISSIONER
	CAROL MILLER Huntington Cabell Co.	Willowin, II Any	(Vote for ONE) Not more than one resident of any
1	O DERRICK EVANS Prichard Wavne Co	NONPARTISAN BALLOT OF ELECTION OF JUDGE OF THE INTERMEDIATE COURT OF APPEALS - DIVISION 1	Magisterial District may be elected
l	TATE TO TE	COURT OF APPEALS - DIVISION 1 (Vole For ONE)	O DUANE LEGG District C
	FOR GOVERNOR	S. RYAN WHITE C lesion Kanawha Co.	FOR COUNTY CLERK UNEXPIRED TERM (Vote for ONE)
	(Vote for ONE)	O ELGINE-HECETA MCARDLE Wheeling Ohio Co.	NO CANDIDATE(S) FILED
	O CHRIS MILLER Huntington Cabell Co.	O MYCHAL S. SCHULZ Kanawha Co.	FOR PROSECUTING ATTORNEY (Vole for ONE)
	MOORE CAPITO	Charleston Randwind CO.	NO CANDIDATE(S) FILED
	Charleston Kenawha Co. MAC WARNER	0	FOR SHERIFF
	PATRICK MORRISEY	Witte-in, KAny	Vote for ONE)
-	Harpers Ferry Jetterson Co. KEVIN *KC* CHRISTIAN	NONPARTISAN BALLOT OF ELECTION OF	FOR ASSESSOR
	Chloe Calhoun Co.	NONPARTISAN BALLOT OF ELECTION OF CIRCUIT COURT JUDGE 17TH JUDICIAL CIRCUIT - DIVISION 1	(Vote for ONE) NO CANDIDATE(S) FILED
	Putnam Co.	JASMINE R. H. MORTON	FOR SURVEYOR
	FOR SECRETARY OF STATE (Vote for ONE)	WILLIAM "BILL" McCOURT JR.	NO CANDIDATE(S) FILED
-	BRIAN WOOD	Webster Springs Webster Co.	DEFICIAL NONPARTSAN HAPPING
-	Winteld Putnam.Co.		DEEGIA NONPARTISAN HALLOGO HERTONIC MEMBERSO HEC' GOUNT HOARD'S ED HEATON
_	Hed tyle Morgan Co.	0	
-	Charleston Kanawha Co.	WHILI-IN, U ANY NONPARTISAN BALLOT OF ELECTION OF	VONPARTISAN BOARD OF EDUCATION (Vote For Not More Than TWO)
	 Bould SNAFF JR. South Chad in Kanawha Co. 	CIRCUIT COURT JUDGE	Maximum eligible to be elected from each
	FOR AUDITOR (Vole for ONE)	(Vote For ONE)	district: Dist. A (1); Dist. B (1); Dist. C (1)
		Wallback Clay Co.	Maysel District B
	C ERIC L HOUSEHOLDER Martinsburg Berkeley Co.		Clay District B
	TRICIA JACKSON Jefferson Co.	0	O AARON WILLIAMS Wallback District A
	CALEB L HANNA Kanawha Co.	"Withe-In, If Acy	O SUSAN MARKLE-BODKINS Lizemores District C
ĺ	O MARK HUNT Charleston Kanawha Co.	NONPARTISAN BALLOT OF ELECTION OF FAMILY COURT JUDGE +16TH FAMILY COURT CIRCUIT-DIVISION 1	
ſ	FOR TREASURER	*16TH FAMILY COURT CIRCUIT-DIVISION 1 (Vote For ONE)	0
	(Vole for ONE)	Vote For ONE HARLEY E. STOLLINGS Summersville Nicholas Co.	Write-in, If Any
	Charleston Kanawha Co.		
	FOR COMMISSIONER OF AGRICULTURE	0	0
	(Vote for ONE)	Write-In, If Ady	Yidlo-In, If Any
-	KENT LEONHARDT		DEECLAL NONPARTISAN PALLOT
	ROY RAMEY		FOR CONSERVATION DISTRICT SUPERVISO
-	- JOSHUA KURT HIGGINBOTHAM		(Vote for ONE) KEYOTA JARVIS
-	Charleston Kanawha Co.		Mayse
	FOR ATTORNEY GENERAL (Vote for ONE)		0
-			
_	Charleston Kanawha Co.		Witein, I'Ay
Ļ	South Charleston K nawha Co.	The State of	VOTEBOTHSIDE
i.			1

State of West Virginia;

County of Clay, to-wit: County of Ciay, to-with C. Sheila Stone, County Clerk and Ex-Officio Chairman of the Ballot Commission for "said county do hereby certify that the foregoing is a true copy of the Republican Party Sample "ballot (5) be voted during the Primary Election to be held on May 14, 2024 from 6:30 a.m. to

7:30 p.m. Given under my hand and official seal this the 7th Day of April 8, 2024. <u>Adulta</u> <u>Tres</u> Clerk of the Clay County Commission and Ex-Officio Chairman of the Ballot Commission.

11																									
						1	OFI	FIC	AL	BA	LL	DT (DF	THE	E M	OU	NT/	AIN	PA	RT	Y				
13 (Cla	y C	ou	nty	, W	N								Elec								ñ	lay 1	14, 2	024
						VOT				ND	NPAR	USAN	BAL	OTO	PELE	GIIO	OF		A LA	Ĉ	OUNT	YTIC	ŒI.	- wait	1
1	To vote you must darken the oval () completely next to the candidate or issue			100	NONPARTSAN BALLOT OF ELECTION OF						FOR SHERIFF (Vote for ONE)														
		urc				0.000	Januari	0 Q. 10		NO	NPAR	TISAN	E THE	OT O	FELE	CTION	OF		NOC			(S) F1			
	-	3	d	TĂ	ON	ũ. τις	KET,		14-31	1	cou	RT OF	APPE	ALS or ON	DIVIS	ION 1				F	OR AS	SSESS for ON	SOR FI		
Γ				_		ESID				0		YAN V				Kanawi	ha Co.		NOC			(S) FI			1.25
				(Ve	ote f	or ON	E)			0		INE H	CETA	McA			io Co.			F	OR SI	JRVE	OR		
4	0	ILL.	STE	IN MA						0		HALS	SCH	ULZ		Kanawi				AND	DATE	(S) FI	LED		
		00.440			15	SEN	TOR											1)EEICI	Auri	ONPA	RTIS/	NAAL	LOT	DE.

Clay County, WV	Primary Election	May 14, 2024
NSTRUCTIONS TO VOTER	NONPARTISAN BALLOT OF ELECTION OF JUDICIAL OFFICERS	FOR COUNTY COMMISSIONER
completely next to the candidate or issue	NONPARTISAN BALLOT OF ELECTION OF JUSTICE OF THE SUPREME COURT OF APPEALS OF WEST VIRGINIA - DIVISION 2 (Vote For ONE)	(Vote for ONE) NoL more than one resident of any Magisterial District may be elected
NATIONAL TICKET	CHARLES S TRUMP IV	CONNIE KINDER
FOR PRESIDENT (Vote for ONE)	Berkolay Springs Morgan Co.	FOR COUNTY CLERK UNEXPIRED TERM (Vote for ONE)
ARMANDO "MANDO" PEREZ-SERRATO Orage, CA STEPHEN P LYONS	0	SHEILA STONE Lizemores FOR PROSECUTING ATTORNEY
JASON MICHAEL PALMER	WIND-IN, IF ANY NONPARTISAN BALLOT OF ELECTION OF	
JOSEPH R. BIDEN JR	NONPARTISAN BALLOT OF ELECTION OF JUDGE OF THE INTERMEDIATE COURT OF APPEALS - DIVISION 1 (Vote For ONE)	FOR SHERIFF (Vote for ONE)
W ington DE DEAN PHILLIPS Wayzata, MN	S. RYAN WHITE Charleston Kanawha Col	Clay
FOR U.S. SENATOR	ELGINE HECETA MCARDLE Whiling Ohio Co. MYCHAL S. SCHULZ	FOR ASSESSOR Note for ONE) TERESA L DAVIS
(Vote for ONE)	Charl ton Kanawha Co.	O TERESA L DAVIS Proclous
CACHARY SHREWSBURY Princeton Mercer Co. GLENN ELLIOTT	0	(Vole for ONE) NO CANDIDATE(S) FILED
DON BLANKENSHIP	Yitibəin, If Any	
Sprigg Mingo Co. FOR U.S. HOUSE OF REPRESENTATIVES 1ST CONGRESSIONAL DISTRICT (Vote for ONE)	NONPARTISAN BALLOT OF ELECTION OF CIRCUIT COURT JUDGE	OFFIC DENONPARTISAN BALLOT OF ELEC NOFMEMBERS OF THE CLAY C RITEOARD OF EDUCATION
CHRIS BOB REED	O JASMINE R. H. MORTON	(Vote For Not More Than TWO) Maximum elicible to be elected from each
Charleston Kanawha Co. JIM UMBERGER Lewisburg Greenbrier Co.	 WILLIAM "BILL" McCOURT JR. Webster Springs Webster Co. 	district Disl. A (1); Dist. B (1); Dist. C (1)
STATE TICKET		MIKE MULLINS Maysel District B District B
FOR GOVERNOR (Vate for ONE)	•	AARON WILLIAMS
STEVE WILLIAMS	NONPARTISAN BALLOT OF ELECTION OF	SUSAN MARKLE-BODKINS
Huntington Cabell Co. FOR SECRETARY OF STATE (Vote for ONE)	NDNPARTISAN BALLOT OF ELECTION OF CIRCUIT COURT JUDGE 17TH JUDICIAL CIRCUIT - DIVISION 2 (Vole For ONE)	District C
THORNTON COOPER	Wallingk Clay Co.	
South Charleston Kanawha Co. FOR AUDITOR (Vote for ONE)	0	Witsh, KAy
MARY ANN ROEBUCK CLAYTOR	NONPARTISAN BALLOT OF ELECTION OF	Witte-In, If Any
St. Albans Kanawha Co. FOR TREASURER (Vola for ONE)	NONPARTISAN BALLOT OF ELECTION OF FAMILY COURT JUDGE 16TH FAMILY COURT CIRCUIT-DIVISION 1 (Voie For ONE) HARLEY E. STOLLINGS	OFFICIAL NONPARTISAN BAI LOT FOR CONSERVATION DISTRICT SUPERVISO
NO CANDIDATE(S) FILED	Summersville Nicholas Co.	(Vote for ONE)
FOR COMMISSIONER OF AGRICULTURE (Vote for ONE)	0	- Maysel
O DEBORAH STILES	MINISTRATE - DIVISION 1	Witte-In, If Any
FOR ATTORNEY GENERAL (Vote for ONE)	SCOTT L BASS	
	Clay Clay Co. ANDY BRAGG Clay Co. Protous Clay Co. RYAN THOMAS	1
South Charleston Kanawha Co. TERÉSA TORISEVA Wheeling Ohio Co.	Clay Co.]
FOR STATE SENATOR STH SENATORIAL/DISTRICT (Vote for ONE)	0	
NO CANDIDATE(S) FILED FOR MEMBER OF HOUSE OF DELEGATES 62ND DELEGATE: DISTRICT (Vote for ONE)	Witte-In, If Any NONPARTISAN BALLOT OF ELECTION OF MAGISTRATE - DIVISION 2 (Vote For ONE)	
NO CANDIDATE(S) FILED	- JEFF DAVIS	1
NONPARTISAN BALLOT OF ELECTION OF JUDICIAL OFFICERS	NICOLE SUMMERS Lizemones Clay Co FRANKIE JO WEST	-
NONPARTISAN BALLOT OF ELECTION OF JUSTICE OF THE SUPREME COURT OF APPEALS OF WEST VIRGINIA - DIVISION 1	O BRANDY STUBER WOOD Procious Clay Co WESLEY ARMES	
Vote For ONE) O HALEY BUNN Charlenton Kanawha Co.	Clay.Co	-
O Webs-ta, If Any	White-In, If Apy	-
		VOTE BOTH SIDES
POLL CLERKS	POLL CLERKS	PRECINCT 1 Typ:02 Seq:0001 Spl:01

State of West Virginia;

County of Clay, to-wit: Joint J, Shella Stone, County Clerk and Ex-Officio Chairman of the Ballot Commission for said county to hereby certify that the foregoing is a true copy of the Democratic Party Sample ballot to be voted during the Primary Election to be held on May 14, 2024 from 6:30 a.m. to - 7:30 p.m.

Given under my hand and official seal this the 7th Day of April 8, 2024.

Stulle Stril _,Clerk of the Clay County Commission and Ex-Officio Chairman of the Ballot Commission.

OFFI Clay County, WV	CIAL NONPARTISAN BALLOT Primary Election May 14, 2024
INSTRUCTIONS TO VOTER To vote you must darken the oval () completely next to the candidate or issue	NONPARTISAN BALLOT DE ELECTION OF BIDICIAL OFFICERS
of your choice.	NONPARTISAN BALLOT OF ELECTION OF MAGISTRATE - DIVISION 2 I/Vdta For ONE)
JUDICIAL OFFICERS	O JEFF DAVIS Wallbuck Clay Co.
NONPARTISAN BALLOT OF ELECTION OF JUSTICE OF THE SUPREME COURT OF	NICOLE SUMMERS Lizemores Ciay Co.
APPEALS OF WEST VIRGINIA - DIVISION 1 (Vote For ONE) HALEY BUNN	FRANKLE JO WEST Prodems Cay Co. BRANDY STUBER WOOD

	FOR U.S. SENATOR (Vote for ONE)	0	ELECTION OF MEMBERSOR HELECTOR
	NO CANDIDATE(S) FILED	WED-LD, KADY NONPARTISAN BALLOT OF ELECTION OF	NONPARTISAN BOARD OF EDUCATION (Vole For Not More Than TWO)
FOR	RU.S. HOUSE OF REPRESENTATIVES 1ST CONGRESSIONAL DISTRICT (Vote for ONE)	CIRCUIT COURT JUDGE 17TH JUDICIAL CIRCUIT - DIVISION 1 (Vole For ONE)	Maximum eligible to be elected from each district: Dist. A (1); Dist. B (1); Dist. C (1)
	NO CANDIDATE(S) FILED	- INSMINER H MORTON	O MIKE MULLINS Maysel District
TA -	STATETICKET	Sutton Braten Co. William "Bill." McCOURT JR. Webster Springs Webster Co.	O DAVID W. PIERSON JR Clay District
	FOR GOVERNOR (Vote for ONE)	0	AARON WILLIAMS Wallback District SUSAN MARKLE-BODKINS Lizemores District
0	CHASE LINKO-LOOPER Saint Albans Kanawha Co.	Witte-In, II Any	
	FOR SECRETARY OF STATE (Vote for ONE)	NONPARTISAN BALLOT OF ELECTION OF CIRCUIT COURT JUDGE 17TH JUDICIAL CIRCUIT - DIVISION 2	Virita-lo, Il Any
	NO CANDIDATE(S) FILED	Vote For ONE MIKE ASBURY W Thack Clay Co.	THREE, I'VE
	FOR AUDITOR (Vote for ONE)	0	0
	NO CANDIDATE(S) FILED	Villeda If Apr.	VISTAL ANY
	FOR TREASURER		FOR CONSERVATION DISTRICT SUPERVISO
	(Vote for ONE)	NONPARTISAN BALLOT OFFELECTION OF FAMILY COURT JUDGE 15TH FAMILY COURT CIRCUIT-DIVISION 1 (Voie For ONE) HARLEY E. STOLLINGS	Vote for ONE) KEYOTA JARVIS Maysel
	NO CANDIDATE(S) FILED	Summersville Nicholas Co.	
FOR	COMMISSIONER OF AGRICULTURE (Vote for ONE)		0
		0	Withda, If Any
	NO CANDIDATE(S) FILED	WITE ANY	4
	FOR ATTORNEY GENERAL (Vote for ONE)	NONPARTISAN BALLOT OF ELECTION OF MAGISTRATE - DIVISION 1 (Vole For ONE)	_
	NO CANDIDATE(S) FILED	O SCOTT L. BASS Clay Co.	
	FOR STATE SENATOR 8TH SENATORIAL DISTRICT (Vote for ONE)	ANDY*BRAGG Clay Co. RYAN THOMAS Clay Co. Cla	-
-	NO CANDIDATE(S) FILED	University of the second secon	1
<u> </u>	MEMBER OF HOUSE OF DELEGATES 62ND DELEGATE DISTRICT (Vote for ONE)	0	
	NO CANDIDATE(S) FILED	NONPARTISAN BALLOT OF ELECTION OF MAGISTRATE - DIVISION 2	-
	PARTISAN BALLOT OF ELECTION OF	(Vote For ONE)	_
Ena.	JUDICIALOFFICER	O JEFF DAVIS Waliback Clay Co.	-
JU	PARTISAN BALLOT OF ELECTION OF STICE OF THE SUPREME COURT OF EALS OF WEST VIRGINIA - DIVISION	NICOLE SUMMERS	-
APP	EALS OF WEST VIRGINIA - DIVISIONA (Vote For ONE) HALEY BUNN	FRANKIE JO WEST Procious Clay Co.	4
	HALEY BUNN Kathawha Co.	BRANDY STUBER WOOD Procipa Clay Co. Clay Co.	4
		WESLEY ARMES	-
0		$J_{\alpha_{i}}$	
100	WHON, TAN	0	
JU	STICE OF THE SUPREME COURT OF	White-In, If Any	
APP	PARTISAN BALLOT OF ELECTION OF STICE OF THE SUPREME COURT OF EALS OF WEST VIRGINIA - DIVISION 2 (Vote For ONE) CHARLES S TRUMP IV	COUNTY DEKET	
0	Berkeley Springs Morgan Co.	FOR COUNTY COMMISSIONER (Vote for ONE)	
0		Not more than one resident of any Magisterial District may be elected	
	Witte-In, If Any	NO CANDIDATE(S) FILED	
		FOR COUNTY CLERK UNEXPIRED TERM (Vote for ONE)	
		NO CANDIDATE(S) FILED	
		FOR PROSECUTING ATTORNEY (Vote for ONE)	
		NO CANDIDATE(S) FILED	
			VOTE BOTH SIDES
-			PRECINCT 1
1	POLL CLERKS	POLL CLERKS	Typ:03 Seq:0001 Spl:01

State of West Virginia;

County of Clay, to-wit:

Lounty of Clay, to-wit: L. Sheila Stone, County Clerk and Ex-Officio Chairman of the Ballot Commission for Stand county do hereby certify that the foregoing is a true copy of the Mountain Party Sample Ballot to be voted during the Primary Election to be held on May 14, 2024 from 6:30 a.m. to - 7:30 p.m. Given under my hand and official seal this the 7th Day of April 8, 2024.

,Clerk of the Clay County Commission and Ania Store Ex-Officio Chairman of the Ballot Commission.

 WESLEY ARMES
 Lizemones R E Clay Co Щ 0 H 0 NONPARTISAN BALLOT OF ELECTION OF JUSTICE OF THE SUPREME COURT OF APPEALS OF WEST VIRGINIA - DIVISION 2 -With Lary OFFICIAL NONPARTISAN BALLO, EL ECTION OF MERSIOF THE CLA PCONTE BOARDON EDUCATION, 14 Ц CHARLES S TRUMP IV 8 NONPARTISAN BOARD OF EDUCATION (Vote For Not More Than TWO) Maximum eligible to be elected from each district Dist. A (1); Dist. B (1); Dist. C (1) 目 н 0 夏 MIKE MULLINS
 Maysel
 DAVID W. PIERSON JR
 Cay
 Car
 AARON WILLIAMS
 Wallback . WHEN, I AW NORPARTISAN BALLOT OF ELECTION OF JUDGE OF THE INTERMEDIATE COURT OF APPEALS - DIVISION 1 (VOLE FOR ONE) OF APPEALS - DIVISION 1 (VOLE FOR ONE) CHARLEND CHARLEND ELGINE HECETA MCARDLE When Charlend C E в District B Ш District B 8 Wallback
 SUSAN MARKLE-BODKINS
 Lizemones District A 0 . O MYCHAL S. SCHULZ Ohio Co. District C 1 Kanawha Co 臣 ш 0 H в 0 Write-In, II Any 圓 Minute LANY NONPARTISAN BALLOT OF ELECTION OF CIRCUIT COURT JUDGE 17TH JUDICAL CIRCUIT - DIVISION 1 0 П Ш Ш Witte-la I Any Vote For ONE)
O JASMINE R. H. MORTON
Sutton
Braxton Co.
O WILLIAM "BILL" MCCOURT JR.
We ster Springs
Webster Co. OFFICIAL II. 1 (Vole for ONI KEYOTA JARVIS 0 0 Ш 0 With-In TAN NONPARTISAN BALLOT OF ELECTION OF CIRCUIT COURT JUDGE 17TH JUDICIAL CIRCUIT - DIVISION 2 Monte For ONE) 8 Witte-In, If Any E O MIKE ASBURY E Clay C 5 П II. 0 I 1 NGN-IA, IAN NONPARTISAN BALLOT OF ELECTION OF ANNULY COURT JUDGE 16TH FAMILY COURT CIRCUIT-DIVISION'1 Mote For ONE HARLEY E. STOLLINGS Summersville Nicholas Co Ш I ۵ E. . B 1 0 1 Wittle-in, If Any NONPARTISAN BALLOT OF ELECTION OF MAGISTRATE - DIVISION 1 (Vote For ONE) **I** П Clay Co. H 0 U. O RYAN THOMAS Clay Co. ۵ 圓 Clay Co. 1 11 R . 0 8 Witte-In ITAg U ۵ ij. 1 Ш I п VOTE BOTH SIDES П 8 1 PRECINCT 15 Typ:04 Seq:0004 Spl:01 П POLL CLERKS POLL CLERKS I -State of West Virginia; County of Clay, to-wit: I, Sheila Stone, County Clerk and Ex-Officio Chairman of the Ballot Commission for said county do hereby certify that the foregoing is a true copy of the Non-Partison Party Sample tallot to be voted during the Primary Election to be held on May 14, 2024 from 6:30 a.m. to 7 30 pm Given under my hand and official seal this the 7th Day of April 8, 2024. Ex-Officio Chairman of the Ballot Commission. _,Clerk of the Clay County Commission and

E

11

E.

I

I

I

III.

I

腦

Ш

ш

Ш

围

1

貿

H

NI,

腏

1

Ï

I

B

II.

U.

B

R

R I

Ш

Ш

Ш

E

H

Ш

I

.

Ш

1.4.10 OFFICIAL LEVY BALLOT OFFICIAL LEVY BALLOT Special Levy Election to Authorize Additional Levies According to the Order of The Board of Education of the County of City Adopted and Entered on January 23, 2024 Special election to authorize additional levies (the "Excase Levy") for the fiscal years beginning July 1, 2024, July 1, 2025, July 1, 2026, July 1, 2027, and July 1, 2028, in the approximate average amount of \$1,107,383, annualty, for the purpose of the payment of the general current expenses of The Board of Education of the County of City (the "Doard"), inducing for the purpose hereinafter set forth all according to the Order of the Board entered on the 23rd day of January 2024, and as more particularly described below. The purposes for which additional funds are needed during the term of this five year levy, and the approximate average armual amount for such purposes after due allowances for discounts, definiquencies, exonerations, uncollectal taxes and shrinkage, subject to variation from year to year as set forth herein, are as follows: AVERAGE ANNUAL AMOUNT FOR ADDITIONAL FUNDS ARE NEEDED EACH PURPOSE School Health, Safety, and Security, including but not \$387,791 Imiled to the following: Entor meanin, satery, and security indicating out not "Employment of two school security officers (one to service Clay High School and Clay Middle School and one to service Clay Elementary and Big Otter Elementary); - installation of safe school entrances for Big Otter Elementary School, Clay Elementary School, and Clay Midrle School; Herritary octors, and Middle Schools, and Indide Schools for all classroom doors; and panic aler systems; - Surveillance and communication upgrades, including socurity cameres and telephone and intercom systems; and/or - Accident and liability insurance. Consider and teaching upstrations.
 Softra-curricular and Co-Curricular Programs and Softra-curricular and Co-Curricular Programs and Softra-curricular And Softra-Curricular Programs and Softra-Curricular Programs and Softra-Curricular So \$88,64 Jacobia, Jack and Josephanik (Jack Construction) instruction of market name - Alleytate expenses incurred for national competitions by qualifying learns; - Pay for travel for Clary Niddle School and Clay High School bands, chors, choir and the arts to competitions; and/or • Offer free admittance for students, employees of Clay County Board of Education, and residents of Clay County with a school issued pass to altend regular home sporting events. 500 our issued pass to attend regular home sporting events laintenance, Repair, and Improvement of School utildings, Playgrounds, and Attlette Facilities, including it not innited to the following: - Playground equipment at Clay Elementary School; - Outdoor basketball court at Big Otter Elementary; - Cost to Improve and maintain athletic facilities including but not limited to: \$177,275 but not limited to: o Funding source to burf Bradley Field; and/or o improvements required by local, state, and federal agencies to ensure the safe and efficient operation of facilities; - Pay for repair and replacement of instruments for Clay Middle School and Clay High School bands; and/or - Custodial and maintenance supplies and equipment. - Cusiodial and maintenance supplies and equipment. upport Student-Related Community Organizations \$ - Maintain and keep the Cary Pool open, purchase of pool supplies, chemicals, water, sewage, maintenance and utilities; - Pay for water and electricity for Maysel Park usage for Cary High School baseball, Cary Middle School baseball, Clary County Youth baseball, and Joy County Youth Football; - Clay County Health Depaitment; - Clay County WUE Extension Office (4-H); and - Clay County Public Libraty. Star Technoles and Wordhooke (including utilial and Stiff \$66.48 O FOR THE LEVIES O AGAINST THE LEVIES Clay County Public Libraty.
 Free Textbooks and Workbooks (including digital and electronic equivalents) for all students in preschool through weithin grade, including but not limited to the following:
 - Required textbooks and stifon for Advanced Placement and dual credit courses at Clay High School;
 - Required textbooks for grades PreKk2;
 - Software to facilitate virtual school instruction; and/or
 - Software and licenses for supplemental programs.
 Instructional Supplies, Materials and Equipment for the classroom trachers and subents, including but not inited to the following:
 - Copiers: Ione mane and construction. \$110,799 \$110,799 Class I zero dollars and .94 cents Class II zero dollars and 1.86 cents Class III zero dollars and 3.76 cents Class IV zero dollars and 3.76 cents iers, toner, paper, and contracts to service copy Copiers, cursor, paper, site services machines;
 Replacement of iPads, laptops, mobile computer labs, and printers; and/ or
 Other electronic equipment for all students as needed. O For the Levies Establishment of a Permanent Improvement Fund to \$77,560 O Against the Levies w for the following: • Constructing new facilities; • Remodeling and major improvements to existing acilities; and/or acures; and/or A contingency fund for inflation and other unforeseen costs ontracted Services, including but not limited to the following: \$88,640 • Speech, occupational, and physical therapy services for special education and qualifying students; Π. H. П 8 VOTE BOTH SIDES

OFFICIAL LEVY BALLOT E Required inspections;
 Maintenance and Pest control;
 Random drug testing and background checks; and/or Legal B services. Total: \$1,107,988 As noted above, the amounts set forth above are the anticipated sverage annual amounts for each purpose. If any liem in the above-stated purposes is declared unconstitutional or invalid due to judicat or legislative action, then any affected funds will be distributed samog the remaining constitutional and valid tembed purposes. The total amounts for each purpose, and the above purposes over five fiscal years, after making resonable allowances for discounts, delinquencies, econerations, uncollected laxes and shiftidage, is 5,539,840 of the avange scanable allowances for discounts, delinquencies, econerations, uncollected laxes and shiftidage, is 3,539,840 of the avange scanable allowances for discounts, delinquencies, econerations, uncollected laxes and shiftidage, is amounts budgeted, as well as the amounts spent, for each purpose and in aggregate, likely will vary from one fiscal year. If the actual amounts budgeted by the Board the respect to each fiscal year. If the amounts budgeted by the Board the respect to each fiscal year. If the amounts budgeted by the Board to a specific purpose or purposes for a liscal year. If the Board therae state of the clay County School District, as delemined by the Board theraes and sense to express the amounts budgeted by the Board to a specific purpose or purposes for a liscal year. If the Board to any specific purpose, the amounts herein set forth may be used, solely or on a matching basis, to secure said additional linds or provide additional services. Additional funds received by grant, donation or otherwise from the state or fielderal government, or from any agency of ethe. or from any the public or private source, for the above stated purposes, may be used either in substitution for or in addition to the funds obtained from this Excess Levy. The Board reserves unto itself as the levying body, in its discretion, Total: \$1,107,988 鸖 B 1 IJ 1 Ш I I E П R π 矋 either in substitution for or in addition to the tunos obtained norm unse Excess Levy. The Board reserves unto itself as the levying body, In its discretion, the right and authority to reduce the rates of this Excess Levy if increased property assessments result in funds in excess of the projected needs in any year specified in this Order in accordance with West Virginia Code §11-8-69. The Board is harrby authorized and empowered to expend, during the term of this Excess Levy and one additional year, the surpuls, if any, accruing in excess of the above amounts needed for any of the above-stated purpose, plus excess collections due to increased essessed valuations for the enrichment, supplementation, perfaind, and improvement of educational services and/or facilities in the public schools of Cay County, as Board may determine from firms to firms, in its discretion. 1 П Ш в Ш I discretion. In the event that the actual amount collected is less than the amounts noted for the above-stated purposes for any one or more fiscal years, the Board is hereby authorized and empowered to determine, in its discretion, which one or more of the above-stated purposes shall be reduced for each such fiscal year, and the amount of each such reduction for such fiscal year, <u>provided</u>, that the total of all such reductions the exceed the amount of such collection shortfall actly year. Ш B 1 1 в If a majority of the voters approve the proposed additional levies, the and will not issue 1 Beard will not issue bonds in connection with the approval of such additional levies. The additional levy in cents per \$100 of assessed value on each class of property, shall be on Class I property 13.00 cents; on Class II property 25.00 cents; on Class III property 52.00 cents; on Class IV I Ш B Toporty 52.00 cents. That the proposed years to which the additional rate of levies shall apply are the fact years beginning July 1, 2024, July 1, 2025, July 1, 2026, July 1, 2027, and July 1, 2028. 厧 INSTRUCTION TO VOTER INSTRUCTION TO VOTER These favoring the additional levies, make a selection *FOR THE LEVIES"; and those against such additional levies, make a selection *AGAINST THE LEVIES". E. ш Ш 1 Ш CLAY COUNTY LIBRARY LEVY BALLOT I Special election to authorize addition levies for the fiscal years beginning July 1, 2025; July 1, 2026; July 1, 2027; July 1, 2028 and July 1, 2029 the purpose of providing operating money for the Clay County Ulbrary in the approximate amount of \$80,117 annually and \$400,585 during the term of the levy; according the order of the Board of Education entered on the 23rd day of January 2024. I I 15 围 That the additional rate of levy in cents per \$100 doll_ars of assessed valuation on each class of property shall be: 1 п Clay County Library 圓 I U H Instructions to Voters: Those favoring the additional levies make a selection before "For the 1 8 Those against the levies make a selection before "Against the levies". 륊 1 Ш E 1 E 1

LEGAL

Notice of Public Comment Period State of West Virginia **Department of Environmental Protection Division of Water and Waste Management** 601 57th Street, SE Charleston, WV 25304

Telephone: (304) 926-0440 Fax: (304) 926-0463

Public Notice No.: SM-40-2024

Public Notice Date: May 7, 2024

GENERAL WV/NPDES WATER POLLUTION CONTROL PERMIT STORMWATER DISCHARGES FROM SMALL MUNICIPAL SEPARATE STORM SEWER SYSTEMS WV/NPDES PERMIT NO. WV0116025

The Division of Water and Waste Management is proposing to reissue the West Virginia National Pollutant Discharge Elimination System (NPDES) General Water Pollution Control Permit WV0116025. The General Permit covers discharges to waters of the state from small municipal separate storm sewer systems as defined in the General Permit. It is proposed that this General Permit be issued for a five-year term.

The reissued General Permit will supersede the existing General Water Pollution Control Permit No. WV0116025, which expired on August 11, 2019.

The Director of the Division of Water and Waste Management retains authority to require any owner/ operator to apply for and obtain an individual WV/NPDES Permit. This authority will be exercised when the Director determines that such individual permits will better protect the receiving water.

The draft permit and fact sheet are available on the WVDEP website at https://dep.wv.gov/WWE/Programs/stormwater/MS4/Pages/default.aspx. Hard copies are available for review at WVDEP headquarters in Charleston or any of the agency's regional field offices, and can be mailed upon request.

Hearing impaired individuals having access to a Telecommunication Device for the Deaf (TDD) may contact our agency by calling 1-800-422-5700. Calls must be made between 8:30 a.m. to 4:30 p.m. Monday through Friday.

Any interested persons may submit written comments on the draft permit. Comments will be accepted until June 21, 2024. They should be addressed to:

Sharon Mullins

Division of Water and Waste Management

601 57th Street SE Charleston, WV 25304

Attention: Sharon Mullins

E-mail: Sharon.A.Mullins@WV.gov

All comments received within this period will be considered prior to acting on the draft General Permit. Correspondence should include the name, address and telephone number of the writer and a concise statement of the nature of the issues raised.

LEGALS

EARLY VOTING - CLAY COUNTY

Voters may vote an Early Ballot for May 14, 2024 Primary Election in the Clay County Clerk's Office at 246 Main Street, Clay, WV 25043 the following days: May 1, 2024 thru May 3, 2024

May 4, 2024 May 6, 2024 thru May 10, 2024 May 11, 2024

8:00 a.m. to 4:00 p.m. 9:00 a.m. to 5:00 p.m. 8:00 a.m. to 4:00 p.m. 9:00 a.m. to 5:00 p.m.

If you have an questions about Early Voting, please call Sheila Stone, County Clerk at 304-587-4259.

LEGALS

Notice of Administration to Creditors, Distributees & Legatees

Notice is hereby given that the following estate(s) have been opened for probate in the Clay County Clerk's Office at P.O. Box 190, 246 Main Street, Clay, WV 25043-0190. Any person seeking to impeach or establish a will must make a complaint in accordance with the provisions of West Virginia Code 41-5-11 through 13. Any interested person objecting to the qualifications of the personal representative or the venue or jurisdiction of the court, shall file written notice of an objection with the County Commission through the Clay County Clerk's Office at the address listed above within 60 days after the date of the first publication or within 30 days of the service of the notice, whichever is later. If an objection is not filed timely, the objection is forever barred. Any person interested in filing claims against an estate must file them in accordance with West Virginia Code 44-2 or 44-3A.

Settlement of the estate(s) of the following named decedent(s) will proceed without reference to a fiduciary commissioner unless within 60 days from the first publication of this notice a reference is requested by a party of interest or an unpaid creditor files a claim and good cause is shown to support reference to a fiduciary commissioner. Publication Date Thursday, May 2, 2024 Claim Deadline Monday, July 1, 2024 APPOINTMENT DATE 03/28/2023 ESTATE NAME: ERNIE PAT DAWSON SR EXECUTOR ERNIE PAT DAWSON JR 134 SYCAMORE ST CLAY WV 25043 APPOINTMENT DATE 01/26/2024 ESTATE NAME: **CARROLL LEE FITZWATER** EXECUTRIX MARIE E FITZWATER 103 JANE CREEK DR GENEVA FL 32732-9619 APPOINTMENT DATE 03/27/2024 ESTATE NAME: MICHAEL GLENN NAYLOR EXECUTRIX FRANKIE UNDERWOOD 298 CLAYPOOLE DR SUMMERSVILLE WV 26651-9363 Subscribed and sworn to before me on 04/25/2024 Sheila Stone County Clerk Clay County P.O. Box 190 246 Main Street Clay WV 25043-0190



IN THE JUVENILE COURT OF CLAY COUNTY WEST VIRGINIA THAT BEING THE JUVENILE COURT OF SAID COUNTY

IN RE: State v G.Y., Case Nos. 24-JA-5-8 In the matter of G.Y., and the unknown whereabouts of Richard Blankenship, Adult Respondent Father of said Infant, ORDER OF PUBLICATION

And

NOTICE OF ANSWER

Richard Blankenship To:

(The object of this action is to notify the Adult Respondent Father of an abuse and neglect petition herein filed so that said Adult Respondent Father may answer the same to protect their interest).

You are hereby notified that an abuse and neglect and/or abandonent petition has been filed with the Circuit Court of Clay County.

The Clay County Board of Education will hold a public hearing at the Clay County High School on Tuesday, May 21, 2024, at 6:00 p.m., regarding the proposed budget for the fiscal year ending June 30, 2025. The proposed budget will be available for public review May 10 through May 21 at the Central Office during normal business hours.

LEGALS

West Virginia, on the 19th day of April 2024, and assigned Case Numbers 24-JA-5-8, wherein it is alleged that the adult Respondent Father of the Infant Respondent G.Y. (DOB: 10/02/17), is Richard Blankenship, and that said Infant Respondent be placed in the custody of the West Virginia Department of Health and Human Resources, with said Infant Respondent remaining in the care, custody and control of the said Department since that time in accordance with WV Code §49-6-3. You are hereby notified that you have the right to answer said petition and you have the right to have counsel present at all stages of these proceedings and ALL PROCEEDINGS CAN RESULT IN THE PER-MANENT TERMINATION OF CUSTODIAL AND PARENTAL RIGHTS TO SAID INFANT CHILD.

Accordingly, it is **ORDERED** that the Adult Respondent, Richard Blankenship, shall appear before the Honorable Jack Alsop on the 20th day of May 2024, at 2:30 p.m., at the Clay County Courthouse, 246 Main Street, Clay, West Virginia, otherwise judgment by default will be taken against them at any time thereafter, and termination of your custodial and parental rights may be ordered by the Court.

A copy of said Petition can be obtained from the Office of the Circuit Clerk of Clay County, West Virginia at the Clay County Courthouse, Clay West Virginia.

STATE OF WEST VIRGINIA AND WEST VIRGINIA DEPART-MENT OF HEALTH AND HUMAN RESOURCES, CHILD PRO-TECTIVE SERVICES DIVISION

BY: Jim E. Samples, Prosecuting Attorney Clay County, West Virginia Entered by the Clerk of said Court on the 3rd day of May 2024.

> brissa Hanshaw larissa D. Hanshaw, Clerk of Court

Notice of Administration to Creditors, Distributees & Legatees

Notice is hereby given that the following estate(s) have been opened for probate in the Clay County Clerk's Office at P.O. Box 190, 246 Main Street, Clay, WV 25043-0190. Any person seeking to impeach or establish a will must make a complaint in accordance with the provisions of West Virginia Code 41-5-11 through 13. Any interested person objecting to the qualifications of the personal representative or the venue or jurisdiction of the court, shall file written notice of an objection with the County Commission through the Clay County Clerk's Office at the address listed above within 60 days after the date of the first publication or within 30 days of the service of the notice, whichever is later. If an objection is not filed timely, the objection is forever barred. Any person interested in filing claims against an estate must file them in accordance with West Virginia Code 44-2 or 44-3A.

Settlement of the estate(s) of the following named decedent(s) will proceed without reference to a fiduciary commissioner unless within 60 days from the first publication of this notice a reference is requested by a party of interest or an unpaid creditor files a claim and good cause is shown to support reference to a fiduciary commissioner.

Publication Dates Thursday, May 2, 2024 and May 9, 2024 Claim Deadline Monday, July 1, 2024

ESTATE NUMBER: 2526 APPOINTMENT DATE 03/22/2024 Referred ESTATE NAME: CHARLES EDWIN SURFACE ADMINISTRATRIX MISTY KING 489 CLAY ROAD SPENCER WV 25276 Fiduciary Commissioner: Ceason Ranson Attorneys At Law 122 South Church Street Ripley WV 25271-1402

NOTICE TO CUSTOMERS

To maintain necessary clearances for safe and reliable electric service, Appalachian Power Company plans to manage vegetation along the Clendenin - Amma portion of its 34 kilovolt distribution system in Kanawha, Clay and Roane County, WV. Around May 8th, 2024, contract crews will begin to trim and remove trees and brush and apply herbicides where applicable along our rights-of-way. Work will be done in accordance with International Society of Arboriculture guidelines and take into account factors such as tree species, growth characteristics, line voltage, etc. In unmaintained or undeveloped areas cuttings will remain on site so as to minimize soil disturbance and to promote biodegradation.

Rights-of-way in this area involved in the program are: Gabe Rd., Amma Rd., Cottontree Rd., Thorofare Rd., St. Rt. 119., Clio Rd., Big Sandy Creek Rd., Left Hand and Little Left Hand Rd., 2 Run Rd., Grannies Creek, Big and Little Pigeon, Little Blue Creek, Glory Road, Reed Fork, Doctors Creek, Bufflick Rd., and many immediately adjacent or connecting roads in the area.

Representatives will attempt to personally contact resident property owners at least seven business days prior to working on their property. Specifics regarding your property may be discussed at that time. If you are a nonresident property owner and have questions regarding our right-of-way maintenance they may be directed to:

Appalachian Power Company Forestry Department P.O Box 1986 Charleston, WV 25327 304-746-2663



CLAY COUNTY FREE PRESS

PHONE: 304-647-5724 | FAX: 304-647-5767

Publisher

Michael Showell

publisher@mountainmedianews.com

Editor

Sarah Richardson

news@claycountyfreepress.com

Advertising

Debra Smith

debra@mountainmedianews.com

Obituaries

Jeanetie Albaugh jeanette@mountainmedianeus.com

Published By Mountain Media, LLC P.O. Box 429, Lewisburg, WV 24901.

Visit Us Online At: www.claycountyfreepress.com

How to Read Mon Power and **Potomac Edison Bills**

By PSC Chair Charlotte Lane

Today I would like to take a look at Monongahela Power and Potomac Edison's monthly electric bill and explain it to you.

At the top right of the bill is the date the bill was sent. Right under that is the 12-digit account number.

In bolded black lettering inside a blue box is the amount due. Right under that is the due date. In the top left of page one, under the company's name, is the period the bill covers. Below that should be your name and the billing address for where service is provided.

Immediately below that, bracketed between two page-wide bars containing a blue field are three phone numbers. The first is an 888 emergency number. The second number is for customer service. For Mon Power, it is 1-800-686-0022. For Potomac Edison it's 1-800-686-0011. The third, also an 800 number, is for payment options.

Below the telephone numbers on the left are messages from the company. On the right are four sections called: Account Summary, Usage Information, Charges from the Utility, and Detail Payment and Adjustment Information.

The "Account Summary" gives a brief financial summary for the month, the total amount owed, and the date by which it is due. "Usage" shows your meter readings. "Charges from the Utility" gives an explanation, in plan language, of the monthly charges in the total bill. The final section discusses any payments applied or adjustments made during the billing period.

Down and to the left, a bar graph illustrates your usage over the past year. It is lined out by month for your scrutiny.

Beneath that is a tear-off sheet that asks you to write in the amount you are paying. This sheet reiterates the amount due and the due date. It also includes



the address where the bill is to be mailed. The bill includes a return envelope to make it easier for you.

Page two provides additional details and repeats important telephone numbers. This page also includes a series of five circles that look like clock faces. This is designed to help you read your meter yourself, and a number is provided to call for help.

We at the Public Service Commission hope this explanation will help you read your electric bill. Please use the utility's customer call line if you have any questions.

Manchin announces \$24.7 million to strengthen healthcare services across West Virginia

This week, U.S. Senator Joe Manchin (D-WV), member of the Senate Appropriations Committee, announced \$24,724,116 from the U.S. Department of Health and Human Services (HHS) to strengthen healthcare services across West Virginia. The funding will specifically support 15 local health centers, enhance maternal and child health services, and advance scientific research at West Virginia University.

"I'm pleased HHS is investing more than \$24.7 million to strengthen healthcare services across West Virginia," said Senator Manchin. "The investments announced today will support the critical efforts of 15 local health centers, provide essential services and resources to mothers and newborns, and advance important healthcare research at West Virginia University. As a member of the Senate Appropriations Committee, I will continue advocating for resources that enhance the health and well-being of West Virginians across the Mountain State."

Individual awards listed below:

The HHS Health Center program provides critical resources to support local health centers and clinics.

- \$2,596,878 Bluestone Health Association, Princeton
- \$2,320,719 Community Care of West Virginia, Rock Cave
- \$2,313,795 Shenandoah Valley Medical System, Martinsburg
- \$2,246,690 Preston Taylor Community Health Center, Grafton
- \$1,799,114 WomenCare, Inc., Scott Depot
- \$1,498,234 Cabin Creek Health Systems, Inc., Dawes
- \$1,289,553 Clay-Battelle Health Services, Blacksville
- \$1,288,005 New River Health Association, Scarbro
- \$1,266,707 Wirt County Health Services Association, Elizabeth
- \$1,266,238 Monroe County Health Department, Union
- \$1,202,932 Lincoln County Primary Care Center, Hamlin
- \$1,196,096 Change, Inc., Weirton
- \$1,166,575 Monongahela Valley Association of Health Centers, Fairmont
- \$1,067,886 Camden-On-Gauley Medical Center, Camden on Gauley
- \$1,038,908 Pendleton Community Care, Franklin

The HHS Healthy Start Initiative: Eliminating Disparities in Perinatal Health program provides funding to support health services, food assistance, emergency supplies, transportation to care, housing navigation, and other critical social supports.

\$1,008,333 – West Virginia University

The HHS Universal Newborn Hearing, Screening and Intervention program provides funding to help identify hearing loss in infants and guide families to the appropriate services.

\$102,742 – West Virginia Department of Health and Human Resources

The HHS Pharmacology, Physiology, and Biological Chemistry Research program supports scientific research into critical healthcare fields.

\$54,711 – West Virginia University

West Virginia Statewide Classified Network

Featured in WVPA Newspapers Across West Virginia

HEALTHAN EDGAL

IS 2024 YOUR YEAR? We'rehere for it and here for you. Reach your goals this year with WeighWalch-ess. Get started ih THREE months FREE, visit avon. weightwatchersoliter.com/46

DONT LET THE STARS LIMIT YOUR MOBILITY! Discover the ideal solution for anyone who shuggles on the stairs, is concerned about a fail or vents to rein access to heir online home. Call AmeriGlide today! 1-844-582-5113

PORTABLE OXYGEN CONCENTRA-TOR May Be Covered by Medicare! Reclaim independence and mubility ith the compact design and long-lasting balley of Inogen Cne. Free information bit Call 833-274-3943

DENTAL INSURANCE from Physicians Mulual Insurance Company, Coverage for 400 plus procedures. Real dental insurance – NOT just a discount plan. Do not wail! Call now! Get your FREE Dental Infor-mation Kit with all the delaits! 1-865-465-3412 norme deviatility ins. compress 1923

NUER END

GET DISH SATELLITE TV + INTER-NET! Free Install, Free HD-DNR. Upgrade, 80,000 On-Demand Mowes, Plus Limited Time Up To \$200 in Gift Cards. Call Today! 1-855-736-4350

HOME INTERNET WITH EARTHLINK. BH4-601-2044 Enjoy speeds from 5G and 4G LTE networks, no contracts, easy installation, and data plans up to 300 G8. Call 844-20.340

SWITCH AND SAVE up to \$250year on your talk, lied and data. No contract and no hidden fees. Unim-ited talk and test nilh liezhle data plans. Premium nationaide coverage. 100% U.S. based customer senice. For more informa-6an, aali 1-865-615-6411

JOBS

TRAIN ONLINE TO DO MEDICAL BILLING! Become a Medical OFfice Professional online at CTE Get Trained, Certified & ready to work in monites Cal 877-635-6244. The Mission, Program Information and Tuilion is located at Career-Technical eduternsumer-information. (M-F Barn-Opm ET)

NECELLANEOUS

DOWATE YOUR CAR, tuck, boat, luneal and other tinal essences. Call RV and more to support our veterans? Schedule a FAST, FREE vehi-sle pickup and receive a top fax deduction? Gall Veleran Car Donaliznes at 1-828-904-4167 loday!

BATH & SHOWER UPDATES in as namenly. Top-of-the-line installation lite as ONE DAY! Allordable prizes - and service. Now featuring our FREE No payments for 18 monited Lifetime shower package and \$1000 OF for a namenty & professional installs. Senior - limited time! Call today! Financing anai-CONNECT TO THE BEST WIRELESS & Millary Discounts available. Call. able. Call Sale Step 1-044-803-1282.

HANDS ON THE RIVER MASSAGE, Geraldine Gardner, UMT, 3422 Perm-

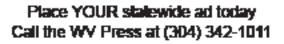
sylvania Ave., Charleston, WV. Call (304) 541-9139 for an appointment.

ELMINATE GUTTER GLEANING FOREVERS LealFiller, the most advanced debris-blocking gutter pro-leo-lion. Schedule a FREE LealFiller estimale loday. 20% of Enline Purchase. Plus 10% Serior & Military Discounts. Cal 1-844-285-2840

PREPARE FOR POWER OUTAGES TODAY with a General Home Standby Generalo: Act now to re-ceive a FREE 5-Year warranty with qualitying purchase. Call 1-544-901-2301 loday lo schedule a free quole. It's not just a generalor. It's a power move.

UP TO \$15,000.00 OF GUARANTEED LIFE INSURANCE! No medical exam or health questions. Cash to help pay Physicians Life Insurance Company -B85-217-5559 or visit noval if stiplus. inizian

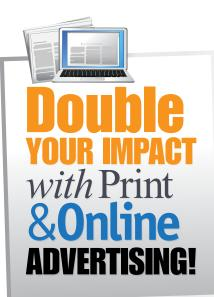
SAFE STEP. NORTH AMERICAS #1 WALK-IN TUEL Comprehensive lifetime





FOLLOW US ON





Appalachian Power, Wheeling Power file for recovery of increased fuel, vegetation management costs

Appalachian Power and Wheeling Power have submitted Expanded Net Energy Cost (ENEC) and Vegetation Management Program (VMP) filings to the Public Service Commission of West Virginia (PSC).

The ENEC filing ensures the companies are reimbursed on a dollar-for-dollar basis for coal and natural gas to fuel power plants and for purchased power. The VMP reimburses the companies for right-of-way vegetation management. Both filings are made regularly to ensure the amounts included in rates accurately reflect past and ongoing expenditures to generate and deliver electricity.

In the ENEC filing, the companies propose a \$1.9 million decrease in ENEC rates for residential customers and a \$22.3 million increase for other customers, totaling \$20.4 million, or a 1.13% increase, over total revenues, which include the ENEC under-recovery deferral rate increment of \$37.6 million previously approved by the Commission to begin September 1, 2024. The last rate increase associated with ENEC costs was effective in September 2023.

The companies propose to increase VMP rates by \$1.2 million, or 0.07%. The previous rate increase associated with VMP costs was effective September 2021.

"While the company has taken steps to minimize increases in our customer rates, we understand any increase can be a challenge," said Aaron Walker, President and COO of Appalachian Power. "These adjustments are necessary to ensure that the amount of money being collected from customers matches the actual costs incurred by the companies."

If the PSC approves the filings, a residential customer using 1,000 kilowatt-hours per month will see a decrease of approximately \$0.47 or -0.27 percent effective September 1.

Appalachian Power has 1 million customers in Virginia, West Virginia and Tennessee (as AEP Appalachian Power). It is part of American Electric Power, which is focused on building a smarter energy infrastructure and delivering new technologies and custom energy solutions. AEP's approximately 17,000 employees operate and maintain the nation's largest electricity transmission system and more than 225,000 miles of distribution lines to efficiently deliver safe, reliable power to nearly 5.6 million customers in 11 states. AEP is also one of the nation's largest electricity producers with nearly 29,000 megawatts of diverse generating capacity, including approximately 6,100 megawatts of renewable energy.

The American Red Cross Sound the Alarm initiative installs alarms in Kanawha County

Celebrating 123 Lives Saved Locally through Free Smoke Alarm Instillation

The American Red Cross Central Appalachia Region held a Sound the Alarm smoke alarm installation event in the North Charleston. The event was kicked off my remarks from Erica Mani, Chief Executive Officer for the American Red Cross Central Appalachia Region, Kanawha County Commission President Lance Wheeler, and Charleston Mayor Amy Goodwin.

Since April 8, over 1,600 alarms have installed in more than 600 homes throughout the region. The goal is to prepare and protect our community from home fires, the most common disaster. Home fires claim seven lives every day, claiming more lives in a typical year than all natural disasters combined but having working smoke alarms can cut the risk of death by half.

Every second counts when there's a home fire. To help protect your household, test your smoke alarms each month and practice your escape plan until everyone can get out in less than two minutes. Smoke alarms are key to that plan. That's why the American Red Cross has partnered with the Kanawha County Commission, Kanawha County Emergency Management, City of Charleston, local fire departments and community partners to make homes safer with free smoke alarm installations and information to prepare families to act quickly when disaster strikes.

This effort is part of a national Sound the Alarm series of events-- like ours throughout the Kanawha Valley-- where the American Red Cross will be installing over 50,000 smoke alarms in over fifty locations nationwide. Since 2014, the American Red Cross has installed over 2.6 million free smoke alarms making over 1.1 million homes safer and saving 2,102 lives and counting. Locally, we are celebrating that in our Central Appalachia Region we have installed over 55,000 smoke alarms and have documented and verified 123 lives saved, and 10 of those lives were saved right here in Kanawha County-- because when it mattered most, the smoke alarms sounded and people's lives were saved.

The Signature Financial Sponsor of this year's Sound the Alarm is the American Electric Power Foundation. Special thanks to our other generous financial donors including First Energy, Greater Kanawha Valley Foundation, Kanawha County Commission, WV American Water, Berkshire Hathaway Energy Company, City of Charleston, Dow, Marathon, US Methanol, Camp Landing Entertainment District, Scioto Foundation, Toyota WV, Beckley Area Foundation, Mountaineer Gas, Parkersburg Area Foundation, Dutch Miller, Enterprise, Huntington Banks and the City of South Charleston.



Thankful for our Teachers and School Nurses!





May 7, 2024

National School Nurse Day

May 8, 2024

CCWV.org

Баравикие области и политически по политически полит

Mustangs Baseball Season Ends





Cooper Collins owns the hill.



Pierce Adkins nails a double.

By Allen Hamrick

By Allen Hamrick The Mustang baseball team competed in the CW-VAC tournament this past week. Their season was one of those dream seasons with the anticipation that they would come home with the champion-ship. They were well coached and had great talent on the team. It was a no lose tournament, and they started with the Calhoun Red Devils. Both teams had a slow start, but the Mustang bats got crack-ing and by the 4^{th} inning led the Red Devils 7-2. Pierce Adkins took the hill first and pitched an in-ning before Joel Elliott hit the mound in the second. Neither one allowed any runs in the inning they Neither one allowed any runs in the inning they pitched before the game was turned over to Cooper Collins in the third. Cooper pitched the rest of the game and did a good job cooling the bats of the Red Devils. Lathan Brown and Pierce Adkins were getting the wood on the ball going with Brown 4-4 at the plate and scoring three runs each while Adkins drove in four RBI's. When the dust settled, it was the Mustangs over the Red Devils 14-4. It was on to the next game against Ravenswood, and a win here would send the Mustangs to the cham-pionship game. Ace pitcher Pierce Adkins took the mound for the Mustangs. It was going to be a tough game, but at this level it has to be. The Mustangs got on the boards first when Cooper Collins singled driving in the first run of the game. Ravenswood also got a run across and the score was tied after the first inning 1-1. Ravenswood started getting the bat to the ball in the bottom of the third inning Scoring Neither one allowed any runs in the inning they to the ball in the bottom of the third inning scoring two more on an error. By the fourth inning, Raven-swood scored five runs to lead the game 2-5. The Mustangs made another run at the boards in the top of the fifth scoring two more but that was it. When it was over, the Mustangs came up short losing the game 4-5. It was a close game, and the Mustangs did out hit Ravenswood, but they just made too many er-rors on defense. By the time this writing comes out, their season will be a memory, but it will go down as a great one. Once again they had a winning sea-son finishing 12-5, and each player on the team has played a part in their success. The coaches led this team to be the best they could be and instilled in them a desire to win and to be focused. Mustangs made another run at the boards in the top

Evan Bass competes in the high hurdles

CCHS Track Competes at LKC; Lady Panthers' Season Ends

By Allen Hamrick The CCHS track team traveled to Williamstown Friday evening to compete in the LKC Champi-onship. Here, they, without a doubt, ran into the toughest competition they will face this year. Thir-teen teams from their region competed. Most of the runners and field event athletes were ranked in the standings among some of the best individual com-petitors. The Panther Shuttle Hurdle team, who has reached the level of the best of the best, would have their hands full running against other teams who have some of the best hurdlers in the state. When they got to the final, they were neck and neck. In the final 50 meters, the Panthers turned on the after burners and ran the fastest time at 1:04.09 beating Webster for 1st place. It was a great display of what can be accomplished with the right amount of focus and determination. As I said, it was a tough meet, and as a team, the boys were 10th and the girls didn't make it into the top ten. Placing top five was Evan

Bass 3^{rd} in the 110 meter hurdles, Justin Nida 4^{th} in the 110 meter hurdles and Daymian Stricker 4^{th} in the high jump. The Panthers will be competing in the regional level competition on Thursday, May
9. Here, it will be determined who goes to the state
level track competition. Good luck CCHS Panthers. In other CCHS sports, the Lady Panther softball

team ended their season in a double elimination sectional tournament. They were pitted against the Lady Huskies of Hoover and the Minutemaids of Lewis County. One could see from the start it would be a long tournament for the Lady Panthers after drop-ping the first game to Hoover by the score of 0-15. It was Lewis County up next, and it was a better played game, but in the end it was Lewis over the Lady Pan-thers 4-6. The Lady Panthers finished 12-10 this year a pretty good season looking back - but the team is young and will be back next season to rule the diamond. There's no doubt they will be stronger, and perhaps next year will hold a different result.





Caden Delwarte competes in the pole vault

Lilly Langhorn competes in the high jump

Lady Mustangs are CWVAC **Runners Up**

By Allen Hamrick

By the season ended for the Lady Mustangs this past week in the CWAC tour, favored by the Lady Mustangs can get the job done and that they did. The first part out of it and advanced into the second round with a 9-3 win over Caltoun. Then they had to match bats with Wahama who is no slack softbal from the second with some great defense and base running. In the end, it was the Lady Mustangs winning the game and for the first time, from the interference of the second would be a tough win, but the Lady Mustangs that the altent to first by scoring a run in the 1st. Brooklyn Morton took the hill and pitched a first by scoring a run in the first ming with the score parte, and it allowed Ravenswood would be a tough win, but the Lady Mustangs had the defense and base running. In the end, it is the scoring a run in the 1st. Brooklyn Morton took the hill and pitched a first by scoring a run in the first by ever enters will kill any momentum a team can muster. The defense with the fourth and fifth innings, along with some questionable calls, gave the orack up the runs. The Lady Mustangs were hanging in there as they were only form the fourth and fifth innings, along with some questionable calls, gave the spoken the fourth and fifth innings. Along with some questionable calls, gave the spoken the fourth and fifth innings. Along with some questionable calls, gave the spoken the the day Mustangs also played a good game and gave Ravenswood their momenty worth but had a hard time with go fooklyn Morton were All Conference and Rylee Murphy and played and the whole team is the CWVAC runners up, and that is a well deserving of the spoken the whole team is the CWVAC runners up, and that is a well deserved boy for the whole team is the CWVAC runners up, and that is a well deserved boy for the whole team is the CWVAC runners up, and that is a well deserved boy for the whole team is the CWVAC runners up, and that is a well deserved boy for the whole team is the CWVAC runners up, and that is a well deserved boy for the whole team i



Conference winners- L-R Jaedon Delwarte and Layla Parker All Conference, **Rylee Murphy and Brooklyn Morton All** Tournament



Peyton Johnston gets the out at first.



Brooklyn Morton brings the heat.