







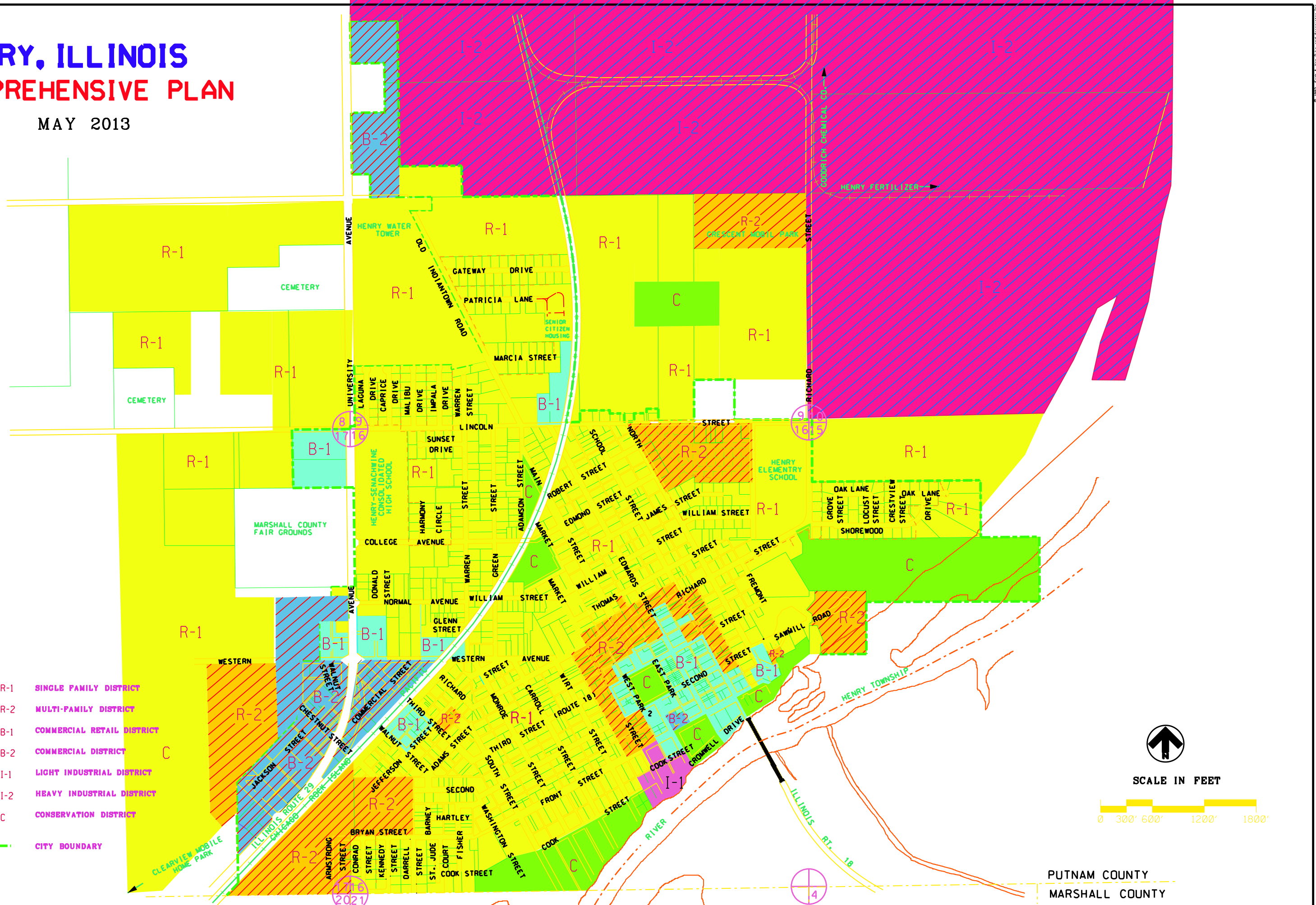


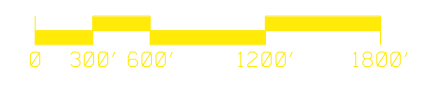
HENRY, ILLINOIS COMPREHENSIVE PLAN

MAY 2013

-  R-1 SINGLE FAMILY DISTRICT
-  R-2 MULTI-FAMILY DISTRICT
-  B-1 COMMERCIAL RETAIL DISTRICT
-  B-2 COMMERCIAL DISTRICT
-  I-1 LIGHT INDUSTRIAL DISTRICT
-  I-2 HEAVY INDUSTRIAL DISTRICT
-  C CONSERVATION DISTRICT
-  CITY BOUNDARY



SCALE IN FEET



PUTNAM COUNTY
MARSHALL COUNTY